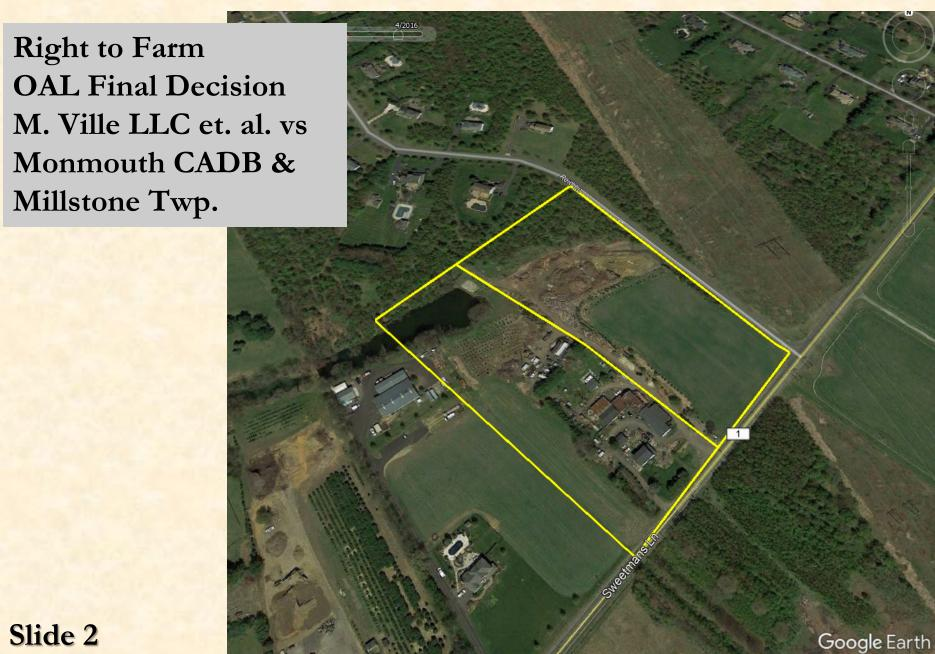
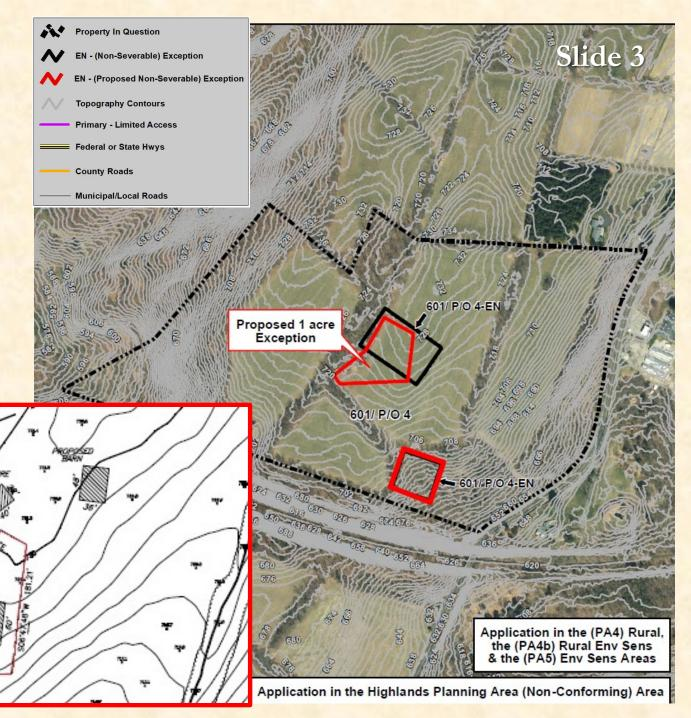


Please submit public comments to sadc@ag.nj.gov



Giordano, Thomas & Melissa TLC-NJ FY21 34.8 Net Easement Acres Frelinghuysen Twp, Warren County 1 ac nonseverable exception 0.5 ac nonseverable exception

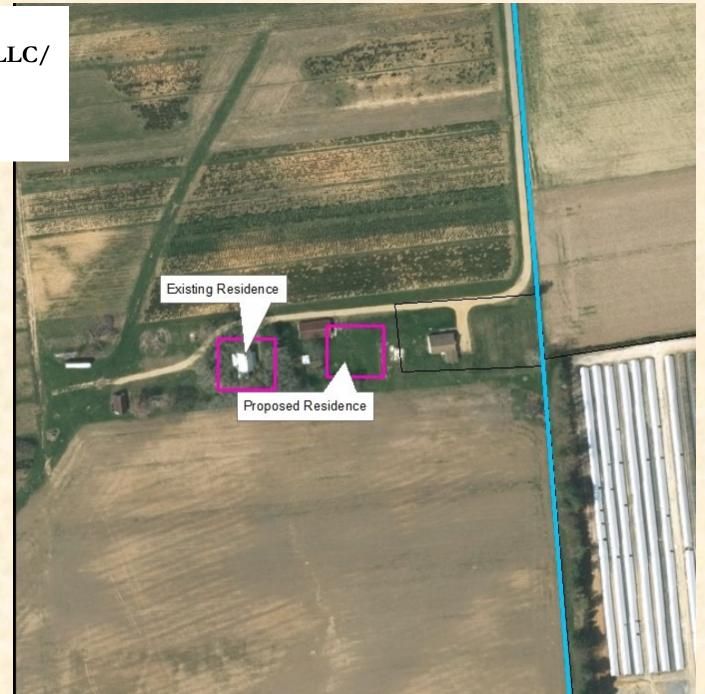
Slide 3



## DEED OF AGRICULTURAL LAND EASEMENT

| This Deed of Agricultural Land Easement ("ALE") is made as of, 20,   |
|--|
| between, whose address is  |
| , referred to as the "Grantor"; and  |
| the  |
| the "Grantee"; and with the right of enforcement to the United States of America (the United   |
| States), acting by and through the United State Department of Agriculture (USDA), Natural  |
| Resources Conservation Service (NRCS) on behalf of the Commodity Credit Corporation  |
| (CCC).   |
| WHEREAS, the legislature of the State of New Jersey has declared that the development of agriculture and the retention of farmlands are important to the present and future economy of the State and the welfare of the citizens of the State; and   |
| WHEREAS, the Parties acknowledge that the ALE is acquired to protect the agricultural uses, ensure future agricultural viability and conserve related conservation values of the Premises by limiting nonagricultural uses that negatively affect the agricultural uses and conservation values of the Premises (the "Purposes of this ALE"). Baseline conditions of the Premises are set forth in a Baseline Documentation Report, a copy of which is maintained in the files of the Grantee and the NRCS State Office; and |
| WHEREAS, the Premises has the following conservation values: Approximately percent (x%) of the soils have been mapped by NRCS as "prime soils," "soils of statewide importance," "soils of local importance," or "unique soils," ("Agricultural Soils"). Approximately percent (%) of the soils on the premises have been identified by NRCS as Agricultural Soils.  |
| [Option 1 - if the Grantee is a County] WHEREAS, N.J.S.A. 4:1C-11, et seq., P.L. 1983, c.32 authorizes the State Agriculture Development Committee (Committee) and the Grantee to acquire and enforce deeds of easement that retain farmland for agricultural use and production, and  |
| OR Prepared by:  |

House Replacement Canhouse Properties LLC/ Mehaffey Farm, Upper Deerfield, Cumberland Co.





Slide 6

## Acquisition Final Approvals

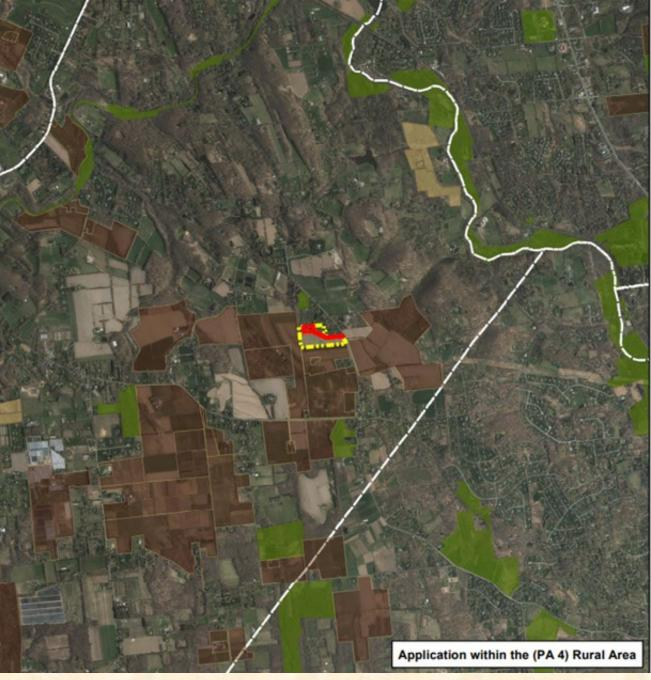


Slide 7

Onuschak, Jason & Serridge, Ashley


20.1 Net Easement Acres
Franklin Twp
Hunterdon County
3ac nonseverable exception
97% in hay & soybeans





Onuschak, Jason & Serridge, Ashley

20.1 Net Easement Acres
Franklin Twp
Hunterdon County
3ac nonseverable exception
97% in hay & soybeans





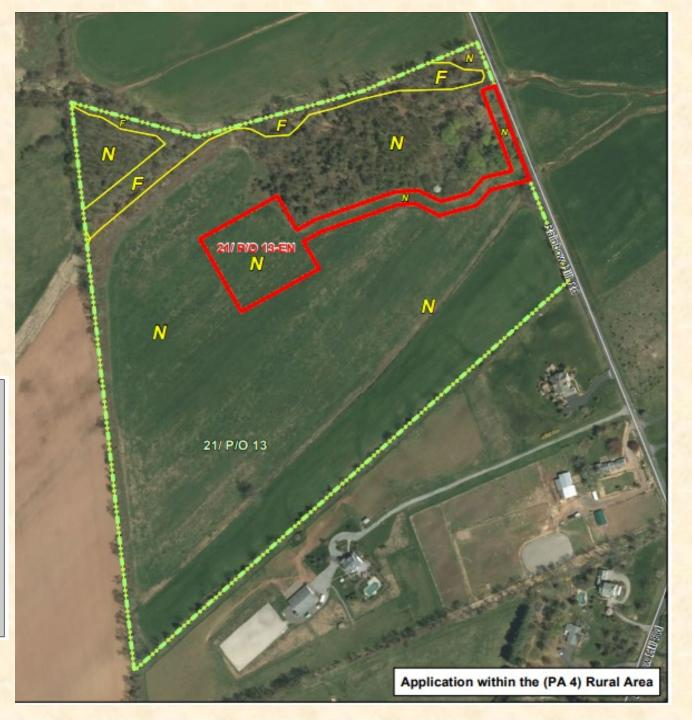
Thomas, Susan
34 Net Easement Acres
East Amwell Twp,
Hunterdon County
2.5ac nonseverable
exception
89% in soybeans





Thomas, Susan
34 Net Easement Acres
East Amwell Twp,
Hunterdon County
2.5ac nonseverable exception
89% in soybeans





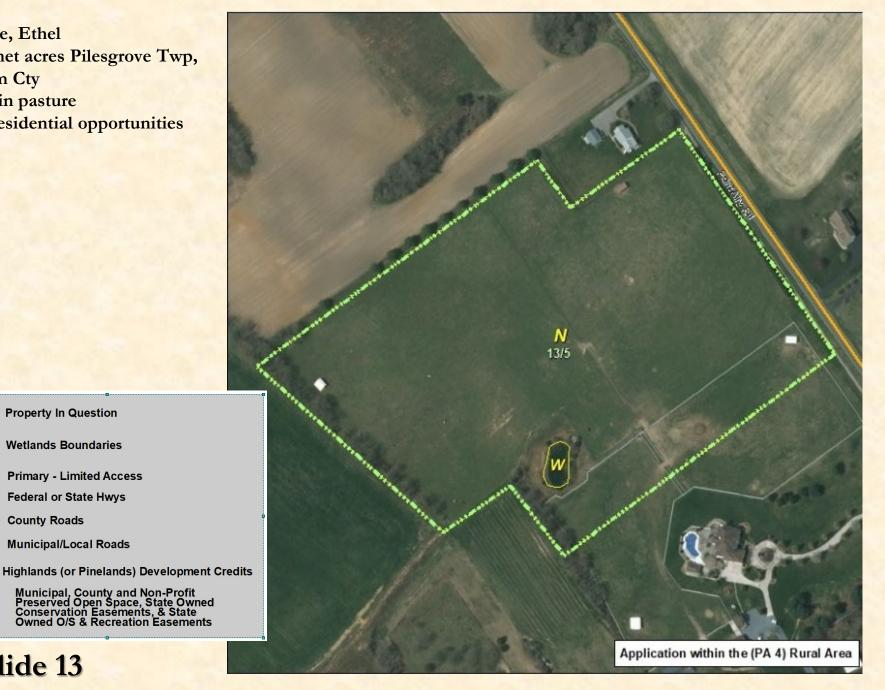
Slide 11

Doble, Ethel
16.3 net acres Pilesgrove Twp,
Salem Cty
95% in pasture
No residential opportunities





Doble, Ethel 16.3 net acres Pilesgrove Twp, Salem Cty 95% in pasture No residential opportunities



Slide 13

**Property In Question** 


**Wetlands Boundaries** 

**County Roads** 

**Primary - Limited Access Federal or State Hwys** 


Municipal/Local Roads

Kelley, Thomas & Amber 15.7 acres Mannington Twp, Salem Cty 0.75ac nonseverable exception 78% in soybeans





Kelley, Thomas & Amber 15.7 acres Mannington Twp, Salem Cty 0.75ac nonseverable exception 78% in soybeans





Mahalik, Matthew & Eddis
15.5 acres Mannington Twp,
Salem Cty
9.5ac nonseverable exception for
existing Wetlands Reserve Easement
1 existing single family residence
99% in hay





Mahalik, Matthew & Eddis
15.5 acres Mannington Twp,
Salem Cty
9.5ac nonseverable exception for
existing Wetlands Reserve Easement
1 existing single family residence
99% in hay





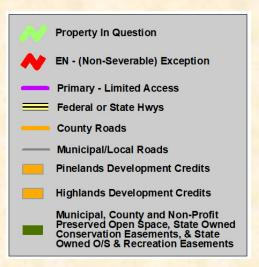
Van Mater, Pierre & Carol 28 acres Marlboro Twp, Monmouth Cty 1.75 ac nonseverable exception 55% in hay & cattle



Slide 18



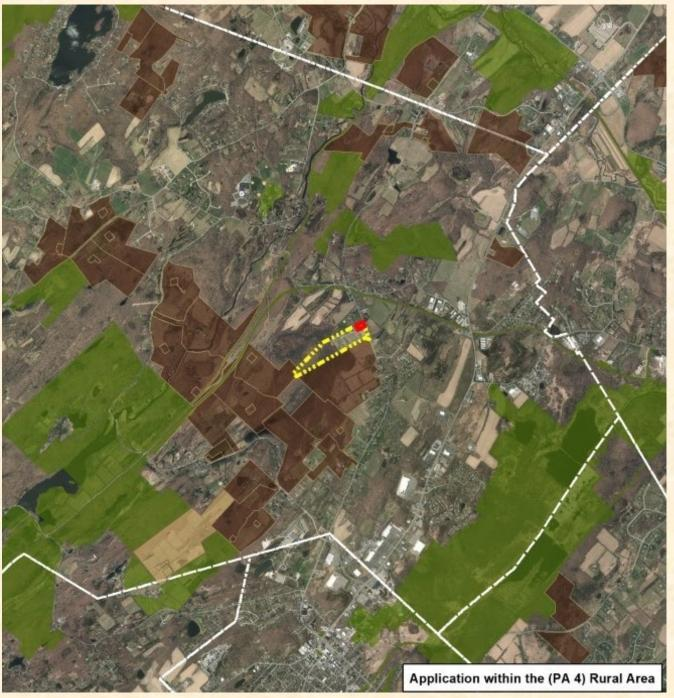
Van Mater, Pierre & Carol 28 acres Marlboro Twp, Monmouth Cty 1.75 ac nonseverable exception 55% in hay & cattle





Cerbo, Anthony & Joseph 38.5 Net Easement Acres Hampton Twp, Sussex County 1.5 ac nonseverable exception 50% in nursery





Cerbo, Anthony & Joseph 38.5 Net Easement Acres Hampton Twp, Sussex County 1.5 ac nonseverable exception 50% in nursery





Cerbo, Anthony & Joseph 38.5 Net Easement Acres Hampton Twp, Sussex County Pursuant to the decision at August meeting, the SADC is requiring a Soil Protection Standards Agreement, as approved on August 27, 2020, to be signed by landowners who are relatively close to the limits of disturbance, and which will be recorded at the same time as the Deed of Easement. As presently proposed and based on what is currently known about the property, the Owners would have approximately 2.73 acres of additional permanent disturbance remaining on the premises.

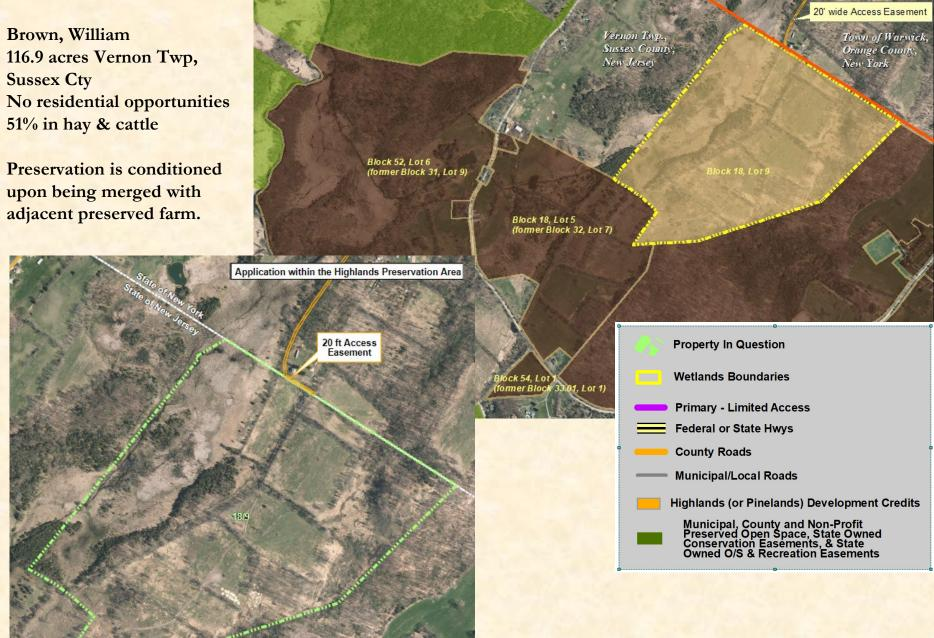


Brown, William
116.9 acres Vernon Twp,
Sussex Cty
No residential opportunities
51% in hay & cattle

Preservation is conditioned upon being merged with adjacent preserved farm.







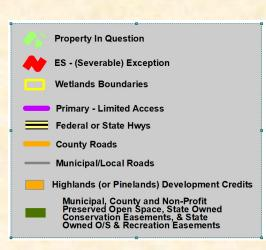
Slide 24

Lam Services LLC (Lot 1)
97.4 acres Pilesgrove Twp,
Salem Cty
3ac severable exception
70% in soybeans





Lam Services LLC (Lot 1)
97.4 acres Pilesgrove Twp,
Salem Cty
3ac severable exception
70% in soybeans





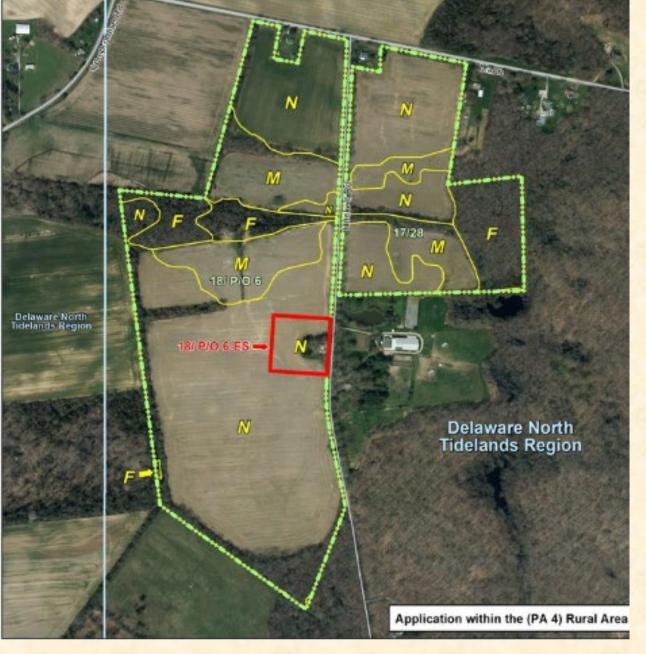
Lam Services LLC (Lot 6)
106.7 acres Mannington Twp,
Salem Cty
1 residual dwelling site opportunity
3ac severable exception
85% in soybeans





Lam Services LLC (Lot 6)
106.7 acres Mannington Twp,
Salem Cty
1 residual dwelling site opportunity
3ac severable exception
85% in soybeans



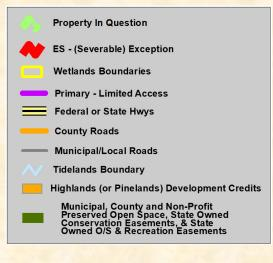


Ayars, Patricia
77.6 acres Alloway Twp,
Salem Cty
10ac severable exception
2ac nonseverable exception
90% in soybeans





Ayars, Patricia
77.6 acres Alloway Twp,
Salem Cty
10ac severable exception
2ac nonseverable exception
90% in soybeans





Riggs, Donald, 34 Acres, Franklin Twp, Warren County 80% in hay





Riggs, Donald, 34 Acres, Franklin Twp, Warren County 80% in hay



