STATE AGRICULTURE DEVELOPMENT COMMITTEE (SADC)

Department of Agriculture 200 Riverview Plaza Trenton, NJ 08611 200 Building- 1st Floor Board Room

REGULAR MEETING

December 5, 2019

Chairman Fisher called the meeting to order at 9:07 a.m. The flag salute was conducted.

Ms. Payne read the notice indicating the meeting was held in compliance with the Open Public Meetings Act.

Roll call indicated the following:

Members Present

Chairman Fisher Cecile Murphy (Rep. NJDEP Commissioner Catherine R. McCabe) Gina Fischetti (Rep. DCA Commissioner Sheila Oliver) (arrived at 9:10 a.m.) Jane Brodhecker Scott Ellis Pete Johnson James Waltman

Members Absent

Brian Schilling Denis Germano Ralph Siegel Alan Danser

Susan E. Payne, Executive Director Jason Stypinski, Esq., Deputy Attorney General **Others present as recorded on the attendance sheet**: Brian Wilson, Burlington County Agriculture Development Board (CADB); Katherine Fullerton; Donna Rue; and Marty Bullock, Monmouth CADB.

Minutes

A. SADC Regular Meeting of October 24, 2019 (Open and Closed Sessions)

It was moved by Mr. Waltman and seconded by Mr. Ellis to approve the Open and Closed Session minutes of the SADC regular meeting of October 24, 2019. Ms. Murphy abstained from the vote. The motion was approved.

Report of the Chairman

Chairman Fisher stated that staff has been spending a lot of time on Special Occasion Events (SOEs) and Soil Protection Standards. He explained that there are bills circulating in the legislature related to SOEs, and staff is getting as much information as it can to keep these initiatives progressing.

Report of the Executive Director

Ms. Payne stated that, with regard to the report to the Legislature on SOEs as required by the winery pilot project, the CADBs were requested to provide their feedback and comments to staff by mid- to late-December, and that the SOE working group will reconvene next month, so that staff can make a presentation to the Committee at the January 2020 meeting. Based on the Committee's input, a report will be drafted and presented to the Committee for review in February.

Ms. Payne noted that appropriation bills are listed for action by the Senate Environment and Energy Committee on December 9, 2019.

Ms. Payne advised that the proposed rules amending the PIG program were published in the New Jersey Register on December 2nd and the public comment deadline is January 31, 2020.

Public Comment

No public comment.

Old Business

A. Resolution: House Replacement

JMJ Farm Holdings II, LLC Block 27, Lot 2 Hopewell Township, Mercer County

Note for the record: Mr. Ellis is recused from this matter.

Ms. Armstrong stated that JMJ's t request to construct a new residence was presented at the October 2019 meeting and that the Committee sought confirmation whether another residential structure on the property dating from the 1860's and to be demolished was listed on any historic registers. Staff talked with several people from the local Hopewell NJ historic district and a representative from the State Historic Preservation Office (SHPO) that confirmed that this house is not listed as historic.

Mr. Everett reviewed the parameters as to why the structure would not be considered historic and gave a comprehensive explanation outlining the applicability of state and national historic preservation designations, and related provisions of the NJ Garden State Preservation Trusts (GSPT) Act. Based on staff research, staff finds there are no restrictions on the demolition of this structure and therefore have drafted the resolution of approval for SADC action.

Mr. Waltman thanked staff for their hard work and efforts in getting the additional information that the Committee requested.

Chairman Fisher asked for a motion to approve staff recommendations and the Committee did not make a motion.

Ms. Payne reiterated that the resolution is to allow for the replacement of the residential structure on the farm which is compliant with the Deed of Easement (DOE). Chairman Fisher stated that the Committee's concern had not been about the house replacement, but rather the fact that an 1860's house is being demolished and that's why the Committee requested more information pertaining to this matter.

Chairman Fisher requested a motion again from the Committee to allow the landowners to put up their new home. The Committee did not make a motion.

Mr. Johnson asked if the landowner decided not to use the 1860s house as a residential structure, would they be allowed to let it stand, and use it for a different use. Mr. Roohr noted that historically, the Committee has never allowed an older structure such as this to be used for anything other than a residence. Susan clarified that if the house were used for

a different purpose, such as a B&B under the rural microenterprise rules, it would not allow another residential structure to be built to replace the existing unit.

Ms. Fischetti suggested that there be processes or rules put in place for these types of situations to make decisions clearer. Ms. Payne stated that the agency is very careful about putting obligations on the farmers who can't afford to maintain a structure like this especially since nothing can prevent them from taking it down.

Chairman Fisher asked again for a motion, but none was offered. Ms. Murphy commented that the Committee appears reluctant to make a motion because it is not comfortable with the situation and there needs to be some regulations in place to address this issue.

Chairman Fisher made a motion to approve the resolution from staff as drafted, but there was no second to his motion. Chairman Fisher stated that this house is just an old house and not deemed historic, so the Committee is deciding, with its lack of a motion, that this house is historic. Chairman Fisher noted that since there is no second to the motion, there will be no action taken on this item.

B. Princeton Show Jumping Request for Consideration

Chairman Fisher addressed Mr. Sposaro, legal counsel for Princeton Show Jumping (PSJ), and stated that at the September meeting the Committee approved PSJ's request to allow shows in September and October even though PSJ hadn't satisfied conditions in prior SADC resolutions. The Committee had warned PSJ that if it wanted to schedule more shows in the future, the conditions of the Committee must be met. Chairman Fisher asked Mr. Sposaro to discuss the things that were completed in order for the shows to resume in the future.

Mr. Sposaro indicated that there were various things that PSJ was required to do and a lot was accomplished and acknowledged the cooperation and assistance from Ms. Payne and SADC staff.

Mr. Sposaro stated that the Committee requested information on where the horses were bred, where they were trained and how long they were on the properties belonging to PSJ and that information was submitted to staff. Mr. Sposaro said he met with the municipality's engineer and neighbors to find out their concerns and took their comments into consideration when meeting the requirements of the Committee. Based upon that feedback, PSJ engaged the services of John Kluthe and Linda Peterson who prepared a conservation plan for the property which included a grass waterway to control erosion. The plans were submitted to SADC staff who approved them subject to National Resource Conservation Service (NRCS) approval.

4

Mr. Sposaro addressed storm water management and stated that a plan for the large parking area and riding rings will to be submitted in the next week. That plan will capture storm water runoff from all the rings that were running downstream to the neighbor's property on Skillman Road, and that water will be captured, retained onsite and disposed of through the soils on site and will no longer lead to the municipal storm water system.

Mr. Sposaro noted that another issue was soil remediation due to a pad area used for temporary horse tents and the Committee and staff were concerned that the soil would not have the long-term production capabilities that other soils on the property have. Soil samples were taken by Rutgers University soil expert Dr. Joseph Heckman, who consulted with Dr. Stefanie Murphy, and the recommendation is to take the shale and rock that came to the surface and sift it out and remove it from the property. The second part of this is to add fertilizer and organic material to improve the soil and which can be done as soon as the weather permits. The third aspect of the soil remediation is deep tilling, and it is recommended that this only be done in a dryer season as it may take years to get the soil back to prime condition. Ms. Payne noted that Dr. Murphy did not see the site yet, and the plan is that after Mr. Murphy does a site inspection she will provide recommendations for soil remediation .

Mr. Sposaro noted that in response to the concern of the neighbors, the trailers parked by Skillman Road have been removed. The municipality complained about use of a gate and accessway on the property, but the gate has been removed, and the area was restored and revegetated. Mr. Sposaro noted that the speakers for the public address system have been turned in the opposite direction to ameliorate noise on Skillman Road.

Mr. Sposaro explained that PSJ is dealing with a dilemma right now because they were advised not to start any of the soil remediation until March 1, 2020 as it would be counterproductive to the planting season. Mr. Sposaro stated that PSJ is subject to a 5% limit on impervious cover as per the deed and noted the some of the soil made available as a result of the gas line that ran through the property at one point was used to construct pads to keep the horses high and dry from the ground during inclement weather. Mr. Sposaro mentioned that Mr. Kluthe recommended taking a soil permeability test to determine how to make the subsoil more permeable. With the return of the pads to a pervious condition, PSJ will be satisfying the 5% impervious requirement.

Mr. Sposaro asked the Committee for permission to allow PSJ to do 16 shows over 70 show days. Mr. Sposaro suggested providing monthly status reports to the staff regarding the work being done with respect to the soil remediation and implementation of storm water management plans, soil conservation plans and work related to impervious cover. There was

a request by the neighbors to re-locate temporary tents but that's not possible because it may be difficult to get permits to make the area suitable for temporary locations. Mr. Sposaro offered that PSJ could plant a vegetative buffer along Skillman Road which will partially obstruct the view of the horse show operations and the temporary tents.

Mr. Roohr presented the Committee with a map of the PSJ property showing conservation projects to repair the subsurface drainage and install a grass waterway that was designed and submitted to staff; staff has approved them and are waiting for NRCS approval. The disturbed area where tent pads were originally put was graded and, as a result, the soil layers were disturbed. Mr. Roohr noted that Dr. Murphy will be out to the site to prepare a formal report and, until that time, staff cannot make judgments as to the condition of the soil and remediation options. One of Staff's concerns is the rock that exists at such a shallow area, so staff is interested in Dr. Murphy's suggestions.

At the September 2019 meeting the Committee decided that PSJ needed to follow the state's storm water standards. As a result, the 2013 storm water plan for the parking area was submitted to the soil conservation district and the Department of Agriculture for engineering review. A week ago, the department issued a review letter to PSJ's engineer and the soil conservation district. One of the comments in the letter is that the storm water plan addresses the parking area but there needs to be a plan for the entire farm, including where the stormwater comes off of the rings. Mr. Sposaro stated earlier that any storm water drainage will be addressed by a retention system of some sort, but that plan is under design by PSJ's engineer and has not been submitted to the district; therefore, the Department of Agriculture and the SADC have not seen and cannot offer an opinion on it. Lastly, regarding the impervious cover restriction of 5%, the as-built plans submitted by PSJ reflects 4.8%, but that calculation does not include the tent pads. The tent pads were tested for their permeability and came up as 0% pervious, so in staff's opinion the pads are considered impervious resulting in the 5% limit being exceeded. As such, staff is waiting on the next steps as to how that area will become pervious.

Mr. Sposaro asked Mr. Kluthe to address the Committee in regard to the steps that can be taken to make the pads permeable. Mr. Clooney stated that deep tillage would allow the pads to drain water a little bit better and it would be the cheapest option. Other actions such as adding organic matter or sand would also help.

Anthony Todara, Esq., counsel for Montgomery Township, stated his client's concern that PSJ is seeking an extension to continue having shows knowing that PSJ still has not satisfied the environmental requirements of the Committee, and he wanted confirmation that SADC action today would not allow the continuation of shows until all conditions are satisfied.

6

Ms. Payne stated that at the last meeting PSJ requested 9 shows over 42 days and now they are requesting 16 shows and 70 days. Mr. Waltman commented that PSJ is proceeding as if they were entitled to more shows than what has been approved. Mr. Sposaro stated that the reason the show days were increased is because PSJ is very popular and offered more shows. Ms. Payne asked for the status of show dates scheduled through the New Jersey Equine Federation (NJEF). Mr. Sposaro stated that these dates were sanctioned by the NJEF subject to SADC approval and to PSJ's remediation work being completed before the first show on April 15, 2020. Ms. Payne noted that the results of the tests would be needed by the middle of March 2020 and that may not be enough time to conduct a meeting and have approval in time for April 2020.

Mr. Ibad Abousabi, neighbor to PSJ, commented that he appreciates all of the work done so far and the great strides to move forward, but stated that the location of the tents and the duration that they are up is a major concern for the neighbors. Mr. Abousabi noted that 20 shows from April 2020 to October 2020 is a 6-month period so tents will be up for 6 months on Skillman Road which is not where they were approved to be. A temporary tent up for 6 months or more has to be treated as a permanent structure. Jonathan Pike, neighbor to PSJ, commented that the amount of tent construction and noise has increased without approval, and expressed his disdain for the PSJ "circus". He requested that the Committee do something to make a change because this has been going on for way too long.

Chairman Fisher noted that the Committee would be going into closed session for matters of attorney client privilege.

CLOSED SESSION

At 10:32 a.m. Ms. Payne read the following resolution to go into Closed Session:

In accordance with the provisions of the Open Public Meetings Act, N.J.S.A. 10:4-13, it is hereby resolved that the SADC shall now go into executive session to discuss certain matters including the certification of values for property acquisitions under the farmland preservation program, personnel matters, any pending or anticipated litigation, and/or any matters falling within the attorney-client privilege. The certifications of value for each property acquisition shall remain confidential until a closing on that particular acquisition occurs or until the application for that particular acquisition is withdrawn. Otherwise the minutes of such meeting shall remain confidential until the Committee determines that the need for confidentiality no longer exists.

It was moved by Ms. Murphy and seconded by Mr. Ellis to approve the resolution to go into closed session.

ACTION AS A RESULT OF CLOSED SESSION

Note for the record: Mr. Ellis left the meeting at 10:40 A.M.

Princeton Show Jumping (PSJ)

Chairman Fisher addressed Mr. Sposaro and stated that based on the information presented today and the actions taken by PSJ, as it stands right now, the operation has no opportunity to schedule any dates because it was rescinded at the meeting in September. To date, there would be no events until all of the conditions are met. He acknowledged that Mr. Sposaro and his client are currently trying to satisfy the conditions by March 1, 2020 to become compliant with the Deed of Easement (DOE).

Chairman Fisher noted that if the Committee does not act, there will be no opportunity for future show dates. The Committee may decide to act and allow the 9 show dates in the original approval, provided all conditions are met. Chairman Fisher stated that Mr. Sposaro requested, upon completion of conditions, an extension or increase to 14-16 shows with 70 show dates.

Mr. Waltman asked the staff if PSJ has complied with the conditions the Committee established at the September meeting. Ms. Payne replied that compliance has not occurred yet, but staff recognizes the substantial effort made by the owner to comply. Chairman Fisher stated that there are huge impacts to the owner of the property, the Equine Federation, the show presenters, the township and the neighbors. He reiterated that if no action is taken today, there will be no show dates at PSJ but if the Committee decides to act, his recommendation is that it acts on the 9 show dates in the original 2013 approved resolution so that operations can continue at PSJ.

Ms. Fischetti made a motion for the 9 show dates provided that the conditions in the 2013 resolution are met. Ms. Brodhecker seconded the motion. Chairman Fisher asked if there was any discussion.

Ms. Murphy noted, based on the chart provided by staff, that there were 10 different requirements to be satisfied by PSJ and so far, only 2 of them have been met and based on that she does not feel confident that all of the conditions will be met in the span of 3 months with the holidays approaching and inclement weather conditions. Mr. Johnson suggested that he would like to amend Ms. Fischetti's motion and Ms. Fischetti agreed to hear Mr. Johnson's amendment. Mr. Johnson stated that the motion should be amended to incorporate the schedule proposed by PSJ provided they satisfy all of the Committee's conditions including the 5% impervious coverage, and they should be allowed to proceed with the additional shows as it seems that things are moving in the right direction.

Ms. Fischetti and Ms. Brodhecker accepted the amended motion. Mr. Stypinski noted that the amendment now is to allow for the 14-16 shows, provided that PSJ comply with all the conditions, including impervious coverage. The committee raised the question if there was a deadline for the completion of the conditions.

Ms. Fischetti wanted to further amend the motion to say that the additional shows only be allowed if the conditions were met by the date of the 9^{th} show. If the conditions were not met by the 9^{th} show, the additional shows would not be allowed.

Ms. Brodhecker stated that she would like to hear the final motion again for clarity. Ms. Payne stated that the proposal is to allow PSJ the number of shows they requested, up to 16 shows and 70 days, so long as they can conduct up to 9 shows and 42 days with continued progress on the environmental issues, but all environmental concerns that were discussed must be resolved by the end of that 9th show date in order for PSJ to have any additional shows beyond that. Ms. Fischetti and Ms. Brodhecker agreed to that motion. Chairman Fisher asked for any discussion.

Ms. Murphy stated that based on Mr. Stypinski's advice she doesn't think this motion is a good idea because of her concerns that the conditions won't be met. Mr. Waltman commented that the Committee agreed on no shows in September until all conditions are satisfied and now it is motioning to approve 16 shows which is a movement in the wrong direction.

Chairman Fisher stated that the stakes are high in terms of the horse show calendar. Chairman Fisher asked Mr. Stypinski if there can be another motion if the current motion is not approved. Mr. Stypinksi stated that could be done. Chairman Fisher then requested a roll call vote for the motion. Ms. Murphy, Mr. Waltman, and Secretary Fisher voted against the motion and Ms. Fischetti, Ms. Brodhecker, and Mr. Johnson voted in favor of the motion, therefore the motion was denied.

Chairman Fisher motioned to allow the 9 shows and show dates as set forth in the 2013 resolution, provided all conditions are met by the end of the 9th show, and when the 9 shows are done, PSJ must come back before the Committee for permission to do additional shows. Ms. Payne stated that the 9 shows would go from April 2020 to July 2020. Mr. Johnson seconded the motion. Chairman Fisher called for a roll call vote. Ms. Murphy, Ms. Fischetti, Ms. Brodhecker, Mr. Johnson and Secretary Fisher voted in favor of the motion and Mr. Waltman voted against the motion. The motion was approved.

New Business

A. FY 2021 Non-Profit Funding Round Approval

Ms. Miller stated that pursuant to SADC regulations, the nonprofit program requires publishing a notice in the NJ Register soliciting new applications. The notice must be published at least 90 days in advance of the application deadline. Based on the current timeline, there will be an application deadline of April 5, 2020 and a goal of reviewing all the applications and scheduling site visits in order to prepare the Preliminary Approval for Committee review at the June 25, 2020 meeting. This timeline syncs with the anticipated appropriation schedule. For these reasons, staff is recommending commencing the Non-Profit Program application process in preparation of the FY21 program year.

It was moved by Ms. Murphy and seconded by Mr. Waltman to approve the FY 2021 Non-Profit Funding Round. The motion was unanimously approved.

B. Term Farmland Preservation Program

Mr. Kimmel stated that the farm listed below seeks enrollment in the 16-year program so that it can qualify for soil and water cost share grants and stated that staff recommendation is to approve the enrollment.

It was moved by Ms. Murphy and seconded by Mr. Waltman to approve the enrollment of the Jared and Ann Bush property into the 16-year term farmland preservation program.

- 1. Enrollment
 - a. Jared and Ann Bush, SADC ID #14-004-TF, Resolution FY2020R12(1) Block 55, Lot 4.07, Washington Township, Morris County, 20.28 acres.

<u>The motion was unanimously approved.</u> A copy of Resolution FY2020R12(1) is attached to and is a part of these minutes.

C. Resolutions of Final Approval – County PIG Program

Ms. Miller and Ms. Mazzella referred the Committee to two requests for final approval under the County PIG Program. They reviewed the specifics of the applications with the Committee and stated that staff recommendation is to grant final approval. It was moved by Ms. Murphy and seconded by Ms. Brodhecker to approve Resolutions FY2020R12(2) and FY2020R12(3) granting approval to the following applications under the County PIG Program, as presented, subject to any conditions of said resolution.

- 1. Paula DuBrow, SADC ID #10-0428, Resolution FY2020R12(2), Block 42, Lot 1.01, Franklin Township, Hunterdon County, 36.7 gross acres.
- 2. Eberdale Farms (Lot 8), SADC ID #06-0199-PG, Resolution FY2020R12(3), Block 2, Lot 10, Stow Creek Township, Cumberland County, 101.534 acres.

The motion was unanimously approved. A copy of Resolutions FY2020R12(2) and FY2020R12(3), is attached to and is a part of these minutes.

D. Resolutions of Final Approval – Municipal PIG Program

Ms. Miller and Ms. Mazzella referred the Committee to two requests for final approval under the Municipal PIG Program. They reviewed the specifics of the applications with the Committee and stated that staff recommendation is to grant final approval.

It was moved by Ms. Brodhecker and seconded by Ms. Murphy to approve Resolutions FY2020R12(4) and FY2020R12(5) granting approval to the following applications under the Municipal PIG Program, as presented, subject to any conditions of said resolution.

- 1. William and Diane Kappus, SADC ID #10-0426-PG, Resolution FY2020R12(4), Block 18, Lot 9.02, Alexandria Township, Hunterdon County, 30.4 acres.
- 2. Charlotte Holladay, SADC ID #17-0202-PG, Resolution FY2020R12(5), Block 4, Lot 14, Mannington Township, Salem County, 19.290 acres.

<u>The motion was unanimously approved.</u> A copy of Resolutions FY2020R12(4) and FY2020R12(5), is attached to and is a part of these minutes.

E. Stewardship

Mr. Roohr referred the Committee to a request for a division of premises of a 152-acre farm in East Amwell Township, Hunterdon County on behalf of Jon and Robin McConaughy, under the corporate name of Traveling Butcher, L.L.C. The farm would be divided along Orchard Road, creating an approximate 76-acre parcel on the north side of Orchard Road (Parcel-A) and a 76-acre parcel on the south side of Orchard Road (Parcel-B). The owners are to retain ownership of Parcel-B and would transfer Parcel-A to Kara Paolino. Kara Paolino currently rents approximately 35 acres for a horse rescue and an angora sheep operation and would like to purchase Parcel-A in order to decrease her horse rescue while increasing her sheep operation and develop a laying hen operation.

Mr. Roohr advised that staff found the proposed division was for an agricultural purpose, would result in agriculturally viable parcels, and requested the Committee's approval of the division.

Mr. Roohr stated that the Hunterdon CADB approved the division in June 2019.

It was moved by Ms. Murphy and seconded by Mr. Johnson to approve Resolution FY2020R12(6) to approve the following applications under the Stewardship Program, as presented, subject to any conditions of said resolution:

1. Traveling Butcher, LLC, Resolution FY2020R12(6), Block 32 and Block 40.01, Lot 3, East Amwell Township, Hunterdon County, 152.4 Acres

The motion was unanimously approved. A copy of Resolution FY2020R12(6) is attached to and is a part of these minutes.

F. Resolution: Non-Profit Fee Transfer of the "Muckshaw Preserve" from the Nature Conservancy to the Ridge and Valley Conservancy, (Fredon and Andover Township, Sussex County)

Ms. Reynolds stated that The Nature Conservancy (TNC) is seeking approval for the transfer of its fee simple interest in a preserved farm located in Sussex County to the Ridge and Valley Conservancy (RVC). RVC's intent is to partner with the Foodshed Alliance on its Sustainable Agriculture Enterprise (SAgE) project, under which the Foodshed Alliance would sublease individual plots (up to ten acres each) to sustainable farm businesses at affordable rates. To date, the Foodshed Alliance has proposed one sublease for one of the plots with the Sussex County Community College. Pursuant to the DOE, the grantor agreed to pay the SADC 50% of its net proceeds in the event that it sells any interest in the Premises. However, TNC is proposing to transfer the fee interest in both parcels to RVC for no monetary consideration. In order for the SADC to retain its right to be adequately compensated in the case of a future property transfer, the proposed deed from TNC to RVC specifically references the reimbursement paragraph, along with other relevant provisions, so that the provisions remain intact for a future transfer, and future landowners are on notice of those provisions.

SADC staff has reviewed the proposed fee transfer deed from TNC to RVC, lease between RVC and the Foodshed Alliance, and sublease between the Foodshed Alliance and the Sussex County Community College, as these documents are material elements of the transfer. Based

on this review, staff is satisfied that both parcels will continue to be maintained for agricultural use and production pursuant to their respective deeds of easement. Therefore, staff recommends the SADC approve the proposed fee transfers of the parcels from TNC to RVC. Ms. Reynolds noted that Mr. Eric Olsen from TNC and Mr. Eric Darby from the Foodshed Alliance are here today to make a presentation for the Committee. Chairman Fisher stated that he was interested in hearing their presentation but in the interest of time and quorum, they could present after closed session.

It was moved by Mr. Waltman and seconded by Ms. Murphy to approve Resolution FY2020R12(7) to approve the following applications under the Fee Simple Program, as presented, subject to any conditions of said resolution:

1. Muckshaw Preserve (The Nature Convervancy to Ridge and Valeey Conservancy) Resolution FY2020R12(7), Block 1001, Lot 30, Fredon Township and Block 153, Lots 33 and 33.01, Andover Township, Sussex County, 197.864 acres (Parcel A); and Block 801, Lot 33 and Block 1001, Lot 1.01 Fredon Township, Sussex County, 132.099 acres (Parcel B)

<u>The motion was unanimously approved.</u> A copy of Resolution FY2020R12(7) is attached to and is a part of these minutes.

G. Resolution: Jamesburg Training School- Recreational Use and Division of Premises Request (Monroe Township, Middlesex County)

Note: Ms. Payne stated that this agenda item was pulled from the agenda prior to the meeting.

H. Resolution of Approval: Soil & Water Conservation Project Cost- Sharing

Chairman Fisher stated that everyone is familiar with this project and has reviewed their packet and asked for a motion for approval.

It was moved by Ms. Murphy and seconded by Mr. Johnson to approve Resolution FY2020R12(8), granting approval to the following application under the Soil and Water Conservation Project Cost Sharing program, as presented, subject to any conditions of said resolution.

1. Joseph Savastano, SADC ID #03-0204-EP, Resolution FY2020R12(8), Block 8, Lot 7.01, Mansfield Township, Burlington County, 26.436 acres.

The motion was unanimously approved. A copy of Resolution FY2020R12(8) is attached to and is a part of these minutes.

Public Comment

TIME AND PLACE OF NEXT MEETING

SADC Regular Meeting: 9 A.M., Thursday January 23, 2019 New Jersey Health and Agriculture Building

CLOSED SESSION

At 11:15 a.m. Ms. Payne read the following resolution to go into Closed Session:

In accordance with the provisions of the Open Public Meetings Act, N.J.S.A. 10:4-13, it is hereby resolved that the SADC shall now go into executive session to discuss certain matters including the certification of values for property acquisitions under the farmland preservation program, personnel matters, any pending or anticipated litigation, and/or any matters falling within the attorney-client privilege. The certifications of value for each property acquisition shall remain confidential until a closing on that particular acquisition occurs or until the application for that particular acquisition is withdrawn. Otherwise the minutes of such meeting shall remain confidential until the Committee determines that the need for confidentiality no longer exists.

It was moved by Ms. Murphy and seconded by Ms. Brodhecker to approve the resolution to go into closed session.

ACTION AS A RESULT OF CLOSED SESSION

A. Real Estate Matters – Certification of Values

It was moved by Ms. Murphy and seconded by Ms. Brodhecker to approve the Certification of Values for the following applications as discussed in closed session.

1. Municipal Planning Incentive Grant Program

a. JWP Properties, LLC, SADC ID#17-0219-PG, Block 2003, Lot 17, Pittsgrove Township, Salem County, 28.2 Net Acres.

Direct Easement Purchase 2.

- Estate of Donald and Lillis Bowlby (Lot 81), SADC ID #10-0271-DE, Block a. 72.07, Lot 81, Raritan Township, Hunterdon County, 98.023 Acres.
- b. Estate of Donald and Lillis Bowlby (Lot 19), SADC ID #10-0270-DE, Block 71, Lot 19, Raritan Township, Hunterdon County, 44.03 Acres.
- c. Estate of Donald and Lillis Bowlby (Lot 19.02), SADC ID #10-0269-DE, Block 71, Lot 19.02, Raritan Township, Hunterdon County, 18.80 Acres.

3. **Non-Profit Easement Purchase**

Edward Lohmeyer and Patricia Hogan, SADC ID #13-0018-NP, Block 19, Lots a. 9, 11, 11.04 & 11.05, Upper Freehold Township, Monmouth County, 6 Acres.

Discussion:

Mr. Eric Olsen from The Nature Conservancy (TNC) stated that TNC has owned Muckshaw preserve since 2001 and the main motivation was to preserve the property to a more sustainable model. The Ridge and Valley Conservancy (RVC) and TNC have a long-standing partnership with the Foodshed Alliance, and this program was created due to the need for farmers in the Sussex County community.

200-10

Mr. Eric Darby from the Foodshed Alliance, stated that the Foodshed Alliance is an organic 13-year-old nonprofit organization that has been helping farmers understand natural and organic farming, realizing that land access is the largest problem for those farmers who can't afford to buy land. The program allows farmers to take 5 to 10-acre plots, with negotiated 10year renewable leases, to gain access to shared infrastructure to start out right away. There is another program with the Foodshed alliance called Local Share which gives wasted food to 89 food pantries in northern NJ. The Foodshed Alliance is asking farmers who apply to have a two-year production experience and a farm management plan presented with their application along with a business and marketing plan. The Foodshed Alliance will also be helping farmers connect with programs on how to write a proper business plan along with marketing concepts. All applicants are also required to employ natural and sustainable growing practices. The program is less than a year old, currently with one farmer, and hoping to eventually get 5 to 10 farmers with a biodiverse representation of products for public consumption . Once successful, the hope is to have 10 farmers growing organic food on that land.

Chairman Fisher congratulated Mr. Olsen and Mr. Darby and stated that he's looking forward to this program.

Ms. Payne stated that staff always thought that the non-profit community was uniquely situated to help experiment with new and beginning farmers. Mr. Olsen stated this program is a thoughtful experiment and the hope is to transition to a new agricultural economy in NJ. Mr. Darby stated that the Sussex County Community college agricultural professor approached the Foodshed Alliance and stated that they want to use the program as part of their required curriculum and will connect the food that they grow to their culinary program. The Foodshed Alliance views the student base at Sussex County Community college as well. Chairman Fisher commented that he appreciates the trailblazing efforts made and hopes this will eventually become a state-wide endeavor. Ms. Payne congratulated Mr. Darby and Mr. Olsen on their vision and stated that staff would like to learn from their experiences and keep communications open .

ADJOURNMENT

The meeting was adjourned at 11:32 a.m.

Respectfully Submitted,

Sm E. Day

Susan E. Payne, Executive Director State Agriculture Development Committee

5: M180111 M 101900 gem/Docember 2019 Open Kimmen/2039, nl 5: Open Semion Mimmer (1808), n E 1: Phylog

STATE AGRICULTURE DEVELOPMENT COMMITTEE RESOLUTION FY2020R12(1) CERTIFICATION OF A FARMLAND PRESERVATION PROGRAM

For the Property of Jarred & Ann Bush Washington Twp., Morris County SADC ID# 14-004-TF

<u>N.JAC.</u> 2:76-3 et seq.

December 5, 2019

- WHEREAS, Jarred and Ann Bush, hereinafter "Owners", are the record owners of Block 55, Lot 4.07 in Washington Twp., Morris County, by deed dated September 12, 2016 and recorded in the Morris County Clerk's office on September 30, 2016 in Deed Book 22996, Page 424 totaling approximately 20.28 acres, hereinafter referred to as the "Premises" (Schedule A); and
- WHEREAS, a development easement on the Premises was conveyed to the Morris County Agriculture Development Board ("CADB") as a Farmland Preservation Deed of Easement dated March 3, 1997 and recorded in the Morris County Clerk's Office on March 4, 1997 in Deed Book 4530, Page 057; and
- WHEREAS, the Agriculture Retention and Development Act, N.J.S.A. 4:1C-11 et seq., P.L. 1983, c.32 and N.J.A.C. 2:76-3 et seq. provide for the creation of Farmland Preservation Programs; and
- WHEREAS, on January 7, 2019, the Owners submitted a petition to the CADB for the creation of a Farmland Preservation Program for the Premises, as the Premises' development easement had been conveyed without SADC funding and therefore was not eligible for certain benefits under the Agriculture Retention and Development Act; and
- WHEREAS, on February 7, 2019, the CADB passed a resolution granting approval for the creation of a Farmland Preservation Program for the Premises; and
- WHEREAS, on September 13, 2019, the CADB submitted its Resolution, the approved Petition, an Agreement, and supporting documents to the State Agriculture Development Committee ("SADC") for certification of a Farmland Preservation Program for the Premises; and
- WHEREAS, the SADC has reviewed said Petition and accompanying documents to assure compliance with the provisions of <u>N.J.S.A.</u> 4:1C-11 et seq., P.L. 1983, c.32 and <u>N.J.A.C.</u> 2:76-3 et seq.;
- WHEREAS, under <u>N.J.S.A.</u> 4:1C-7 and <u>N.J.A.C.</u> 2:76-3, the SADC has the authority to certify a Farmland Preservation Program; and
- WHEREAS, upon the effective date of the recorded Agreement, the Owners are eligible to receive the benefits described in the Agreement pursuant to <u>N.J.S.A.</u> 4:1C-11 et seq., P.L. 1983, c.32 and <u>N.J.A.C.</u> 2:76-3 et seq.; and

- WHEREAS, pursuant to <u>N.J.A.C.</u> 2:76-5, the Owners or farm operator as an agent for the Owners shall be eligible to apply to the local Soil Conservation District for up to \$12,168 in State soil and water conservation cost-share grant funds, subject to availability of such funds, for soil and water conservation projects on the Premises; and
- WHEREAS, work performed on soil and water conservation projects prior to Soil Conservation District and State Soil Conservation Committee approval will not be eligible for cost sharing.

NOW THEREFORE BE IT RESOLVED:

1. The WHEREAS paragraphs above are incorporated herein by reference.

2. The SADC certifies the Farmland Preservation Program, which shall continue for a **sixteen (16)** year period beginning from the recording date of the fully executed Agreement with the county clerk's office.

3. All documents required for the creation of this Farmland Preservation Program shall be subject to review and approval by the SADC and the Office of the Attorney General.

4. This approval is considered a final agency decision appealable to the Appellate Division of the Superior Court of New Jersey.

5. This approval is not effective until the Governor's review period expires pursuant to <u>N.J.S.A.</u> 4:1C-4f.

____12/5/2019_____ Date

=

Susan E. Payne, Executive Director State Agriculture Development Committee

VOTE WAS RECORDED AS FOLLOWS:	
Douglas H. Fisher, Chairperson	YES
Cecile Murphy (rep. DEP Commissioner McCabe)	YES
Gina Fischetti (rep. DCA Commissioner Oliver)	YES
Ralph Siegel (rep. State Treasurer Muoio)	ABSENT
Jane Brodhecker	YES
Alan Danser, Vice Chairman	ABSENT
Scott Ellis	YES
Denis C. Germano, Esq.	ABSENT
Peter Johnson	YES
Brian Schilling (rep. Executive Dean Goodman)	ABSENT
James Waltman	YES

Term Farmland Preservation Program

τ

e

C

SADC Meeting - December 6, 2019

Enrollments, Renewals, Terminations, Withdrawals

County	Municipality	SADC ID#	Farm Owner	Acres	Status	Term Preservation Recordable Documents	New S&W Grant Cycle (next 8 years) S&W Grants - Amount Eligible	Last S&W Grant Cycle (last 8 years) S&W Grants - Amount Eligible	<u>Last S&W Grant</u> <u>Cycle (last 8 years)</u> S&W Grants - Amount Paid	Funding Priority For S&W Grants	Existing Easement / Term Agreement Overlay / Notes
Morris	Washington Twp.	14- 0004-TF	Bush, Jarred and Ann	20.28	Corrent Application (Enrollment)	No Term Preservation Recordable Documents	\$12,168.00	NIA	NIA	1	03/04/1997 County Independent Fermland Preservation Easement (preserved w/o SADC involvement). Overlaying a 16-Year Term Agreement would enable the farm to access S&W Grant funding.

STATE AGRICULTURE DEVELOPMENT COMMITTEE RESOLUTION FY2020R12(2) FINAL REVIEW AND APPROVAL OF A PLANNING INCENTIVE GRANT TO HUNTERDON COUNTY for the PURCHASE OF A DEVELOPMENT EASEMENT On the Property of DuBrow, Paula ("Owners") SADC ID# 10-0428-PG Franklin Township, Hunterdon County <u>N.J.A.C.</u> 2:76-17 et seq.

DECEMBER 5, 2019

- WHEREAS, on January 22, 2019 it was determined that the application for the sale of a development easement for the subject farm identified as Block 42, Lot 1.01, Franklin Township, Hunterdon County, totaling approximately 36.7 gross acres hereinafter referred to as "the Property" (Schedule A) was complete and accurate and satisfied the criteria contained in N.J.A.C. 2:76-17.9(a) and the County has met the County Planning Incentive Grant ("PIG") criteria pursuant to N.J.A.C. 2:76-17.6 - 7; and
- WHEREAS, the Owner has read and signed SADC Guidance Documents regarding Exceptions, Division of the Premises, and Non-Agricultural Uses; and

WHEREAS, the targeted Property is located in the County's West Project Area; and

WHEREAS, the Property includes one (1), approximately 4.5-acre non-severable exception area for a future single family residential unit and to afford future flexibility for nonagricultural uses resulting in approximately 32.2 net acres to be preserved; and

WHEREAS, the Exception Area:

- 1) Shall not be moved to another portion of the Premises and shall not be swapped with other land
- 2) Shall not be severed or subdivided from the Premises
- 3) Shall be restricted to one (1) single family residential unit
- 4) Right-to-Farm language will be included in the Deed of Easement; and

WHEREAS, the portion of the Property outside the exception area includes:

- 1) zero (0) housing opportunities
- 2) zero (0) Residual Dwelling Site Opportunity (RDSO)
- 3) zero (0) agricultural labor units
- 4) no pre-existing non-agricultural uses; and

WHEREAS, at the time of application, the Property was in hay production; and

WHEREAS, the Property has a quality score of 72.02 which exceeds 45, which is 70% of the County's average quality score, as determined by the SADC, at the time the application was submitted by the County; and

- WHEREAS, pursuant to <u>N.J.A.C.</u> 2:76-17.11, on June 27, 2019 the SADC certified a development easement value of \$8,100 per acre based on zoning and environmental regulations in place as of the current valuation date April 2019; and
- WHEREAS, pursuant to <u>N.J.A.C.</u> 2:76-17.12, the Owner accepted the County's offer of \$8,100 per acre for the development easement for the Property; and
- WHEREAS, pursuant to <u>N.J.A.C.</u> 2:76-17.13, on September 12, 2019, the Franklin Township Committee approved the application for the sale of development easement and a funding commitment of \$1,575 per acre; and
- WHEREAS, pursuant to <u>N.J.A.C.</u> 2:76-17.13 on September 12, 2019, the County Agriculture Development Board passed a resolution granting final approval for the development easement acquisition on the Property; and
- WHEREAS, pursuant to <u>N.J.A.C.</u> 2:76-17.13 on October 1, 2019, the County Board of Chosen Freeholders passed a resolution granting final approval and a commitment of funding for \$1,575 per acre to cover the local cost share; and
- WHEREAS, the County has requested to encumber an additional 3% buffer for possible final surveyed acreage increases, therefore, 33.166 acres will be utilized to calculate the grant need; and

WHEREAS, the estimated cost share breakdown is as follows (based on 33.166 acres):

	<u>Total</u>	<u>Per/acre</u>
SADC	\$164,171.70	(\$4,950/acre)
Township	\$ 52,236.45	(\$1,575/acre)
County	\$ 52,236.45	(\$1,575/acre)
Total Easement Pur	chase \$286,644,.60	(\$8,100/acre)

- WHEREAS, pursuant to <u>N.J.A.C.</u> 2:76 17.14 (d) (f), if there are insufficient funds available in a county's base grant, the county may request additional funds from the competitive grant fund; and
- WHEREAS, pursuant to <u>N.I.A.C</u>. 2:76-17.14, the County is requesting \$164,171.70 in competitive grant funding which is available at this time (Schedule B); and
- WHEREAS, pursuant to <u>N.J.A.C.</u> 2:76-17.14, the SADC shall approve a cost share grant for the purchase of the development easement on an individual farm subject to available funds and consistent with the provisions of <u>N.J.A.C.</u> 2:76-6.11;

NOW THEREFORE BE IT RESOLVED:

- 1. The WHEREAS paragraphs set forth above are incorporated herein by reference.
- 2. The SADC grants final approval to provide a cost share grant to the County for the purchase of a development easement on the Property, comprising approximately

33.166 net easement acres, at a State cost share of \$4,950 per acre, (61% of certified easement value and purchase price), for a total grant of approximately \$164,171.70 pursuant to N.J.A.C. 2:76-6.11 and the conditions contained in (Schedule C).

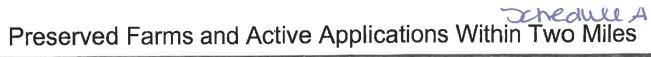
- 3. Any unused funds encumbered from either the base or competitive grants at the time of closing shall be returned to their respective sources (competitive or base grant fund).
- 4. If unencumbered base grant funds become available subsequent to this final approval and prior to the County's execution of a Grant Agreement, the SADC shall utilize those funds before utilizing competitive funding.
- 5. Should additional funds be needed due to an increase in acreage and if base grant funding becomes available the grant may be adjusted to utilize unencumbered base grant funds.
- 6. The SADC's cost share grant to the County for the purchase of a development easement on the approved application shall be based on the final surveyed acreage of the area of the Property to be preserved outside of any exception areas, adjusted for proposed road rights-of-way, other rights-of-way or easements as determined by the SADC, and streams or water bodies on the boundaries as identified in Policy P-3-C.
- 7. The SADC shall enter into a Grant Agreement with the County in accordance with N.J.A.C. 2:76-6.18; and
- 8. All survey, title and all additional documents required for closing shall be subject to review and approval by the SADC; and
- 9. This approval is considered a final agency decision appealable to the Appellate Division of the Superior Court of New Jersey; and
- 10. This action is not effective until the Governor's review period expires pursuant to N.J.S.A. 4:1C-4f.

____12/5/2019_____ Date

Susan E. Payne, Executive Director State Agriculture Development Committee

VOTE WAS RECORDED AS FOLLOWS:	
Douglas H. Fisher, Chairperson	YES
Cecile Murphy (rep. DEP Commissioner McCabe)	YES
Gina Fischetti (rep. DCA Commissioner Oliver)	YES
Ralph Siegel (rep. State Treasurer Muoio)	ABSENT
Jane Brodhecker	YES
Alan Danser, Vice Chairman	ABSENT
Scott Ellis	YES
Denis C. Germano, Esq.	ABSENT
Peter Johnson	YES
Brian Schilling (rep. Executive Dean Goodman)	ABSENT
James Waltman	YES

https://sonj.sharepoint.com/sites/AG-SADC/Hunterdon/CPIG/10-0428-PG/ACQ/Final Approvals/County PIG Final Approval.docx






FARMLAND PRESERVATION PROGRAM NJ State Agriculture Development Committee

DuBrow, Paula Block 42 Lots P/O 1.01 (32.2 ac) & P/O 1.01-EN (non-severable exception - 4.5 ac Gross Total = 36.7 ac Franklin Twp., Hunterdon County

6,000 Feet 2,000 4.000 2,000 1,000 n




Sources: NJ Farniand Preservation Program Green Acres Conservation Easement Data Protected Areas Database of the United States (PAD-US) NJDIT/OGIS 2015 Digital Aerial Image

NOTE: The parcel location and boundaries shown on this map are approximate and should not be construed to be a land survey as defined by the New Jersey Board of Professional Engineers and Land Surveyors

Wetlands

Schedule A




FARMLAND PRESERVATION PROGRAM NJ State Agriculture Development Committee

DuBrow, Paula Block 42 Lots P/O 1.01 (32.2 ac) & P/O 1.01-EN (non-severable exception - 4.5 ac Gross Total = 36.7 ac Franklin Twp., Hunterdon County

500 Feet 125 250 250

Sources: NJ Farmland Preservation Program Green Acnes Conservation Easement Data Protected Aneas Database of the United States (PAD-US) NJDEP Wethands Data NJOIT/OGIS 2015 Digital Aerial Image

DISCLAIMER: Any use of this product with respect to accuracy and precision shall be the sole responsibility of The configuration and geo-referenced location of parcel polygons in this data layer are approximate and were de primarily for planning purposes. The geodecic accuracy and precision of the GIS data contained in this file and map shall not be, not are intended to be, relied upon in matters requiring delineation and location of thrue ground horizontal and/or vertical controls as would be obtained by an actual ground survey conducted by a licensed Professional Land Surveyor ity of the user.



Ν

Tidal Wetlan nds

December 28, 2018

SADC County Pig Financial Status Schedule B

Hunterdon County

											Base	Grant				Co	mpetitive Fur	nds		
				SADC Gertified or	SADC Grant	SA	DC	Federal	Grant		Fiscal Year 11 Fiscal Year 13 Fiscal Year 17		1,500,000.00 1,000,000.00 1,000,000.00	Fiscal Y Fiscal Y Fiscal Y Fiscal Y Fiscal Y	'ear 13 'ear 17	3,000,000.00 5,000,000.00 5,000,000.00 2,000,000.00		Fund Balance 0.00 0.00 4,184,710.61 7,054,514.89		
	Farm	14 million (Pay	Negotlated	Per	Cost	Cost	Total	SADC		PV	diam'r bed						DUD D I	EV47 Determ	Dia Da
SADC ID#	L Farm	Acres	Acres	Per Acre	Acre	Basis	Share	Federal Grant	rederal Grant	Encumbered	PV	Expended	Balance 3,500,000,00	Encumbered	PV	Exbelided	ETTI Balance	FT13 Balance	FY17 Balance	TTI UAIA
0-0295-PG	Rothpletz#2 (lot 1.05)	43,7990	43,7680	15,000.00	9,000.00	656,520.00	393,912.00	196,956.00		398,610.00	393.912.00	393.912.00	3,106,088.00							
0-0308-PG	Peterson, Linda	35,0080	35.0080	6,200.00	4.000.00	217,049,60	140,032,00		a	140.080.00		140,032.00	2.966.056.00	~~						
0-0313-PG	Cooper, Gall	42.5280	42.5280	7,100.00	4,450,00	301.948.60	189,249,60			197,090.50	189,249,60	189,249.60	2,776,806.40							
0-0327-PG	Snyder, Doris	47.1070	47.1070	15,800.00	9,480.00	744,290.60	446,574.36			428,542.92	386,897.28		2,389,909.12	5 FF 10 W						
10-0325-PG	Gross, Joel, Rosemary	57.5090	57.5090	7,700.00	4,750.00	442,819.30	273,107.75	224,285.10	54,633.55	283,765.00	218,534.20	218,534.20								
10-0310-PG	Associated Tree Movers	47,6940	47,3110	8,200,00	4,750.00	387,950.20	224,727.25	en for star						247,200.00	236,655.00	236,555.00	2,763,445.00			
	Hill & Dale #1 (Lot 1.04)	90.3600	89.8710	17,000,00	10,200,00	1,527,807.00	916,684.20	404.419.60		956.046.00	916,684,20	918,684,20	1,254,690.72		President of the second					
10-0321-PG	Readington Lot 19/Little Hills	81,9810	81,9810		5,000.00	983,772.00	409,905.00	-		215,328,92	215,329.92		1,039,361.80	374,934.28	374,934.28	374,934,28	2,388,510.72	• • • • •		
10-0311-PG	Papazian	44,1960	44.0510	P.300.00	5,580.00	409,674.30	245,804.58			_				252,685.60	70,357.67		2,318,153.05			
10-0315-PG	KJA Holdings	65,3400	65.3400	9,000,00	5,400,00	588,060.00	352,838.00							378,216.00	352,836.00	352,836.00				
					4,600,00	the care and a second	the shorts process							127,926.00	121,059.58	121,059.58				
10-0339-PG	Zander 1	26.3173	26.3173			194,748.02	121,059.58													
10-0340-PG	Zander 2	24.4022	24.4022		4,875.00	193,997.49	118,960.73							120,510.00	118,960,73	118,960.73				
10-0350-PG	Amwell Chase, Inc.	183,1620	183.1520	8,700.00	5,250.00	1,593,422.40	961,548.00							978,757.50	961,548.00	961,548.00	962,537.79			
10-0357-PG	Schley	19,4160	19.4160	16,300.00	9,780.00	316,480.80	169,888.48			39,361.80	39,361.80	39,361.80	1,000,000.00	172,179.60	150,526.68	150,520.68	812,011.11	4,801,210.95		
10-0389-PG	Dirt Capital Partners	85.0060	85.0060	9,100.00	5,480.00	773,554.60	484,132.78			456,090.18	464,132.76	464,132.76	535,867.24							
10-0387-PG	Roving Wheel	45.0840	44,4330	10,500.00	6,300.00	466,546.60	279,927.90			291,356.10	279,927.90	279,927.90	255,939.34							
10-0408-PG	Livingston, Marsha C. & Berry, Marbern C.	44.8150	44.8150	24,800.00	14,880.00		666,847.20			244,511.14	244,611.14	244,511.14	11,428.20	422,338.06	422,338.06	422,336.06		4,378,874.89	5,000,000.00	
10-0412-PG	Michisk, Robert G.	41.0240	41.0240		4,860.00	324,089.60	198,986.40			198 1.1.8				209,311.45	198,968,40	198,968,40		4,179,908.49		-
10-0391-PG	Janssen Ortho Pharm (Peacefield Mgmt - A)	71.5300	71.5300		4,400.00	500,710.00	314,732.00		100 C	11,428.20	11,428.20			303,303.80	303,303.80			4,043,103.96	4,833,500.73	3
10-0393-PG	Janssen Ortho Pharm (Peacefield Mgmt - B)	71.8890	71.8890	6,100.00	3,950.00	438,522.90	283,961.55							283,961.55	283,961.55				4,549,539.18	
10-0394-PG	Janssen Ortho Pharm (Peacefield Mgmt - C)	70.5220	70.5220	11,000.00	6,600.00	775,742.00	485,445.20							485,445,20	465,445.20				4,084,093.98	ing a bag
10-0395-PG	Janssen Ortho Pharm (Peacefield Mgmt - D)	76.8360	76.8360	10,000.00	6,000.00	768,360.00	461,016.00							461,016.00	461,016.00				3,623,077.98	
10-0422-PG	Martin, Timothy & Katharine	34.5000	35,7075	6,300.00	4,050.00	224,957.25	144,615.38							144,615.38					3,478,462.60	,
10-0424-PG	America's Grow A Row	35.3270	35,3270		5,150.00	300,279.50	181,934.05					•		193,614,25	181,934,05				3,296,528.55	,
10-0414-PG	Grochowicz, Thomas & Michelle (Boro)	76.3000	78.5900		4,250.00	666,015,00	334,007.50							334,007.50					2,982,521.05	
10-0428-PG	DuBrow, Paula	33,1660	33,1660		4,950.00	268,644,60	164,171.70							164,171.70	1.000				2,798,349.35	
			-																	
Closed	18	1,024.73	1,023.04			11,234,143.21		825,660.60	54,633.55					9						
Encumbered	1	470,0700	473.5675	5		3,945,231.25	2,349,883.38	0.00	0.00											
								Encumber/8 Encumber/8 Encumber/8	Expended FY09 Expended FY11 Expended FY13 Expended FY17 Expended FY18	:	11,428,20	1,500,000.00 1,000,000.00 988,571.80	-	642,794.58	136,804.53 1,558,856.07	2,167,986.69 820,091.51	812,011.11	4,043,103.98	2,798,349,35	5 2,000,000
								Encumper/c	Total				0.00	-	100	-	842 011 44	4 042 103 08	2,798,349.35	
									I OTAI				0.00				012,011.11	4,043,103.96	2,190,349.35	2,000,00

State Agriculture Development Committee SADC Final Review: Development Easement Purchase

	1	Brow, Paula D- 0428-PG Sy PIG Program 32 Acres					
Block 42	Lot 1.01 Fra:	nklin Twp	Hun	terdon	Count	У	
SOILS:		Other	2%	* 0	=	.00	
		Prime	86%	* .15	=	12,90	
		Statewide	12%	* .1	=	1.20	
					SOIL	SCORE :	14.10
TILLABLE SOILS:	Cropland	Harvested	91 %	* .15	=	13.65	
	Woodlands		98	* 0		.00	
			TIJ	LLABLE	SOILS	SCORE :	13.65
FARM USE:	Sod Ornamental Shrub & Tre	e Services		cres			
In no instance shall	the Committee's pe	rcent cost share f	for t	he pur	chase	of the	_

development easement exceed 80% of the purchase price of the easement. This final approval is subject to the following:

- 1. Available funding.
- The allocation, not to exceed 0 Residual Dwelling Site Opportunities on the Premises subject to confirmation of acreage by survey.
- 3. Compliance with all applicable statutes, rules and policies.
- 5. Other:

0 4 L 6

- a. Pre-existing Nonagricultural Use:
- b. Exceptions:
 - 1st (4.5) acres for Future single family residence Exception is not to be severed from Premises
- c. Additional Restrictions: No Additional Restrictions
- d. Additional Conditions: No Additional Conditions
- e. Dwelling Units on Premises: No Dwelling Units
- f. Agricultural Labor Housing Units on Premises: No Ag Labor Housing
- 6. The SADC's grant for the acquisition of the development easement is subject to the terms of the Agriculture Retention and Development Act, N.J.S.A. 4:1C-11 et seq., P.L. 1983, c.32, as ammended and N.J.A.C. 2:76-17.14.
- 7. Review and approval by the SADC legal counsel for compliance with legal requirements.

STATE AGRICULTURE DEVELOPMENT COMMITTEE RESOLUTION FY2020R12(3) FINAL REVIEW AND APPROVAL OF A PLANNING INCENTIVE GRANT TO CUMBERLAND COUNTY for the PURCHASE OF A DEVELOPMENT EASEMENT On the Property of Eberdale Farms (Lot 8) ("Owner") SADC ID#06-0199-PG Stow Creek Township, Cumberland County <u>N.J.A.C.</u> 2:76-17 et seq.

December 5, 2019

- WHEREAS, on April 3, 2018, it was determined that the application for the sale of a development easement for the subject farm identified as Block 4, Lots 8, 8.01, and 8.02, and Block 2, Lot 10, Stow Creek Township, Cumberland County, totaling approximately 101.534 surveyed acres hereinafter referred to as "the Property" (Schedule A) was complete and accurate and satisfied the criteria contained in <u>N.J.A.C.</u> 2:76-17.9(a) and the County has met the County Planning Incentive Grant ("PIG") criteria pursuant to <u>N.J.A.C.</u> 2:76-17.6 7; and
- WHEREAS, the Owner read and signed SADC Guidance Documents regarding Exceptions, Division of the Premises, Division of the Premises for Non-Contiguous Parcels, and Non-Agricultural Uses; and
- WHEREAS, the targeted Property is located in the County's Shiloh-Hopewell North Project Area; and
- WHEREAS, the Property includes no exception areas, resulting in 101.534 net surveyed acres to be preserved; and

WHEREAS, the Property includes:

- 1) zero (0) exceptions,
- 2) one (1) existing single family residential unit
- 3) zero (0) agricultural labor units
- 4) no non-agricultural uses; and

WHEREAS, at the time of application, the Property was in wheat and corn production; and

- WHEREAS, the Property has a quality score of 71.61 which exceeds 44, which is 70% of the County's average quality score, as determined by the SADC, at the time the application was submitted by the County; and
- WHEREAS, pursuant to <u>N.J.A.C.</u> 2:76-17.11, on June 28, 2019 the SADC certified a development easement value of \$5,800 per acre based on zoning and environmental regulations in place as of the current valuation date December 1, 2017; and
- WHEREAS, pursuant to <u>N.J.A.C.</u> 2:76-17.12, the Owner accepted the County's offer of \$5,800 per acre for the development easement for the Property; and

- WHEREAS, on September 27, 2019, the County prioritized its farms and submitted its applications in priority order to the SADC to conduct a final review of the application for the sale of a development easement pursuant to <u>N.J.A.C.</u> 2:76-17.14; and
- WHEREAS, pursuant to <u>N.J.A.C.</u> 2:76-17.13, on October 9, 2018, the Stow Creek Township Committee approved the application for the sale of development easement; and
- WHEREAS, pursuant to <u>N.J.A.C.</u> 2:76-17.13 on July 10, 2018, the County Agriculture Development Board passed a resolution granting final approval for the development easement acquisition on the Property; and
- WHEREAS, pursuant to <u>N.J.A.C.</u> 2:76-17.13 on September 25, 2018, the County Board of Chosen Freeholders passed a resolution granting final approval and a commitment of funding for \$2,000 per acre to cover the local cost share; and
- WHEREAS, the estimated cost share breakdown is as follows (based on 101.534 survey acres):

	<u>Total</u>	Per/acre
SADC	\$385,829.20	(\$3,800/acre)
County	\$203,829.00	(\$2,000/acre)
Total Easement Purchase	\$588,897.20	(\$5,800/acre)

- WHEREAS, pursuant to <u>N.J.A.C.</u> 2:76 17.14 (d) (f), if there are insufficient funds available in a county's base grant, the county may request additional funds from the competitive grant fund; and
- WHEREAS, pursuant to <u>N.J.A.C</u>. 2:76-17.14, the County is requesting \$385,829.20 in competitive grant funding which is available at this time (Schedule B); and
- WHEREAS, pursuant to <u>N.J.A.C.</u> 2:76-17.14, the SADC shall approve a cost share grant for the purchase of the development easement on an individual farm subject to available funds and consistent with the provisions of <u>N.J.A.C.</u> 2:76-6.11;

NOW THEREFORE BE IT RESOLVED:

- 1. The WHEREAS paragraphs set forth above are incorporated herein by reference.
- 2. The SADC grants final approval to provide a cost share grant to the County for the purchase of a development easement on the Property, comprising approximately 101.534 easement acres, at a State cost share of \$3,800 per acre, (65.52% of certified easement value and purchase price), for a total grant of approximately \$385,829.20 pursuant to N.J.A.C. 2:76-6.11 and the conditions contained in (Schedule C).
- 3. Any unused funds encumbered from either the base or competitive grants at the time of closing shall be returned to their respective sources (competitive or base grant fund).

- 4. If unencumbered base grant funds become available subsequent to this final approval and prior to the County's execution of a Grant Agreement, the SADC shall utilize those funds before utilizing competitive funding.
- 5. Should additional funds be needed due to an increase in acreage and if base grant funding becomes available the grant may be adjusted to utilize unencumbered base grant funds.
- 6. The SADC's cost share grant to the County for the purchase of a development easement on the approved application shall be based on the final surveyed acreage of the area of the Property to be preserved outside of any exception areas, adjusted for proposed road rights-of-way, other rights-of-way or easements as determined by the SADC, and streams or water bodies on the boundaries as identified in Policy P-3-C.
- 7. The SADC shall enter into a Grant Agreement with the County in accordance with N.J.A.C. 2:76-6.18; and
- 8. All survey, title and all additional documents required for closing shall be subject to review and approval by the SADC; and
- 9. This approval is considered a final agency decision appealable to the Appellate Division of the Superior Court of New Jersey; and
- 10. This action is not effective until the Governor's review period expires pursuant to N.J.S.A. 4:1C-4f.

____12/5/2019_____ Date

mER

Susan E. Payne, Executive Director State Agriculture Development Committee

VOTE WAS RECORDED AS FOLLOWS:	
Douglas H. Fisher, Chairperson	YES
Cecile Murphy (rep. DEP Commissioner McCabe)	YES
Gina Fischetti (rep. DCA Commissioner Oliver)	YES
Ralph Siegel (rep. State Treasurer Muoio)	ABSENT
Jane Brodhecker	YES
Alan Danser, Vice Chairman	ABSENT
Scott Ellis	YES
Denis C. Germano, Esq.	ABSENT
Peter Johnson	YES
Brian Schilling (rep. Executive Dean Goodman)	ABSENT
James Waltman	YES

Wetlands

SchedleA



X:\counties\cumco\projects\Eberdale Farms (Lot 8) fww.mxd


FARMLAND PRESERVATION PROGRAM NJ State Agriculture Development Committee

Eberdale Farms (Lot 8) Block 4 Lots 8 (58.5 ac); 8.01 (24.6 ac) & 8.02 (10.4 ac) Block 2 Lot 10 (12.0 ac) Gross Total = 105.5 ac Stow Creek Twp., Cumberland County

500 250 0 500 1,000 Feet

Sources: NJ Farmland Preservation Program Green Acres Conservation Easement Data NJDEP Wetlands Data NJOIT/OGIS 2015 Digital Aerial Image

DISCLAIMER: Any use of this product with respect to accuracy and precision shall be the sole responsibility of the user. The configuration and geo-relevenced location of parcel polygons in this data layer are approximate and were developed primarily for planning purposes. The geodectic accuracy and precision of the GIS data contained in this like and map shall not be, nor are intended to be, relied upon in matters requiring defineation and location of true ground horizontal and/or vertical controls as would be obtained by an actual ground survey conducted by a licensed Professional Land Surveyor



N

Wettends Legend: F - Freshweter Wettends L - Linear Wettends M - Wettends Modified for Agriculture T - Tidal Wettends N - Non-Wettends B - 300' Buffer W - Water


Schedult Preserved Farms and Active Applications Within Two Miles



FARMLAND PRESERVATION PROGRAM NJ State Agriculture Development Committee

Eberdale Farms (Lot 8) Block 4 Lots 8 (58.5 ac); 8.01 (24.6 ac) & 8.02 (10.4 ac) Block 2 Lot 10 (12.0 ac) Gross Total = 105.5 ac Stow Creek Twp., Cumberland County

2,000 1,000 0 2,000 4,000 6,000 Feet



N

Sources: NJ Familand Preservation Program Green Actes Conservation Easement Data NJOIT/OGIS 2015 Digital Aerial image

NOTE: The parel location and boundaries shown on this map are approximate and should not be construed to be a land survey as defined by the New Jersey Board of Professional Engineers and Land Surveyors

SADC County Pig Financial Status Schedule B

Cumberland County

										Base Grant				Competitive Funds						
				SADC Certified or	SADC Grant	SA	oc	Feder	al Grant	i i	liscal Year 11 liscal Year 13 liscal Year 17		1,500,000.00 1,000,000.00 1,000,000.00	N Fiscal Ye Fiscal Ye Fiscal Ye Fiscal Ye	ar 13 ar 17	3,000,000.00 5,000,000.00 5,000,000.00 2,000,000.00		Fund Balance 0.00 0.00 4,184,710.81 7,054,514.89		
SADC ID#	Farm	Acres	Pay	Negoliated Per Acre	Per	Cost Basis	Cost Share	Total Federal Grant	SADC Federal Grant	Encumbered	PV	Expended	Balance	Encumbered	PV	Expended	FY11 Balance	FY13 Balance	FY17 Balance	FY18 Balance
SADUIDA		Acres	AGLES	POT PALIN	ACTO	Colla la	onvarie	recerci Gram	Supporting and disc	Elication ou		ENG-INDU	3,500,000.00	LINGINDING		LANTING	Digitalities	Dalarioo		-Jana (jou
08-0174-PG	Russell, Velan M. (Ray, William Herry)	8,9000	8,9000	4,500.00	3,100.00	40,050.00	27,590,00							31,930.00	27,590,00	27,590.00		123,222.93		
	Shoemaker, Joseph C. & Betty P. #1	27,9980	27,9980	6,300.00	4,017.53	176,387.40	112,482,86							112,482.88	112,482,86	112,482.86		10,740.07		
06-0171-PG	Shoemaker, Joseph C, & Betty P. #2	57,2610	57.2610	5,600.00	3,700.00	320,661.60	211,865.70			203,253,25	203,253.25	203,253,25	798,748.75	8,612,45	8 612 45	8,612.45		2,127.62		
06-0164-PG	App, Bonnie L. #1	36,9010	36.9010	7,400.00	4,600,00	273,067.40	169,744.60			170.568.00	169,744.60	169,744,60	627,002.15					a	· ·	
08-0167-PG	App, Bonnie L. st sl. #2	115.3180	113.3250	6,300.00	4,050.00	713,947,50	458,966,25			498,408.50			130,593.65							
08-0173-PG	Coleman & Charlton (Fleetwood)	36.8220	36.8220	6,100.00	3,950.00	224,614.20	145,448.90			129,770.25	129,770,25	129,770.25	823.40	18,749,75	15,676,65	15,678,65			4,984,323.35	
08-0176-PG	Ale, Kenneth & Carol (Lot 2)	12.8330	12.8330	5.500.00	3,650,00	70,581.50	46,840.45							71,430.50	46,840,45	46,840.45			4,937,482.90	
	Baltinger, Frank P., III	69.2970	69.2920	6,300.00	4,050.00	436,539,60	280,632.60						-	287,833.50	280,632.60	280,632.60			4,650,850.30	
06-0182-PG	Baltinger, Shirley	39.0850	37,4490	5,275.00	3,537.50	197,543.48	132,475.84							142,101.38	132, 75.84	132,475.84			4,524,374.48	
06-0177-PG	Ale, Kenneth O. & Carol H. (Lot 7.02)	21.3860	21,3860	6.000.00	3,900.00	128,318.00	83,405.40							88,374.00	83,405.40	83,405.40			4,440,969.06	
06-0149-PG	Casper, Todd & Margret (Lot 9.05)	32.3370	32,3150	4,800.00	3,280,00	155,112.00	105,993.20							111,487.20	105,993.20	105,993.20			4,334,975.86	
	Eachus, T. Glenn, Ella M., Travis & Rebekah	51.7310	51,7310	5,300.00	3,550,00	274,174.30	183,645,05							183,890.00	183,645.05	183,645.05			4,151,330.81	
05-0188-PG	Homan, Garry & Diane	48,3020	44,4820	4,900,00	3,340.00	217,981.80	148,569.88							148,569.88	148,569.88	148,569.88			4,002,760.93	
	A&A Likanchuk Enterprises (Likanchuk, John)	45.7200	45,4690	4,700.00	3,220.00	213,704.30	146,410.18			823,40	823.40	823.40		145,586.78	145,586.78	145,586.78			3,857,174.15	
08-0193-PG	Mehaffey, Robert	120,5100	120.5100	4,000.00	2,800.00	482,040.00	337,428,00							337,428.00					3,519,748.15	
	Cedar Rose Winery	31,2450	31,2390	7,100.00	4,450.00	221,796,90	139,013.55							142,088.50	139,013.55	139,013.55			3,380,732.60	
	Sparacio, Jr. Anthony & Sparacio, III Anthony	20,3680	20.3680	7,600.00	4,700.00	154,796.80	95,729.60							94,423.00	95,729.60	95,729.60			3,285,003.00	
06-0185-PG	Sparacio, Anthony III & Anthony, Jr (Lot 40)	12,1060	12.1060	5,000.00	3,400.00	60,530.00	41,160,40							41,160.40	41,160.40	41,160,40			3,243,842.60	
	M. R. Dickinson & Son, Inc.	61.7400	61,7400	5,100.00	3,450.00	314,874.00	213,003.00						4-64	213,003.00					3,030,839,60	
	Eberdale Farms (Lot 8)	101.5340	101.5340	5,800.00	3,800.00	588,897.20	385,829,20							385,829,20					2,645,010.40	
Closed	76	3,753,5160	3,666.4210			19,382,118.97	12,871,831.94	2,596,650.52	686,967.39											
Encumbered	4	399,1020	397.1090			2,099,758.70	1,395,226.45													
								Encumber Encumber Encumber	/Expended FY09 //Expended FY13 //Expended FY13 //Expended FY17 //Expended FY18	496,408.50	:	1,500,000.00 1,000,000.00 503,591.50		936,260.20		3,000,000.00 4,997,872.38 1,418,729.40		2,127.62	2,645,010.40	2,000,000.

Schedule C

State Agriculture Development Committee SADC Final Review: Development Easement Purchase

		Thendele Denma /Let 9	١	
		Eberdale Farms (Lot 8))	
		06- 0199-PG		
		County PIG Program		
		106 Acres		
Block 4	Lot 8	Stow Creek Twp.	Cumberland County	
Block 4	Lot 8.01	Stow Creek Twp.	Cumberland County	
Block 4	Lot 8.02	Stow Creek Twp.	Cumberland County	
Block 2	Lot 10	Stow Creek Twp.	Cumberland County	
SOILS:		Prime	93% * .15 = 13	1.95
		. Statewide	7% * .1 =	.70
			SOIL SCO	RE: 14.65
TILLABLE SOILS:		Cropland Harvested	98% * .15 = 14	. 70
		Other	2 % * 0 =	.00
			TILLABLE SOILS SCO	DRE: 14.70
FARM USE :	Wheat-Cash Other	Grain	81 acres 9 acres	Pasture

In no instance shall the Committee's percent cost share for the purchase of the development easement exceed 80% of the purchase price of the easement. This final approval is subject to the following:

- 1. Available funding.
- The allocation, not to exceed 0 Residual Dwelling Site Opportunities on the Premises subject to confirmation of acreage by survey.
- 3. Compliance with all applicable statutes, rules and policies.

5. Other:

. 0 н

- a. Pre-existing Nonagricultural Use:
- b. Exceptions: No Exceptions Requested
- c. Additional Restrictions: No Additional Restrictions
- d. Additional Conditions: No Additional Conditions
- e. Dwelling Units on Premises: Standard Single Family
- f. Agricultural Labor Housing Units on Premises: No Ag Labor Housing
- 6. The SADC's grant for the acquisition of the development easement is subject to the terms of the Agriculture Retention and Development Act, N.J.S.A. 4:1C-11 et seq., P.L. 1983, c.32, as ammended and N.J.A.C. 2:76-17.14.
- 7. Review and approval by the SADC legal counsel for compliance with legal requirements.

adc_flp_final_review_piga.rdf

STATE AGRICULTURE DEVELOPMENT COMMITTEE RESOLUTION FY2020R12(4) FINAL REVIEW AND APPROVAL OF A PLANNING INCENTIVE GRANT TO ALEXANDRIA TOWNSHIP for the PURCHASE OF A DEVELOPMENT EASEMENT On the Property of Kappus, William and Diane (Lot 9.02) ("Owners") SADC ID# 10-0426-PG Alexandria Township, Hunterdon County <u>N.J.A.C.</u> 2:76-17A. et seq.

DECEMBER 5, 2019

- WHEREAS, on August, 1, 2018 it was determined that the application for the sale of a development easement for the subject farm identified as Block 18, Lot 9.02, Alexandria Township, Hunterdon County, totaling approximately 30.4 gross acres hereinafter referred to as "the Property" (Schedule A) was complete and accurate and satisfied the criteria contained in N.J.A.C. 2:76-17.9(a) and the Township has met the Township Planning Incentive Grant ("PIG") criteria pursuant to N.J.A.C. 2:76-17A.6 7; and
- WHEREAS, the Owners have read and signed SADC Guidance Documents regarding Exceptions, Division of the Premises, and Non-Agricultural Uses; and
- WHEREAS, the targeted Property is located in the Township's Delaware River Project Area and in the Highlands Planning Area; and

WHEREAS, the Property includes:

- 1) zero (0) exceptions,
- 2) zero (0) housing opportunities
- 3) zero (0) Residual Dwelling Site Opportunity (RDSO)
- 4) zero (0) agricultural labor units
- 5) no pre-existing non-agricultural uses; and

WHEREAS, at the time of application, the Property was in hay production; and

- WHEREAS, pursuant to <u>N.I.A.C.</u> 2:76-17.11, on January 24, 2019 the SADC certified a development easement value of \$5,900 per acre based on zoning and environmental regulations in place as of 1/1/04 and \$3,900 per acre based on zoning and environmental regulations in place as of the current valuation date October, 2018; and
- WHEREAS, pursuant to <u>N.J.A.C.</u> 2:76-17.12, the Owner accepted the Township's offer of \$5,900 per acre for the development easement for the Property; and
- WHEREAS, pursuant to <u>N.J.A.C</u>. 2:76-17A.13, on April 10, 2019, the Alexandria Township Committee approved the application for the sale of development easement and a funding commitment of \$1,025 per acre; and

- WHEREAS, pursuant to <u>N.J.A.C.</u> 2:76-17A.13 on October 10, 2019, the County Agriculture Development Board passed a resolution granting final approval for the development easement acquisition on the Property; and
- WHEREAS, pursuant to <u>N.J.A.C.</u> 2:76-17A.13 on November 6, 2019, the County Board of Chosen Freeholders passed a resolution granting final approval and a commitment of funding for \$1,025 per acre to cover the local cost share; and

WHEREAS, the estimated cost share breakdown is as follows (based on 30.4 acres):

	<u>Total</u>	Per/	acre
SADC	\$1	117,040	(\$3,850/acre)
Township	\$	31,160	(\$1,025/acre)
County	\$	31,160	(\$1,025/acre)
Total Easement Pr	urchase \$	179,360.00) (\$5,900/acre)

- WHEREAS, the Township is requesting \$3,850 per acre or approximately \$117,040 and sufficient funds are available (Schedule B); and
- WHEREAS, pursuant to <u>N.J.A.C.</u> 2:76-17A.15, the County shall hold the development easement since the County is providing funding for the preservation of the farm; and
- WHEREAS, pursuant to <u>N.J.A.C.</u> 2:76-17A.14, the SADC shall approve a cost share grant for the purchase of the development easement on an individual farm subject to available funds and consistent with the provisions of <u>N.J.A.C.</u> 2:76-6.11; and
- WHEREAS, pursuant to <u>N.J.A.C.</u> 2:76-6.11, the SADC shall provide a cost share grant to the Township for up to 50% of the eligible ancillary costs for the purchase of a development easement which will be deducted from its PIG appropriation and subject to the availability of funds;

NOW THEREFORE BE IT RESOLVED:

- 1. The WHEREAS paragraphs set forth above are incorporated herein by reference.
- 2. The SADC grants final approval to provide a cost share grant to the Township for the purchase of a development easement on the Property, comprising approximately 30.4 gross easement acres, at a State cost share of \$3,850 per acre, (65.25% of certified easement value and purchase price), for a total grant of approximately \$117,040 pursuant to <u>N.J.A.C.</u> 2:76-6.11 and the conditions contained in (Schedule C).
- 3. Should additional funds be needed and grant funding be available, the grant may be adjusted to utilize unencumbered grant funds.

- 4. The SADC will be providing its grant directly to Hunterdon County, and the SADC shall enter into a Grant Agreement with the Township and County pursuant to N.J.A.C. 2:76-6.18, 6.18(a) and 6.18(b).
- 5. The SADC's cost share grant to the Township for the purchase of a development easement on the approved application shall be based on the final surveyed acreage of the area of the Property to be preserved outside of any exception areas, adjusted for proposed road rights-of-way, other rights-of-way or easements as determined by the SADC, and streams or water bodies on the boundaries as identified in Policy P-3-C.
- 6. All survey, title and all additional documents required for closing shall be subject to review and approval by the SADC; and
- 7. This approval is considered a final agency decision appealable to the Appellate Division of the Superior Court of New Jersey; and
- 8. This action is not effective until the Governor's review period expires pursuant to <u>N.J.S.A.</u> 4:1C-4f.

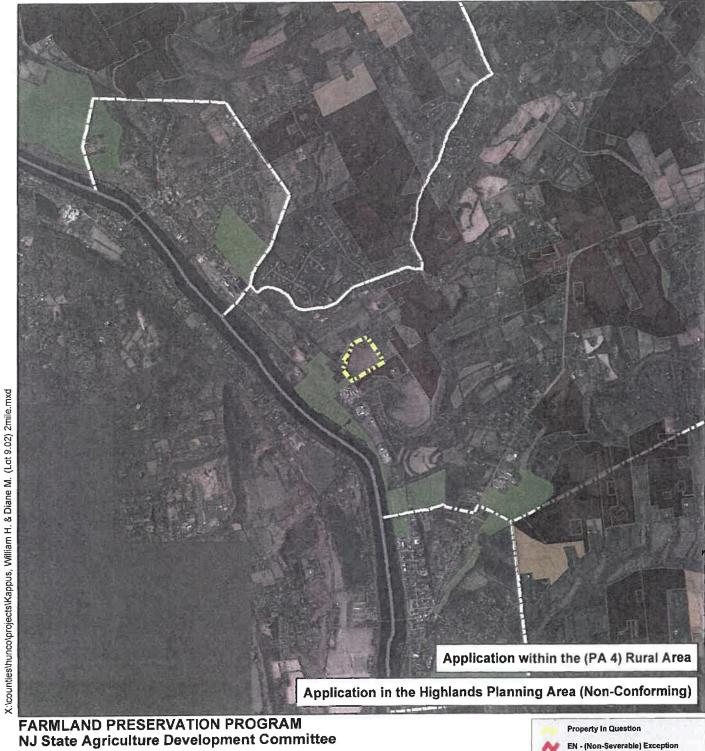
12/5/2019

Date

Susan E. Payne, Executive Director State Agriculture Development Committee

Jane BrodheckerYESAlan Danser, Vice ChairmanABSENTScott EllisYESDenis C. Germano, Esq.ABSENTPeter JohnsonYESBrian Schilling (rep. Executive Dean Goodman)ABSENT	VOTE WAS RECORDED AS FOLLOWS:	
Cecile Murphy (rep. DEP Commissioner McCabe)YESGina Fischetti (rep. DCA Commissioner Oliver)YESRalph Siegel (rep. State Treasurer Muoio)ABSENTJane BrodheckerYESAlan Danser, Vice ChairmanABSENTScott EllisYESDenis C. Germano, Esq.ABSENTPeter JohnsonYESBrian Schilling (rep. Executive Dean Goodman)ABSENT	Douglas H. Fisher, Chairperson	YES
Gina Fischetti (rep. DCA Commissioner Oliver)YESRalph Siegel (rep. State Treasurer Muoio)ABSENTJane BrodheckerYESAlan Danser, Vice ChairmanABSENTScott EllisYESDenis C. Germano, Esq.ABSENTPeter JohnsonYESBrian Schilling (rep. Executive Dean Goodman)ABSENT		YES
Jane BrodheckerYESAlan Danser, Vice ChairmanABSENTScott EllisYESDenis C. Germano, Esq.ABSENTPeter JohnsonYESBrian Schilling (rep. Executive Dean Goodman)ABSENT		YES
Junc DrouncerterAllowAlan Danser, Vice ChairmanABSENTScott EllisYESDenis C. Germano, Esq.ABSENTPeter JohnsonYESBrian Schilling (rep. Executive Dean Goodman)ABSENT	Ralph Siegel (rep. State Treasurer Muoio)	ABSENT
Scott EllisYESDenis C. Germano, Esq.ABSENTPeter JohnsonYESBrian Schilling (rep. Executive Dean Goodman)ABSENT	Jane Brodhecker	YES
Denis C. Germano, Esq.ABSENTPeter JohnsonYESBrian Schilling (rep. Executive Dean Goodman)ABSENT	Alan Danser, Vice Chairman	ABSENT
Peter JohnsonYESBrian Schilling (rep. Executive Dean Goodman)ABSENT	Scott Ellis	YES
Brian Schilling (rep. Executive Dean Goodman) ABSENT	Denis C. Germano, Esq.	ABSENT
bridit Schming (rep. Executive Dente Coolinnary	Peter Johnson	YES
James Waltman YES	Brian Schilling (rep. Executive Dean Goodman)	ABSENT
,	James Waltman	YES

Preserved Farms and Active Applications Within Two Miles



Kappus, William H. & Diane M. (Lot 9.02) Block 18 Lot 9.02 (30.4 ac) Gross Total = 30.4 ac Alexandria Twp. Hunterdon County

2,000 1,000 0 2,000 4,000 6,000 Feet



Sources: NJ Farmland Preservation Program Green Acres Conservation Essement Data NJOIT/OGIS 2015 Digital Aerial Image

NOTE: The percel location and boundaries shown on this map are approximate and should not be construed to be a land survey as defined by the New Jersey Board of Professional Engineers and Land Surveyors

July 27, 2018

Wetlands



Sources: NJ Farmland Preservation Program Green Acres Conservation Easement Data NJDEP Wetlands Data NJ Highlands Council Data NJOIT/OGIS 2015 Digital Acrial Image

DISCLAIMER: Any use of this product with respect to accuracy and precision shall be the sole responsibility of the user. The configuration and geo-referenced location of parcel polygons in this data sayer are approximate and were developed primarily for planning puts intended to be, relied upon in matters requiring delineation and location of true ground horizontal and/or vertical controls as would be obtained by an actual ground survey conducted by a licensed Professional Land Surveyor Wetlands Legend: F. Freshwater Wetlands L. Linceir Vetlands M. Wetlands Modified for Agriculture T. Ticial Wetlands N. Non-Wetlands B. - 300: Buffer W. Water

Schedule A

July 27, 2018

SADC Municipal Financial Status Schedule B

Alexandria Township, Hunterdon County

											Gra	ant	-
				SADC Certified		SAD	and the second sec		al Grant		Fiscal Year 09 Fiscal Year 11 Fiscal Year 13 Fiscal Year 17 Fiscal Year 19		750,000.00 500,000.00 500,000.00 250,000.00 500,000.00
0100101	Farm	A	Pay Acres	or Negotiated Per Acre	SADC Grant Per Acre	Cost Basis	Cost Share	Total Federal Grant	SADC Federal Grant	Encumbered	PV	Expended	Balance
SADC ID#	l Farm	Acres	Acres	FERACIE	FEADE	100313	Sildie	redarar Grant	1 ductor Orant	Lincombered		LApendou	2,500,000.00
10-0275-PG	Rosenfield	26.2390	25,1570	9,400.00	5,640.00	236,475.80	141,885.48		a ander en la constata da una const	141,885.48	141,885.48	141,885.48	2,358,114.52
10-0332-PG	Kappus	17.9850	17.9850	7,650.00	4,725.00	137,585.25	84,979.13			84,979.13	84,979.13	84,979,13	2,273,135.39
10-0343-PG	Hahola North	42.3150	42.3150	8,300.00		351,214.50	213,690.75			213,690.75	213,690.75	213,690.75	2,059,444.64
10-0347-PG	Hahola South	14,2880	13.9650	9,300.00		129,874.50	77,924.70			77,924.70	77,924.70	77,924.70	1,981,519.94
10-0352-PG	Jacobson	29.4480	28.6780	11,500.00		329,797.00	197,878.20		1.55	203,191.20	197,878.20	197,878.20	1,783,641.74
10-0371-PG	Kluber, Peter W. & Ellen	50.6610	50.5970	9,700.00		490,790.90	294,474.54			306,132.00	294,474.54	294,474.54	1,489,167.20
10-0369-PG	Alexandria Twp. (B11, L16)	79.2280	79.2280	5,137.63		407,044.15	274,826.88			279,207.99	274,826.88	274,826.88	1,214,340.32
10-0358-PG	Grefe, P & L (Lot 14)	18.2320	18.2320	9,900.00		180,496.80	108,298.08			105,138.00	108,298.08	108,298.08	1,106,042.24
10-0359-PG	Grefe, P & L (Lot 14.01)	25.0510	25.0510	9,500.00	5,700.00	237,984.50	142,790.70			143,526.00	142,790.70	142,790.70	963,251.54
10 0000 0	Grefe ancillary											7,365.00	955,886.54
10-0417-PG	Miller, Alice C.	63.9030	63.9030	7,700.00	4,750.00	492,053.10	303,539,25			310,175.00	303,539.25	303,539.25	652,347.29
10-0426-PG	Kappus, W.H. & D.M. (Lot 9.02)	30,4000	30.4000	5,900.00		179,360.00	107,616.00			117,040.00			535,307.29
	·				-								
-													
<u> </u>													
Closed	10	367.3500	365.1110			2,993,316.500	1,840,287.704						
Encumbered	1	30.4000	30.4000			179,360.00	107,616.00						
									ber/Expended FY09			750,000.00	
									ber/Expended FY11 ber/Expended FY13			500,000.00 500,000.00	
									ber/Expended FY17			97,652.71	35,307.29
									ber/Expended FY19			37,032.11	500,000.00
								Lindelin	Tota				535,307.29

64

۰.

Schedule C

State Agriculture Development Committee SADC Final Review: Development Easement Purchase

Kappus, William H. & Diane M. (Lot 9.02) 10- 0426-PG PIG EP - Municipal 2007 Rule 30 Acres Hunterdon County Alexandria Twp. Block 18 Lot 9.02 248 * 0 .00 Other SOILS: 338 * .15 4.95 Prime 4.30 438 * Statewide .1 = SOIL SCORE: 9.25 718 * 10.65 Cropland Harvested .15 = TILLABLE SOILS: 298 * 0 -.00 Woodlands TILLABLE SOILS SCORE: 10.65 29 acres Corn-Cash Grain FARM USE:

In no instance shall the Committee's percent cost share for the purchase of the development easement exceed 80% of the purchase price of the easement. This final approval is subject to the following:

- 1. Available funding.
- 2. The allocation, not to exceed 0 Residual Dwelling Site Opportunities on the Premises subject to confirmation of acreage by survey.
- 3. Compliance with all applicable statutes, rules and policies.
- 5. Other:
 - a. Pre-existing Nonagricultural Use:
 - b. Exceptions: No Exceptions Requested
 - c. Additional Restrictions: No Additional Restrictions
 - d. Additional Conditions: No Additional Conditions
 - e. Dwelling Units on Premises: No Dwelling Units
 - f. Agricultural Labor Housing Units on Premises: No Ag Labor Housing
- 6. The SADC's grant for the acquisition of the development easement is subject to the terms of the Agriculture Retention and Development Act, N.J.S.A. 4:1C-11 et seq., P.L. 1983, c.32, as ammended and N.J.A.C. 2:76-17.14.
- 7. Review and approval by the SADC legal counsel for compliance with legal requirements.

adc_flp_final_review_piga.rdf

STATE AGRICULTURE DEVELOPMENT COMMITTEE RESOLUTION FY2020R12(5) FINAL REVIEW AND APPROVAL OF A PLANNING INCENTIVE GRANT TO Mannington TOWNSHIP for the PURCHASE OF A DEVELOPMENT EASEMENT On the Property of Holladay, Charlotte ("Owner") SADC ID#17-0202-PG Mannington Township, Salem County <u>N.J.A.C.</u> 2:76-17A. et seq.

December 5, 2019

- WHEREAS, on July 9, 2018, it was determined that the application for the sale of a development easement for the subject farm identified as Block 4, Lot 14, Mannington Township, Salem County, totaling 19.290 surveyed acres hereinafter referred to as "the Property" (Schedule A) was complete and accurate and satisfied the criteria contained in <u>N.J.A.C.</u> 2:76-17.9(a) and the Township has met the Township Planning Incentive Grant ("PIG") criteria pursuant to <u>N.J.A.C.</u> 2:76-17A.6 7; and
- WHEREAS, the Owner read and signed SADC Guidance Documents regarding Exceptions, Division of the Premises, and Non-Agricultural Uses; and
- WHEREAS, the targeted Property is located in the Township's Project Area; and
- WHEREAS, the Property includes no exception areas, resulting in 19.290 acres to be preserved; and

WHEREAS, the Property includes

- 1) zero exception areas
- 2) one (1) existing single family residential unit
- 3) zero (0) Residual Dwelling Site Opportunity (RDSO)
- 4) zero (0) agricultural labor units
- 5) a pre-existing non-agricultural use for the repair of farm equipment and vehicles within an existing barn and 0.29 acre area to be delineated on the survey and restricted by the deed of easement (Schedule A).
- WHEREAS, during the SADC's preparation of this Final Approval, the township notified SADC that there was a pre-existing non-agricultural use that their planning board had approved a variance for; and
- WHEREAS, it is the opinion of the SADC state Review Appraiser that this change does not impact the SADC certified value; and
- WHEREAS, at the time of application, the Property was in soybean production; and
- WHEREAS, pursuant to <u>N.J.A.C.</u> 2:76-17.11, on December 6, 2018, the SADC certified a development easement value of \$5,900 per acre based on zoning and environmental regulations in place as of the current valuation date September 6, 2018; and

- WHEREAS, pursuant to <u>N.J.A.C.</u> 2:76-17.12, the Owner accepted the Township's offer of \$5,900 per acre for the development easement for the Property; and
- WHEREAS, pursuant to <u>N.J.A.C</u>. 2:76-17A.13, on October 3, 2019, the Mannington Township Committee approved the application for the sale of development easement and a funding commitment of \$1,025 per acre, and
- WHEREAS, pursuant to <u>N.J.A.C.</u> 2:76-17A.13 on September 25, 2019, the County Agriculture Development Board passed a resolution granting final approval for the development easement acquisition on the Property; and
- WHEREAS, pursuant to <u>N.J.A.C.</u> 2:76-17A.13 on September 18, 2019, the County Board of Chosen Freeholders passed a resolution granting final approval and a commitment of funding for \$1,025 per acre to cover the local cost share; and

WHEREAS, the estimated cost share breakdown is as follows (based on 19.29 surveyed acres):

	<u>Total</u>	<u>Per/acre</u>
SADC	\$74,266.50	(\$3,850/acre)
Salem County	\$19,772.25	(\$1,025/acre)
Mannington Township	\$19,772.25	(\$1,025/acre)
Total Easement Purchase	\$113,811	(\$5,900/acre)

- WHEREAS, the Township is requesting \$3,850 per acre or approximately \$78,266.50 and sufficient funds are available (Schedule B); and
- WHEREAS, pursuant to N.J.A.C. 2:76-17A.15, the County shall hold the development easement since the County is providing funding for the preservation of the farm; and
- WHEREAS, pursuant to <u>N.J.A.C.</u> 2:76-17A.14, the SADC shall approve a cost share grant for the purchase of the development easement on an individual farm subject to available funds and consistent with the provisions of <u>N.J.A.C.</u> 2:76-6.11; and
- WHEREAS, pursuant to <u>N.J.A.C.</u> 2:76-6.11, the SADC shall provide a cost share grant to the Township for up to 50% of the eligible ancillary costs for the purchase of a development easement which will be deducted from its PIG appropriation and subject to the availability of funds;

NOW THEREFORE BE IT RESOLVED:

- 1. The WHEREAS paragraphs set forth above are incorporated herein by reference.
- 2. The SADC grants final approval to provide a cost share grant to the Township for the purchase of a development easement on the Property, comprising approximately 19.29 surveyed easement acres, at a State cost share of \$3,850 per acre, (65.25% of certified easement value and purchase price), for a total grant of approximately \$74,266 pursuant

to N.I.A.C. 2:76-6.11 and the conditions contained in (Schedule C).

- 3. Should additional funds be needed and grant funding be available, the grant may be adjusted to utilize unencumbered grant funds.
- The SADC will be providing its grant directly to Salem County, and the SADC shall enter into a Grant Agreement with the Township and County pursuant to <u>N.J.A.C.</u> 2:76-6.18, 6.18(a) and 6.18(b).
- 5. The SADC's cost share grant to the Township for the purchase of a development easement on the approved application shall be based on the final surveyed acreage of the area of the Property to be preserved outside of any exception areas, adjusted for proposed road rights-of-way, other rights-of-way or easements as determined by the SADC, and streams or water bodies on the boundaries as identified in Policy P-3-C.
- 6. All survey, title and all additional documents required for closing shall be subject to review and approval by the SADC; and
- 7. This approval is considered a final agency decision appealable to the Appellate Division of the Superior Court of New Jersey; and
- This action is not effective until the Governor's review period expires pursuant to <u>N.J.S.A</u>. 4:1C-4f.

Bre E. P

Date

Susan E. Payne, Executive Director State Agriculture Development Committee

VOTE WAS RECORDED AS FOLLOWS:	
Douglas H. Fisher, Chairperson	YES
Cecile Murphy (rep. DEP Commissioner McCabe)	YES
Gina Fischetti (rep. DCA Commissioner Oliver)	YES
Ralph Siegel (rep. State Treasurer Muoio)	ABSENT
Jane Brodhecker	YES
Alan Danser, Vice Chairman	ABSENT
Scott Ellis	YES
Denis C. Germano, Esq.	ABSENT
Peter Johnson	YES
Brian Schilling (rep. Executive Dean Goodman)	ABSENT
James Waltman	YES

Wetlands



FARMLAND PRESERVATION PROGRAM NJ State Agriculture Development Committee

Charlotte Holladay Block 4 Lot 14 (20.54 ac) Gross Total - 20.54 ac Mannington Twp. Salem County

200 100 0 200

Sources: NJ Farmland Preservation Program Green Acres Conservation Easement Data NJDEP Wetlands Data NJO:T/OGIS 2015 Digital Aerial Image

DISCLAIMER: Any use of this product with respect to accuracy and precision shall be the sole responsibility of the user. The configuration and gos-referenced location of praced polygons in this data layer are as exproximate and ware developed map shall note. not are intended to be, relied upon in matters requiring deliveration and location of true ground horizontal and/or vertical controls as would be obtained by an actual ground survey conducted by a licensed Professional Land Surveyor

400 Feet

Property In Question
 Wetlands Boundaries
 Primary - Limited Access
 Federal or State Hwys
 County Roads
 Municipal/Local Roads

N

Johe dule A

Wetlands Legend: F - Freshwater Wetlands L - Linear Wetlands M - Wetlands Modified for Agriculture T - Tidaj Wetlands N - Non-Wetlands W - Water






FARMLAND PRESERVATION PROGRAM NJ State Agriculture Development Committee

Charlotte Holladay Block 4 Lot 14 (20.54 ac) Gross Total - 20.54 ac Mannington Twp. Salem County

2,000 1,000 0 2,000 4,000 6,000 Feet

NOTE: The parcel location and boundaries shown on this map are approximate and should not be construed to be a land survey as defined by the New Jersey Board of Professional Engineers and Land Surveyors



N

Sources: NJ Farmland Preservation Program Green Acres Conservation Easement Data NJOIT/OGIS 2015 Digital Aerial Image

October 1, 2019

SADC Municipal Pig Financial Status Schedule B

Mannington Township, Salem County

											Gra	nt	
				SADC Certified or	SADC Grant	SAD	c	Federa	Grant		Fiscal Year 09 Fiscal Year 11 Fiscal Year 13 Fiscal Year 18 Fiscal Year 19		500,000.00 500,000.00
SADC ID#	Farm	Acres	Pay Acres	Negotiated Per Acre	Per Acre	Cost Basis	Cost Share	Total Federal Grant	SADC Federal Grant	Encumbered	PV	Expended	Balance
17-0203-PG 17-0202-PG	Duffy, Diane Carol & Paul Charles (L 16.03) Holladay, Charlotte	24.8000 19.2900	24.8000 19.2900	5,100.00 5,900.00	2,400.00 3,850.00	126,480.00 113,811.00	59,520.00 74,266.50	66,960.00	26,040.00	59,520.00 74,266.50			1,000,000.00 940,480.00 866,213.50
		" o _ '''								·· ·			
													• •
Closed	0				9.19					ti beliti di	thins and the to	e geloongeleis op it ene oostelee	
Encumbered	2	44.0900	44.0900			240,291.00	133,786.50		26,040.00 Expended FY09	_			
								Encumber	Expended FY11				-
									Expended FY13		-		366,213.50
									Expended FY18 Expended FY19				500,000.00
									Total				866,213.50

S:\Fiscal\FISCAL Municipal PIG Funding Status

December 5, 2019

÷

State Agriculture Development Committee SADC Final Review: Development Easement Purchase

chedule ()

	PIG	Holladay, Charlott 17- 0202-PG EP - Municipal 200 21 Acres				
Block 4	Lot 14	Mannington Twp.	Salem Cou	inty		
SOILS:		Other	1%* 0		00	
		Prime	48 * .1	5 =	.60	
		Statewide	95% * .1	=	9.50	
				SOIL	SCORE :	10,10
TILLABLE SOILS:		Cropland Harvested	99.5% * .1	5 =	14.93	
		Woodlands	.5%* 0	=	.00	
			TILLABLE	SOILS	SCORE :	14.93
FARM USE:	Soybeans-Cas	sh Grain	acres			

In no instance shall the Committee's percent cost share for the purchase of the development easement exceed 80% of the purchase price of the easement. This final approval is subject to the following:

- 1. Available funding.
- The allocation, not to exceed 0 Residual Dwelling Site Opportunities on the Premises subject to confirmation of acreage by survey.
- 3. Compliance with all applicable statutes, rules and policies.
- 5. Other:
 - a. Pre-existing Nonagricultural Use:

Equipment and vehicle repair on approximately 0.29 acre

- b. Exceptions: No Exceptions Requested
- c. Additional Restrictions: No Additional Restrictions
- d. Additional Conditions: No Additional Conditions
- e. Dwelling Units on Premises: Standard ^{\$}Single Family
- f. Agricultural Labor Housing Units on Premises: No Ag Labor Housing
- 6. The SADC's grant for the acquisition of the development easement is subject to the terms of the Agriculture Retention and Development Act, N.J.S.A. 4:1C-11 et seq., P.L. 1983, c.32, as ammended and N.J.A.C. 2:76-17.14.
- 7. Review and approval by the SADC legal counsel for compliance with legal requirements.

adc_flp_final_review_piga_rdf

STATE AGRICULTURE DEVELOPMENT COMMITTEE RESOLUTION #FY2020R12(6)

Request for Division of Premises Traveling Butcher, L.L.C.

December 5, 2019

Subject Property: Block 32, Lot 3 Block 40.01, Lot 3 East Amwell Township, Hunterdon County 152.4 Acres

WHEREAS, Traveling Butcher, L.L.C., hereinafter "Owner", is the record owner of Block 32, Lot 3, and Block 40.01, Lot 3 in East Amwell Township, Hunterdon County, by deed dated May 23, 2013, and recorded in deed book 2310, page 752, in the Hunterdon County Clerk's Office, totaling approximately 152.4 acres, hereinafter referred to as the "Premises" (as shown on Schedule "A"); and

WHEREAS, Jon and Robin McConaughy are the principals of Traveling Butcher, L.L.C.; and

- WHEREAS, the development easement on the premises was conveyed to the Township of East Amwell by the previous owner, Joseph Sowsian, pursuant to the Agriculture Retention and Development Act, <u>N.J.S.A</u>. 4:1C-11 <u>et seq</u>., PL 1983, as a Deed of Easement dated April 7, 1998, and recorded in the Hunterdon County Clerk's Office in Deed Book 1185, Page 79; and
- WHEREAS, the development easement on the premises, was assigned to the Hunterdon County Agriculture Development Board on December 30, 1999; and
- WHEREAS, on June 14, 2019, the SADC received a request for a division of the Premises from the Hunterdon CADB on behalf of the Owner; and
- WHEREAS, the Owner proposes to divide the Premises along Orchard Road, creating an approximately 76-acre parcel on the north side of Orchard Road (Parcel-A) and a 76-acre parcel on the south side of Orchard Road (Parcel-B) as shown in Schedule "A"; and
- WHEREAS, the Owner intends to retain ownership of Parcel -B and to transfer Parcel-A, to the current tenant Kara Paolino, hereinafter "Purchaser"; and
- WHEREAS, Jon and Robin McConaughy operate Double Brook farm which consists of over 700-acres of owned and leased ground in Mercer and Hunterdon County used to raise livestock in support of their market and restaurant; and
- WHEREAS, the Purchaser has leased the property for four years and has utilized approximately 35 acres of Parcel-A for various agricultural endeavors including vegetables, goats, chickens and an equine rescue operation; and
- WHEREAS, paragraph 15 of the Deed of Easement states that no division of the Premises shall be permitted without the joint approval in writing of the Grantee (Hunterdon CADB) and the Committee; and

- WHEREAS, in order to grant approval, the Grantee and the SADC must find that the division is for an agricultural purpose and will result in agriculturally viable parcels such that each parcel is capable of sustaining a variety of agricultural operations that yield a reasonable economic return under normal conditions, solely from the parcel's agricultural output; and
- WHEREAS, the Deed of Easement for the Premises identifies one existing single-family residence, no existing agricultural labor units, no RDSO's and no exception areas; and
- WHEREAS, the resulting Parcel-A is an approximately 76-acre property that is 79% (60.5acres) tillable with 56% (41.5 acres) important soils, as defined by the NJ Natural Resources Conservation Service; and
- WHEREAS, the resulting Parcel-A is improved with a single-family residence and several outbuildings; and
- WHEREAS, the resulting Parcel-B is an approximately 76-acre property that is 65% tillable (50 acres) with 26% (19.7 acres) important soils, as defined by the NJ Natural Resources Conservation Service; and
- WHEREAS, an additional 45 acres (60%) of Parcel-B consist of high-quality soils but are listed as lower quality in the soil survey due solely to steeper (6-12%) slopes listed for those fields; and
- WHEREAS, staff conducted a site visit and confirmed that while certain spots of the field include slopes of 6-12% there are large portions of these fields with lesser slopes that are readily available for a variety of agricultural operations; and
- WHEREAS, the resulting Parcel-B is improved with a barn; and
- WHEREAS, the primary outputs of the Premises have historically been livestock, hay, pasture and equine; and
- WHEREAS, the Owner purchased the Premises to increase acreage of pasture land for its beef cattle operation; and
- WHEREAS, the Owner has found better grazing options for the cattle portion of its operation and as a result rents a portion of the Premises to the purchaser while utilizing the remainder for hay production for its sheep production; and
- WHEREAS, the Purchaser began her operation on 35 acres of the Premises as a non-profit equine rescue in 2014; and
- WHEREAS, the Purchaser would like to expand the farm operation to include commercial production of purebred Angora goats, used for fleece, commercial egg production and hay; and
- WHEREAS, the Purchaser has submitted a business plan setting forth her proposal to diversify and intensify the current operation through increased production of Angora goats for high end organic fleece production, and sale of youngstock and by adding a flock of egg laying hens to the farm; and

- WHEREAS, the Purchaser has approximately 16 breeding goats onsite and would like to expand to 50 breeders which would yield an average of 75 offspring annually; and
- WHEREAS, the Purchaser proposes to sell purebred youngstock as well as fleece from the goats and has provided a letter of intent to purchase the fleece from a NYC home décor company, attached Schedule "B"; and
- WHEREAS, the Purchaser proposes to have 400 laying hens onsite for commercial egg production for CSA and restaurant sales and has provided a contract with a restaurant in NYC to provide them with 50 dozen eggs weekly, attached Schedule "C"; and
- WHEREAS, the Purchaser proposes to reseed and amend the soils on approximately 30-35 acres to produce a high-quality hay product for her livestock and to sell; and
- WHEREAS, the Purchaser would need to make substantial capital improvements to the Premises, including construction of a new pole barn, fencing, improved livestock watering systems and hayfield improvements, in order to support increased production; and
- WHEREAS, the overall costs of these improvements is estimated at just over \$100,000, and the Purchaser is only willing to make this type of investment on land she owns; and
- WHEREAS, the SADC makes the following findings related to its determination of whether the division will result in agriculturally viable parcels, such that each parcel is capable of sustaining a variety of agricultural operations that yield a reasonable economic return under normal conditions, solely from the parcel's agricultural output:

Parcel-A contains significant acreage of tillable, quality soils (56% important soils) consisting of approximately 60.5-acres (79%) of tillable ground, improved with a single-family home and outbuildings; and

Parcel-B, contains significant acreage of tillable, quality soils, when adjusted for actual site conditions related to slope and field areas available for a variety of agricultural activities, consisting of approximately 50-acres (65%) tillable ground; and

- WHEREAS, the SADC makes the following findings related to its determination of whether the division meets the agricultural purpose test:
 - 1) The proposed sale of Parcel-A to a to the current tenant farmer, facilitates the expansion and long-term business planning strategy of the operator;
 - 2) The sale of Parcel-A to the Purchaser expands, diversifies and intensifies the crops that have historically been the output of the Premises; and
- WHEREAS, the Hunterdon CADB, hereinafter "CADB", approved this request at its June 13, 2019, meeting; and

NOW THEREFORE BE IT RESOLVED:

1. The WHEREAS paragraphs above are incorporated herein by reference.

2. The SADC finds that the division, as described herein, for the purpose of selling Parcel-A to the current tenant farmer, to expand her operation to include commercial egg and angora fleece production is for an agricultural purpose.

3. The SADC finds that Parcels A and B are agriculturally viable parcels capable of sustaining a variety of agricultural operations that yield a reasonable economic return under normal conditions.

4. The SADC approves the division of Premises as follows:

Parcel-A – Block 32, Lot 3 (approximately 76 acres) with one existing singlefamily residence, as shown on Schedule "A".

Parcel-B – Block 40.01, Lot 3 (approximately 76 acres) with no existing housing or housing opportunities, as shown on Schedule "A".

5. This approval is valid for a period of three years from the date of this resolution; and

6. Eligible funding for state soil and water conservation cost share practices shall be reallocated to the respective parcels.

7. This approval is non-transferable.

8. This approval is considered a final agency decision appealable to the Appellate Division of the Superior Court of New Jersey.

9. This action is not effective until the Governor's review period expires pursuant to <u>N.J.S.A.</u> 4:1C-4f.

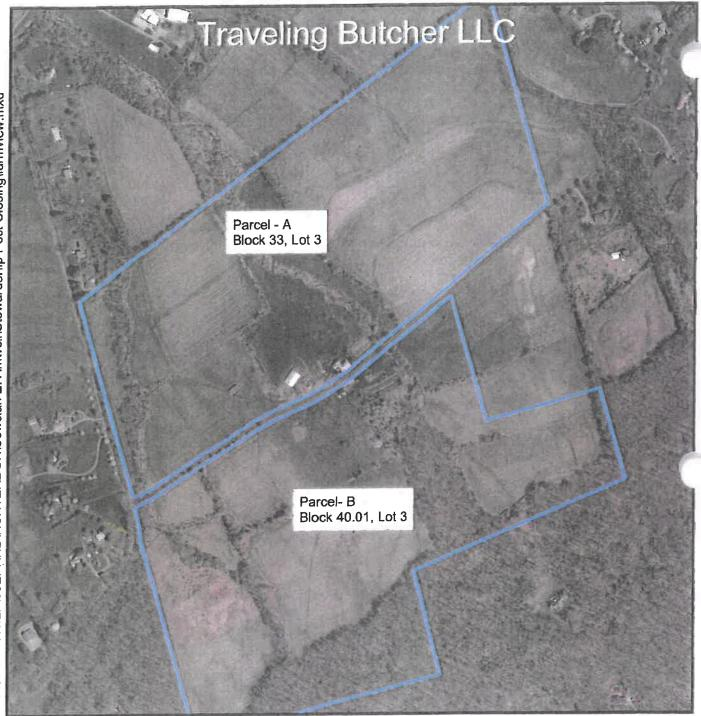
12/5/2019 Date

Ser Ser

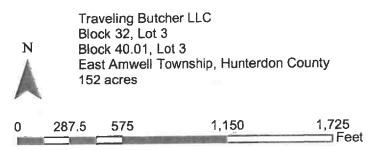
Susan E. Payne, Executive Director State Agriculture Development Committee

VOTE WAS RECORDED AS FOLLOWS:	
Douglas H. Fisher, Chairperson	YES
Cecile Murphy (rep. DEP Commissioner McCabe)	YES
Gina Fischetti (rep. DCA Commissioner Oliver)	YES
Ralph Siegel (rep. State Treasurer Muoio)	ABSENT
Jane Brodhecker	YES
Alan Danser, Vice Chairman	ABSENT
Scott Ellis	YES
Denis C. Germano, Esq.	ABSENT
Peter Johnson	YES
Brian Schilling (rep. Executive Dean Goodman)	ABSENT
James Waltman	YES

Schedule "A"



FARMLAND PRESERVATION PROGRAM NJ State Agriculture Development Committee



 Farmland Preservation Program
 State

 PRESERVED EASEMENT
 PRESERVED EASEMENT / NR

 PRESERVED EASEMENT / NR
 PRESERVED EASEMENT / NR

 PRESERVED EASEMENT / NR
 PRELIMINARY APPROVAL

 PRELIMINARY APPROVAL
 PRELIMINARY APPROVAL

 ACTIVE APPLICATION
 PRESERVED

 TARGETED FARM
 Base

 INACTIVE APPLICATION
 PRESERVED

 NO CORRESPONDING DATA
 PRESERVED/FEDERALLY FUNDED

State Planning Areas (PA1) METRO A2) SUBUR (PA3) FRINGE PA4) RURAL PA46) RURAL ENV SENS PA5) ENV SENS ASD) ENV. SE P10) PINELANDS PARK MEITARY EW JERSEY MEADOW WATER Base Map County I wel Kinsum Highlands Planning A Ighlanda Pres

11/25/2019

Schedule "B"

Le Grand Mogol 77 Water St, 9th Floor New York, NY 10005

November 13, 2019

Le Grand Mogol would like the opportunity to purchase raw mohair for their future home goods line.

We have worked with Ms Paolino since June 2016 on a number of projects at the Estates that she manages and know her dedication along with her persistence to succeed and her work ethics.

On hearing of her new endeavor in to the fiber business we have discussed at length the possibility of purchasing raw mohair direct from her farm, Pastures Green. We are an interior design company branching out to create a future home goods line, namely throw pillows that we are planning to use mohair to trim.

Our goal is to purchase raw mohair by the pound and we foresee the purchasing approx. 200-250lbs the first year from Pastures Green.

We understand that Ms. Paolino has plans to develop her own Accessory line with Pastures Green fiber but as our own endeavor brings success we hope to collaborate with her to expand and continue producing fiber for our needs.

Aleuschen

Alexia Leuschen CEO Le Grand Mogol 212-960-3606

Schedule "C"



This is a letter of intent that Piccola Cucina Restaurant would like to do business with Pastures Green.

We are hoping to buy 50 dozen organic, pasture raised eggs a week at \$6 per dozen

We have worked with Kara Paolino for 3 years in partnership with a restaurant she manages in Red lodge MT.

We are confident that she will bring success to Pastures Green and we look forward to doing business with her.

Philip Guardione Head Chef and Owner

Piccolo Cucina By Philip - Prince Street 184 / Spring Street 196 / Thompson street 75 +1. 212.625.3200 - 10012 New York - USA

STATE AGRICULTURE DEVELOPMENT COMMITTEE

RESOLUTION FY2020R12(7)

Fee Simple Transfer Approval – Nonprofit Program

Muckshaw Preserve (The Nature Conservancy to Ridge and Valley Conservancy)

December 5, 2019

Subject Properties:	Block 1001, Lot 30
y *	Fredon Township, Sussex County
	Block 153, Lots 33 and 33.01
	Andover Township, Sussex County
	197.864 Acres

(Parcel A)

Block 801, Lot 33 Block 1001, Lot. 1.01 Fredon Township, Sussex County 132.099 Acres (Parcel B)

- WHEREAS, the Nature Conservancy (TNC) is the owner of the following properties located in Sussex County Block 1001, Lot 30 Fredon Township, and Block 153, Lots 33 and 33.01 Andover Township (Parcel A) and Block 801, Lot 33 and Block 1001, Lot 1.01 Fredon Township (Parcel B) (Schedule A);
- WHEREAS, a development easement on Parcel A was conveyed to the SADC pursuant to the Agriculture Retention and Development Act, <u>N.J.S.A</u>. 4:1C-11, et seq. (ARDA) by Deed of Easement dated March 26, 2001 (Schedule B-1, B-2); and
- WHEREAS, a development easement on Parcel B was conveyed to the SADC pursuant to ARDA by Deed of Easement dated April 25, 2002 (Schedule C-1, C-2); and
- WHEREAS, paragraph 23 through 26 in both Deeds of Easement set forth obligations on property interest transfers; and

- WHEREAS, under paragraph 24 in both Deeds of Easement, the grantor shall not sell, lease, exchange or donate the land unless: (a) the land will continue to be maintained for agricultural use and production; (b) the SADC is notified the restricted farm is being offered for sale; and (c) the SADC approves the transfer in writing prior to the grantor's offering for conveyance of any of its interest in the land; and
- WHEREAS, pursuant to agreement dated March 19, 2019, TNC agreed to convey its fee simple interest in Parcels A and B to RVC; and
- WHEREAS, RVC intends to enter a lease with the Foodshed Alliance for the purpose of implementing its Sustainable Agriculture Enterprise (SAgE) project on Parcels A and B pursuant to its solicitation of applications for interested farmers (Schedule D); and
- WHEREAS, under the SAgE project, the Foodshed Alliance would sublease individual plots to sustainable farm businesses at affordable rates; and
- WHEREAS, SADC staff has reviewed the proposed fee transfer deed from TNC to RVC, lease between RVC and Foodshed Alliance, and sublease between the Foodshed Alliance and Sussex County Community College; and
- WHEREAS, under paragraph 25 in both Deeds of Easement, the grantor agrees to pay SADC 50% of its net proceeds in the event that it sells any interest in the preserved farm (reimbursement clause); and
- WHEREAS, TNC intends to transfer its fee simple interest in both Parcel A and Parcel B with no monetary consideration; and
- WHEREAS, TNC is requesting SADC approval for the transfer of its fee simple interest in Parcels A and B to RVC;
- NOW THEREFORE BE IT RESOLVED, all the above WHEREAS paragraphs are incorporated herein by reference; and
- BE IT RESOLVED, that the SADC finds that both Parcel A and Parcel B will continue to be maintained for agricultural use and production after the fee simple interest in both parcels is transferred to RVC as set forth above; and
- BE IT FURTHER RESOLVED, that the SADC hereby approves the transfer of TNC's fee simple interest in Parcel A and in Parcel B to RVC; and

- BE IT FURTHER RESOLVED, that the deed transferring TNC's fee simple interest in Parcel A and Parcel B to RVC shall specifically reference paragraphs 23 through 26 of the Deeds of Easement so that (1) the provisions remain intact for a future transfer, and (2) future landowners are on notice of those provisions; and
- BE IT FURTHER RESOLVED, that this action is not effective until the Governor's review period expires pursuant to <u>N.J.S.A.</u> 4:1C-4f.

12/5/2019 Date

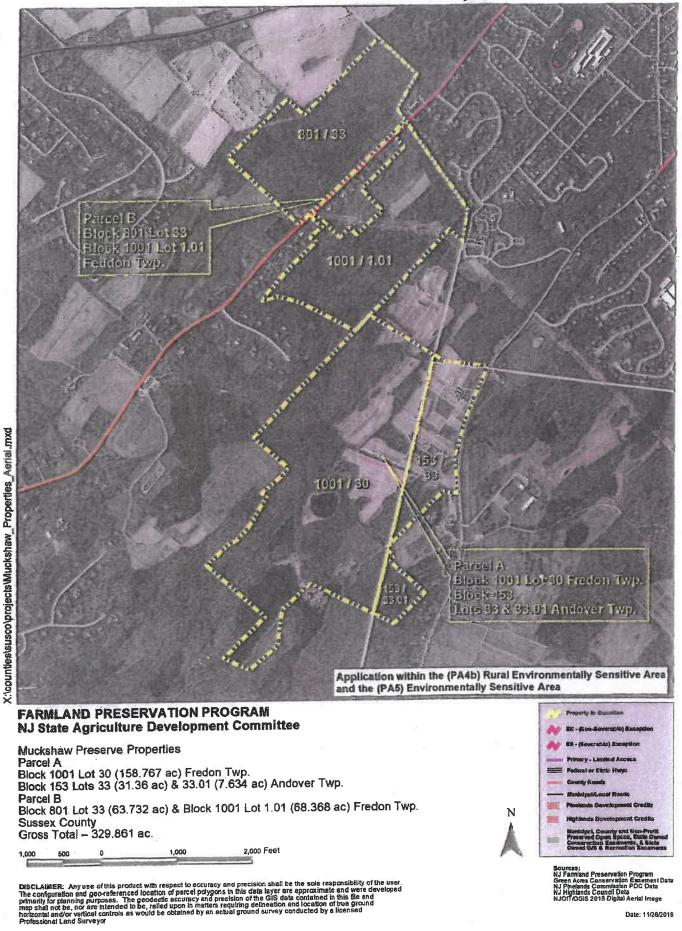
-E.P. 5

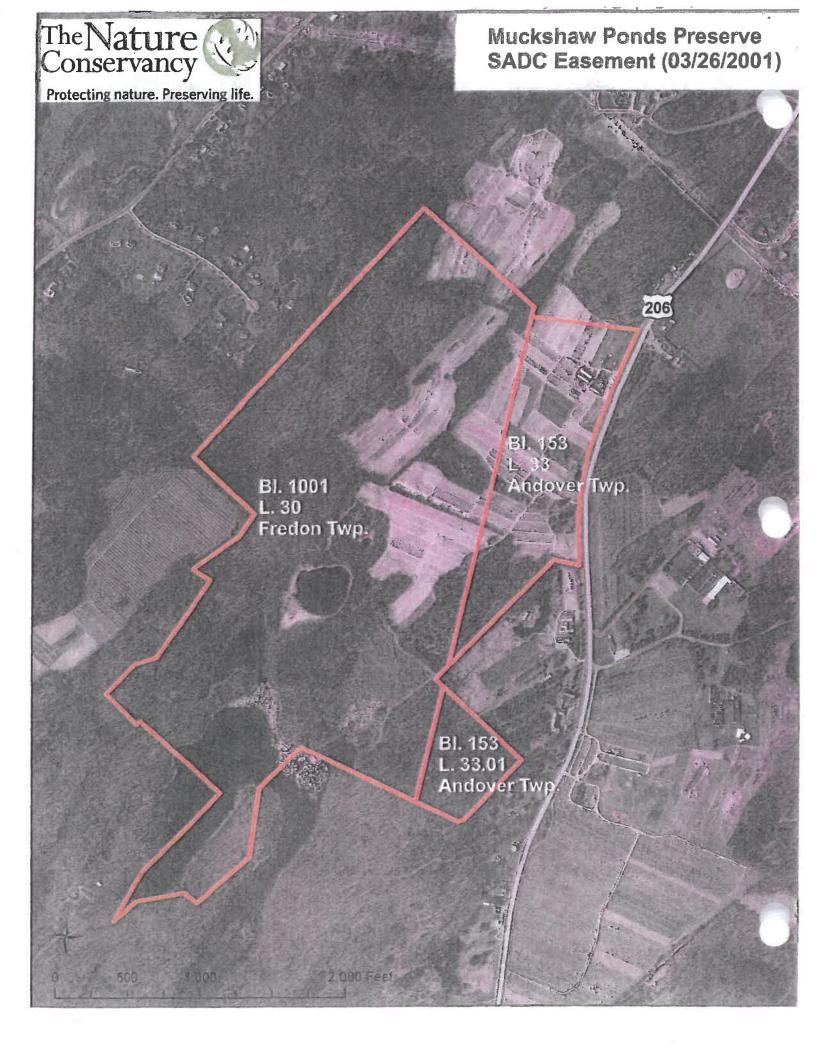
Susan E. Payne, Executive Director State Agriculture Development Committee

VOTE WAS RECORDED AS FOLLOWS:	
Douglas H. Fisher, Chairperson	YES
Cecile Murphy (rep. DEP Commissioner McCabe)	YES
Gina Fischetti (rep. DCA Commissioner Oliver)	YES
Ralph Siegel (rep. State Treasurer Muoio)	ABSENT
Jane Brodhecker	YES
	ABSENT
Alan Danser, Vice Chairman	YES
Scott Ellis	
Denis C. Germano, Esq.	ABSENT
Peter Johnson	YES
Brian Schilling (rep. Executive Dean Goodman)	ABSENT
James Waltman	YES
-	

S:\LEGAL\Muckshaw\fee transfer Resolution 12-5-19 muckshaw SP edits.doc

Muckshaw Preserve Properties





0-2538-009 Page 1 of 5

39

NERA

DEED OF EASEMENT

STATE OF NEW JERSEY AGRICULTURE RETENTION AND DEVELOPMENT PROGRAM

26 2001 This Deed is made

BETWEEN **The Nature Conservancy**, a non-profit corporation organized under the laws of the District of Columbia, having its principal office at 4245 North Fairfax Drive, Arlington Virginia 22203-1606 and maintaining a New Jersey Field Office at 200 Pottersville Road, Chester, New Jersey 07930-2432, and is referred to as the Grantor;

AND the State Agriculture Development Committee, whose address is, P.O. Box 330, Trenton, New Jersey 08625 and is referred to as the Grantee or Committee.

The Grantor, Grantor's heirs, executors, administrators, personal or legal representatives, successors and assigns grants and conveys to the Grantee a development easement and all of the nonagricultural development rights and credits on the Premises, located in the Townships of Andover and Fredon, County of Sussex, described in the attached Schedule A, incorporated by reference in this Deed of Easement, for and in consideration of the sum of One Million Three Hundred Seventy Four Thousand Twenty Dollars and Sixteen Cents (\$1,374,020.16).* Any reference in this Deed of Easement to "Premises" refers to the property described in Schedule A.

*Said consideration is actually a "non-profit grant" issued by the Committee to the Grantor for the fee simple purchase of the Premises and represents 49.99% of Grantor's purchase price of the fee simple title to the Premises and 39.54% of the Committee's certified fee simple value.

The tax map reference for the Premises is: Township of Andover Block 153, Lots 33, 33.01 and 36

Township of Fredon Block 1001, Lot 30

WHEREAS, the legislature of the State of New Jersey has declared that the development of agriculture and the retention of farmlands are important to the present and future economy of the State and the welfare of the citizens of the State; and

WHEREAS, the Grantor is the sole and exclusive owner of the Premises; and

WHEREAS, the Grantee believes that the retention and preservation of agricultural lands is beneficial to the public health, safety and welfare of the citizens of the State of New Jersey.

NOW THEREFORE, THE GRANTOR, GRANTOR'S HEIRS, EXECUTORS, ADMINISTRATORS, PERSONAL OR LEGAL REPRESENTATIVES, SUCCESSORS AND ASSIGNS PROMISES that the Premises will be owned, used and conveyed subject to, and not in violation of the following restrictions:

 Any development of the Premises for nonagricultural purposes is expressly prohibited.

2. The Premises shall be retained for agricultural use and production in compliance with N.J.S.A. 4:1C-11 et seq., P.L. 1983, c.32, and all other rules promulgated by the State Agriculture Development Committee, (hereinafter Committee). Agricultural use shall mean the use of the Premises for common farmsite activities including, but not limited to: production, harvesting, storage, grading, packaging, processing and the wholesale and retail marketing of crops, plants, animals and other related commodities and the use and application of techniques and methods of soil preparation and management, fertilization, weed, disease and pest control, disposal of farm waste, irrigation, drainage and water management and grazing.

Prepared by:

Ch. is William A. Schnurr

Deputy Attorney General

Consideration	ţ	\$	1377	6267 16	Ezespt	Cogia (i,
		7.	.374	1020	. 16		
County		State	i N	. P. N. R. 1	P.	Total	
6.00		0.02		0.0	0	8.00	
kathy	1	ate:	04/1	7/2001			

D-2538-010

Page 2 of 5

3. Grantor certifies that at the time of the application to sell the development easement to the Grantee and at the time of the execution of this Deed of Easement the nonagricultural uses indicated on attached Schedule (B) existed on the Premises. All other nonagricultural uses are prohibited except as expressly provided in this Deed of Easement.

4. All nonagricultural uses, if any, existing on the Premises at the time of the landowner's application to the Grantee as set forth in Section 3 above may be continued and any structure may be restored or repaired in the event of partial destruction thereof, subject to the following:

- i. No new structures or the expansion of pre-existing structures for nonagricultural use are permitted;
- ii. No change in the pre-existing nonagricultural use is permitted;
- iii. No expansion of the pre-existing nonagricultural use is permitted; and
- iv. In the event that the Grantor abandons the pre-existing nonagricultural use, the right of the Grantor to continue the use is extinguished.

5. No sand, gravel, loam, rock, or other minerals shall be deposited on or removed from the Premises excepting only those materials required for the agricultural purpose for which the land is being used.

6. No dumping or placing of trash or waste material shall be permitted on the Premises unless expressly recommended by the Committee as an agricultural management practice.

7. No activity shall be permitted on the Premises which would be detrimental to drainage, flood control, water conservation, erosion control, or soil conservation, nor shall any other activity be permitted which would be detrimental to the continued agricultural use of the Premises.

- i. Grantor shall obtain within one year of the date of this Deed of Easement, a farm conservation plan approved by the local soil conservation district.
- ii. Grantor's long term objectives shall conform with the provisions of the farm conservation plan.

8. Grantee and its agents shall be permitted access to, and to enter upon, the Premises at all reasonable times, but solely for the purpose of inspection in order to enforce and assure compliance with the terms and conditions of this Deed of Easement. Grantee agrees to give Grantor at least 24 hours advance notice of its intention to enter the Premises, and further, to limit such times of entry to the daylight hours on regular business days of the week.

9. Grantor may use the Premises to derive income from certain recreational activities such as hunting, fishing, cross country skiing and ecological tours, only if such activities do not interfere with the actual use of the land for agricultural production and that the activities only utilize the Premises in its existing condition. Other recreational activities from which income is derived and which alter the Premises, such as golf courses and athletic fields, are prohibited.

10. Nothing shall be construed to convey a right to the public of access to or use of the Premises except as stated in this Deed of Easement or as otherwise provided by law.

11. Nothing shall impose upon the Grantor any duty to maintain the Premises in any particular state, or condition, except as provided for in this Deed of Easement.

D-2538-5011

12. Nothing in this Deed of Easement shall be deemed to restrict the right of Grantor to maintain all roads and trails existing upon the Premises as of the date of this Deed of Easement. Grantor shall be permitted to construct, improve or reconstruct any roadway necessary to service crops, bogs, agricultural buildings, or reservoirs as may be necessary.

13. At the time of this conveyance, Grantor has zero existing single family residential buildings on the Premises and zero residential buildings used for agricultural labor purposes. Grantor may use, maintain, and improve existing buildings on the Premises for agricultural, residential and recreational uses subject to the following conditions:

- i. Improvements to agricultural buildings shall be consistent with agricultural uses;
- ii. Improvements to residential buildings shall be consistent with agricultural or single and extended family residential uses. Improvements to residential buildings for the purpose of housing agricultural labor are permitted only if the housed agricultural labor is employed on the Premises; and
- iii Improvements to recreational buildings shall be consistent with agricultural or recreational uses.

14. Grantor may construct any new buildings for agricultural purposes. The construction of any new buildings for residential use, regardless of its purpose, shall be prohibited except as follows:

- i. To provide structures for housing of agricultural labor employed on the Premises but only with the approval of the Committee. If the Committee grants approval for the construction of agricultural labor housing, such housing shall not be used as a residence for Grantor, Grantor's spouse, Grantor's parents, Grantor's lineal descendants, adopted or natural, Grantor's spouse's parents, Grantor's spouse's lineal descendants, adopted or natural; and
- ii. To construct a single family residential building anywhere on the Premises in order to replace any single family residential building in existence at the time of conveyance of this Deed of Easement but only with the approval of the Committee.
- iii. No residual dwelling site opportunities have been allocated pursuant to the provisions of N.J.A.C. 2:76-6.17. No residential buildings are permitted on the Premises except as provided in this Deed of Easement.

For the purpose of this Deed of Easement:

"Residual dwelling site opportunity" means the potential to construct a residential unit and other appurtenant structures on the Premises in accordance with N.J.A.C. 2:76-6.17.

15. The land and its buildings which are affected may be sold collectively or individually for continued agricultural use as defined in Section 2 of this Deed of Easement. However, no division of the land shall be permitted without the approval in writing of the Grantee. In order for the Grantor to receive approval, the Grantee must find that the division shall be for an agricultural purpose and result in agriculturally viable parcels. Division means any division of the Premises, for any purpose, subsequent to the effective date of this Deed of Easement.

i. For purposes of this Deed of Easement, "Agriculturally viable parcel" means that each parcel is capable of sustaining a variety of agricultural operations that yield a reasonable economic return under normal conditions, solely from each parcel's agricultural output.

Page 4 of 5

16. In the event of any violation of the terms and conditions of this Deed of Easement, Grantee may institute, in the name of the State of New Jersey, any proceedings to enforce these terms and conditions including the institution of suit to enjoin such violations and to require restoration of the Premises to its prior condition. Grantee does not waive or forfeit the right to take any other legal action necessary to insure compliance with the terms, conditions, and purpose of this Deed of Easement by a prior failure to act.

17. This Deed of Easement imposes no obligation or restriction on the Grantor's use of the Premises except as specifically set forth in this Deed of Easement.

18. This Deed of Easement is binding upon the Grantor, the Grantor's heirs, executors, administrators, personal or legal representatives, successors and assigns and the Grantee; it shall be construed as a restriction running with the land and shall be binding upon any person to whom title to the Premises is transferred as well as upon the heirs, executors, administrators, personal or legal representatives, successors, and assigns of all such persons.

19. Throughout this Deed of Easement, the singular shall include the plural, and the masculine shall include the feminine, unless the text indicates otherwise.

20. The word 'Grantor' shall mean any and all persons who lawfully succeed to the rights and responsibilities of the Grantor, including but not limited to the Grantor's heirs, executors, administrators, personal or legal representatives, successors and assigns.

21. Wherever in this Deed of Easement any party shall be designated or referred to by name or general reference, such designation shall have the same effect as if the words, 'heirs, executors, administrators, personal or legal representatives, successors and assigns' have been inserted after each and every designation.

22. Grantor, Grantor's heirs, executors, administrators, personal or legal representatives, successors and assigns further transfers and conveys to Grantee all of the nonagricultural development rights and development credits appurtenant to the lands and Premises described herein. Nothing contained herein shall preclude the conveyance or retention of said rights by the Grantee as may be permitted by the laws of the State of New Jersey in the future.

23. Grantor shall pay the Committee 50 percent of that portion of the net proceeds, representing the value of the land only (and not the value of the improvements), of a condemnation award or other disposition of the Premises following termination of this Deed of Easement, as permitted pursuant to N.J.S.A. 4:1C-11 et seq., P.L. 1983, c.32.

24. Grantor agrees not to sell, lease, exchange or donate the lands unless:

- (a) The lands will continue to be maintained for agricultural use and production pursuant to this Deed of Easement and <u>N.J.A.C.</u> 2:76-6.15;
- (b) The Committee is notified that the restricted farm is being offered for sale, exchange or donation; and
- (c) The Committee approves the transfer in writing prior to the nonprofit's offering, for sale or conveyance, of any of its interest in the land.
- 25. In the event Grantor sells or donates any interest in the Premises, Grantor shall pay to the Committee 50 percent of the net proceeds. For purposes of this provision, "net proceeds" shall be calculated by subtracting the difference between the original purchase price and the value on which the Committee's cost-share grant was based from the gross proceeds.
- 26. Any proceeds received by Grantor from a sale of the Premises shall be dedicated for farmland preservation purposes. The Committee's 50 percent share of any such proceeds, calculated pursuant to Paragraph 25 of this Deed

	1645 - Affidavit of Consideration		STATE O	F NEW JERSEY	ADLEST	TB befor 3
RTI P4/(F-1 (Rev. 1/00) 90	AFFIDAVIT ((P ,L	IDERATION OR EXE . 1968, c. 49) or	MPTION[] A Division (908) 272-	ALL-STATE International, I 0800 Page
			(P.L.	L EXEMPTION 1975, c. 176)		
	To be recorded with De	ed pursuant to P.L. 196	38, c. 49, a	as amended by P.L. 1	91, c. 308 (N.J.S.A. 46	:15-5 et seq.)
					ECORDER'S USE O	NLY
ST	ATE OF NEW JERSEY		SS:	Consideration \$ Realty Transfer Fee	\$	
CO	UNTY OF SUSSEX			Date	By	
-	PARTY OR LEGAL REPRI		oo Instaa	* Use symbol "C" to i ctions #3, 4 and 5 on r	ndicate that fee is exclusi	vely for county use.
1).						n an bis /h an sath
	Deponent Sanford I	(Name)	er	, being duly sv	orn according to law t	pon ms/ner oath
lep	oses and says that he/she is the	legal repres	entat Legal Represe	ive of Grant Intative, Corporate Officer, Office	or in a deed of rof Title Co., Lending Institution	lated 03/26/01
rai	sferring real property identified	as Block No. 1001	, Lot	30,Fredon T	wp. and Lot No	Block 153,
	ots 33, 33.01 and					
	ted at Sussex County					
			(Street Add	Iress, Municipality, County:		
						and annexed hereto
2)	CONSIDERATION (See)	instruction #6.)				
	Deponent states that, with	respect to deed here	to annex	ed, the actual amount	t of money and the	monetary value of an
the	er thing of value constituting er realty, <u>including the remain</u>	the entire compensation ning amount of any properties of any properties of any other list of any othe	an moid /	as to be paid for the	tronotor of title to t	io jande tonomonte /
vitl	the transfer of title is \$ 1.3	74,020.16				
mp	FULL EXEMPTION FROM osed by P.L. 1968, c. 49 for the	<u>IFEE</u> Deponent c following reason(s): Ex	laims that plain in d	t this deed transaction letail. (See Instructio	is fully exempt from (m #7.) Mere reference	he Realty Transfer Fe to exemption symbol
	sufficient. (b) Grantee is an	Agency of the	- Sta	te of New Je	TSAV	
1	(D) Grancee 13 an	Addies of the		CC OI NOW OU	LNCJ	
	PARTIAL EXEMPTION FI		on smill no	id claim for nartial es	to grantor(s) only. Y MUST BE CHECH emption. (See Instru- te Realty Transfer Fe	tions #8 and #9.)
17	76 for the following reason(s):			-		
1)		Instruction #8.)		humad and assumed by	grantor(s) at time of s	ala
	Grantor(s) 62 yrs. of age of One- or two-family resident	ial premises.		wners as joint tenants	must all qualify except	in the case of a spouse.
-	BLIND (See Instruction #		DISA	BLED (See Instru	action #8.)	
2	DIMID (Dec mathematin	0.)			and totally disabled.*	
3)	Grantor(s) legally blind.*					
3)	One- or two-family residen			ne- or two-family resi	iential premises.	
3)	 One- or two-family residen Owned and occupied by grader 			ne- or two-family resi leceiving disability pay	iential premises. ments.	ale.
3)	One- or two-family residen	antor(s) at time of		Ine- or two-family resi leceiving disability pay wined and occupied by lot gainfully employed	dential promises. ments. grantor(s) at time of s	
3)	 One- or two-family residen Owned and occupied by grassale. 	antor(s) at time of other than spouse or		ne- or two-family resi teceiving disability pay woned and occupied by lot gainfully employed to owners as joint tens	iential premises. ments. grantor(s) at time of s nts other than spouse	
3) ' IN	 One- or two-family residen Owned and occupied by grassale. No owners as joint tenants 	antor(s) at time of other than spouse or ners.		Ine- or two-family resi teceiving disability pay twned and occupied by lot gainfully employed to owners as joint tens ualified exempt owner	iential premises. ments. grantor(s) at time of s nts other than spouse	
' IN	 One- or two-family residen Owned and occupied by grasale. No owners as joint tenants other qualified exempt owners THE CASE OF HUSBAND AND WIFT 	antor(s) at time of other than spouse or sers. E: ONLY ONE GRANTOR N	C 0 R O N N Q EED QUAL (See In	one- or two-family resi leceiving disability pay wored and occupied by lot gainfully employed to owners as joint tens ualified exempt owner .IFY istruction #8.)	dential premises. iments. grantor(s) at time of s nts other than spouse s.	
IN	 One- or two-family residen Owned and occupied by grasale. No owners as joint tenants other qualified exempt own THE CASE OF HUSBAND AND WIFF LOW AND MODERATE IN Affordable According to HI 	antor(s) at time of other than spouse or ners. E. ONLY ONE GRANTOR N NCOME HOUSING UD Standards.	C 0 R O N O N Q R EED QUAL (See In R	one- or two-family resi leceiving disability pay wored and occupied by lot gainfully employed to owners as joint tens ualified exempt owner .IFY istruction #8.) teserved for Occupanc	Sential premises. ments. grantor(s) at time of s nts other than spouse s.	
' IN C)	 One- or two-family residen Owned and occupied by grasale. No owners as joint tenants other qualified exempt own THE CASE OF HUSBAND AND WIFT LOW AND MODERATE IN Affordable According to HI Meets Income Requirement NEW CONSTRUCTION 	antor(s) at time of other than spouse of ners. E: ONLY ONE GRANTOR N NCOME HOUSING UD Standards. ts of Region. (See Instruction #9.)	O O R O R O O N O N O N Q P EED QUAL (See In R S S	one- or two-family resi leceiving disability pay word and occupied by lot gainfully employed to owners as joint tens ualified exempt owner .IFY istruction #8.) leserved for Occupance ubject to Resale Cont	Sential premises. ments. grantor(s) at time of s nts other than spouse s. y. y.	
	 One- or two-family residen Owned and occupied by grassle. No owners as joint tenants other qualified exempt own THE CASE OF HUSBAND AND WIFF LOW AND MODERATE IN Affordable According to HU Meets Income Requirement NEW CONSTRUCTION Entirely new improvement. Not previously used for any 	antor(s) at time of other than spouse or ners. E. ONLY ONE GRANTOR N NCOME HOUSING JD Standards. ts of Region. (See Instruction #9.) y purpose.	O O R O R O O N N Q Q EED QUAL (See In R S S O N N N N O N N	one- or two-family resi leceiving disability pay wored and occupied by lot gainfully employed to owners as joint tens ualified exempt owner .IFY istruction #8.) teserved for Occupance ubject to Resale Cont lot previously occupie	Jential premises. ments. grantor(s) at time of s nts other than spouse s. y. y.	or other
' IN C)))	 One- or two-family residen Owned and occupied by grasale. No owners as joint tenants other qualified exempt own THE CASE OF HUSBAND AND WIFF LOW AND MODERATE II Affordable According to Hill Meets Income Requirement NEW CONSTRUCTION Entirely new improvement. Not previously used for any Deponent makes this Affidavit i with in accordance with the provided in the proviously with the provided in the p	antor(s) at time of other than spouse or ners. E, ONLY ONE CRANTOR N NCOME HOUSING JD Standards. ts of Region. (See Instruction #9.) y purpose. to induce the County Cl	C 0 R O N N Q N Q N Q N C N C N C N C N N C N N C N N C N N N C N N N N C N N N N N N N N N N N N N	one- or two-family resi leceiving disability pay wored and occupied by lot gainfully employed to owners as joint tens ualified exempt owner .IFY istruction #8.) teserved for Occupance ubject to Resale Cont lot previously occupie	Jential premises. ments. grantor(s) at time of s nts other than spouse s. y. y.	or other
' IN)) Hereford	 One- or two-family residen Owned and occupied by grassle. No owners as joint tenants other qualified exempt own THE CASE OF HUSBAND AND WIFF LOW AND MODERATE IN Affordable According to HU Meets Income Requirement NEW CONSTRUCTION Entirely new improvement. Not previously used for any Deponent makes this Affidavit the prosscribed and sworn to before me 	antor(s) at time of other than spouse of ners. E, ONLY ONE GRANTOR N NCOME HOUSING UD Standards. ts of Region. (See Instruction #9.) y purpose. to induce the County CI visions of P.L. 1968, c.	O O R O O R O O N N P P EED QUAL (See In R S O N N lerk or R 49.	Ine- or two-family resi leceiving disability pay world and occupied by lot gainfully employed lo owners as joint tens ualified exempt owner .IFY istruction #8.) leserved for Occupanc ubject to Resale Cont Not previously occupies egister of Deeds to rec	iential premises. iments. grantor(s) at time of s nts other than spouse s. y. ols. d. ord the deed and accep The Nature (t the fee submitted
' IN C)))	 One- or two-family residen Owned and occupied by grassle. No owners as joint tenants other qualified exempt own THE CASE OF HUSBAND AND WIFF LOW AND MODERATE IN Affordable According to Hi Meets Income Requirement NEW CONSTRUCTION Entirely new improvement. Not previously used for any Deponent makes this Affidavit i swith in accordance with the prosscribed and sworn to before me 1.2 th 	antor(s) at time of other than spouse of ners. E. ONLY ONE GRANTOR N NCOME HOUSING UD Standards. ts of Region. (See Instruction #9.) y purpose. to induce the County Cl. visions of P.L. 1968, c.	O O R O O R O O N N V V O O N N V O O N N O O N O N O O N O O N O O N O O O N O O O N O O O N O O O N O O O N O O O N O O O N O O O N O O O N O O O N O O O O N O O O O O N O O O O O O O O O O O O N O O O O O O O N O O O O O O O O N O O O O O O N O	Ine- or two-family resi leceiving disability pay world and occupied by lot gainfully employed lo owners as joint tens ualified exempt owner .IFY istruction #8.) leserved for Occupanc ubject to Resale Cont lot previously occupies egister of Deeds to reco	iential premises. iments. grantor(s) at time of s ints other than spouse s. y, ols. d. ord the deed and accep <u>The Nature (</u> Name of Granter (type above	t the fee submitted
IN ())) ere	 One- or two-family residen Owned and occupied by grassle. No owners as joint tenants other qualified exempt own THE CASE OF HUSBAND AND WIFF LOW AND MODERATE IN Affordable According to Hi Meets Income Requirement NEW CONSTRUCTION Entirely new improvement. Not previously used for any Deponent makes this Affidavit 1 with in accordance with the prosscribed and sworn to before me 12th 	antor(s) at time of other than spouse of ners. E. ONLY ONE GRANTOR N NCOME HOUSING UD Standards. ts of Region. (See Instruction #9.) y purpose. to induce the County Cl visions of P.L. 1968, c.		Ine- or two-family resi leceiving disability pay world and occupied by lot gainfully employed lo owners as joint tens ualified exempt owner .IFY istruction #8.) leserved for Occupanc ubject to Resale Cont lot previously occupies egister of Deeds to rec 	iential premises. iments. grantor(s) at time of s ints other than spouse s. y. ols. i. <u>The Nature (</u> <u>Name of Granter (type above</u> 4245 No.Faij	t the fee submitted
IN ())) ere	 One- or two-family residen Owned and occupied by grassle. No owners as joint tenants other qualified exempt own THE CASE OF HUSBAND AND WIFF LOW AND MODERATE IN Affordable According to Hi Meets Income Requirement NEW CONSTRUCTION Entirely new improvement. Not previously used for any Deponent makes this Affidavit 1 with in accordance with the prosscribed and sworn to before me 12th 	antor(s) at time of other than spouse of ners. E: ONLY ONE GRANTOR N NCOME HOUSING UD Standards. ts of Region. (See Instruction #9.) y purpose. to induce the County Cl visions of P.L. 1968, c. Name of Hypenet 6 Samford 40 Park	O O R O R O O R O O N N V Q Q C C See In S O N N Getk or R 49. Getk or R G Q C C Lloyc Place	Ine- or two-family resi leceiving disability pay world and occupied by lot gainfully employed lo owners as joint tens ualified exempt owner .IFY istruction #8.) leserved for Occupanc ubject to Resale Cont lot previously occupies egister of Deeds to rec 	iential premises. iments. grantor(s) at time of s ints other than spouse s. y. ols. i. The Nature (Name of Grantor (type above 4245 No.Faij Arlington, N	t the fee submitted <u>Conservancy</u> ^{Emen} fax Dr. 7a.22203-1606
IN ())) ere	 One- or two-family residen Owned and occupied by grasale. No owners as joint tenants other qualified exempt own THE CASE OF HUSBAND AND WIFF LOW AND MODERATE IN Affordable According to Hi Meets Income Requirement Deponent makes this Affidavit if with in accordance with the prosestible and sworn to before me 12th of April, 2001. Waldaday 	antor(s) at time of other than spouse of ners. E. ONLY ONE GRANTOR N NCOME HOUSING UD Standards. ts of Region. (See Instruction #9.) y purpose. to induce the County Cl visions of P.L. 1968, c.	Control of the second s	Ine- or two-family resi leceiving disability pay world and occupied by lot gainfully employed lo owners as joint tens ualified exempt owner .IFY istruction #8.) leserved for Occupanc ubject to Resale Cont lot previously occupies egister of Deeds to rec 	iential premises. iments. grantor(s) at time of s ints other than spouse s. y. ols. i. <u>The Nature (</u> <u>Name of Granter (type above</u> 4245 No.Faij	t the fee submitted <u>Conservancy</u> ^{Emen} fax Dr. 7a.22203-1606
IN ())) ere	 One- or two-family residen Owned and occupied by grassle. No owners as joint tenants other qualified exempt own THE CASE OF HUSBAND AND WIFF LOW AND MODERATE IN Affordable According to Hi Meets Income Requirement NEW CONSTRUCTION Entirely new improvement. Not previously used for any Deponent makes this Affidavit 1 with in accordance with the prosscribed and sworn to before me 12th 	antor(s) at time of other than spouse or ners. E: ONLY ONE GRANTOR N NCOME HOUSING UD Standards. ts of Region. (See Instruction #9.) y purpose. to induce the County Cl visions of P.L. 1968, c. Name of Hypenent (Sanford 40 Park <u>Newton</u> , Address of Depocent	O O R O R O O R O O R O O R O O N N Q Q C	Ine- or two-family resi leceiving disability pay world and occupied by lot gainfully employed lo owners as joint tens ualified exempt owner .IFY istruction #8.) leserved for Occupanc ubject to Resale Cont lot previously occupies egister of Deeds to rec 	iential premises. iments. grantor(s) at time of s ints other than spouse s. y. ols. i. The Nature (Name of Grantor (type above 4245 No.Faij Arlington, N	t the fee submitted <u>Conservancy</u> Mane) rfax Dr. Va.22203-1606 rSala
IN C)	 One- or two-family residen Owned and occupied by grasale. No owners as joint tenants other qualified exempt own THE CASE OF HUSBAND AND WIFF LOW AND MODERATE IN Affordable According to HU Meets Income Requirement NEW CONSTRUCTION Entirely new improvement. Not previously used for any Deponent makes this Affidavit to swith in accordance with the proserver of April, 2001. But Candom Galler, Construction GAJLE, EARLEY 	antor(s) at time of other than spouse or ners. E, ONLY ONE GRANTOR N NCOME HOUSING JD Standards. ts of Region. (See Instruction #9.) y purpose. to induce the County Cl visions of P.L. 1968, c. Name of Upponent Sanford 40 Park Newton, Address of Deposent FOR OFFICIAL USE Instrument Number	O O O O O O O N O N O N O N O N O N O N O N O N O N O N O N O N O N O N O N O N N O N O N N O N O N O N N O N N N N N N N N N N N N N	Ine- or two-family resi leceiving disability pay have and occupied by lot gainfully employed to owners as joint tens ualified exempt owner .IFY instruction #8.) leserved for Occupance ubject to Resale Cont lot previously occupies sigister of Deeds to recons a Hollander 0.7860	iential premises. iments. grantor(s) at time of s nts other than spouse s. y. ols. i. <u>The Nature (</u> <u>Name of Grantor (type above</u> 4245 No.Faij <u>Arlington, W</u> <u>Address of Grantor at Time of</u> ty Clerk or Register of D ty	t the fee submitted <u>Conservancy</u> Mane) rfax Dr. Va.22203-1606 rSala
· IN C) Sub-	One- or two-family residen Owned and occupied by grassle. No owners as joint tenants other qualified exempt own THE CASE OF HUSBAND AND WIFF LOW AND MODERATE IN Affordable According to HI Affordable According to HI Meets Income Requirement NEW CONSTRUCTION Entirely new improvement. Not previously used for any Deponent makes this Affidavit to with in accordance with the pro- scribed and sworn to before me 12th of April, 2001. GAILE.EARLEY A Notary Public of New Jersey	antor(s) at time of other than spouse or ners. E: ONLY ONE GRANTOR N NCOME HOUSING UD Standards. ts of Region. (See Instruction #9.) y purpose. to induce the County CI visions of P.L. 1968, c. Name of Hypenent Samford 40 Park <u>Newton</u> , Address of Depocent	O O O O O O O N O N O N O N O N O N O N O N O N O N O N O N O N O N O N O N O N N O N O N N O N O N O N N O N N N N N N N N N N N N N	Ine- or two-family resi leceiving disability pay twined and occupied by lot gainfully employed to conners as joint tens ualified exempt owner .IFY instruction #8.) leserved for Occupance ubject to Resale Cont to previously occupied egister of Deeds to reconners and Hollander 07860	iential premises. ments. grantor(s) at time of s nts other than spouse s. y. ols. The Nature (Name of Grantor (type above 4245 No.Faig Arlington, W Address of Grantor at Time of ty Clerk or Register of D ty Page	t the fee submitted <u>Conservancy</u> Mane) rfax Dr. Va.22203-160.6

This format is prescribed by the Director, Division of Taxation in the Department of the Treasury, as required by law, and may not be altered without the approval of the Director.

ORIGINAL - To be retained by County. **DUPLICATE** - To be forwarded by County to Division of Taxation on partial exemption from fee (N.J.A.C. 18:16 - 8.12) **TRIPLICATE** - Is your file copy.

ORIGINAL AND DUPLICATE COPY MUST BE SUBMITTED WITH DEED TO COUNTY RECORDING OFFICER

INSTRUCTIONS

STATEMENT OF CONSIDERATION AND PAYMENT OF REALTY TRANSFER FEE ARE PREREQUISITES FOR RECORDING OF DEED 1.

No county recording officer shall record any deed evidencing transfer of title to real property unless (a) the consideration is recited in the deed and in the acknowledgment or proof of the execution thereof, or (b) an Affidavit by one or more of the parties named in the deed or by their legal representatives declaring the consideration is annaved for recording with the deed, and (c) a fee at the rate of \$1.75 for each \$500.00 of consideration or fractional part (which fee shall be in addition to the recording fees imposed by P.L. 1965, c. 123, Section 2 (C. 22A:4-4.1)] shall be paid to the county recording officer at the time the deed is offered for recording. An additional fee at the rate of \$.75 for each \$500 of consideration or fractional part in excess of \$150,000.00 of consideration shall be paid to the county recording officer.

WHEN AFFIDAVIT MUST BE ANNEXED TO DEED 2.

- This Affidavit must be annexed to and recorded with the deed in the event full consideration is not recited in both the deed or the acknowledgment or proof of the execution. This Affidavit must also be annexed to and recorded with the deed where exemption from the fee is claimed. (a)
- (b)

3. LEGAL REPRESENTATIVE

"Legal Representative" is to be interpreted broadly to include any person actively and responsibly participating in the transaction, such as but not limited to: an attorney representing one of the parties; a closing officer of a title company or lending institution participating in the transaction; a holder of power of attorney from grantor or grantee.

OFFICER OF CORPORATE GRANTOR OR CORPORATE GRANTEE 4.

Where a deponent is an officer of corporate grantor or grantee, the name of the corporation and the officer's title must be stated.

OFFICER OF TITLE COMPANY OR LENDING INSTITUTION 5.

Where a deponent is a closing officer of a title company or lending institution participating in the transaction, the name of the company or institution and the officer's title must be stated.

CONSIDERATION

A 4

"Consideration" means in the case of any deed, the actual amount of money and the monetary value of any other thing of value constituting the entire compensation paid or to be paid for the transfer of title to the lands, tenements or other realty, including the remaining amount of any prior mostgage to which the transfer is publicat or which is to be assumed and agreed to be paid by the grantee and any other lien or encumbrance thereon not paid, satisfied, or removed in connection with the transfer of title. (P.L. 1968, e. 49, Sec. I as amended.)

EXEMPTIONS FROM THE FEE 7.

- The fee imposed by this Act shall not apply to a deed:
- For a consideration of less than \$100.00; By or to the United States of America, this State, or any instrumentality, agency or subdivision thereof; ക
- Solely in order to provide or release security for a debt or obligation;
- Which confirms or corrects a dead previously recorded; On a sale for delinquent taxes or assessments; (d)
- (1) On partition;
- on partution; By a receiver, trustee in bankruptcy or liquidation, or assignee for the benefit of creditors; Eligible to be recorded as an "ancient deed" pursuant to R.S. 49:16-7; Acknowledged or proved on or before July 3, 1968; Between husband and wife, or parent and child; Conveying a cemetery lot or plot; In specific performance of a final judgment; Releasing a right of reversion: (g) (h)
- (i)
- Ö
- (m)
- In specific performance of a final judgment; Releasing a right of reversion: Previously recorded in another county and full realty transfer fee paid or accounted for as evidenced by written instrument, attested to by the grantee and acknowledged by the county recording officer of the county of such prior recording, specifying the county, book, page, date of prior recording, and amount of realty transfer fee paviously paid; By an executor or administrator of a decedent to a devisee or heir to effect distribution of the decedent's estate in accordance with the provisions of the decedent's will or the intestate laws of this State; Recorded with 90 days following the entry of a divorce decree which dissolves the marriage between the grantor and grantee;
- (o)
- Recorded within so days following are entry of a conversion of all of the assets of the cooperative corporation into a condominium, to a lastered by a cooperative corporation, as part of a conversion of all of the assets of the cooperative corporation into a condominium, to a shareholder upon the surrender by the shareholder of all of the shareholder's stock in the cooperative corporation and the proprietary lease entitling the shareholder to exclusive occupancy of a portion of the property owned by the corporation.

8. EXEMPTION FROM INCREASED FEE (P.L. 1975, c. 176, Section 4 as amended.) The following transfers of title to real property shall be exempt from payment of \$1.25 of the fee for each \$500.00 of consideration or fractional part thersof: 1. The sale of any one- or two-family residential premises which are owned and occupied by a senior citizen, blind person, or disabled person who is the seller in such transaction; provided, however, that except in the instance of a husband and wife no exemption shall be allowed if the property being sold is owned as joint tenants and one or more of the owners is not a senior citizen, blind person; 2, The sale of Low and Moderate Income Housing conforming to the requirements as established by this Act. For the purposes of this Act, the following definitions shall apply: "Blind opport" means a neuron whose vicion is blick are correction does not exceed 20200 as measured by the Snallen about or a "Blind opport".

For the purposes of this Act, the following definitions shall apply: "Blind person" means a person whose vision in his better eye with proper correction does not exceed 20/200 as measured by the Snellen chart or a person who has a field defect in his better eye with proper correction in which the peripheral field has contracted to such an extent that the widest diameter of visual field subtends an angular distance no greater than 20". "Disabled person" means any resident of this State who is permanently and totally disabled, unable to engage in gainful employment, and receiving disability benefits or any other compensation under any Federal ar State law. "Senior citizen" means any resident of this State of the age of 62 years or over. "Low and Moderate Income Housing" means any residential premises, or part thereof, affordable according to Federal Department of Housing and Linken Damplogramet or other meangramet to home ourset by and repetied acts and neuroind at means the under subter of a course on the course of the course of the home ourset by and repetied costs and neuroind at means the under subter of a course of the co

and Urban Development or other recognized standards for hane ownership and rental costs and occupied or reserved for occupancy by households with a gross income equal to 80% or less of the median gross household income for households of the same size within the housing region in which the housing is located, but shall include only those residential premises subject to ressle controls pursuant to contractual guarantees.

9. Transfer of title to real property upon which there is "new construction" shall be exempt from payment of \$1.00 of the \$1.75 fee for each \$500 of consideration or fractional part thereof not in excess of \$150,000.00. or the purposes of this Act, the following definition shall apply:

"New construction" means any conveyance or transfer of property upon which there is an entirely new improvement not previously occupied or used for any purpose.

10. "REALTY TRANSFER FEE" IS A FEE IN ADDITION TO OTHER RECORDING FEES

The fee imposed under P.L. 1968, c. 49, as amended, is in addition to the usual recording fees imposed under P.L. 1965, c. 123, Sec. 2 (C. 22Å:4-4.1.). The realty transfer fee is imposed upon grantors at the rate of \$1.75 for each \$500.00 of consideration or fractional part thereof, with an additional fae of \$.75 for each \$500.00 of consideration in excess of \$150,000.00. The fee is required to be collected by the county recording officer at the time the deed is offered for recording.

11. PENALTY FOR FALSIFICATION OF CONSIDERATION Any person who shall willfully falsify the consideration recited in a deed or in the proof or acknowledgment of the execution of a deed or in the Affidavit declaring the consideration annexed to the deed is guilty of a crime of the fourth degree. (P.L. 1991, c. 308, Section 4)

NC1645 - Affidavit of Consideration or Exemption - RTF-1 - To be recorded with Deed Rev. 1/00 P4/00

4	
ABA.	1
Ser.	ł
A STREET	1

ALL-STATE Legal® A Division of ALL-STATE International, Inc. 908) 272-0800 Page 2

Sec. 15. 2. 1995

D-2538-014

SCHEDULE A

DYKSTRA LAND SURVEYING AND PLANNING, INC.

NEWTON, NEW JERSEY 07860

DOUGLAS O. DYKSTRA PROFESSIONAL LAND SURVEYOR-NI LIC.34846 PROFESSIONAL PLANNER – NJ LIC.04808 PHONE # (973) 579-2177 FAX # (973) 579-7777 DYKSTRA@SPARTA.CSNET.NET

AUGUST 16, 2000

TAX LOTS 33, 33.01 &36

BLOCK 153

BLOCK 1001 TAX LOT 30

DESCRIPTION OF PROPERTY

COUNTY OF SUSSEX ANDOVER TOWNSHIP

FREDON TOWNSHIP

D.L.S.P. # AN-55

١.

All That Certain Tract Or Parcel Of Land Located In The Township Of Andover And The Township Of Fredon, County Of Sussex, State Of New Jersey, Bounded And Described Below:

Being Tax Lots 33, 33.01 & 36 Block 153, Andover Township And Tax Lot 30, Block 1001, Fredon Township As Shown On The Current Tax Maps And On A Map Entitled: "Survey Of Property- The Nature Conservancy – Lands Of Newton Associates - Tax Lot 30, Block 1001-Fredon Twp, Sussex County, NJ – Tax Lots 33, 33.01 & 36 Block 153, Andover Twp. Sussex County, New Jersey," Said Map Prepared For The Nature Conservancy By Dykstra Land Surveying & Planning, Inc., Dated 09/27/00 And Revised Through 10/09/00.

Being A Portion Of The Lands Described In A Deed Of Conveyance From Sussex Associates To Newton Associates. Dated March 15, 1994 And Being Recorded In The Sussex County Clerk's Office In Deed Book 1991, Page 166, Et Seq.

Being More Particularly Described As Follows:

Beginning At An Iron Pipe Set On The Andover Township And The Town Of Newton Municipal Boundary Where The Same Is Intersected By The Westerly Right Of Way Line Of Us Route 206, Formerly Route 31, (An 80' Wide Right Of Way). Said Beginning Point Being The Common Front Lot Corner Of Tax Lot 1, Block 502, Newton And Tax Lot 33, Block 153, Andover. Said Beginning Point Having A New Jersey State Plane Coordinate (North American Datum, 1983, Us Feet) Of North 803538.787, East 419059.315, And Running Thence (On Said State Plane Bearing System) The Following Three Courses Along The Westerly Right Of Way Of Us Route 206

- 1. South 23 Degrees 11 Minutes 21 Seconds West A Distance Of 597.30 Feet To A Point, Of Curvature, Thence
- 2. Along A Curve To The Left Having A Radius Of 2332.01 Feet, An Arc Length Of 1068.33 Feet To A Point Of Tangency, Thence
- 3. South 03 Degrees 03 Minutes 32 Seconds East A Distance Of 131.01 Feet To An Iron Pipe Set, Thence The Following Five Courses Along The Lands Of St. Paul's Abbey, Formerly The Little Flower Monastery
- 4. North 79 Degrees 26 Minutes 29 Seconds West A Distance Of 192.69 Feet To An Iron Pipe Set In An Old Stone Heap, Thence

- South 44 Degrees 46 Minutes 30 Seconds West A Distance Of 1095.60 Feet To An Iron Pipe Set, Thence
- South 49 Degrees 13 Minutes 30 Seconds East A Distance Of 143.88 Feet To An Iron Pipe Set, Thence
- South 36 Degrees 46 Minutes 30 Seconds West A Distance Of 89.01 Feet To An Iron Pipe Set, Thence
- South 46 Degrees 49 Minutes 26 Seconds East A Distance Of 649.90 Feet To An Iron Pin Found, Thence Along Tax Lot 32, Block 153
- South 45 Degrees 19 Minutes 34 Seconds West A Distance Of 557.03 Feet To An Iron Pin Found, Thence
- Along Tax Lot 27, Block 153, South 71 Degrees 31 Minutes 22 Seconds West A Distance Of 38.94 Feet To A Point, Thence
- Along Tax Lot 27, Block 153 And Tax Lot 27, Block 1001, Fredon, North 63 Degrees 10 Minutes 38 Seconds West, Passing Over An Iron Pin Found On The Fredon – Andover Township Line At 292.85 Feet, A Total Distance Of 1214.88 Feet To An Iron Pipe Found, Thence
- Along Tax Lot 27, Block 1001, South 46 Degrees 35 Minutes 53 Seconds West A Distance Of 510.79 Feet To An Iron Pipe Found, Thence
- Along The Same, South 09 Degrees 53 Minutes 53 Seconds West A Distance Of 152.00 Feet To An Iron Pipe Found, Thence, The Following Five Courses Along Tax Lot 15.06, Block 1001
- 14. South 06 Degrees 11 Minutes 35 Seconds West A Distance Of 330.00 Feet To A 36" Blazed Red Oak Tree, Thence
- South 48 Degrees 11 Minutes 35 Seconds West A Distance Of 504.10 Feet To A Stake In Stones Found, Thence
- North 64 Degrees 13 Minutes 57 Seconds West A Distance Of 376.76 Feet To A Point In A. Pond, Thence
- 17. North 44 Degrees 40 Minutes 40 Seconds East A Distance Of 774.84 Feet To A Point In A Pond, Thence
- North 47 Degrees 19 Minutes 53 Seconds West A Distance Of 808.12 Feet To An Iron Pipe Found, Thence The Following Eleven Courses Along Tax Lot 15.01, Block 1001
- North 47 Degrees 19 Minutes 16 Seconds West A Distance Of 241.21 Feet To An Iron Pipe Found, Thence
- North 44 Degrees 40 Minutes 44 Seconds East A Distance Of 388.08 Feet To An Iron Pin Found, Thence
- North 61 Degrees 40 Minutes 44 Seconds East A Distance Of 136.62 Feet To An Iron Spike Found, Thence
- 22. North 43 Degrees 10 Minutes 44 Seconds East A Distance Of 189.42 Feet To An Iron Pipe Found
- North 33 Degrees 05 Minutes 59 Seconds East A Distance Of 204.12 Feet To An Iron Pipe Found, Thence
- North 29 Degrees 16 Minutes 07 Seconds East A Distance Of 341.22 Feet To An Iron Pin Found, Thence
- North 62 Degrees 28 Minutes 53 Seconds West A Distance Of 77.88 Feet To An Iron Pin Found, Thence

- D-2538-016
 - 26. North 49 Degrees 16 Minutes 07 Seconds East A Distance Of 328.02 Feet To An Iron Pin Found, Thence
 - 27. North 36 Degrees 16 Minutes 07 Seconds East A Distance Of 154.44 Feet To An Iron Pin Found, Thence
 - North 47 Degrees 13 Minutes 53 Seconds West A Distance Of 609.84 Feet To A Set Stone Found, Thence
 - 29. North 42 Degrees 53 Minutes 45 Seconds East A Distance Of 419.13 Feet To An Iron Pipe Found, Thence
 - Along Tax Lots 15.13 & 15.12, Block 1001 Respectively, North 42 Degrees 53 Minutes 45 Seconds East A Distance Of 1523.87 Feet To An Iron Pipe Found, Thence
 - Along Tax Lot 101, Block 1001, North 42 Degrees 56 Minutes 10 Seconds East A Distance Of 291.35 Feet To An Iron Pipe Found, Thence
 - 32. Along Tax Lot 30.01, Block 1001, South 57 Degrees 42 Minutes 31 Seconds East, Crossing The Fredon – Andover Township Line At 1023.64 Feet, A Total Distance Of 1178.10 Feet To An Iron Pipe Set, Thence
 - 33. Along Tax Lot 4 and Tax Lot 1, Block 502, Respectively, (Town of Newton) And Along The Town of Newton – Andover Township Municipal Boundary, South 82 Degrees 55 Minutes 21 Seconds East A Distance Of 600.06 Feet To The Point And Place Of Beginning

Containing 197.864 Acres Of Land.

Subject to a 250' Wide GPU Utiliy Easement as Shown on the Above Referenced "Survey of Property"

Subject To Any Covenants, Easements Or Restrictions That May Exist.

The Above Description Was Written Pursuant To A Survey Of Property Designated As Block 1001, Lot 30, On The Municipal Tax Map Of Fredon Township, County Of Sussex, State Of New Jersey, And Block 153, Lots 33, 33.01 & 36 On The Municipal Tax Map Of Andover Township, County Of Sussex, State Of New Jersey. Said Survey Was Prepared By Dykstra Land Surveying And Planning, Inc.-PO Box 1047, Sparta, NJ 07871, On September 27, 2000, Revised Through October 9, 2000 And Is Marked As File No. An-55.

ØYKSTRA, N.J. P.L.S. #34846 DOUG file:server 1jobs\1doc\descr\nwt11\L501B126.doc

D-2538-017

SCHEDULE B

I, the undersigned, as Grantor in the foregoing Deed of Easement do hereby certify that at the time application was made to Grantee for a grant for the fee simple acquisition of the Premises no nonagricultural uses of the Premises existed. I further certify that at the time of execution of this Deed of Easement no nonagricultural uses of the Premises exist.

Michael Catania

S:\NONPROFITS\sussex\valley view\SCHEDULE B for Deed of Easement doc

0-2538-018

Page 5 of 5

of Easement, shall be deposited in the Garden State Farmland Preservation Trust Fund to be used for the purposes of that fund.

26. The Grantor signs this Deed of Easement as of the date of the top of the first page. If the Grantor is a corporation, this Deed of Easement is signed and attested to by its proper corporate officers, and its corporate seal, if any, is affixed.

Michael Catania

Vice President and State Director

(NON-PROFIT CORPORATION ACKNOWLEDGMENT)

STATE OF NEW JERSEY, COUNTY OF <u>Motors</u> SS.: I CERTIFY that on March 26 , 200/.

Michael Catania personally came before me and acknowledged under oath, to my satisfaction, that he is the Vice President and New Jersey State Director of The Nature Conservancy, the corporation named in the foregoing instrument; acknowledged said instrument to be the free act and deed of said corporation; and that the actual and true consideration paid for this instrument is \$1,374,020.16 and the mutual obligations and benefits to each party.

Frint name and title below signature

JANST L. 2008 NOTARY PUBLIC OF NEW JERSEY My Commission Expires Nov. 25, 2003

(STATE AGRICULTURE DEVELOPMENT COMMITTEE)

The State Agriculture Development Committee has approved the purchase of the development easement on the Premises pursuant to the Agriculture Retention and Development Act, N.J.S.A. 4:1C-11 et seq., P.L. 1983, c.32 and the Garden State Preservation Trust Act, N.J.S.A. 13:8C-1 et seq., P.L. 1999, c.152 and hereby accepts and approves the foregoing restrictions, benefits and covenants.

Gregory Romano, Executive Director State Agriculture Development Committee

STATE OF NEW JERSEY, COUNTY OF Mercer SS .:

ICERTIFY that on April 2, 2001,

HEGORY Komana

_____ personally came

before me and acknowledged under oath, to my satisfaction, that this person:

(a) is named in and personally signed this DEED OF EASEMENT,(b) signed, sealed and delivered this DEED OF EASEMENT as the Committee's act

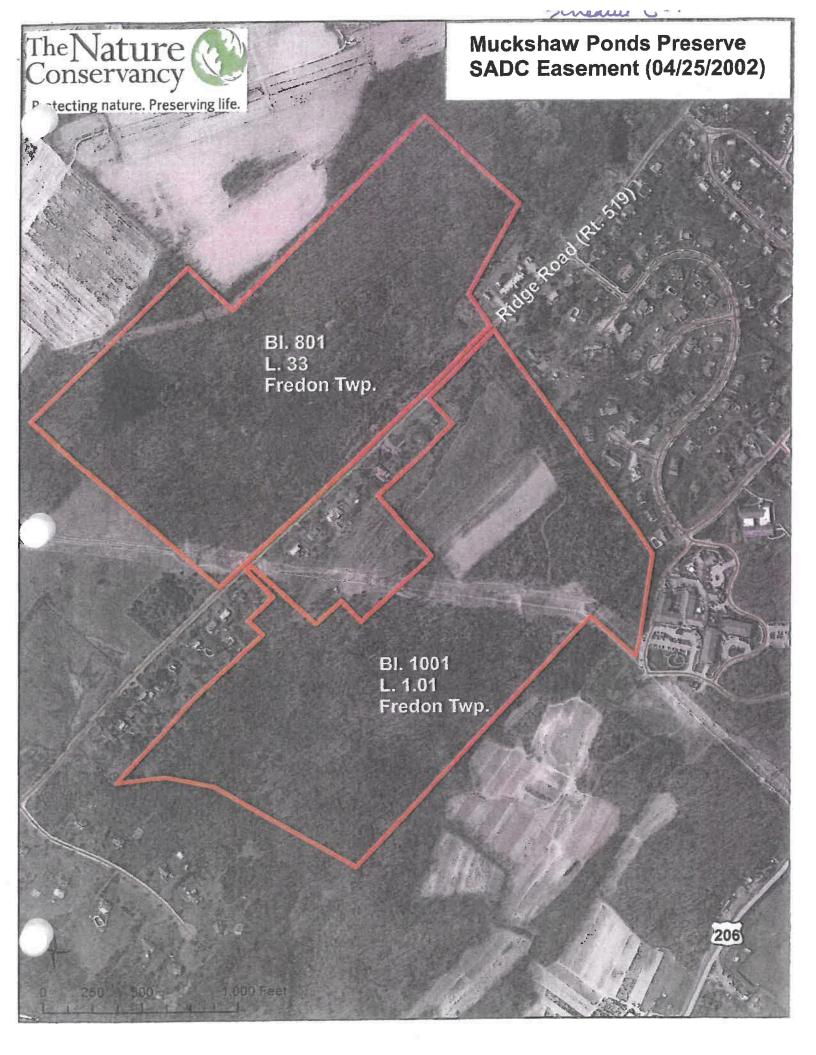
and deed, and

(c) is the Executive Director of the State Agriculture Development Committee.

n

Print name and title below signature Marer D Green Attorney At Can State of Vew Sensey S:NONPROFITS/sussextwalley view/DecdofEasement.doc

Record & return to: Sanford L.Hollander,Esq. 40 Park Place Newton, N.J. 07860



Schedule C-2

Page 1 of 5

90

DEED OF EASEMENT 8147 Bk: 02704 Ps: 00279 STATE OF NEW JERSEY AGRICULTURE RETENTION AND DEVELOPMENT PROGRAM

April 25 This Deed is made

FHT

2002

BETWEEN The Nature Conservancy, a non-profit corporation organized under the laws of the District of Columbia, having its principal office at 4245 North Fairfax Drive, Arlington Virginia 22203-1606 and maintaining a New Jersey Field Office at 200 Pottersville Road, Chester, New Jersey 07930-2432, and is referred to as the Grantor;

AND the State Agriculture Development Committee, whose address is, P.O. Box 330, Trenton, New Jersey 08625 and is referred to as the Grantee or Committee.

The Grantor, Grantor's heirs, executors, administrators, personal or legal representatives, successors and assigns grants and conveys to the Grantee a development easement and all of the nonagricultural development rights and credits on the Premises, located in the Townships of Fredon, County of Sussex, described in the attached Schedule A, incorporated by reference in this Deed of Easement, for and in consideration of the sum of Seven Hundred Fifty Thousand Dollars (\$750,000.00).* Any reference in this Deed of Easement to "Premises" refers to the property described in Schedule A. *Said consideration is actually a "non-profit grant" issued by the Committee to the Grantor for the fee simple purchase of the Premises and represents 50% of Grantor's purchase price of the fee simple title to the Premises and 36.58% of the Committee's certified fee simple value

The tax map reference for the Premises is: Township of Fredon Block 801, Lot 33; Block 1001, Lot 1.01

WHEREAS, the legislature of the State of New Jersey has declared that the development of agriculture and the retention of farmlands are important to the present and future economy of the State and the welfare of the citizens of the State; and

WHEREAS, the Grantor is the sole and exclusive owner of the Premises; and

WHEREAS, the Grantee believes that the retention and preservation of agricultural lands is beneficial to the public health, safety and welfare of the citizens of the State of New Jersey.

NOW THEREFORE, THE GRANTOR, GRANTOR'S HEIRS, EXECUTORS, ADMINISTRATORS, PERSONAL OR LEGAL REPRESENTATIVES, SUCCESSORS AND ASSIGNS PROMISES that the Premises will be owned, used and conveyed subject to, and not in violation of the following restrictions:

1. Any development of the Premises for nonagricultural purposes is expressly prohibited.

2. The Premises shall be retained for agricultural use and production in compliance with N.J.S.A. 4:1C-11 et seq., P.L. 1983, c.32, and all other rules promulgated by the State Agriculture Development Committee, (hereinafter Committee). Agricultural use shall mean the use of the Premises for common farmsite activities including, but not limited to: production, harvesting, storage, grading, packaging, processing and the wholesale and retail marketing of crops, plants, animals and other related commodities and the use and application of techniques and methods of soil preparation and management, fertilization, weed, disease and pest control, disposal of farm waste, irrigation drainage and water management and grazing.

0.00

Prepared by:

allen in William A. Schnur

Deputy Attorney General Consideration : \$750000.00 Exempt (ode: E Total County

State .N.P.N.R.F 0.98 0.00 Date: 02/14/2003 natalis

RECID & RECORDED 02/14/2003 08:57: 5AN ERMA GORMLEY EUSSEX COUNTY CLE-K NEWTON NJ

Page 2 of 5

3. Grantor certifies that at the time of the application to sell the development easement to the Grantee and at the time of the execution of this Deed of Easement the nonagricultural uses indicated on attached Schedule (B) existed on the Premises. All other nonagricultural uses are prohibited except as expressly provided in this Deed of Easement.

4. All nonagricultural uses, if any, existing on the Premises at the time of the landowner's application to the Grantee as set forth in Section 3 above may be continued and any structure may be restored or repaired in the event of partial destruction thereof, subject to the following:

- i. No new structures or the expansion of pre-existing structures for nonagricultural use are permitted;
- ii. No change in the pre-existing nonagricultural use is permitted;
- iii. No expansion of the pre-existing nonagricultural use is permitted; and
- iv. In the event that the Grantor abandons the pre-existing nonagricultural use, the right of the Grantor to continue the use is extinguished.

5. No sand, gravel, loam, rock, or other minerals shall be deposited on or removed from the Premises excepting only those materials required for the agricultural purpose for which the land is being used.

6. No dumping or placing of trash or waste material shall be permitted on the Premises unless expressly recommended by the Committee as an agricultural management practice.

7. No activity shall be permitted on the Premises which would be detrimental to drainage, flood control, water conservation, erosion control, or soil conservation, nor shall any other activity be permitted which would be detrimental to the continued agricultural use of the Premises.

- i. Grantor shall obtain within one year of the date of this Deed of Easement, a farm conservation plan approved by the local soil conservation district.
- ii. Grantor's long term objectives shall conform with the provisions of the farm conservation plan.

8. Grantee and its agents shall be permitted access to, and to enter upon, the Premises at all reasonable times, but solely for the purpose of inspection in order to enforce and assure compliance with the terms and conditions of this Deed of Easement. Grantee agrees to give Grantor at least 24 hours advance notice of its intention to enter the Premises, and further, to limit such times of entry to the daylight hours on regular business days of the week.

9. Grantor may use the Premises to derive income from certain recreational activities such as hunting, fishing, cross country skiing and ecological tours, only if such activities do not interfere with the actual use of the land for agricultural production and that the activities only utilize the Premises in its existing condition. Other recreational activities from which income is derived and which alter the Premises, such as golf courses and athletic fields, are prohibited.

10. Nothing shall be construed to convey a right to the public of access to or use of the Premises except as stated in this Deed of Easement or as otherwise provided by law.

11. Nothing shall impose upon the Grantor any duty to maintain the Premises in any particular state, or condition, except as provided for in this Deed of Easement:

Page 3 of 5

12. Nothing in this Deed of Easement shall be deemed to restrict the right of Grantor to maintain all roads and trails existing upon the Premises as of the date of this Deed of Easement. Grantor shall be permitted to construct, improve or reconstruct any roadway necessary to service crops, bogs, agricultural buildings, or reservoirs as may be necessary.

13. At the time of this conveyance, Grantor has zero existing single family residential buildings on the Premises and zero residential buildings used for agricultural labor purposes. Grantor may use, maintain, and improve existing buildings on the Premises for agricultural, residential and recreational uses subject to the following conditions:

- Improvements to agricultural buildings shall be consistent with agricultural uses;
- ii. Improvements to residential buildings shall be consistent with agricultural or single and extended family residential uses. Improvements to residential buildings for the purpose of housing agricultural labor are permitted only if the housed agricultural labor is employed on the Premises; and
- iii Improvements to recreational buildings shall be consistent with agricultural or recreational uses.

14. Grantor may construct any new buildings for agricultural purposes. The construction of any new buildings for residential use, regardless of its purpose, shall be prohibited except as follows:

i. To provide structures for housing of agricultural labor employed on the Premises but only with the approval of the Committee. If the Committee grants approval for the construction of agricultural labor housing, such housing shall not be used as a residence for Grantor, Grantor's spouse, Grantor's parents, Grantor's lineal descendants, adopted or natural, Grantor's spouse's parents, Grantor's spouse's lineal descendants, adopted or natural; and

ii. To construct a single family residential building anywhere on the Premises in order to replace any single family residential building in existence at the time of conveyance of this Deed of Easement but only with the approval of the Committee.

iii. No residual dwelling site opportunities have been allocated pursuant to the provisions of N.J.A.C. 2:76-6.17. No residential buildings are permitted on the Premises except as provided in this Deed of Easement.

For the purpose of this Deed of Easement:

"Residual dwelling site opportunity" means the potential to construct a residential unit and other appurtenant structures on the Premises in accordance with N.J.A.C. 2:76-6.17.

15. The land and its buildings which are affected may be sold collectively or individually for continued agricultural use as defined in Section 2 of this Deed of Easement. However, no division of the land shall be permitted without the approval in writing of the Grantee. In order for the Grantor to receive approval, the Grantee must find that the division shall be for an agricultural purpose and result in agriculturally viable parcels. Division means any division of the Premises, for any purpose, subsequent to the effective date of this Deed of Easement.

 For purposes of this Deed of Easement, "Agriculturally viable parcel" means that each parcel is capable of sustaining a variety of agricultural operations that yield a reasonable economic return under normal conditions, solely from each parcel's agricultural output.

Page 4 of 5

16. In the event of any violation of the terms and conditions of this Deed of Easement, Grantee may institute, in the name of the State of New Jersey, any proceedings to enforce these terms and conditions including the institution of suit to enjoin such violations and to require restoration of the Premises to its prior condition. Grantee does not waive or forfeit the right to take any other legal action necessary to insure compliance with the terms, conditions, and purpose of this Deed of Easement by a prior failure to act.

17. This Deed of Easement imposes no obligation or restriction on the Grantor's use of the Premises except as specifically set forth in this Deed of Easement.

18. This Deed of Easement is binding upon the Grantor, the Grantor's heirs, executors, administrators, personal or legal representatives, successors and assigns and the Grantee; it shall be construed as a restriction running with the land and shall be binding upon any person to whom title to the Premises is transferred as well as upon the heirs, executors, administrators, personal or legal representatives, successors, and assigns of all such persons.

19. Throughout this Deed of Easement, the singular shall include the plural, and the masculine shall include the feminine, unless the text indicates otherwise.

20. The word 'Grantor' shall mean any and all persons who lawfully succeed to the rights and responsibilities of the Grantor, including but not limited to the Grantor's heirs, executors, administrators, personal or legal representatives, successors and assigns.

21. Wherever in this Deed of Easement any party shall be designated or referred to by name or general reference, such designation shall have the same effect as if the words, 'heirs, executors, administrators, personal or legal representatives, successors and assigns' have been inserted after each and every designation.

22. Grantor, Grantor's heirs, executors, administrators, personal or legal representatives, successors and assigns further transfers and conveys to Grantee all of the nonagricultural development rights and development credits appurtenant to the lands and Premises described herein. Nothing contained herein shall preclude the conveyance or retention of said rights by the Grantee as may be permitted by the laws of the State of New Jersey in the future.

23. Grantor shall pay the Committee 50 percent of that portion of the net proceeds, representing the value of the land only (and not the value of the improvements), of a condemnation award or other disposition of the Premises following termination of this Deed of Easement, as permitted pursuant to N.J.S.A. 4:1C-11 et seq., P.L. 1983, c.32.

24. Grantor agrees not to sell, lease, exchange or donate the lands unless:

- (a) The lands will continue to be maintained for agricultural use and production pursuant to this Deed of Easement and <u>N.J.A.C.</u> 2:76-6.15;
- (b) The Committee is notified that the restricted farm is being offered for sale, exchange or donation; and
- (c) The Committee approves the transfer in writing prior to the nonprofit's offering, for sale or conveyance, of any of its interest in the land.

25. In the event Grantor sells or donates any interest in the Premises, Grantor shall pay to the Committee 50 percent of the net proceeds. For purposes of this provision, "net proceeds" shall be calculated by subtracting the difference between the original purchase price and the value on which the Committee's cost-share grant was based from the gross proceeds.

26. Any proceeds received by Grantor from a sale of the Premises shall be dedicated for farmland preservation purposes. The Committee's 50 percent share of any such proceeds, calculated pursuant to Paragraph 25 of this Deed of Easement, shall be deposited in the Garden State Farmland Preservation Trust Fund to be used for the purposes of that fund.

Page 5 of 5

The Grantor signs this Deed of Easement as of the date of the top of the first 26. page. If the Grantor is a corporation, this Deed of Easement is signed and attested to by its proper corporate officers, and its corporate seal, if any, is affixed.

l'Catanie Michael Catania

Vice President and State Director

(NON-PROFIT CORPORATION ACKNOWLEDGMENT)

STATE OF NEW JERSEY, COUNTY OF MOREIS SS.: , 2002, I CERTIFY that on

Michael Catania personally came before me and acknowledged under oath, to my satisfaction, that he is the Vice President and New Jersey State Director of The Nature Conservancy, the corporation named in the foregoing instrument; acknowledged said instrument to be the free act and deed of said corporation; and that the actual and true consideration paid for this instrument is \$750,000.00 and the mutual obligations and benefits to each party.

Print name and title be aw signature NOTARY PUBLIC OF NEW JERSEY

My Commission Expires Nov. 25, 2003

(STATE AGRICULTURE DEVELOPMENT COMMITTEE)

The State Agriculture Development Committee has approved the purchase of the development easement on the Premises pursuant to the Agriculture Retention and Development Act, N.J.S.A. 4:1C-11 et seq., P.L. 1983, c.32 and the Garden State Preservation Trust Act, N.J.S.A. 13:8C-1 et seq., P.L. 1999, c.152 and hereby accepts and approves the foregoing restrictions, benefits and covenants.

4-25-02 Gregory Romano, Executive Director

State Agriculture Development Committee

,20 02,

STATE OF NEW JERSEY, COUNTY OF Mercer SS.:

I CERTIFY that on Anoil

personally came

Greening Remand before me and acknowledged under oath, to my satisfaction, that this person:

(a) is named in and personally signed this DEED OF EASEMENT, (b) signed, sealed and delivered this DEED OF EASEMENT as the Committee's act and deed. and

(c) is the Executive Director of the State Agriculture Development Committee.

Print name and title below signature

U. Green low Ø. dre State of New Jersen

S:\NONPROFITS\sussex\PMI\DeedofEasement.doc

P.M.I

8147 Bk: 02704 Ps: 00284

384 PENWELL ROAD PORT MURRAY, N.J. 07865

PHONE: 908-852-6372 FAX: 908-852-7726

Lot 1,01 Block 1001

Description of property situate in the Township of Fredon, Sussex County, New Jersey.

BEGINNING at a point in the southeasterly sideline of Ridge Road (a.k.a. County Route 519), (having New Jersey State Plane NAD 83 Coordinates of North 805587.05 East 416691.13) said point being the 8th corner described in Deed Book 1439, Page 68 etc. and also the most northerly corner of Lot 4, Block 1001 and from said point and place of BEGINNING: running thence

1. Along Lot 4, Block 1001, South 46 degrees 13 minutes 35 seconds East (passing over an iron found at 7.34 feet in the northeasterly line of Lot 4, Block 1001) a distance of 207.27 feet to an iron found; thence

2. Still along Lot 4, Block 1001, South 46 degrees 31 minutes 09 seconds West a distance of 200.03 feet to an iron found; thence

3. Along Lot 5, Block 1001, South 46 degrees 19 minutes 45 seconds East a distance of 95.88 feet to an iron found; thence

4. Along the rear line of Lots 5, 6, 7, and part of Lot 8, Block 1001, South 45 degrees 32 minutes 12 seconds West a distance of 485.07 feet to an iron bolt found; thence

5. Along the rear line of Lots 8, 9, 10, 11, 12 and 13, Block 1001, South 40 degrees 24 minutes 17 seconds West a distance of 592.03 feet to an iron found; thence

6. The following three courses along the northerly line of "Final Plat - Windy Brow Meadow" filed in the Sussex County Clerk's Office on March 18, 1993 as Map No. 1059, North 75 degrees 30 minutes 53 seconds East a distance of 238.63 feet to an iron found; thence

7. South 74 degrees 00 minutes 04 seconds East a distance of 319.33 feet to an iron found; thence

8. South 61 degrees 02 minutes 03 seconds East a distance of 805.27 feet to an iron found; thence

N.J. LIC. No. 15537 PENN, LIC. No. 18099-E

9. Along Lot 30, Block 1001, North 42 degrees 38 minutes 11 seconds East a distance of 584.10 feet to an iron set; thence

10. Still along Lot 30, Block 1001, and partly along a stone row, North 42 degrees 37 minutes 41 seconds East a distance of 1,268.22 feet to a set stone found; thence

11. Still along Lot 30, Block 1001, South 46 degrees 46 minutes 59 seconds East a distance of 254.67 feet to a an iron found on the municipal boundary line between the Township of Fredon and the Town of Newton; thence

12. Along said municipal boundary line North 8 degrees 52 minutes 12 seconds East a distance of 437.35 feet to an iron found; thence

13. Still along said municipal boundary line North 35 degrees 16 minutes 09 seconds West a distance of 1,279.68 feet to an iron found; thence

14. Still along the municipal boundary line North 34 degrees 57 minutes 25 seconds West a distance of 163.99 feet to a point on the southeasterly sideline of Ridge Road (at 1.95 feet from its termination, this line passes over an iron spike); thence

15. Along the southeasterly sideline of Ridge Road South 44 degrees 00 minutes 39 seconds West a distance of 208.14 feet to a point of curvature; thence

16. Southwesterly along the southeasterly sideline of Ridge Road on a curve to the right having a radius of 5,746.15 feet an arc length of 30.28 feet to a point; thence

17. Along Lot 1.06, Block 1001, South 40 degrees 20 minutes 21 seconds East a distance of 203.87 feet to an iron found; thence

18. Along the rear line of Lots 1.06, 1.05, 1.04 and 1.03, Block 1001, South 45 degrees 10 minutes 00 seconds West a distance of 800.10 feet to an iron found; thence

19. Along Lot 2.02, Block 1001, and along a stone row, South 43 degrees 16 minutes 08 seconds East a distance of 400.01 feet to an iron found; thence

20. Still along Lot 2.02, Block 1001, South 46 degrees 40 minutes 35 seconds West a distance of 461.40 feet to an iron found; thence

21. Still along Lot 2.02, Block 1001, North 43 degrees 14 minutes 55 seconds West a distance of 127.10 feet to a metal fence post; thence

22. Still along Lot 2.02, Block 1001, South 46 degrees 39 minutes 34 seconds West a distance of 180.77 feet to an iron found; thence

23. Still along Lot 2.02, Block 1001, North 46 degrees 18 minutes 17 seconds West a distance of 263.63 feet to an iron found; thence

24. Along Lot 3, Block 1001, North 46 degrees 20 minutes 49 seconds West (passing over an iron found at 199.74 feet in the southwesterly line of Lot 3, Block 1001) a distance of 206.30 feet to a point in the southeasterly sideline of Ridge Road; thence

25. Along the southeasterly sideline of Ridge Road, southwesterly on a curve to the left having a radius of 5,713.15 feet an arc length of 55.15 feet to the point and place of BEGINNING.

Containing 68.3676 acres more or less.

Prepared in accordance with a survey made by Allen Nichols, P.D.S. dated June 5, 2001.

Allen Nichols, P.L.S License No. 15537 June 5, 2001

ALLEN NICHOLS, JR.

LAND SURVEYOR 8147 Bk: 02704 Fs: 00287

384 PENWELL ROAD

PORT MURRAY, N.J. 07865

PHONE: 908-852-6372 FAX: 908-852-7726

7

P.M.I.

Lot 33 Block 801

Description of property situate in the Township of Fredon, Sussex County, New Jersey.

BEGINNING at a "v" cut found on the top of a small limestone set stone (having New Jersey State Plane NAD 83 Coordinates of North 807967.60 East 417558.28) at the intersection of stone and wire fences, said point being the first corner of the whole tract of 247.51 acres of land of which this is a part, said point of BEGINNING being described in Deed Book 1439, Page 68 etc. and from said point and place of BEGINNING: running thence the following five courses along the first through fifth courses respectively of said whole tract

1. Along Lot 1.01, Block 801, lands formerly "Whittemore's" Farm and now or formerly Kenneth D. Martin, running in part generally along a stone row and wire fence, South 43 degrees 18 minutes 48 seconds West a distance of 1,402.39 feet to an iron pipe found; thence

2. Still along Lot 1.01, Block 801, North 48 degrees 03 minutes 11 seconds West a distance of 310.39 feet to an iron pipe found; thence

3. Along Lot 8, Block 801, running in part along a stone row, South 45 degrees 01 minutes 32 seconds West a distance of 1,097.89 feet to an iron found in a swamp, said point being the fourth corner of the whole tract; thence

4. Along Lot 32.03, Block 801, South 46 degrees 06 minutes 14 seconds East a distance of 1,304.24 feet to a concrete monument set on the northwesterly sideline of Ridge Road (a.k.a. County Route 519); thence

5. Along the northwesterly sideline of Ridge Road the following 13 courses; North 45 degrees 27 minutes 51 seconds East a distance of 104.21 feet to a point of curvature; thence

6. Northeasterly on a curve to the right having a radius of 5,746.15 feet an arc length of 167.15 feet to a point of tangency; thence

N.J. LIC. No. 15537

PENN, LIC. No. 18099-E

7. North 47 degrees 07 minutes 51 seconds East a distance of 317.25 feet to a point of curvature; thence

8. Northeasterly on a curve to the left having a radius of 2,848.43 feet an arc length of 159.91 feet to a point of tangency; thence

9. North 43 degrees 54 minutes 51 seconds East a distance of 41.07 feet to a point of curvature; thence

10. Northeasterly on a curve to the right having a radius of 3,836.33 feet an arc length of 170.74 feet to a point of tangency; thence

11. North 46 degrees 27 minutes 51 seconds East a distance of 56.48 feet to a point of curvature; thence

12. Northeasterly on a curve to the left having a radius of 5,713.15 feet an arc length of 207.74 feet to a point of tangency; thence

13. North 44 degrees 22 minutes 51 East a distance of 206.60 feet to a point of curvature; thence

14. Northeasterly on a curve to the right having a radius of 5,746.15 feet an arc length of 120.35 feet to a point of tangency; thence

15. North 45 degrees 34 minutes 51 seconds East a distance of 49.39 feet to a point of curvature; thence

16. Northeasterly on a curve to the left having a radius of 5,713.15 feet an arc length of 156.56 to a point of tangency; thence

17. North 44 degrees 00 minutes 39 seconds East a distance of 210.68 feet to a concrete monument set on the municipal boundary line between the Township of Fredon and the Town of Newton; thence

18. Along said municipal boundary line North, 34 degrees 08 minutes 50 seconds West a distance of 185.65 feet to an iron found; thence

19. Still along said municipal boundary line, North 28 degrees 41 minutes 29 seconds East a distance of 540.09 feet to an iron pipe found; thence

20. Still along said municipal boundary line, North 47 degrees 23 minutes 50 seconds West a distance of 716.15 feet to the point and place of BEGINNING.

Containing 63.7318 acres more or less

.

Prepared in accordance with a survey made by Allen Nichols, P.I.S. dated June 5, 2001.

C Allen Nichols, P.L.S. License No. 15537 June 5, 2001

*. ¤

397 -

SCHEDULE B

Grantor certifies that at the time of the application to sell the development easement to the Grantee no nonagricultural uses existed. Grantor further certifies that at the time of the execution of this Deed of Easement no nonagricultural uses exist.

RECORDERETURN to LENUX TATLE AGENCY, (1C 256 ISROAD ST 13100MFIELD NJ 07003 LK-00

	645 - Affidavit of Consideration 7-1 (Rev. 1/00) 10	AFFIDAVIT C	F CONS	OF NEW JERSEY DERATION OR EXEMPTION 1968, c. 49) or	ALL-STATE Lege A Division of ALL-STA (908) 272-0800			
				L EXEMPTION . 1975, c. 176)				
	To be recorded with Deed pursuant to P.L. 1968, c. 49, as amended by P.L. 1991, c. 308 (N.J.S.A. 46:15-5 et seq.)							
					ER'S USE ONLY			
ST/	ATE OF NEW JERSEY		SS:	Realty Transfer Fee	0,000			
CO	UNTY OFEssex			Date	By NY			
	PARTY OR LEGAL REPRE	SENTATIVE (S	ee Tristmi	* Use symbol "C" to indicate the ctions #3, 4 and 5 on reverse sid		ounty use.		
1)]	Doppo F CI			, being duly sworn accor		her oath		
	Deponent Doulla B. Os	(Name)		, boing duy broth upon				
lepa	oses and says that he/she is the	Title Officer			in a deed dated A	ril 25, 2		
		1.00		entstive, Corporate Officer, Officer of Title Co., 1		11		
ran	sferring real property identified	as Block No. 100	01 .		Lot No1.(<u> </u>		
	ted at County Rt. 51	9, Fredon Twp,	IJ					
oca	ped at			dress, Municipality, County)				
					and	annexed hereto		
2)(CONSIDERATION (See I	nstruction #6.)						
-	Dependent states that with	respect to deed here	to annex	ed, the actual amount of mon	ev and the monetar	y value of any		
	Deponent states that, with er thing of value constituting t er realty, including the remain agreed to be paid by the gra- the transfer of title is \$_750	he entire compensati	on paid	or to be paid for the transfer is	or true to the lands	to be assumed		
3)] mp	FULL EXEMPTION FROM osed by P.L. 1968, c. 49 for the 1 sufficient.	FFF Dependent a	aima tha	t this dead transaction is fully e	vemnt from the Real	v Transfer Fee		
(b								
10) by of to the united	States of Amer	cica,	this State, or any in	strumentality,			
10			rica,	this State, or any in	<u>istrumentality</u> ,			
<u>,</u>	agency or subdivisi	on thereof						
4)]	agency or subdivisi	on thereof	NOTE: APPRO	this State, or any in All boxes below apply to grantor PRIATE CATEGORY MUST id claim for partial exemption. increased portion of the Realty	r(s) only. ALL BO BE CHECKED. Fo (See Instructions #)	XES IN vilure to do and #9.)		
4)]	agency or subdivisi PARTIAL EXEMPTION FF Deponent claims that this deed f6 for the following reason(s): SENIOR CITIZEN (See	on thereof COM FEE I transaction is exempt	NOTE: APPROI so will vo from the	All bozes below apply to grantor PRIATE CATEGORY MUST oid claim for partial exemption. increased portion of the Realty	r(s) only. ALL BO BE CHECKED. Fo (See Instructions #2 Transfer Fee impose	XES IN vilure to do and #9.)		
4)]	agency or subdivisi PARTIAL EXEMPTION FF Deponent claims that this deed 76 for the following reason(s):	on thereof COM FEE transaction is exempt Instruction #8.)	NOTE: APPROI so will vo from the	All boxes below apply to grants PRIATE CATEGORY MUST id claim for nurtical exemption.	r(s) only. ALL BO BE CHECKED. Fo (See Instructions #1 Transfer Fee impose s) at time of sale.	XES IN silure to do 8 and #9.) d by P.L. 1975,		
4)]	Agency or subdivisi PARTIAL EXEMPTION FF Deponent claims that this deed (6 for the following reason(s): SENIOR CITIZEN (See Grantor(s) 62 yrs. of age or One- or two-family resident BLIND (See Instruction #	on thereof COM FEE I transaction is exempt Instruction #8.) over. ² ial premises.	NOTE: APPRO so will vo from the	All boxes below apply to grantor PRIATE CATEGORY MUST oid claim for partial exemption. increased portion of the Realty owned and occupied by grantor(owners as joint tenants must all q BLED (See Instruction #8.	r(s) only. ALL BO BE CHECKED. Fo (See Instructions #2 Transfer Fee impose s) at time of sale. ualify except in the cas)	XES IN silure to do 8 and #9.) d by P.L. 1975,		
4)] . 17	Agency or subdivisi PARTIAL EXEMPTION FF Deponent claims that this deed to for the following reason(s): SENIOR CITIZEN (See Grantor(s) 62 yrs. of age or One- or two-family resident BLIND (See Instruction # Grantor(s) legally blind.*	on thereof COM FEE I transaction is exempt Instruction #8.) over.* ial premises. 8.)	NOTE: . APPRO so will vo from the C DISA	All boxes below apply to grantor PRIATE CATEGORY MUST oid claim for partial exemption. Increased portion of the Realty Owned and occupied by grantor(Owners as joint tenants must all q	r(s) only. ALL BO BE CHECKED. Fo (See Instructions #2 Transfer Fee impose s) at time of sale. palify except in the cas) lly disabled.*	XES IN silure to do 8 and #9.) d by P.L. 1975,		
4)] . 17	Agency or subdivisi PARTIAL EXEMPTION FF Deponent claims that this deed f6 for the following reason(s): SENIOR CITIZEN (See 1 Grantor(s) 62 yrs. of age or One- or two-family resident BLIND (See Instruction # Grantor(s) legally blind.* One- or two-family resident One- or two-family resident	on thereof COM FEE I transaction is exempt Instruction #8.) over. [*] ial premises. 8.) tial premises.	NOTE: . APPROJ so will void from the C C DISA C DISA C C DISA C C DISA	All boxes below apply to grantom PRIATE CATEGORY MUST ind claim for partial exemption. increased portion of the Realty Owned and occupied by grantor() Owners as joint fenants must all q IBLED (See Instruction #8. Grantor(s) permanently and tota Ine- or two-family residential pr Receiving disability payments.	r(s) only. ALL BO BE CHECKED. For (See Instructions # Transfer Fee impose s) at time of sale. ualify except in the cas) lly disabled.* emises.	XES IN silure to do 8 and #9.) d by P.L. 1975,		
4)] . 17	Agency or subdivisi PARTIAL EXEMPTION FF Deponent claims that this deed (6 for the following reason(s): SENIOR CITIZEN (See Grantor(s) 62 yrs. of age or One- or two-family resident BLIND (See Instruction # Grantor(s) legally blind.* One- or two-family resident One- or two-family resident	on thereof COM FEE I transaction is exempt Instruction #8.) over. ² ial premises. 8.) tial premises. mtor(s) at time of	NOTE: . APPROJ so will void from the C DISA C DISA C C DISA C C DISA C C DISA C C C C C C C C C C C C C	All boxes below apply to grantor PRIATE CATEGORY MUST id claim for partial exemption. increased portion of the Realty owned and occupied by grantor()wners as joint tenants must all q IBLED (See Instruction #8. Grantor(s) permanently and tota)ne- or two-family residential pr	r(s) only. ALL BO BE CHECKED. For (See Instructions # Transfer Fee impose s) at time of sale. ualify except in the cas) lly disabled.* emises.	XES IN silure to do 8 and #9.) d by P.L. 1975,		
4)] . 17	Agency or subdivisi PARTIAL EXEMPTION FF Deponent claims that this deed f6 for the following reason(s): SENIOR CITIZEN (See 1 Grantor(s) 62 yrs. of age or One- or two-family resident BLIND (See Instruction # Grantor(s) legally blind.* One- or two-family resident One- or two-family resident	on thereof COM FEE I transaction is exempt Instruction #8.) over.* ial premises. 8.) tial premises. at time of other than spouse or	NOTE: APPROJ Bo will vo from the DISA DISA C DISA C C D C D C D C C D C C C C C C C C C	All boxes below apply to granion PRIATE CATEGORY MUST oid claim for partial exemption. increased portion of the Realty Dwned and occupied by grantor(Dwners as joint tenants must all q BLED (See Instruction #8. Grantor(s) permanently and tota Dne- or two-family residential pr Receiving disability payments. Dwned and occupied by grantor(s) Not gainfully employed. No owners as joint tenants other	r(s) only. ALL BO BE CHECKED. Fo (See Instructions #2 Transfer Fee impose s) at time of sale. nualify except in the cas) lly disabled.* emises. s) at time of sale.	XES IN silure to do 8 and #9.) d by P.L. 1975,		
4)] 	Agency or subdivisi PARTIAL EXEMPTION FF Deponent claims that this deed to for the following reason(s): SENIOR CIFIZEN (See 1 Grantor(s) 62 yrs. of age or One- or two-family resident BLIND (See Instruction # Grantor(s) legally blind.* One- or two-family resident Owned and occupied by grassile. No owners as joint tenants other qualified exempt own	on thereof COM FEE I transaction is exempt Instruction #8.) over.* ial premises. 8.) tial premises. 1.1 tial premises. 1.1 other than spouse or ers.	NOTE: APPRO Bo will vo from the DISA DISA DISA 0 0 0 0 0 0 0 0 0 0 0 0 0 0 0 0 0 0 0	All boxes below apply to grantor PRIATE CATEGORY MUST oid claim for partial exemption. increased portion of the Realty Dwned and occupied by grantor()where as joint tenants must all q BLED (See Instruction #8. Grantor(s) permanently and tota)ne- or two-family residential pr Receiving disability payments.)whed and occupied by grantor(s) Not gainfully employed. No owners as joint tenants other pulified exempt owners.	r(s) only. ALL BO BE CHECKED. Fo (See Instructions #2 Transfer Fee impose s) at time of sale. nualify except in the cas) lly disabled.* emises. s) at time of sale.	XES IN silure to do 8 and #9.) d by P.L. 1975,		
4)] . 17 4) 3)	Agency or subdivisi PARTIAL EXEMPTION FF Deponent claims that this deed (6 for the following reason(s): SENIOR CITIZEN (See Grantor(s) 62 yrs. of age or One- or two-family resident BLIND (See Instruction # Grantor(s) legally blind.* One- or two-family resident One- or two-family resident No owners as joint tenants other qualified exempt own THE CASE OF HUSBAND AND WIFF	on thereof COM FEE I transaction is exempt Instruction #8.) over.* ial premises. 8.) tial premises. 8.) tial premises. at time of other than spouse or ers. c, ONLY ONE GRANTOR N	NOTE: APPRO so will vo from the C C DISA G C C DISA G C C Q Q Q Q Q Q Q Q Q Q Q Q Q Q Q Q Q	All boxes below apply to grantor PRIATE CATEGORY MUST oid claim for partial exemption. increased portion of the Realty owned and occupied by grantor() owners as joint tenants must all q BLED (See Instruction #8. Frantor(s) permanently and tota one- or two-family residential pr Receiving disability payments. Jowned and occupied by grantor() Not gainfully employed. No owners as joint tenants other pualified exempt owners. LIFY	r(s) only. ALL BO BE CHECKED. Fo (See Instructions #2 Transfer Fee impose s) at time of sale. nualify except in the cas) lly disabled.* emises. s) at time of sale.	XES IN silure to do 8 and #9.) d by P.L. 1975,		
4)] 	Agency or subdivisi PARTIAL EXEMPTION FF Deponent claims that this deed (6 for the following reason(s): SENIOR CITIZEN (See Grantor(s) 62 yrs. of age or One- or two-family resident BLIND (See Instruction # Grantor(s) legally blind.* Grantor(s) legally blind.* One- or two-family resident Owned and occupied by gra- sale. No owners as joint tenants other qualified exempt own THE CASE OF HUSBAND AND WIFF LOW AND MODERATE IN Affordable According to HU	on thereof COM FEE I transaction is exempt Instruction #8.) over. ² ial premises. 8.) tial premises. antor(s) at time of other than spouse or ers. c, ONLY ONE GRANTOR N ICOME HOUSING ID Standards.	NOTE: . APPRO so will vo from the C DISA C DISA C C D C C D C C C C C C C C C C C C C	All boxes below apply to grantor PRIATE CATEGORY MUST oid claim for partial exemption. increased portion of the Realty owned and occupied by grantor() owners as joint tenants must all q IBLED (See Instruction #8. Grantor(s) permanently and tota one- or two-family residential pr Acceiving disability payments. Owned and occupied by grantor() Not gainfully employed. No owners as joint tenants other pualified exempt owners. LIFY Instruction #8.) Reserved for Occupancy.	r(s) only. ALL BO BE CHECKED. Fo (See Instructions #2 Transfer Fee impose s) at time of sale. nualify except in the cas) lly disabled.* emises. s) at time of sale.	XES IN silure to do 8 and #9.) d by P.L. 1975,		
4)] . 17 4) 3)	Agency or subdivisi PARTIAL EXEMPTION FF Deponent claims that this deed to for the following reason(s): SENIOR CIFIZEN (See Grantor(s) 62 yrs. of age or One- or two-family resident BLIND (See Instruction # Grantor(s) legally blind.* One- or two-family resident Owned and occupied by grassile. No owners as joint tenants other qualified exempt own THE CASE OF HUSBAND AND WIFF LOW AND MODERATE IN Affordable According to HU Meets Income Requirement	on thereof COM FEE I transaction is exempt I transaction #8.) over.* ial premises. 8.) tial premises. 8.) tial premises. 8.) tial premises. 8.) tial premises. 8.) Comer than spouse or ers. COME HOUSING ID Standards. a of Region.	NOTE: . APPRO so will vo from the C DISA C DISA C C D C C D C C C C C C C C C C C C C	All boxes below apply to granion PRIATE CATEGORY MUST oid claim for partial exemption. increased portion of the Realty Dwned and occupied by grantor(Dwners as joint tenants must all q BLED (See Instruction #8. Grantor(s) permanently and tota Due- or two-family residential pr Receiving disability payments. Dwned and occupied by grantor(s) Not gainfully employed. No owners as joint tenants other pulified exempt owners. LIFY	r(s) only. ALL BO BE CHECKED. Fo (See Instructions #2 Transfer Fee impose s) at time of sale. nualify except in the cas) lly disabled.* emises. s) at time of sale.	XES IN silure to do 8 and #9.) d by P.L. 1975,		
4)] . 17 4) 3)	Agency or subdivisi PARTIAL EXEMPTION FF Deponent claims that this deed (6 for the following reason(s): SENIOR CITIZEN (See Grantor(s) 62 yrs. of age or One- or two-family resident BLIND (See Instruction # Grantor(s) legally blind.* One- or two-family resident Owned and occupied by grassile. No owners as joint tenants other qualified exempt own THE CASE OF HUSBAND AND WIFF LOW AND MODERATE IN Affordable According to HU Meets Income Requirement NEW CONSTRUCTION Entirely new improvement.	on thereof COM FEE I transaction is exempt I transaction #8.) over.* ial premises. 8.) tial premises. 8.] tial premises. 1.] tial premises. 1.]	NOTE: . APPRO so will vo from the DISA DISA C DISA C DISA C C DISA C C C C C C C C C C C C C	All boxes below apply to grantor PRIATE CATEGORY MUST oid claim for partial exemption. increased portion of the Realty owned and occupied by grantor() owners as joint tenants must all q IBLED (See Instruction #8. Grantor(s) permanently and tota one- or two-family residential pr Acceiving disability payments. Owned and occupied by grantor() Not gainfully employed. No owners as joint tenants other pualified exempt owners. LIFY Instruction #8.) Reserved for Occupancy.	r(s) only. ALL BO BE CHECKED. Fo (See Instructions #2 Transfer Fee impose s) at time of sale. nualify except in the cas) lly disabled.* emises. s) at time of sale.	XES IN silure to do 8 and #9.) d by P.L. 1975,		
4)] 4)] 4)] 3) 7] 3) 7] 7] 7] 7] 7] 7]	Agency or subdivisi PARTIAL EXEMPTION FF Deponent claims that this deed (6 for the following reason(s): SENIOR CITIZEN (See Grantor(s) 62 yrs. of age or One- or two-family resident BLIND (See Instruction # Grantor(s) legally blind.* One- or two-family resident One- or two-family resident Department of the two-family resident New CONSTRUCTION Entirely new improvement. Not previously used for any	on thereof COM FEE I transaction is exempt Instruction #8.) over.* ial premises. 8.) tial premises. 8.) 1.0 1.0 1.0 1.0 1.0 1.0 1.0 1.0	NOTE: APPRO so will vo from the OC DISA G DISA G C DISA G C Q EED QUAI (See In R S S S S S S S N N S S S S S S S S S S	All boxes below apply to grantor PRIATE CATEGORY MUST oid claim for partial exemption. increased portion of the Realty owned and occupied by grantor() owners as joint tenants must all q IBLED (See Instruction #8. Frantor(s) permanently and tota Dne- or two-family residential pr Receiving disability payments. Journed and occupied by grantor() vot gainfully employed. No owners as joint tenants other qualified exempt owners. LIFY Instruction #8.) Reserved for Occupancy. Subject to Resale Controls.	r(s) only. ALL BO BE CHECKED. For (See Instructions #2 Transfer Fee impose s) at time of sale. ualify except in the cas) lly disabled.* emises. s) at time of sale. than spouse or other	XES IN vilure to do 8 and #9.) d by P.L. 1975, se of a spouse.		
4)] 4)] 4)] 3) 7] 3) 7] 7] 7] 7] 7]	Agency or subdivisi PARTIAL EXEMPTION FF Deponent claims that this deed (6 for the following reason(s): SENIOR CITIZEN (See Grantor(s) 62 yrs. of age or One- or two-family resident BLIND (See Instruction # Grantor(s) legally blind.* One- or two-family resident Owned and occupied by grassile. No owners as joint tenants other qualified exempt own THE CASE OF HUSBAND AND WIFF LOW AND MODERATE IN Affordable According to HU Meets Income Requirement NEW CONSTRUCTION Entirely new improvement.	on thereof COM FEE I transaction is exempt I transaction #8.) over.* ial premises. 8.) tial premises. 8.] tial premises. 7.] tial premises. 7.] tial premises. 7.]	NOTE: APPRO so will vo from the C DISA G DISA G C DISA G C C DISA G C C C S C C C C C C C C C C C C C C C	All boxes below apply to grantor PRIATE CATEGORY MUST oid claim for partial exemption. increased portion of the Realty owned and occupied by grantor() owners as joint tenants must all q IBLED (See Instruction #8. Frantor(s) permanently and tota Dne- or two-family residential pr Receiving disability payments. Journed and occupied by grantor() vot gainfully employed. No owners as joint tenants other qualified exempt owners. LIFY Instruction #8.) Reserved for Occupancy. Subject to Resale Controls.	r(s) only. ALL BO BE CHECKED. For (See Instructions #2 Transfer Fee impose s) at time of sale. ualify except in the cas) lly disabled.* emises. s) at time of sale. than spouse or other	XES IN silure to do 8 and #9.) d by P.L. 1975, se of a spouse.		
4)] 4)] 3) 3) 7 IN 7) 7)	Agency or subdivisi PARTIAL EXEMPTION FF Deponent claims that this deed (6 for the following reason(s): SENIOR CIFIZEN (See Grantor(s) 62 yrs. of age or One- or two-family resident BLIND (See Instruction # Grantor(s) legally blind.* One- or two-family resident One- or two-family resident No owners as joint tenants other qualified exempt own THE CASE OF HUSBAND AND WIFF LOW AND MODERATE IN Affordable According to HU Meets Income Requirement. Not previously used for any Deponent makes this Affidavit t with in accordance with the prov	on thereof COM FEE I transaction is exempt I transaction #8.) over.* ial premises. 8.) tial premises. 8.] tial premises. 7.] tial premises. 7.] tial premises. 7.]	NOTE: APPRO so will vo from the C DISA G DISA G C DISA G C C DISA G C C C S C C C C C C C C C C C C C C C	All boxes below apply to grantor PRIATE CATEGORY MUST oid claim for partial exemption. increased portion of the Realty owned and occupied by grantor() owners as joint tenants must all q IBLED (See Instruction #8. Grantor(s) permanently and tota one- or two-family residential pr Receiving disability payments. owned and occupied by grantor() Not gainfully employed. No owners as joint tenants other pualified exempt owners. LIFY Instruction #8.) Reserved for Occupancy. Subject to Resale Controls. Not previously occupied. egister of Deeds to record the de	r(s) only. ALL BO BE CHECKED. For (See Instructions #1 Transfer Fee impose s) at time of sale. pualify except in the case) lly disabled.* emises. s) at time of sale. than spouse or other	XES IN illure to do 8 and #9.) d by P.L. 1975, se of a spouse. submitted		
(4)] (4)] (4)] (4)] (4)] (4)] (4)] (4)]	Agency or subdivisi PARTIAL EXEMPTION FF Deponent claims that this deed 6 for the following reason(s): SENIOR CITIZEN (See Grantor(s) 62 yrs. of age or One- or two-family resident BLIND (See Instruction # Grantor(s) legally blind.* One- or two-family resident Owned and occupied by grs sale. No owners as joint tenants other qualified exempt own THE CASE OF HUSBAND AND WIFF LOW AND MODERATE IN Affordable According to HU Meets Income Requirement. Not previously used for any Deponent makes this Affidavit to with in accordance with the proviscribed and sworn to before me 14th	on thereof COM FEE It ransaction is exempt Instruction #8.) over. ² ial premises. 8.) tial premises. antor(s) at time of other than spouse or ers. C, ONLY ONE GRANTOR N ICOME HOUSING ID Standards. a of Region. (See Instruction #9.) purpose. o induce the County Cl risions of P.L. 1968, c.	NOTE: APPRO so will vo from the DISA DISA C DISA C DISA C D S C C D S C C D S C C C C C C C C C	All boxes below apply to grantor PRIATE CATEGORY MUST increased portion of the Realty Dwned and occupied by grantor(i) owners as joint tenants must all q IBLED (See Instruction #8. Grantor(s) permanently and tota Ine- or two-family residential pr Receiving disability payments. Dwned and occupied by grantor(i) Not gainfully employed. No owners as joint tenants other pualified exempt owners. LIFY Instruction #8.) Reserved for Occupancy. Subject to Resale Controls. Not previously occupied. egister of Deeds to record the de Warmen Tthe	r(s) only. ALL BO BE CHECKED. For (See Instructions #2 Transfer Fee impose s) at time of sale. ualify except in the cas) lly disabled.* emises. s) at time of sale. than spouse or other	XES IN illure to do 8 and #9.) d by P.L. 1975, se of a spouse. submitted		
(4)] (4)] (4)] (4)] (4)] (4)] (4)] (4)]	Agency or subdivisi PARTIAL EXEMPTION FF Deponent claims that this deed (6 for the following reason(s): SENIOR CITIZEN (See Grantor(s) 62 yrs. of age or One- or two-family resident BLIND (See Instruction # Grantor(s) legally blind.* One- or two-family resident One- or two-family resident Not previously used for any Deponent makes this Affidavit to with in accordance with the prov- scribed and sworn to before me	on thereof COM FEE I transaction is exempt Instruction #8.) over.* ial premises. 8.) itial premises. 8.] Itial premises. 9.] Itial premise. 9.] Itial premise. 9.] 1.] 1.] 1.] 1.] 1.] 1.] 1.] 1	NOTE: APPRO so will vo from the C DISA G C DISA G C D D S C C D S C C D S C C D C C D C C D C C C C C C C C C C C C C	All boxes below apply to grantor PRIATE CATEGORY MUST oid claim for partial exemption. increased portion of the Realty Dwned and occupied by grantor() bwners as joint tenants must all q IBLED (See Instruction #8. Frantor(s) permanently and tota Dime or two-family residential pr Receiving disability payments. Dwned and occupied by grantor() Vot gainfully employed. No owners as joint tenants other qualified exempt owners. LIFY Instruction #8.) Reserved for Occupancy. Subject to Resale Controls. Not previously occupied. egister of Deeds to record the de Mame of the tenants Name of the tenants	r(s) only. ALL BO BE CHECKED. For (See Instructions #1 Transfer Fee impose s) at time of sale. pualify except in the case) lly disabled.* emises. s) at time of sale. than spouse or other	XES IN illure to do 8 and #9.) d by P.L. 1975, se of a spouse. submitted		
(4)] (4)] (4)] (4)] (4)] (4)] (4)] (4)]	Agency or subdivisi PARTIAL EXEMPTION FF Deponent claims that this deed 6 for the following reason(s): SENIOR CITIZEN (See Grantor(s) 62 yrs. of age or One- or two-family resident BLIND (See Instruction # Grantor(s) legally blind.* One- or two-family resident Owned and occupied by grs sale. No owners as joint tenants other qualified exempt own THE CASE OF HUSBAND AND WIFF LOW AND MODERATE IN Affordable According to HU Meets Income Requirement. Not previously used for any Deponent makes this Affidavit to with in accordance with the proviscribed and sworn to before me 14th	on thereof COM FEE It ransaction is exempt Instruction #8.) over. ² ial premises. 8.) tial premises. antor(s) at time of other than spouse or ers. C, ONLY ONE GRANTOR N ICOME HOUSING ID Standards. a of Region. (See Instruction #9.) purpose. o induce the County Cl risions of P.L. 1968, c.	NOTE: APPRO so will vo from the C C DISA C C DISA C C DISA C C DISA C C C C C C C C C C C C C	All boxes below apply to grantor PRIATE CATEGORY MUST oid claim for partial exemption. increased portion of the Realty Dwned and occupied by grantor() bwners as joint tenants must all q IBLED (See Instruction #8. Frantor(s) permanently and tota Dime or two-family residential pr Receiving disability payments. Dwned and occupied by grantor() Vot gainfully employed. No owners as joint tenants other qualified exempt owners. LIFY Instruction #8.) Reserved for Occupancy. Subject to Resale Controls. Not previously occupied. egister of Deeds to record the de Mame of the tenants Name of the tenants	r(s) only. ALL BO BE CHECKED. For (See Instructions #1 Transfer Fee impose s) at time of sale. pualify except in the case) lly disabled.* emises. s) at time of sale. than spouse or other	XES IN illure to do 8 and #9.) d by P.L. 1975, se of a spouse. submitted		
(4)] (4)] (4)] (4)] (4)] (4)] (4)] (4)]	Agency or subdivisi PARTIAL EXEMPTION FF Deponent claims that this deed 6 for the following reason(s): SENIOR CITIZEN (See Grantor(s) 62 yrs. of age or One- or two-family resident BLIND (See Instruction # Grantor(s) legally blind.* One- or two-family resident Owned and occupied by grs sale. No owners as joint tenants other qualified exempt own THE CASE OF HUSBAND AND WIFF LOW AND MODERATE IN Affordable According to HU Meets Income Requirement. Not previously used for any Deponent makes this Affidavit to with in accordance with the proviscribed and sworn to before me 14th	on thereof COM FEE It transaction is exempt Instruction #8.) over. ² ial premises. 8.) tial premises. 8.) tian spouse or 8.) tial content than spouse or 8.) tial content than spouse or 8.) tial premises. 9.) purpose. 9.) 10. 10. 10. 10. 10. 10. 10. 10.	NOTE: APPRO so will vo from the C C DISA C C DISA C C DISA C C DISA C C C C C C C C C C C C C	All boxes below apply to grantor PRIATE CATEGORY MUST oid claim for partial exemption. increased portion of the Realty Dwned and occupied by grantor() bwners as joint tenants must all q IBLED (See Instruction #8. Frantor(s) permanently and tota Dre- or two-family residential pr Receiving disability payments. Dwned and occupied by grantor() Not gainfully employed. No owners as joint tenants other pualified exempt owners. LIFY Instruction #8.) Reserved for Occupancy. Subject to Resale Controls. Not previously occupied. egister of Deeds to record the de Mame of itit = 1:50000	r(s) only. ALL BO BE CHECKED. For (See Instructions #1 Transfer Fee impose s) at time of sale. pualify except in the case) lly disabled.* emises. s) at time of sale. than spouse or other	XES IN illure to do 8 and #9.) d by P.L. 1975, se of a spouse. submitted		
4)] 4)] 3) 1N 3) 1N 3) 1N 3) 1N 3) 1N 3) 1N 3)	Agency or subdivisi PARTIAL EXEMPTION FF Deponent claims that this deed 6 for the following reason(s): SENIOR CITIZEN (See Grantor(s) 62 yrs. of age or One- or two-family resident BLIND (See Instruction # Grantor(s) legally blind.* One- or two-family resident Owned and occupied by grs sale. No owners as joint tenants other qualified exempt own THE CASE OF HUSBAND AND WIFF LOW AND MODERATE IN Affordable According to HU Meets Income Requirement. Not previously used for any Deponent makes this Affidavit to with in accordance with the prov- scribed and sworn to before me 14th of January, 2003.	on thereof COM FEE I transaction is exempt Instruction #8.) over.* ial premises. 8.) tial premises. antor(s) at time of other than spouse or ers. COME HOUSING ID Standards. a of Region. (See Instruction #9.) purpose. o induce the County Cl risions of P.L. 1968, c. Donna %. 2/0 Lerror 255 Broad Address of Report	NOTE: APPRO eo will vo from the DISA C DISA C DISA C C DISA C C DISA C C D S C S C S C S C S C S C S C S C S	All boxes below apply to grantor PRIATE CATEGORY MUST prid claim for partial exemption. increased portion of the Realty owned and occupied by grantor() bwners as joint tenants must all q IBLED (See Instruction #8. Frantor(s) permanently and tota One- or two-family residential pr Receiving disability payments. bwned and occupied by grantor() Not gainfully employed. No owners as joint tenants other pualified exempt owners. LIFY INSTRUCTION #8.) Reserved for Occupancy. Subject to Resale Controls. Not previously occupied. egister of Deeds to record the definition miti = % 3 CICY -07003 Address	r(s) only. ALL BO BE CHECKED. For (See Instructions #1 Transfer Fee impose s) at time of sale. ualify except in the cas) lly disabled.* emises. s) at time of sale. than spouse or other eed and accept the fee <u>For AL with Construction</u> Grantor (type above line)	XES IN viluere to do 8 and #9.) d by P.L. 1975, se of a spouse. submitted		
4)] 4)] 3) 1N 3) 1N 3) 1N 3) 1N 3) 1N 3) 1N 3)	Agency or subdivisi PARTIAL EXEMPTION FF Deponent claims that this deed 6 for the following reason(s): SENIOR CITIZEN (See Grantor(s) 62 yrs. of age or One- or two-family resident BLIND (See Instruction # Grantor(s) legally blind.* One- or two-family resident Owned and occupied by grs sale. No owners as joint tenants other qualified exempt own THE CASE OF HUSBAND AND WIFF LOW AND MODERATE IN Affordable According to HU Meets Income Requirement. Not previously used for any Deponent makes this Affidavit to with in accordance with the prov- scribed and sworn to before me 14th of January, 2003.	on thereof COM FEE Itransaction is exempt Instruction #8.) over. ² ial premises. 8.) ial premises. 9.) ICOME HOUSING ID Standards. 5. of Region. (See Instruction #9.) purpose. 0 induce the County Cl isions of P.L. 1968, c. 2.55 From 2.55 From 2.55 From 1.55	NOTE: APPRO eo will vo from the DISA C DISA C DISA C C DISA C C DISA C C D S C S C S C S C S C S C S C S C S	All boxes below apply to granter PRIATE CATEGORY MUST increased portion of the Realty Dwned and occupied by grantor(i) bowers as joint tenants must all q IBLED (See Instruction #8. Brantor(s) permanently and tota me- or two-family residential pr Receiving disability payments. Dwned and occupied by grantor(i) Not gainfully employed. No owners as joint tenants other pualified exempt owners. LIFY Istruction #8.) Reserved for Occupancy. Subject to Resale Controls. Not previously occupied. egister of Deeds to record the definitient in the intervent of County Clerk of County	r(s) only. ALL BO BE CHECKED. For (See Instructions for Transfer Fee impose s) at time of sale. ualify except in the car) lly disabled.* emises. s) at time of sale. than spouse or other eed and accept the fee <u>Check of Crantor at Time of Sale</u> (Grantor at Time of Sale Register of Deeds.	XES IN illure to do 8 and #9.) d by P.L. 1975, se of a spouse. submitted		
(4)] (4)] (4)] (4)] (4)] (4)] (4)] (4)]	Agency or subdivisi PARTIAL EXEMPTION FF Deponent claims that this deed 6 for the following reason(s): SENIOR CITIZEN (See Grantor(s) 62 yrs. of age or One- or two-family resident BLIND (See Instruction # Grantor(s) legally blind.* One- or two-family resident Owned and occupied by grs sale. No owners as joint tenants other qualified exempt own THE CASE OF HUSBAND AND WIFF LOW AND MODERATE IN Affordable According to HU Meets Income Requirement. Not previously used for any Deponent makes this Affidavit to with in accordance with the proviscribed and sworn to before me 14th	on thereof COM FEE I transaction is exempt I transaction #8.) over.* ial premises. 8.) itial premises. 9.] Itial premises. 9.] 1.] 1.] 1.] 1.] 1.] 1.] 1.] 1	NOTE: APPRO eo will vo from the DISA C DISA C DISA C C DISA C C DISA C C D S C S C S C S C S C S C S C S C S	All boxes below apply to granter PRIATE CATEGORY MUST increased portion of the Realty Dwned and occupied by grantor(i) bowers as joint tenants must all q IBLED (See Instruction #8. Brantor(s) permanently and tota me- or two-family residential pr Receiving disability payments. Dwned and occupied by grantor(i) Not gainfully employed. No owners as joint tenants other pualified exempt owners. LIFY Istruction #8.) Reserved for Occupancy. Subject to Resale Controls. Not previously occupied. egister of Deeds to record the definitient in the intervent of County Clerk of County	r(s) only. ALL BO BE CHECKED. For (See Instructions #1 Transfer Fee impose s) at time of sale. ualify except in the cas) lly disabled.* emises. s) at time of sale. than spouse or other eed and accept the fee <u>CALASE</u> (Grantor (type above line) of Grantor at Time of Sale (Register of Deeds.	XES IN illure to do 8 and #9.) d by P.L. 1975, se of a spouse. submitted		

·, •

-0

ORIGINAL - To be rotained by County. DUPLICATE - To be forwarded by County to Division of Taxation on partial exemption from fee (N.J.A.C. 18:16 - 8.12) TRIPLICATE - Is your file copy.

ORIGINAL AND DUPLICATE COPY MUST BE SUBMITTED WITH DEED TO COUNTY RECORDING OFFICER

INSTRUCTIONS

STATEMENT OF CONSIDERATION AND PAYMENT OF REALTY TRANSFER FEE ARE PREREQUISITES FOR RECORDING OF DEED

No county recording officer shall record any deed evidencing transfer of title to real property unless (a) the consideration is recited in the deed and in the acknowledgment or proof of the execution thereof, or (b) an Affidavit by one or more of the parties named in the deed or by their legal representatives declaring the consideration is annexed for recording with the deed, and (c) a fee at the rate of \$1.75 for each \$500.00 of consideration or fractional part [which fee shall be in addition to the recording fees imposed by P.L. 1965, c. 123, Section 2 (C. 22A:4-4.1)] shall be paid to the county recording officer at the time the deed is offered for recording. An additional fee at the rate of \$.75 for each \$500 of consideration or fractional part in excess of \$150,000.00 of consideration shall be paid to the county recording officer.

WHEN AFFIDAVIT MUST BE ANNEXED TO DEED 2.

- This Affidavit must be annexed to and recorded with the deed in the event full consideration is not recited in both the deed or the acknowledgment or proof of the execution. This Affidavit must also be annexed to and recorded with the deed where exemption from the fee is claimed. (a)
- (h)

LEGAL REPRESENTATIVE 3.

"Legal Representative" is to be interpreted broadly to include any person actively and responsibly participating in the transaction, such as but not limited to: an attorney representing one of the parties; a closing officer of a title company or lending institution participating in the transaction; a holder of power of attorney from grantor or grantee.

OFFICER OF CORPORATE GRANTOR OR CORPORATE GRANTEE 4.

Where a deponent is an officer of corporate grantor or grantee, the name of the corporation and the officer's title must be stated.

5. OFFICER OF TITLE COMPANY OR LENDING INSTITUTION Where a deponent is a closing officer of a title company or lending institution participating in the transaction, the name of the company or institution and the officer's title must be stated.

CONSIDERATION 6.

"Consideration" means in the case of any deed, the actual amount of money and the monetary value of any other thing of value constituting the entire compensation paid or to be paid for the transfer of title to the lands, tenements or other realty, including the remaining amount of any prior mortrage to which the transfer is subject to which is to be assumed and agreed to be paid by the grantee and any other lien or encumbrance thereon not paid, satisfied, or removed in connection with the transfer of title, (P.L. 1968, c. 49, Sec. 1 as amended.)

EXEMPTIONS FROM THE FEE

- The fee imposed by this Act shall not apply to a deed: (a) For a consideration of less than \$100.00; (b) By or to the United States of America, this State, or any instrumentality, agency or subdivision thereof; (c) Solely in order to provide or release security for a debt or obligation;
- Which confirms or corrects a deed previously recorded; On a sale for delinquent taxes or assessments; (d)
- (e) (f) On partition;
- By a receiver, trustee in bankruptey or liquidation, or assignee for the benefit of creditors; Eligible to be recorded as an "ancient deed" pursuant to R.S. 46:16-7; Acknowledged or proved on or before July 3, 1968; Between hashand and wife, or parent and child;
- (g) (h)
- (i)
- (j) (k)
- Conveying a cemetery lot or plot; In specific performance of a final judgment;
- (h)
- Releasing a right of reversion; Previously recorded in another county and full reality transfer fee paid or accounted for as evidenced by written instrument, attested to by (n) Trevenue technological country and the recording officer of the country of such prior recording, specifying the country, book, page, date of prior recording, and amount of realty transfer fee previously paid; By an executor or administrator of a decedent to a devisee or heir to effect distribution of the decedent's estate in accordance with the provisions of the decedent's will or the intestate laws of this State;
- (0)
- Recorded within 90 days following the entry of a divorce decree which dissolves the marriage between the grantor and grantee; (p)
- Issued by a cooperative corporation, as part of a conversion of all of the assets of the cooperative corporation into a condominium, to a ahareholder upon the surrender by the shareholder of all of the shareholder's stock in the cooperative corporation and the proprietary lease (q) entiting the shareholder to exclusive occupancy of a portion of the property owned by the corporation.

EXEMPTION FROM INCREASED FEE (P.L. 1975, c. 176, Section 4 as amended.) 8.

8. EXEMPTION FROM INCREASED FEE (P.L. 1975, c. 176, Section 4 as amended.) The following transfers of title to real property shall be exempt from payment of \$1.25 of the fee for each \$500.00 of consideration or fractional part thereof: 1, The sale of any one- or two-family residential premises which are owned and occupied by a senior citizen, blind person, or disabled person who is the seller in such transaction; provided, however, that except in the instance of a husband and wife no exemption shall be allowed if the property being sold is owned as joint tenants and one or more of the owners is not a senior citizen, blind person; 2, The sale of Low and Moderate Income Housing conforming to the requirements as established by this Act. For the purposes of this Act, the following definitions shall apply: "Blind person" means a person whose vision in his better eye with proper correction does not exceed 20/200 as measured by the Snellen chart or a person who has a field defect in his better eye with proper correction in which the peripheral field has contracted to such an extent that the widest diameter of visual field subtends an angular distance no greater than 20°. "Disabled person" means any resident of this State who is permanently and totally disabled, unable to engage in gainful employment, and receiving disability benefits or any other compensation under any Federal or State law. "Senior citizen," means any resident of this State of the age of 62 years or over. "Low and Moderate Income Housing" means any residential premises, or part thereof, affordable according to Federal Department of Housing and Urban Development or other recognized standards for home ownership and rental costs and occupied or reserved for occupancy by households with a gross income equal to 60% or less of the median grose household income for households of the same size within the housing region in which the housing is located, but shall linclude only those residential premises subject to resale controls pursuant to contractual guar

9. Transfer of title to real property upon which there is "new construction" shall be exempt from payment of \$1.00 of the \$1.75 fee for each \$500 of consideration or fractional part thereof not in excess of \$150,000.00. For the purposes of this Act, the following definition shall apply:

"New construction" means any conveyance or transfer of property upon which there is an entirely new improvement not previously occupied or used for any purpose.

"REALTY TRANSFER FEE" IS A FEE IN ADDITION TO OTHER RECORDING FEES 10.

The fee imposed under P.L. 1968, c. 49, as amended, is in addition to the usual recording fees imposed under P.L. 1965, c. 123, Sec. 2 (C. 22A:4-4.1.). The realty transfer fee is imposed upon grantors at the rate of \$1.75 for each \$500.00 of consideration or fractional part thereof, with an additional fee of \$.75 for each \$500.00 of consideration in excess of \$150,000.00. The fee is required to be collected by the county recording officer at the time the deed is offered for recording.

11. PENALTY FOR FALSIFICATION OF CONSIDERATION Any person who shall wilfully falsify the consideration recited in a deed or in the proof or acknowledgment of the execution of a deed or in the Affidavit declaring the consideration annexed to the deed is guilty of a crime of the fourth degree. (P.L. 1991, c. 308, Section 4)

NC1645 - Affidavit of Consideration or Exemption - RTF-1 - To be recorded with Deed Rev. 1/00 P4/00



ALL-STATE Legal® A Division of ALL-STATE International, Inc. (908) 272-0800

In partnership with

The Nature Conservancy and Ridge and Valley Conservancy



Information and Application for Sustainable Farm Businesses

2019 Growing Season

SAgE Site: 290 Route 206 South, Newton, NJ 07860 FoodshedAlliance.org

Primary Contact

Kendrya Close, Executive Director, Foodshed Alliance 908-362-7967 Cell 908-763-3665 Kendrya@FoodshedAlliance.org

Sustainable Agriculture Enterprise Committee

Bob Canace Board President Ridge and Valley Conservancy

> Kendrya Close Executive Director Foodshed Alliance

> Eric Derby Trustee Foodshed Alliance

> Jacob Hunt Trustee Foodshed Alliance

Lisa Kelly Development and Communications Director Foodshed Alliance

> Eric M. Olsen Lands Program Director The Nature Conservancy

> > Yvette Porter-Lee Volunteer Foodshed Alliance

Susi Tilley Executive Director Ridge and Valley Conservancy

> Lynda Tower Volunteer Foodshed Alliance

1

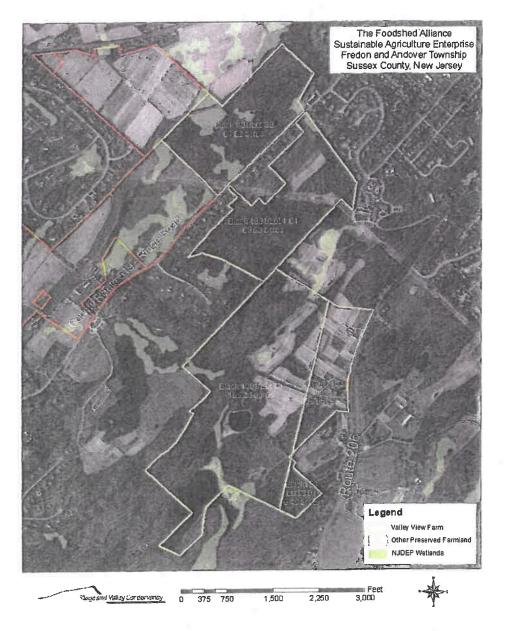
2019 Growing Season

Vision

The Foodshed Alliance Sustainable Agriculture Enterprise is a place where farmers who practice resilient agriculture can access land to expand, diversify, and teach about their farming methods, where people can learn about the source of food and the benefits of healthy food, where people can experience a unique natural landscape, and where a diverse natural world can thrive.

Location

290 Route 206 South, Newton, NJ 07860



Application for Sustainable Farm Businesses

2019 Growing Season

Background

The Nature Conservancy – New Jersey Chapter (TNC) is transferring ownership in a cooperative partnership with Ridge and Valley Conservancy (RVC) and the Foodshed Alliance of the deed-restricted property known as Valley View Farm, located in Andover and Fredon Townships, Sussex County, between State Route 206 and County Route 519. The farm consists of 333 acres of agricultural fields and forest, and hosts several limestone sinkhole ponds. TNC has decided that it no longer wishes to own the property, but would like to see it owned by an organization that shares TNC values and that will advance sustainable farming on the property. The property also contains hiking trails and sensitive environmental features, which TNC would like to see protected in perpetuity.

The Foodshed Alliance and RVC are currently in the process of assuming ownership of the site. Once the property is transferred, Ridge and Valley Conservancy and the Foodshed Alliance will jointly manage the property. Ridge and Valley Conservancy will manage the parts of the property that have conservation value and maintain the trail system. The Foodshed Alliance will manage the farmland and oversee leases to sustainable farm businesses.

The Foodshed Alliance and RVC formed a Farm Committee to evaluate possible uses of the property, define sustainable agricultural practices that would be carried out on the farm, identify suitable famers to lease the land, and develop a plan to allow for access for the public to learn about sustainable farming methods practiced on the property and use hiking trails.

The Foodshed Alliance Sustainable Agriculture Enterprise evolves out of the Regional Foodshed Resiliency Plan for the northern New Jersey published by the Foodshed Alliance in 2015, which identified major challenges to our regional food system and farming sector. (<u>http://foodshedalliance.org/downloads</u>). This project addresses the challenge of accessing affordable farmland by helping sustainable farmers gain long-term access to productive, preserved farmland within reach of viable markets.

The property has 60 tillable acres, a functioning well and 5,000-foot frontage on Route 206. Through this project, the Foodshed Alliance plans to lease individual plots (up to 10 acres each) to sustainable farm businesses at affordable rates. Leases will begin for the 2019 growing season.

Initial leases signed during the period while the land is being transferred from TNC to RVC and the Foodshed Alliance will be for two years, or until the land transfer is completed, whichever comes first. New leases will then be issued for a period of at least 10 years.

□ Resume(s)

1

□ Marketing materials

□ Other documents that may be helpful in providing evidence of the robustness of your plan and your abilities.

Upon acceptance to the program Enterprise farmers will be expected to supply the following:

Copy of Business Registration

Copy of IRS EIN Confirmation Letter

□ Copy of current liability insurance for minimum of \$1 million.

□ Completed production plan for all crops/products

Application Procedure

Foodshed Alliance Sustainable Agriculture Enterprise applicants will apply with a completed application and Farm Management Plan. The plan will include the business concept, mission and goals, organizational details, market plan, financial plan, production plan, and risk management plan.

- November 1 to December 31: Applications/Farm Management Plans submitted
- January 31: Approvals announced; 2-year renewable leases sent out for review and signature

Initial leases signed during the period while the land is being transferred from TNC to RVC and the Foodshed Alliance will be for two years, or until the land transfer is completed, whichever comes first. New leases will then be issued for a period of at least 10 years.

Application Requirements

Applications may be emailed, or they may be typed and mailed, to Kendrya Close, Executive Director, at:

The Foodshed Alliance P.O. Box 713 Blairstown, NJ 07825 Kendrya@FoodshedAlliance.org

Applications must be submitted as one package that includes your cover letter, cover page, all farm plan sections and appendices. Applications received piecemeal or handwritten will not be accepted. Be concise whenever possible. This is a working document that will be useful to you as well.

The business/marketing plan should be primarily focused on the current year of production, but should also provide insight into the future. How far into the future you project, and with how much detail is up to you.

Please include a cover letter that describes your interest in Foodshed Alliance Sustainable Agriculture Enterprise and why you think that you are a good candidate to participate in this program.

Applications must include the following:

Cover Letter

Cover Page

Executive Summary

- Personal Business Concept
- □ Description of how the business is organized
- □ Farm Management Plan
- □ Business/Marketing Plan
- □ Financial Plan
- □ Appendices

Lease Rates

Annual Operating Fee: \$250

Lease rate per acre per year: \$100 - \$150

Application for Sustainable Farm Businesses

2019 Growing Season

include: crop rotation, promotion of air flow, diseased plant removal and disposal, tool sanitation, restriction of foot traffic, cleanliness of clothing, boots, and gloves, straw mulch, black plastic mulch use, drip irrigation, and NOP-approved organic fungicides and biocontrols. Farmers need to be familiar with plant diseases and be able to identify them when they appear. Enterprise farmers must keep records of disease infections and controls to include in annual reports.

CRITTERS: Enterprise farmers are responsible for their own deer fencing and other systems to keep unwanted wildlife out of their fields. Possible wildlife includes deer, rabbits, voles, mice, raccoons, and groundhogs.

IRRIGATION: See section on Irrigation in previous section "Program Description and Standards." All farmers are expected to be courteous with their irrigation usage, and stay to the cooperative schedule unless approved otherwise by the Foodshed Alliance.

END OF YEAR REPORTS: Farmers are required to submit an end-of-year report each year. End of year reports are due by December 1 each year. Starting in Year 2 and after, the End of Year Reports should also include a copy of the previous year's Schedule F tax return. For example, with the December 2020 report, the farmer's 2019 Schedule F should be included.

EMPLOYEES: Farmers may hire employees. Employees must be properly registered and paid according to all local, state, and federal labor regulations. It is the responsibility of the farmer to be aware of all relevant labor regulations, including payroll taxation, workers compensation, child labor, and minimum wage. Farmers are expected to provide their employees with adequate time for water, bathroom, and lunch breaks, as well as to provide adequate training on food safety measures, tool safety techniques, and other relevant matters.

Land Use Protocols

SEEDS: Farmers may choose to purchase conventionally produced seeds but may not use treated seed. If a farmer does choose to not purchase certified-organic seed, he or she may NOT use genetically modified/engineered seed (aka GM or GE), nor seed that has been treated with a non-approved chemical seed treatment.

COVER CROPS AND ROTATION: Farmers must cover crop and rotate crops once they acquire land as a standard practice to maintain soil tilth and health. Cover cropping includes springplanted varieties (e.g. oats and field peas, clover), summer varieties (buckwheat or sorghumsudan grass), and fall-planted varieties (oats, winter rye and hairy vetch). Cover crop types and varieties should be chosen according to specific goals of the farmer (building organic matter, fixing nitrogen, suppressing weeds, etc.) Cover crop varieties planned should be included in the submitted Farm Management Plan.

Farmers must lease enough land for proper crop rotation. We recommend for all nonperennial farmers an equal number of acres in cover crops as in cash crops. A minimum of 2/3 tillable acreage in cash crop and 1/3 tillable acreage in cover crop is required. A winter cover crop on all parcels is required whenever possible. Lease agreements will be the same for cash crop and cover crop parcels.

Perennial crop farms do not need to maintain this ratio of cover crop to cropped land. However, farmers must rotate perennials when feasible.

Any farmer(s) that require an exemption from these protocols must request the exemption in writing.

FERTILIZER/COMPOST APPLICATION: Proper soil management is the responsibility of each farm. All materials applied to fields must meet the standards set by the NOP. A nutrient management plan in accordance with the Natural Resources Conservation Service and the Warren County Soil Conservation District must be written before raw or composted animal manure may be imported onto the site.

WEED MANAGEMENT: Preventing weeds from reseeding and regenerating is essential to sustainable farm management. Acceptable means of controlling weeds are as follows: mulching, mowing, hoeing, cultivating and torching with flame weeders. Farmers may not use chemical substances to control weeds unless approved for organic use by the NOP.

Farmers are responsible for making regular field inspections for weed growth. Fields, field edges and road sides are required to be regularly maintained.

INSECT MANAGEMENT requires attracting and encouraging beneficial insect populations as a means to balance populations of insect pests. Farmers are required to understand current organic methods of control, including crop rotation, row cover and screens, biocontrols, and approved products. They should be versed in monitoring techniques such as scouting and trapping. Synthetic pesticides that are not approved by NOP standards are not allowed. Farmers must keep records of all pest controls in a log from year to year. This log is subject to inspection by Foodshed Alliance staff and may be requested for annual reporting.

DISEASE MANAGEMENT: The Sustainable Agriculture Enterprise does not allow the use of non–NOP approved synthetic chemicals, fungicides, or bactericides. Acceptable controls

MARKETING ON-FARM: Farmers have the right to incorporate an on-farm marketing strategy in their management plans, and to carry out those plans once approved. Final approval shall be based on any required local zoning approval of marketing structures, ingress and egress, hours of operation, etc. Farmers may form independent cooperatives for marketing purposes.

SOLID WASTE: The Foodshed Alliance will provide a centralized location for disposal of solid waste and recycling. Guidelines relative to the type of waste and volume will be incorporated into individual leases.

SANITARY FACILITIES: The Foodshed Alliance will provide centralized toilet facilities on the property.

PUBLIC ACCESS AND TRAILS: The public will have access to hiking trails which will be maintained by the Ridge and Valley Conservancy. The location of trails and trail regulations will be made known to farmers, who have the right to prevent users from accessing non-trail areas used in farm operations.

LANDOWNER INCENTIVE PROGAMS: The Foodshed Alliance will cooperate with farmers who wish to pursue available landowner incentive programs that benefit the farm operation. The potential for any cost-sharing will be evaluated on a case-by-case basis.

COMPLIANCE TO FARM MANAGEMENT PLAN: The Foodshed Alliance will monitor compliance with your Farm Management Plan. Farmers who do not comply with their Plan and the land use protocols of this program will be asked to leave the program at the end of the growing season.

LEASE RENEWAL: Farmers have the right to renew their lease, should they be in compliance with an approved farm management plan and in good standing with respect to all other requirements.

Program Description and Standards

APPLICATION PROCESS: For the 2019 growing season, a minimum of 3 to 4 farmers will be selected for leasing plots of tillable land. Applications will be evaluated on a case-by-case basis, in terms of whether their comfort with the mission of the Farm and the sustainable farming practices, outlined above. Whether Farm Management Plans are mutually supportive will be a factor in evaluating applicants.

PLOT CONFIGURATION AND ACREAGE: Acreage and configuration of each plot depends on the scale of farming undertaken and which areas are appropriate to these needs. The amount of acreage needed for the proposed farm operation will be determined by the farm management plan submitted during the application process. Tillable fields will be allocated to individual farm operations based on suitability to the proposed use, spatial considerations, and relationship to other needs (irrigation, marketing, etc.) Farm lanes will be considered to be part of individual farm fields and managed as part of the farm operation.

FARM MANAGEMENT PLAN: Farmers will have the right to carry out an approved Farm Management Plan. The plan will be reviewed at the end of each season. Farmers have the right to seek to modify plans, and carry out changes after Foodshed Alliance approval.

ACCESS TO WATER: A limited number of interconnections to the two irrigation wells on site will be available. Farmers that have need for water and approval through their management plan have the right to connect to irrigation sources. Irrigation delivery systems shall not interference with other infrastructure, access to water by other farmers, or be wasteful. All irrigation infrastructure shall be removed at the end of the lease period, unless other arrangements are made. Water-use will based on a conservation-based irrigation plan, availability of water from source, and viability of delivery system. Costs will be set at the outset of the lease.

ACCESS TO ELECTRICITY: Farmers have the right to arrange for the delivery of electric power to the site, and to share in any solar power-sharing arrangement that might be established for the program. Farmers will be responsible for metering and delivery system; system must be approved by landowner and have all necessary zoning approvals.

FENCING: Farmers have the right to erect fencing to keep deer and the public off of areas of production. Fencing must be secure and well maintained but must not block any public access areas. Electric fences must be labeled as such to provide a warning to public. Fencing plans must be approved by the Foodshed Alliance.

IMPROVEMENTS: Any improvements the farmers wish to make, such as hoop houses, pole barns, farms stands, etc., will be made at the farmers' own expense, within easement restrictions, and with the approval of the Foodshed Alliance.

SIGNS: Farmers have the right to erect signs identifying their operation or marketing their products, so long as the signs do not interfere with the operations of other farmers or restrict public access, and are approved by the Foodshed Alliance.

supplies-stakes, row cover, black plastic, etc.-must be kept in a designated area when not in use and removed and stored at the end of each season

VEHICLES: Vehicles will be kept in good working order and stored in approved, designated areas. Abandoned vehicles must be removed from the premises upon notice by the Foodshed Alliance.

UTILITIES: Farmers may make arrangements to have electric service brought to their site by approved means. Electric delivery conduits must not interfere with any other infrastructure on the farm. Farmers must arrange to have a separate electric meter installed and will be responsible for paying the electric bill themselves.

DAMAGES: Farmers will be responsible any damage they cause or is caused by livestock or anyone they have invited to the farm. A damage deposit will be required upon signing a lease.

INSURANCE: Each farmer must carry a liability insurance policy in the minimum amount of \$1 million. The Foodshed Alliance shall be named as secondary insured.

LABOR: Farmers must comply with the New Jersey Fair Labor Standards Act in hiring and retaining employees.

HOUSING: At this time, no permanent housing is available on site. The Foodshed Alliance is willing to cooperate with farmers in investigating the feasibility and requirements for farm labor housing on site.

TEMPORARY INFRASTRUCTURE: What structures are proposed, needed or anticipated. All structures must be approved, including design, materials and locations. Structures must be kept in viable condition. All structures and materials must be removed upon departure of participant unless approved to leave on site by Foodshed Alliance.

STORAGE AND MAINTENANCE OF EQUIPMENT: How equipment will be stored areas. Abandoned equipment must be removed. No equipment can compromise the sustainable farming guidelines (no leaking fuel, fluids, etc.).

WEED CONTROL: How weeds will be controlled. Farmers must incorporate control of noxious and invasive weeds into their farm management plan and carry out approved practices.

PEST MANAGEMENT: Identify the means by which they plan controlling pests that jeopardize their operation. Solutions shall comport with the sustainable farming tenets outline above, be humane, and shall not impinge on the operations of other famers.

FERTILITY/COMPOSTING: Any plans for fertilizing and on-site composting should be outlined in the plan. All fertilizer should be approved for organic usage. If there is a need for composting off production fields, the plan should identify this need, as the Foodshed Alliance may make compost areas available to the farmer. Any composting must be in compliance with local ordinances and state statutes.

LIVESTOCK: If raising of livestock is proposed, the farmer must define how animals will be secured and well-tended, demonstrate that the carrying capacity of the land proposed to be used will not be exceeded, and how slaughtering or marketing of animals will be addressed, if this is planned.

EVENTS: Holding of events is regulated under the farmland preservation easement held by the State Agricultural Development Committee. Only events approved by the Foodshed Alliance can be held. These generally would consist of educational events or events to promote the overall farm project.

MARKETING: The farmer shall address any plans for marketing on the farm, including space needs, seasonal needs, etc.

Other Requirements

BUSINESS/MARKETING PLAN: Share your roadmap to profitability and growth as the foundation of your business, describing your goals, strengths, weaknesses, opportunities, including your plans for selling your products.

RISK MANAGEMENT PLAN: Provide a document on how you evaluate and manage risk related to production, marketing, finances, legal and human risks.

COOPERATION: Farmers must recognize and cooperate with the needs of other farmers and the public and be responsive to decisions of the Foodshed Alliance. Farmers may have the opportunity to participate in beneficial cost-sharing opportunities.

GENERAL SIGHTLINESS: This is a public use space so while we recognize that farming is not always attractive, an effort must be made to keep things neat and orderly, pathways mowed, etc. Farmers must not damage or block farm lanes used for field access and trails. All field

Requirements for Sustainable Farm Businesses

The Foodshed Alliance Sustainable Agriculture Enterprise is available to farmers who can demonstrate solid farming experience and marketing and business plans.

Ideal candidates should have:

- 2+ years commercial farm management experience
- 3+ years commercial farming experience
- Detailed Farm Management Plan
- Detailed business/marketing plan
- A commitment to sustainable agricultural practices

We are recruiting farmers in the following categories, as appropriate to the land available: diversified vegetable, fruit, flowers, herbs, layer hen, poultry (meat), swine, goat, orchards and woodland products.

Sustainable Agriculture Practices and Environmental Stewardship

In keeping with the Foodshed Alliance's mission of protecting our rural environment, we will recruit farmers who are dedicated to regenerative agriculture through the use of sustainable, organic and/or biodynamic methods.

We encourage organic and humane certification for all relevant agricultural practices taking place. However, organic certification is not required as long as National Organic Program (NOP) guidelines are used. For specifics, please see Land Use Protocols on page 10.

We encourage participating farmers to prepare and file a conservation plan with the Natural Resources Conservation Service. We also encourage participating farmers to apply for certification through the River Friendly Farms initiative, managed by North Jersey RC&D and the Foodshed Alliance, to protect waterways.

Partnership with Foodshed Alliance

We envision working in partnership with the farmers in this program, providing ongoing technical assistance and facilitating synergistic and cooperative relationships with all farmers on the land. In addition, we will facilitate opportunities for the general public to learn about the source of food. Our role is also to oversee farmer compliance with the Farm Management Plan.

Farm Management Plan

Each applicant must submit a Farm Management Plan to be approved by the Foodshed Alliance. The plan will outline the farming approach proposed, timing, and needs, and designate what contingencies will be followed to adjust to unforeseen conditions. The plan should address the following:

FARM OPERATION: A description of intended crop or livestock production, including how they relate to the program's Sustainable Agricultural Guidelines.

LABOR: The maximum number of farm laborers that will be employed seasonally.

STATE AGRICULTURE DEVELOPMENT COMMITTEE

RESOLUTION #FY2020R12(8)

SOIL AND WATER CONSERVATION COST SHARE GRANT

NEW REQUEST

BURLINGTON COUNTY

JOSEPH SAVASTANO

DECEMBER 5, 2019

- WHEREAS, Joseph Savastano, hereinafter "Applicant" (ID# 03-0204-EP), is the current record owner of Block 8, Lot 7.01, Mansfield Township, Burlington County, hereinafter referred to as the "Premises", by deed dated April 23, 2018, and recorded in the Burlington County Clerk's Office in Deed Book 13361, Page 5469; and
- WHEREAS, the Premises totals approximately 26.436 acres, as shown in Schedule "A"; and
- WHEREAS, the development easement on the Premises was conveyed to Burlington County on January 17, 2007, by the previous owners, George Aaronson, Jr. and Janet Aaronson as recorded in Deed Book 2063, Page 839; and
- WHEREAS, Burlington County entered into a Cost Sharing Grant Agreement with SADC on July 1, 2009, pursuant to the Agriculture Retention and Development Act, N.J.S.A. 4:1C-11 et seq., PL 1983, c. 32, and N.J.A.C. 2:76 as recorded in Deed Book 6659, Page 090; and
- WHEREAS, the Applicant is eligible to apply for a soil and water conservation cost-share grant for the installation of soil and water conservation projects approved by the Department of Agriculture, State Soil Conservation Committee (SSCC) pursuant to N.J.A.C. 2:90-3; and
- WHEREAS, the total eligible amount of cost-share funds is determined pursuant to N.J.A.C. 2:76-5.4 and remains in effect for a period of eight years from the date the development easement was conveyed to the Burlington County, and for subsequent eight-year periods subject to the then-current cost-share formula; and
- WHEREAS, the Applicant is eligible for a cost share grant of up to \$15,861.60 expiring January 17, 2023; and
- WHEREAS, the Applicant has applied for a soil and water cost-share grant for the installation of approved soil and water conservation projects ("Application"); and
- WHEREAS, the Application has been prioritized for soil and water cost-share funding pursuant to SADC Policy P-48; and

- WHEREAS, <u>N.J.S.A.</u> 4:1C-13 defines soil and water conservation projects as any project designed for the control and prevention of soil erosion and sediment damages, the control of pollution on agricultural lands, the impoundment, storage and management of water for agricultural purposes, or the improved management of land and soils to achieve maximum agricultural productivity; and
- WHEREAS, the SSCC has approved soil and water conservation projects that are part of a farm conservation plan approved by the local soil conservation district for the Premises; and
- WHEREAS, pursuant to N.J.A.C. 2:76-5.7, the SADC shall review and approve, conditionally approve or disapprove applications for funds authorized and appropriated to the SADC from the General Fund, 1992 Bond Fund, 1995 Bond Fund, Corporate Business Tax Funds, or other available funds, and may provide grants to eligible applicants for up to 75 percent of the cost of the soil and water conservation projects; and
- WHEREAS, consistent with N.J.A.C. 2:76-5.7, SADC Policy P-48 limits funding provided for soil and water conservation projects approved pursuant to the Soil and Water Conservation Cost-Sharing Program to no greater than 50% of the cost of installing these projects to respond to limited funding availability and substantial program demand; and

WHEREAS, the SADC has reviewed the cost-share funding amounts of the above Application; and

NOW THEREFORE BE IT RESOLVED:

1. The WHEREAS paragraphs above are incorporated herein by reference.

2. Soil and water cost-share funds are approved from funds appropriated to the SADC from the General Fund, 1992 Bond Fund, 1995 Bond Fund, Corporate Business Tax Funds, or other available funds for providing grants to eligible applicants for up to 50 percent of the cost of soil and water conservation projects for eight-year periods identified as:

APPLICANT	<u>S&W ID#</u>	<u>COST</u>	PROJECT TYPE
1 7		SHARE	
Joseph Savastano	03-0204-EP-01	\$9,900.44	2:90-2.15 Irrigation System

PROJECT DESCRIPTION:

Install a 6" well, 592 feet deep, one electric powered pump, 3-10 HP, and one variable frequency drive, 5 HP.

3. Payment shall be contingent upon the completion of the project as verified by the SSCC and availability of funds.

4. Construction of the project is subject to all applicable local, State, and Federal regulations.

5. This approval is considered a final agency decision appealable to the Appellate Division of the Superior Court of New Jersey.

6. This approval is not effective until the Governor's review period expires pursuant to N.J.S.A. 4:1C-4f.

12/5/2019 Date

E ~

Susan E. Payne, Executive Director State Agriculture Development Committee


VOTE WAS RECORDED AS FOLLOWS: Douglas H. Fisher, Chairperson Cecile Murphy (rep. DEP Commissioner McCabe) Gina Fischetti (rep. DCA Commissioner Oliver)	YES YES YES
Ralph Siegel (rep. State Treasurer Muoio)	ABSENT
Jane Brodhecker	YES
Alan Danser, Vice Chairman	ABSENT
Scott Ellis	YES
Denis C. Germano, Esq.	ABSENT
Peter Johnson	YES
Brian Schilling (rep. Executive Dean Goodman)	ABSENT
James Waltman	YES

S:\SW\Counties\03-Burlington\03-0204-EP Savastano\SW_RES_11_13_2019.docx





FARMLAND PRESERVATION PROGRAM NJ State Agriculture Development Committee



Legend Practices Practice Code ① 2:90-2.15 SW_Premises