

I BOAT NJ Program

On July 1, 2002, the New Jersey State FY 2003 Budget was approved, and included a boater registration fee increase. The Senate Budget and Appropriations Committee approved the fee increase outlined in Assembly Bill No. 2506 as part of an omnibus budget package.

Fees for the initial numbering of all vessels, and for each renewal certificate issued thereto, were adjusted as follows:

All vessels less than 16 ft. - \$12 per year;

16 ft. or more but less than 26 ft. - \$28 per year;

26 ft. or more but less than 40 ft. - \$52 per year;

40 ft. or more but less than 65 ft. - \$80 per year;

65 ft. or more - \$250 per year.

Pursuant to Section 12 of P.L. 1962, c.73 (C. 12:7-34.47) the revenues derived from the fee increase were directed to I BOAT NJ, a program

managed by the New Jersey
Department of Transportation/Office of
Maritime Resources (NJDOT/OMR).
Throughout New Jersey's 127 miles of
coastline, 1,792 miles of shoreline, and
plentiful inland waterways, lakes, and
bays, there are numerous opportunities
ideal in purpose and objective to fulfill
the goal of the dedication of boater

registration fees.



The I BOAT NJ Program Mission Statement

The I BOAT NJ Program provides grant funds to selected eligible applicants to promote, improve and enhance the marine industry in the State of New Jersey for the benefit of the general boating public.



Inside Cover	I BOAT NJ Program Information
2	Things to Consider When Trailer Boating
3	Boat Ramp Etiquette
4	Ten Checkpoints for Your Trailer
6	Boating Safety Education & Minimum Mandatory Requirements
9	Equipment Required for Your Boat
10	Boat Ramp Maintenance Permits for Wildlife Management Ramps
10	New Jersey State Trailering Laws
11	Fish Smart, Eat Smart
11	Exercise Caution when Fishing near Shellfish Leases on Coastal Bays
12	Keep New Jersey's Waters Clean - Use Pumpouts
12	Report Suspicious Activities
13	Boaters: Be Proactive - Clean Marinas
14	Resource Directory
17	Stop the Spread of Invasive Species!
17	Commercial Vessel Traffic Warning!
18	New Jersey Boat Ramps - New York to Cape May
48	New Jersey Boat Ramps - Delaware River/Bay
61	Pennsylvania Boat Ramps - Delaware River/Bay
63	Acknowledgments

Things to Consider When Trailer Boating

Trailer boating is becoming more popular, allowing flexibility and accessibility to many areas, especially where demand for dockage is at a premium.

Successful trailering requires: proper trailer selection, proper trailer hitch selection, and an adequate towing vehicle.

PRE-LAUNCH CHECKLIST

The most critical part of trailer boating is the launch. There are five steps that need to be completed before launching the boat:

- Raise the lower motor or lower unit to avoid damage during launch;
- Release tie down lines except the bow winch;
- Secure fenders in place if they are necessary;
- Install the drain plug;
- Attach a line to the bow cleat or other location that can be used to secure the boat while parking.



Boat Ramp Etiquette

Boaters on land preparing to launch and those on the water waiting to haul out need to cooperate to avoid accidents and reduce waiting times. New and experienced



boaters need a sense of "good seamanship" when interacting with one another at ramps or on the open seas. Don't forget to respect the facilities (i.e. restrooms, picnic areas, etc.) that you may use while at the ramp. Here are a few tips to follow:

ARRIVING AT THE RAMP

Parking is limited at some ramps. Contact the operator of the ramp for parking and other pertinent information.

Waiting in line or prior to backing down the boat ramp, is the perfect time to move everything from the tow vehicle that will go on board (i.e. coolers, clothing, equipment, etc.). If you wait until the boat is in the water it will increase the wait time for others behind you.

Once the boat is in the water unhook it from the winch. While the person with you walks the boat to the dock, move the tow vehicle and trailer up the ramp and park in an appropriate area. This allows others behind you to access the ramp.

If you notice someone is having difficulty at the ramp, offer some assistance. If it is your first time with a boat in tow, practice backing your boat and trailer between plastic cones or between a pair of parking spaces prior to arriving at the ramp.

If you are joining a friend on his or her boat and arrive in your own car, park it away from the ramp in a standard parking area. The trailer parking spaces are only for tow vehicles and trailers.

Have an established routine at the ramp. Knowing what needs to be done and how it should be done reduces time spent at the ramp.

When you return to the boat ramp, drop off the person going to get the trailer to the ramp and wait for them out on the water. When the trailer has been backed into

the water, then bring your boat into position for retrieval.

After the boat is on the trailer, secure the safety chain to the bow eye and move up the ramp away from other ramp traffic. Secure the tiedowns and place all equipment and coolers back into the tow vehicle.

ON THE WATER

If a boat is passing you in a channel, slow down. Slowing down will allow the boat to get by more quickly.

When you are anchored close to other boats, allow enough room to swing without coming too close to the other boats at anchor in the event of a wind shift.

The VHF radio is a great source of information. Use the radio when you need to obtain important information and not just for chatting. Channel 16 is used for initial contact between boats and for contacting the Coast Guard.

Adapted from Boat US Trailering Magazine (BoatUS.com)

Ten Checkpoints For Your Trailer

Tires: Make sure to inflate tires to the proper PSI and inspect for spider web cracks on the sidewall. If cracks are present, replace the tires. The tire tread depth should not be less than 2/32". Otherwise the tires are considered worn. Keep a spare tire. During the off season take the tires off the trailer and place it on blocks.

Frame: Inspect for corrosion and rust by crawling under the trailer. If necessary, sand to remove corrosion.

Lights: Plug the trailer into the tow vehicle's electrical system and turn the vehicle on. Turn the lights on and look for any bulbs or lenses that need to be replaced. Two persons are required to examine the trailer's brake lights and reverse lights. While one person depresses the





brakes, the other inspects inspect the lights on the trailer. To check the reverse lights, place the vehicle in reverse and have a second person look at the trailer lights to see if they are working properly. Make sure you have the correct replacement bulbs on hand.

Bunks/Rollers: Inspect the bunks for wear on the carpeting or on the rubber padding beneath the carpet. Each roller should be turned individually to determine whether it has become locked. Inspect the rollers for wear and make sure none have to be replaced. Poly rollers generally last longer than rubber rollers.

Safety Chains: Look for wear and inspect the S-hooks for possible bending. Replace S-hooks with

screw-pin shackles that have a wire running through the pin's eye. This connection is more reliable than the S-hooks.

Bearings: Inspect the grease in the hubs. If the trailer is wintered outdoors, replace the grease. If the grease seal needs to be replaced, replace it with a double lip seal. Look over the bottom of the boat inside the trailer tires for grease. If grease is present, the bearings need to be cleaned and replaced.

Brakes: If you are not sure what to do, take the trailer to a dealer and have an expert look them over. Inspect the fluid level in the master cylinder, and clear any debris around the cap before opening it, so that nothing contaminates the fluid. If it is low, you may have to bleed the system to remove air from the lines. Pull the wheel and inspect the disc/drum to determine if you need of new pads/shoes.

Tool Kit: Make sure your tool kit includes the proper wrenches, screwdrivers and a trailer jack that fits your trailer, as well as blocks that can provide support for your tow vehicle's rear wheels.

Winch: Inspect the cable to see if there are any broken wires or worn areas. Clean and lubricate the winch. Finally, make sure you have a strong tie down for the bow and stern of the boat and that both are properly secured to the trailer.

Hitch: Apply grease to the ball and inspect the hitch locking mechanism.

Adapted from Boat US Trailering Magazine (BoatUS.com)

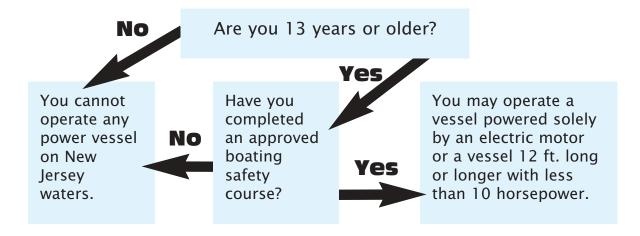
Boating Safety Education & Minimum Mandatory Requirements



*Schedule for Completion of the Mandatory Boating Safety Course

- Persons born in 1959 or later must possess a Boating Safety Certificate by June 1, 2007.
- Persons born in 1949 or later must possess a Boating Safety Certificate by June 1, 2008.
- All persons who wish to operate a power vessel must possess a Boating Safety Certificate by June 1, 2009.

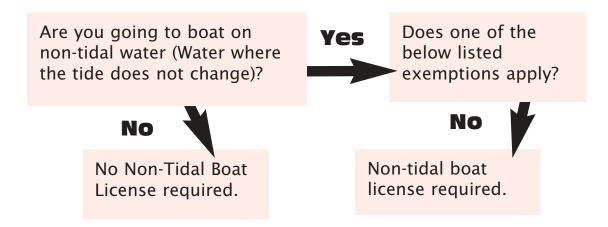
For Those Under 16



- 1. There are **NO EXEMPTIONS** to New Jersey age requirements.
- 2. Out-of-state residents in New Jersey for less than 90 days with a certificate issued by their state or country; OR written proof of completion of a substantially similar course to the NJ-approved course will satisfy the education requirements.

Boating Safety Course information may be located at cgaux.org usps.org boat.us.org

Non-Tidal Boat License



EXEMPTIONS

- 1. Vessel powered by a motor less than 1 HP or 12-volt electric motor.
- 2. Vessel 12 feet long or longer with less than 10 HP.
- 3. While competing in an authorized race pursuant to a permit issued by the Division of State Police in the Department of Law & Public Safety.
- 4. If the person is an out-of-state resident who has written proof of successful completion of a course substantially similar to a NJ approved Boating Safety Course. A Boat License is separate from the boating safety certificate and is issued by the Motor Vehicle Commission (MVC).

For more information on New Jersey's boating laws and to obtain a copy of the State's **Boating Safety Handbook**, contact the nearest NJ State Police unit or call 609-882-2000, ext. 6173 or download a copy of the manual online at nisp.org/maritime Click on Public Information and then Boating Safety Manual. Be informed. Take a boating safety course and be safe on the water. Consider wearing a PFD at all times. The new inflatable models make this an easy and comfortable choice – for life. For information on dates and locations of boating safety classes near you, call 800-336-BOAT.

Registering Your Boat: You must register your boat in New Jersey if you operate 180 days or more in the State – or if you rent, lease or maintain property for the storage of your vessel. Registration is conducted through the NJ Motor Vehicle Commission at any of their office locations. Bring your title and prior registration with you. If you have a personal watercraft (PWC), have a bill of sale from the previous owner, properly signed and notarized. The registration card must be carried in the boat or PWC at all times when in use. An insurance policy on your boat is not required by law – but is always a good idea.

Proper Display of Letters and

Numbers: Your letters and numbers must be block form (scripted lettering is not acceptable), a contrasting color, three inches high and mounted on the forward half of the bow (or vertical structure above the hull). They must read from left to right. Be sure to leave a space between the NJ prefix, the four numbers and the two-letter suffix. The registration decal, showing the expiration date of your registration, always goes aft (behind the letters and numbers) on each side of the boat, as follows: NJ 1234 AB (port side) - and - NJ 1234 AB (starboard side).



Equipment Required for Your Boat

Your boat must meet federal and state standards for equipment, including a wearable U.S. COAST GUARD APPROVED LIFE
 JACKET OR PERSONAL FLOTATION DEVICE (PFD) (Type I, II, III or V) for each person on board. PFDs must be in good condition, properly fit each person on board and be readily accessible. All Type V inflatable PFDs must be worn to be counted. Children who have not reached their

13th birthdays must wear PFDs at all times when the boat is underway. All PWC operators and passengers must wear a Type I PFD when operating a PWC. All persons engaged in watersports (water skiing, etc.) must

also wear a Type III PFD.

 One Type IV THROWABLE PFD must be carried on boats 16' or longer.

- At least one USCG-APPROVED FIRE EXTINGUISHER with a B rating is required on all boats with any enclosed compartment, including PWCs. Boats over 26' require 2 extinguishers, boats over 40' require 3.
- A SOUND-PRODUCING DEVICE (horn or whistle) is required; on PWCs a whistle is sufficient.



- NAVIGATION LIGHTS must be in good working condition and turned on from sunset to sunrise and during reduced visibility.
 PWCs do not have lights and may not operate between sunset and sunrise and during times of limited visibility.
- US Coast Guard approved VISUAL DISTRESS SIGNALS must be carried on all coastal waters.



- MUFFLERS must be installed and in good working condition.
- Carburetor-type engines require BACKFIRE FLAME ARRESTORS.
- Boats and PWCs towing water skiers must fly an ORANGE TRIANGULAR FLAG above the highest point of the vessel.

New Jersey State Police requires of all boaters

- Valid Registration
- Registration number properly displayed
- Validation decals properly displayed

NJ 1234 GH

Boat Ramp Maintenance Permit for Wildlife Management Area Ramps

Any vehicle used to transport or launch a vessel or water conveyance at the Wildlife Management Areas (WMA) listed below must have a Boat Ramp Maintenance Permit or a copy of the applicant's valid hunting, fishing, or trapping license affixed to the lower corner of the driver's side rear



window. Boat Ramp Maintenance Permits may be purchased for \$15.00 from various Division offices. Permits may also be purchased through the mail from: N.J. Division of Fish and Wildlife, PO Box 400, Trenton, NJ 08625-0400, Attn: Boat Ramp Permit.

- 1. Round Valley Reservoir, Angler Access
- 2. Kingwood Access, Delaware River
- 3. Assunpink WMA, Assunpink Lake
- 4. Assunpink WMA, Stone Tavern Lake
- 5. Assunpink WMA, Rising Sun Lake
- 6. Dennis Creek WMA, Dennis Creek
- 7. Tuckahoe WMA, Tuckahoe River

- 8. Mad Horse Creek WMA, Mad Horse Creek
- 9. Union Lake WMA, Union Lake
- 10. Menantico Ponds WMA, Menantico Ponds
- 11. Prospertown Lake WMA, Prospertown Lake

New Jersey State Trailering Laws

Maximum Speed Limit: 55

Maximum Dimensions for Trailer: 35'L x 8'W x 13'6"H

Maximum Length with Trailer: 50'

Minimum Weight requiring Separate Trailer Brakes: 3,000

Trailer Equipment Requirements

Safety Chains: Yes

Brake lights: Yes

Reflectors: Yes

Flares: N/A

Tail Lights: Yes Breakaway Brakes: Yes

Clearance Lights: N/A
License Light: Yes
Turn Signals: Yes
Tiedowns: N/A
Two Trailers: No
Insurance: No

Wide Trailer Permit Phone Number: 609-633-9403 Permit Services: Interstate 800-251-5237

> Transceiver 800-257-9003 Zerofax 800-937-6329

Fish Smart, Eat Smart

Eating fish is good for you, but some fish and shellfish caught in New Jersey could be contaminated with chemicals such as Dioxin, PCBs and Mercury.



REDUCE EXPOSURE TO DIOXIN AND PCBS - Eat only the fillet!

CLEANING FISH - Remove and discard the head, guts, kidneys and liver. Remove the "backstrap meat" along with the skin, lateral line and belly meat.

COOKING FISH - Bake, broil, steam, fry or grill fish and throw away the cooking juices. Use only fish fillets when preparing soups, stews and chowders.

For more information on health advisories and reducing exposure visit www.fishsmarteatsmartnj.org or call 609-984-6070.

Exercise Caution when Fishing near Shellfish Leases on Coastal Bays

Throughout New Jersey's coastal bays, shellfish harvesters lease areas for the cultivation of hard clams and oysters from the Department of Environmental Protection, Division of Fish and Wildlife, Bureau of Shellfisheries. Shellfish cultivation practices seldom interfere with recreational boating or angling activities because the scale of the operations is small in relation to



the total bay acreage, leases are clustered and located in shallow water areas away from navigation channels, and aquaculture gear profile is low. Most importantly, PVC poles or cedar stakes clearly mark the corner of each individual lease, generally 2-5 acres in size. On occasion, however, aquaculture gear has been entangled in boat propellers and/or fishing rigs resulting in losses to both shellfish harvesters and recreational anglers. By approaching these marked shellfish lease areas with caution, recreational boaters and anglers can avoid these undesired situations and foster a mutual respect with shellfish harvesters and other users of New Jersey's coastal bays.

Keep New Jersey's Waters Clean - *Use Pumpouts!*

Pumping out your boat's holding tank at a certified facility or into a pumpout boat will help keep New Jersey's water clean, and aid in the protection of our fish, shellfish, and wildlife populations. It will also help protect the health of everyone who enjoys New Jersey's coastal and freshwater resources.



The New Jersey Boater's Pumpout Facility Guide - The official map of New Jersey marinas with vessel pumpout facilities is now available. The Guide is a double sided, full-color map of the State, which lists all of the currently operating pumpout facilities available to boaters. An interactive mapping version of the guide is available online at http://ims.rutgers.edu/pumpout. For a free copy of the New Jersey Boater's Pumpout Facility Guide, send your request to the New Jersey Clean Vessel Act Program, P.O. Box 418, Port Republic, NJ 08241. For additional information about the New Jersey Clean Vessel Act, contact the New Jersey Division of Fish & Wildlife at 609-748-2056. Visit CVA on the Internet at: njfishandwildlife.org

To report a pumpout station that is not working or if you experience a problem with a pumpout facility, please contact the Marine Trades Association of NJ at (732) 292-1051 or send an email to info@mtanj.org



Your purchase of fishing equipment and motor boat fuels supports

Sport Fish Restoration.



Report Suspicious Activities

Fax 609-632-4928, or go to www.njsp.org to report tips or information about suspicious activity or behavior you think may be related to terrorism.

CALL 866-4-SAFE-NJ (866-472-3365)

In an emergency, call 911 or your local police.



GET INVOLVED!

Boaters: Be Proactive

Operating and maintaining your boat can contribute to pollution from the discharge of substances such as oil, grease, paint, cleaning chemicals and waste into the water. By following a few basic environmentally sound boating practices you can help protect New Jersey's recreational waters.

Prevent spills during fueling by not over filling the tank, using pads or vent attachments to capture spills, installing a fuel-air separator, listening to the filler pipe and not relying on the gauge.

Keep your engine leak-free and well-tuned to minimize discharge of fuel and oil into the water.

Use an oil absorbent pad or pillow in the bilge to absorb oil as needed.

Use biodegradable, environmentally safe detergents to clean your boat.

Use a pumpout station to dispose of sewage.

Properly dispose of scrap fishing line, garbage, and items for recycling ashore.



The following marinas employ best management practices to reduce their impact on the environment and have been officially recognized as NJ CLEAN MARINAS:

Baywood Marina
Dillon's Creek Marina
Forked River State Marina
Green Cove Marina
Hobby Lobby Marina
Kammerman's Atlantic City Marina
Leonardo State Marina

Main One Marina
Morgan Marina
Riverbank Marina
Robbie's Loveladies Marina
Silver Cloud Harbor Marina
Spencer's Bayside Marina
Viking Yachting Center



Learn more about the program and what you can do to protect New Jersey's waterways at njcleanmarina.org or contact Michael Danko at 732-872-1300 ext. 29 mdanko@njmsc.org or Tali Engoltz at 609-633-2201 tali.engoltz@dep.state.nj.us

Enjoy the boating experience by keeping boating safe, clean, and fun!

Resource Directory

Important Telephone Numbers and Internet Sites



Alliance for a Living Ocean 609-492-0222 livingocean.org



American Littoral Society **732-291-0055** littoralsociety.org



Barnegat Bay Estuary Program **732-255-0472** bbep.org

Boating Safety Certificates 609-882-2000 ext. 6181



Boat U.S. Foundation Hotline **800-336-BOAT**



Clean Ocean Action (Sandy Hook Office) 732-872-0111 cleanoceanaction.org



Delaware Estuary Program **800-445-4935** delawareestuary.org



Delaware RIVERKEEPER **215-369-1188** delawareriverkeeper.org



Discover Boating (312) 946-6200 discoverboating.com



Environmental Incident Report 877-WARN-DEP state.nj.us/dep



Fish Advisories fishsmarteatsmart.org



Hackensack RIVERKEEPER **201-968-0808** hackensackriverkeeper.org



Marine Mammal Stranding Center **609-266-0538** <u>marinemammalstranding</u> center.org



Marine Trades Association of New Jersey 732-292-1051 mtanj.org



National Marine Fisheries Service 732-872-3000 nmfs.noaa.gov



New Jersey Clean Marina Program njcleanmarina.org



NJ Clean Vessel Act Program 609-748-2056 njfishandwildlife.org/cv home.htm



NJDEP Division of Fish & Wildlife
609-748-2020
njfishandwildlife.org



NJ/DOT Office of Maritime Resources **609-530-4770** <u>state.nj.us/transportation/works/maritime/marine_trades_IBoat.shtm</u>



NJ Marine Sciences Consortium/ NJ Sea Grant Program 732-872-1300



NJ Motor Vehicle Commission 609-292-6500 state.NJ.US/MVC



nimsc.ora

NJ Vacation Guide 800-ENJOY33 state.nj.us/travel



NOAA Weather Service weather.gov tidesandcurrents.noaa.gov



NY/NJ BAYKEEPER Raritan BAYKEEPER **732-888-9870** nynjbaykeeper.org



Rutgers Cooperative Extension of Ocean County 732-349-1152 ocean.rcre.rutgers.edu



NY/NJ Harbor Estuary Program 212-637-3809 harborestuary.org



United States
Environmental Protection
Agency
212-637-3660
epa.gov



United States Coast Guard Auxiliary Boating Safety Hotline 800-368-5647 cgaux.org



United States Fish and Wildlife Service fws.gov



United States Power Squadron 888-FOR-USPS usps.org



Weather Service Broadcast 609-261-6600 ext. 1 #3 24-hour weather and marine forecast weather.noaa.gov

U.S. Coast Guard

www.uscg.mil

VHF Channel 16

Atlantic City - 609-677-2230

Avon - 732-776-6730

Barnegat Light - 609-494-2661

Beach Haven – 609-492-5751

Cape May - 609-898-6995

Fortescue – 856-447-4422

Ocean City - 609-399-0119

Philadelphia - 215-271-4940

Manasquan - 732-899-0130

Sandy Hook - 732-872-3429

Sea Isle City - 609-263-2361



New Jersey State Police

njsp.org

Atlantic City Station – 609-441-3586
Bivalve Station – 856-785-1330
Burlington Station – 609-387-1221
Lake Hopatcong Station – 973-663-3400
Monmouth Station – 732-842-5171
Newark Bay Station – 973-578-8173
North Wildwood Station – 609-522-0393
Ocean Station – 609-296-5807
Point Pleasant Station – 732-899-5050
Marine Law Enforcement – 609-748-2050



Report a Maritime Observation

The New Jersey Department of Transportation (NJDOT) offers an opportunity for boaters to report their observations about aids to navigation, shoaling, etc., within a state navigation channel directly to the Office of Maritime Resources.

You can report your observation by visiting the following website: www.state.nj.us/transportation/works/maritime/marine_trades.shtm

Please be as detailed as possible in your email.



Stop the Spread of Invasive Species!

Fish, invertebrates and plants that come in contact with your trailer and boat can be inadvertently released into a body of water when trailering your boat from one location to another. Most of these species will not survive in the new environment. However, a few become successful invaders because they are hardy, aggressive and prolific organisms. You can help prevent the spread of invasive species by following the procedures outlined below each time your boat and trailer leave the water:

Remove all visible mud, plants, fish/animals. Before leaving any body of water, examine your equipment, boat, trailer, clothing, boots, buckets, etc.

Eliminate water from all equipment before transporting anywhere. Empty water form the motor, bilge, live well and other areas where water can accumulate.

Clean and dry anything that came in contact with the water.

Do not release or put plants, fish or animals into a body of water unless they came out that body of water. This includes aquarium and aquatic pets, and bait purchased at a store.

Report Sightings

Invasive species such as Northern Snakeheads, Flathead Catfish and Zebra Mussels should not be returned to the water. Please note the date, precise location and contact the proper organization listed below.

Northern Snakeheads, Flathead Catfish and other aquatic species – Contact Fish and Wildlife at 908-236-2118.

Zebra Mussels – Take the mussel with you, store in alcohol and immediately contact New Jersey Sea Grant at 732-872-1300 extension 21.

Visit <u>protectyourwaters.net</u> for more information.

Courtesy of Stop Aquatic Hitchhikers!

Commercial Vessel Traffic Warning!



Be aware of commercial vessel traffic when using boat ramps. Ships and all other large vessels are not as maneuverable as small boats!

NJ Boat Ramps

New York to Cape May

njboatramps.org

A comprehensive assessment of the location and conditions of all boat ramps in New Jersey was conducted to compile the information contained in this guide. However, not all ramp owners elected to have their location listed. If a ramp location that you normally use is not listed in the guide, or if you have comments on the guide, please contact us at 732-872-1300, ext. 29. The New Jersey boat ramp listings in this guide are organized from North to South, from New York Harbor down to Cape May and down the Delaware River and Delaware Bay. Latitude and longitude are expressed in degrees and minutes. Contact municipalities prior to using ramps for permit requirements.





Trash



Fuel



Restaurant



Restrooms



Docking



Store



Commercial



Lighted



Bait & Tackle



HAZARDS RAMP IN ROSS DOCK AREA

Henry Hudson Drive Alpine, NJ 07620 201-768-1360 njpalisades.org

Hudson River 40 51.108′ 73 57.584′

Concrete ramp that may not have adequate water depth at low tide. Open to boats 24 feet and under.



LIBERTY STATE PARK BOAT RAMP

Bay View Avenue Jersey City, NJ 07305 201-395-3403 Hudson River 40 41.856' 74 03.897 Concrete ramp with adequate water depth at low tide.

















RED ROOF INN

15 Meadowlands Parkway & Sandlering Parkway Secaucus, NJ 07094 201-319-1000 Hackensack River 40 47.956 74 03.987 Concrete ramp with adequate water depth at low tide.











SECAUCUS MUNICIPAL RAMP

Mill Ridge Road Secaucus, NJ 07096 201-330-2017 Hackensack River/Mill Creek 40 48.356 74 02.653 Concrete ramp with adequate water depth at low tide.





CARTERET MUNICIPAL RAMP

Industrial Road Carteret, NJ 07008 732-541-3820 Ext. 3102 Arthur Kill 40 34.306 74 12.802 Concrete ramp with adequate water depth at low tide. Please call Borough for permit information.













RIVER BARGE PARK

Outwater Lane Carlstadt, NJ 07073 201-460-1700 Hackensack River 40 48.456 74 03.452 Concrete ramp with adequate water depth at low tide.













NUTLEY MUNICIPAL RAMP

Park Avenue & Route 21 Nutley, NJ 07110 973-284-4966 Passaic River 40 48.684 74 08.330 Concrete ramp with adequate water depth at low tide. Please call for fee information. Entrance to ramp is near a busy intersection.







FRANK A. VINCENT MARINA

Passaic Avenue Kearny, NJ 07032 201-955-7983 Passaic River 40 45.831′ 74 09.501′ Concrete ramp with adequate water depth at low tide.





CITY OF ELIZABETH MARINA

71 Front Street Elizabeth, NJ 07206 908-820-4296 Arthur Kill 40 38.77 74 01.17 Concrete ramp with adequate water depth at low tide.















BAYONNE MUNICIPAL LAUNCHING RAMP

West Shore Drive & West 16th Street Bayonne, NJ 07002 201-858-6129 Newark Bay 40 39.771' 74 07.958' Concrete ramp with adequate water depth at low tide. Checks and money orders must be used when paying for permit. No cash accepted.

















SAYREVILLE LAUNCHING RAMP

River Road Sayerville, NJ 08871 732-390-7000 Raritan River 40 20.451 74 4.372 Concrete ramp with adequate water depth at low tide.









WOODBRIDGE MUNICIPAL RAMP

Cliff Road Keasby, NJ 08862 732-634-4500 Arthur Kill 40 32.715 74 15.264 Concrete ramp with adequate water depth at low tide.

















EDISON BOAT BASIN

Meadow Road Edison, NJ 08817 732-248-7219 Raritan River 40 29.294' 74 23.036' Concrete ramp with adequate water depth at low tide.











WAGNER'S TWIN TOWERS MARINA

483 Amboy Avenue Cliffwood Beach, NJ 07735 732-583-6930 Matawan Creek 40 26.00 74 13.10 Concrete ramp with adequate water depth at low tide.





















KEYPORT MARINE BASIN

340 West Front Street Keyport, NJ 07735 732-264-9421 Matawan Creek 40 26.005 74 12.789 Concrete ramp with adequate water depth at low tide.













ZUBACK'S HEAVY METAL MARINE

1729 Highway 35 Morgan, NJ 08879 732-727-2289/732-727-3953 Matawan Creek 40 27.755 74 15.573 Concrete ramp with adequate water depth at low tide.

















KEYPORT MUNICIPAL RAMP

70 West Front Street Keyport, NJ 07735 732-888-4781 Keyport Harbor 40 26.353 74 12.121 Concrete ramp with adequate water depth at low tide.











RARITAN BAY MARINA

39 Charles Avenue Keansburg, NJ 07734 732-495-4247 Raritan Bay 40 26.884 74 08.592 Concrete ramp with adequate water depth at low tide.

















LEONARDO STATE MARINA

102 Concord Avenue Leonardo, NJ 07737-1000 732-291-1333 Sandy Hook Bay 40 25.28 74 03.68 Concrete ramp that may not have adequate water depth at low tide.















ATLANTIC HIGHLANDS MUNICIPAL **MARINA**

2 Simon Lake Drive Atlantic Highlands, NJ 07716 732-291-1670 Sandy Hook Bay 40 24.964 74 01.92 Concrete ramp with adequate water depth at low tide.





















FAIR HAVEN MUNICIPAL RAMP

748 River Road Fair Haven, NJ 07704 732-747-0241 Ext. 219 or 221 Navesink River 40 21.994 74 02.522 Concrete ramp that may not have adequate water at low tide.





RUMSON MUNICIPAL LAUNCHING RAMP

Avenue of Two Rivers Rumson, NJ 07760 732-842-3300 Navesink River 40 22.584 73 59.981 Concrete ramp with adequate water depth at low tide.















CHRIS'S RIVER PLAZA MARINA

483 West Front Street Red Bank, NJ 07701 732-741-9676 Navesink River 40 21.04' 74 04.67' Concrete ramp with adequate water depth at low tide. Restrictions due to low bridge clearance. Deli on site.













MONMOUTH BEACH MUNICIPAL RAMP

Tocci Avenue Monmouth Beach, NJ 07750 732-229-1313 Manahasset Creek 40 19.705 73 59.176 Concrete ramp that may not have adequate water depth at low tide. Limited parking is available.











MONMOUTH BEACH MUNICIPAL RAMP

33 West Street Monmouth Beach, NJ 07750 732-229-1313 Shrewsbury River 40 20.189 73 58.883 Concrete ramp that may not have adequate water depth at low tide. Town permit required.



OCEANPORT MUNICIPAL RAMP AT BLACKBERRY BAY PARK

Port Au Peck Avenue Oceanport, NJ 07757 732-222-8221 Shrewsbury River 40 19.539 74 00.418 Dirt ramp with adequate water depth at low tide.











LONG BRANCH MUNICIPAL RAMP

River Lane Long Branch, NJ 07740 732-571-6545 Shrewsbury River 40 18.701 74 00.197 Concrete ramp with adequate water depth at low tide.









BRY'S MARINE

100 South Concourse Neptune, NJ 07753 732-775-7364 Shark River 40 11.334 74 01.732 Concrete ramp with adequate water depth at low tide. Key for the ramp is available at Max's Bait and Tackle.













BELMAR MUNICIPAL BASIN

900 Marina Avenue Belmar, NJ 07719 732-681-2266 Shark River 40 10.78 74 01.85 Concrete ramp that may not have adequate water depth at low tide.













SHARK RIVER MUNICIPAL MARINA

149 South Riverside Drive Neptune, NJ 07753 732-775-7400 Shark River 40 11.501 74 02.331 Concrete ramp that may not have adequate water depth at low tide.


















LIGHTNING JACK'S MARINA

505 Ridge Road Brick, NJ 08724 732-458-2016 Manasquan River 40 07.481 74 06.018 Concrete ramp that may not have adequate water













WALL TOWNSHIP MUNICIPAL RAMP

Riverside Terrace Wall. NJ 07719 732-449-8444 Manasquan River 40 07.344' 74 05.628' Dirt ramp that may not have adequate water depth at low tide. Permit required. Ramp open to Wall Township residents only.









MANASQUAN RIVER CLUB

217 Riverside Drive Brick, NJ 08724 732-840-0300 Manasquan River 40 05.97 74 05.42 Concrete ramp with adequate water depth at low tide.













POINT PLEASANT CANAL FISHING

ACCESS SITE

Beach Boulevard Point Pleasant, NJ 08742 609-292-2965

njfishandwildlife.com

Point Pleasant Canal 40 04.223 74 03.546 Dirt ramp that may not have adequate water depth at low tide.



POINT PLEASANT MUNICIPAL BOAT RAMP Curtis Avenue Point Pleasant, NJ 08742

732-892-3434

Manasquan River 40 05.313' 74 04.487' Concrete and sand ramp that may not have adequate water depth at low tide. Ramp is open to Point Pleasant municipal residents only.



STRICTLY MARINE

381 Brielle Road Manasquan, NJ 08736 732-223-4277 Manasquan River 40 06.64 74 02.55 Concrete ramp that may not have adequate water depth at low tide.

















POINT PLEASANT MUNICIPAL RAMP

Foot of Bay Avenue Point Pleasant, NJ 08742 732-892-3434 Barnegat Bay 40 03.967 74 03.091 Concrete and sand ramp with adequate water at low tide.



GREEN COVE MARINA

41 Division Street Brick, NJ 08724 732-840-9090 Metedeconk River 40 03.750 74 07.700 Concrete ramp with adequate water depth at low tide. Please call ahead for reservations.















SHERMAN'S BOAT BASIN

664 Princeton Avenue Brick, NJ 08724 732-295-0103 Beaver Dam Creek 40 03.479 74 04.617 Concrete ramp with adequate water depth at low tide.











JERSEY SHORE MARINA & BOATS

841 Route 70 Brick, NJ 08724 732-840-9530 Metedeconk River 40 03.94 74 07.86 Wooden ramp with adequate water depth at low tide.



















BRICK MUNICIPAL MARINA AND RAMP AT MANTOLOKING COVE

40 Mantoloking Road Brick. NJ 08742 732-920-7373 Barnegat Bay 40 02.546 74 03.597 Concrete ramp with adequate water depth at low tide.







DRUMPOINT MARINA

770 Drum Point Road Brick, NJ 08723 732-477-3736 Barnegat Bay 40 01.002 74 06.252 Concrete ramp with adequate water depth at low tide.

















CHADWICK ISLAND MARINA

400 Strickland Boulevard Chadwick Beach, NJ 08735 732-793-7227 Barnegat Bay 39 59.762' 74 04.131' Concrete ramp with adequate water depth at low tide.











LAVALLETTE MUNICIPAL RAMP

Bay Boulevard Lavallette, NJ 08735 732-793-5114 Barnegat Bay 39 58.090 74 04.504 Concrete and sand ramp that may not have adequate water at low tide. Currently under construction. Please call ahead.









KETTLE CREEK MARINA, INC.

202 Kettle Creek Road Toms River, NJ 08753 732-255-5890 Kettle Creek 40 00.981' 74 07.616' Concrete ramp with adequate water depth at low tide.















PUBLIC ACCESS ON MILL CREEK (TOMS RIVER)

End of Mill Creek Road Pine Beach, NJ 08740 Toms River 39 59.998 74 09.190 Dirt ramp for small boats that may not have adequate water depth at low tide.





PINE BEACH MUNICIPAL BOAT RAMP

Riverside Drive Pine Beach, NJ 08741 732-349-6425 Toms River 39 56.333 74 10.653 Concrete ramp with adequate water depth at low tide.









GILFORD PARK YACHT CLUB

700 Riverside Drive Toms River, NJ 08753 732-929-9838 Toms River 39 56.603 74 07.878 Concrete ramp with adequate water depth at low tide. Ramp is best suited for smaller boats.







OCEAN GATE YACHT BASIN, INC.

65 Bayview Avenue Bayville, NJ 08740 732-269-2565 Toms River 39 55.76 74 07.15 Concrete ramp with adequate water depth at low tide.















GOOD LUCK POINT MARINA

61 Dorrance Drive Ocean Gate, NJ 08721 732-269-3700 Barnegat Bay 39 55.33 74 06.75 Concrete ramp with adequate water depth at low tide.



















COTY MARINE

301 Route 37 East

Pelican Island Toms River, NJ 08751

732-830-1000

Barnegat Bay 39 56.505′ 74 05.153′

Concrete ramp that may not have adequate water depth at low tide.













PEDALS N' PADDLES RENTAL

Route 35 South Seaside Heights, NJ 08751 730-830-5757 Barnegat Bay 39 56.685 74 04.780 Dirt ramp that may not be adequate for longer boats.









CRANBERRY INLET MARINA

421 Bayside Terrace Seaside Heights, NJ 08753 732-793-4434 Barnegat Bay 39 56.883' 74 04.745' Concrete ramp with adequate water depth at low tide.









DOCK OUTFITTERS

5 Route 35 South Seaside Heights, NJ 08751 732-830-8171 Barnegat Bay 39 56.301' 74 4.898' Concrete ramp with adequate water depth at low tide. Ramp for personal watercraft use only.













SEASIDE PARK MUNICIPAL RAMP

13th Street & Bayview Avenue Seaside Park, NJ 08752 732-793-0234 Barnegat Bay 39 54.861' 74 05.110' Concrete ramp with adequate water depth at low tide.





TRIXIE'S LANDING

305 Brennan Concourse Bayville, NJ 08721-3606 732-269-5839 Barnegat Bay 39 52.433 74 08.251 Concrete ramp that may not have adequate water depth at low tide.



















DOWNE'S FISHING CAMP

287 Brennan Concourse Bayville, NJ 08721 908-269-0137 Barnegat Bay 39 52.48' 74 08.27' Concrete ramp with adequate water depth at low tide.















UP THE CREEK MARINA

Harbor Inn Road Bayville, NJ 08721 732-269-6469 Barnegat Bay 39 52.306 74 09.413 Concrete ramp with adequate water depth at low tide.







RICK'S MARINA INC.

222 Marine Plaza Forked River, NJ 08731 609-693-2134

Forked River (North Branch) 39 49.89' 74 11.20' Concrete ramp with adequate water depth at low tide.















TOWNSEND'S MARINA

221 East Lacey Road Forked River, NJ 08731 609-693-6100 Forked River (North Branch) 39 49.78' 74 11.09' Concrete ramp with adequate water depth at low tide.

















SOUTHWINDS HARBOR MARINA

362 East Lacey Road Forked River, NJ 08731 609-693-6288

southwindsharbormarina.com

Forked River 39 49.68 74 10.74 Concrete ramp with adequate water depth at low tide.

















LACEY ELKS LODGE NO. 2518

900 Beach Boulevard Forked River, NJ 08731 609-693-9831 Forked River 39 49.47 74 10.72 Concrete ramp with adequate water depth at low tide. Ramp for use by residents and members only.















PUBLIC ACCESS ON FORKED RIVER

Lakeside Drive Forked River, NJ 0873 Forked River (North Branch) 39 49.895 74 11.407 Dirt ramp with adequate water depth at low tide.

BERKELEY TOWNSHIP MUNICIPAL RAMP

End of Sloop Creek Road Bayville, NJ 08721 732-269-4456 Barnegat Bay 39 54.317 74 08.017 Gravel ramp that may not have adequate water depth at low tide.





SOUTH HARBOR MARINE

116 Oregon Avenue Waretown, NJ 08758 609-693-3658 Barnegat Bay 39 47.279 74 11.069 Concrete ramp with adequate water depth at low tide.











BARNEGAT MUNICIPAL BOAT

BASIN/RAMP

Bayshore Avenue Barnegat, NJ 08005 609-698-0080 Ext. 122 Barnegat Bay 39 44.923 74 11.613 Concrete ramp with adequate water depth at low tide.















BOROUGH OF BARNEGAT LIGHT PUBLIC DOCK

10 West 10th Street Barnegat Light, NJ 08006 609-494-9196 Barnegat Bay 39 45.45 74 06.70 Concrete ramp with adequate water depth at low tide.











SHIP BOTTOM MUNICIPAL RAMP

11th and Shore Avenues Ship Bottom, NJ 08008 609-494-9819 Little Egg Harbor 39 39.153 74 11.100 Concrete ramp with adequate water depth at low tide.















CAUSEWAY BOAT RENTAL & MARINA

2200 East Bay Avenue Ship Bottom, NJ 08008 609-494-1371 Barnegat Bay 39 39.65' 74 11.82' Concrete ramp with adequate water depth at low tide.

















SURF CITY LAUNCHING RAMP

813 Long Beach Boulevard Surf City, NJ 08008 609-494-3064 Barnegat Bay 39 39.444' 74 10.626' Concrete ramp with adequate water depth at low tide.











BEACH HAVEN MUNICIPAL

LAUNCHING RAMP

Foot of 9th Street Beach Haven, NJ 08008 609-492-0111 Barnegat Bay 39 34.242 74 14.289 Concrete ramp with adequate water depth at low tide.









STAFFORD MUNICIPAL BOAT RAMP

End of Cedar Run Dock Road Manahawkin, NJ 08050 609-292-2965 Manahawkin Bay 39 38.630 74 14.755 Concrete ramp with adequate water depth at low tide.







PARKERTOWN MUNICIPAL RAMP

End of Dock Street Parkertown, NJ 08087 609-296-7241 Little Egg Harbor 39 36.587 74 17.614 Concrete ramp with adequate water depth at low tide.







SKINNER'S MARINA

Bartlett Avenue Tuckerton, NJ 08087 609-296-3051 Tuckerton Creek 39 35.785 74 20.548 Concrete ramp with adequate water depth at low tide.















MAGLEY'S G.E.B. MARINA

338 South Green Street Tuckerton, NJ 08087 609-294-1859 Tuckerton Creek 39 35.85 74 20.42 Concrete ramp with adequate water depth at low tide.















MARITIME MARINA

470 South Green Street Tuckerton, NJ 08087 609-294-9090 Tuckerton Creek 39 35.819 74 20.442 Concrete ramp with adequate water depth at low tide.



















TUCKERTON MARINE SERVICE STATION

464 South Green St. Tuckerton, NJ 08087 609-296-1820

tuckertonmarine.net

Tuckerton Creek 39 35.39 74 20.41 Concrete ramp with adequate water depth at low tide.















SHELTERED COVE MARINA

910 South Green Street Tuckerton, NJ 08087 609-296-9400

shelteredcovemarina.com

39 34.98′ 74 20.22′ Tuckerton Creek Concrete ramp with adequate water depth at low tide.



















BOAT RAMP AT GREAT BAY BOULEVARD WMA

Great Bay Boulevard Tuckerton, NJ 08087 609-292-2965 nifishandwildlife.com

Great Bay 39 34.022' 74 20.55' Dirt ramp with adequate water depth at low tide.

FIRST BRIDGE MARINA

500 Great Bay Boulevard Tuckerton, NJ 08087 609-296-1888 Little Egg Harbor 39 33.792 74 20.526 Concrete ramp with adequate water depth at low tide.















RAND'S BOATS

600 Great Bay Boulevard Tuckerton, NJ 08087 609-296-4457 Tuckerton Creek 39 32.367 74 19.552 Concrete ramp with adequate water depth at low tide.















MUNRO'S MARINA INC.

124 E. Anchor Drive Tuckerton, NJ 08087 609-296-8202 Tuckerton Creek 39 34.046 74 22.055 Concrete ramp that may not have adequate water depth at low tide.

















CAPT. MIKE'S BOATS

630 Great Bay Boulevard Tuckerton, NJ 08087 609-296-4406 Great Bay 39 32.058 74 19.315 Concrete ramp with adequate water depth at low tide.

















BEL HAVEN MARINA

1227 Batsto Bridgeport Road (Route 542) Green Bank, NJ 08215 609-965-2205

www.belhavencanoe.com

Mullica River 39 37.001' 74 35.704' Concrete ramp with adequate water depth at low tide.















CROWLEY LANDING AT

WHARTON STATE FOREST

Wharton State Forest, Route 542 Green Bank, NJ 08215 Batsto Office: 609-561-0024

Mullica River 39 37.584' 74 34.160'

Concrete ramp with adequate water depth at low tide.







RIVER ROAD CLAM HOUSE RAMP

2115 River Road Lower Bank, NJ 08215 609-956-1478 Mullica River 39 35.930′ 74 33.113′ Concrete ramp with adequate water depth at low tide.











PORT REPUBLIC GREEN ACRES

Mannheim Avenue Port Republic, NJ 08241 Mullica River 39 33.757 74 30.390 Dirt ramp with adequate water depth at low tide. Cartop or small duck boats only.

SWAN BAY WMA

End of Turtle Road (Route 542)

Green Bank, NJ 08512 609-292-2965 nifishandwildlife.com Mullica River 39 34.842 74 30.681 Dirt ramp with adequate water depth at low tide. Cartop or small duck boats only.





CHESTNUT NECK BOAT YARD

758 Old New York Road Port Republic, NJ 08241 609-652-1119

chestnutboatvard.com

Mullica River 39 32.85 74 27.67 Concrete ramp with adequate water depth at low tide.



















NACOTE CREEK MARINA

1 New York Road Port Republic, NJ 08241 609-652-9380 Nacote Creek 39 32.01 74 27.93 Concrete ramp with adequate water depth at low tide.













GREAT BAY MARINA

45 Montana Drive Mystic Islands, NJ 08087 609-296-2392

greatbaymarina.com

Great Bay 39 32.47' 74 23.21'

Concrete and wooden ramp with adequate water depth at low tide.















MOTT'S CREEK INN

200 East Motts Creek Road Absecon, NJ 08201 609-652-1444 Mott's Creek 39 31.123' 74 26.209' Concrete ramp with adequate water depth at low tide. Free for those with Waterfowl Permit.







SCOTT'S LANDING/ EDWIN B. FORSYTHE NATIONAL WILDLIFE REFUGE RAMP

End of Scott's Landing Road Leeds Point, NJ 08231 609-652-1665 Landing Creek 39 29.629 74 25.242 Concrete ramp with adequate water depth at low tide. Recommended for boats 19' or less.



BRIGANTINE PUBLIC BOAT RAMP

6th Avenue & Bayshore Avenue Brigantine, NJ 08203 609-266-1122 Wading Thorofare 39 24.541 74 22.138 Concrete ramp with adequate water depth at low tide.













ATLANTIC CITY MUNICIPAL RAMP

Boulevard Avenue/Behind Bader Field Atlantic City, NJ 08401 609-347-5510 Inside Thorofare 39 21.322' 74 27.379' Concrete ramp with adequate water depth at low tide.





PLEASANTVILLE MUNICIPAL RAMP

Bayview Avenue Pleasantville, NJ 08232 609-484-3640 Lakes Bay 39 23.002' 74 31.082' Concrete ramp with adequate water depth at low tide.











VENTNOR MUNICIPAL BOAT LAUNCH

Ski Beach, Dorset Avenue Ventnor, NJ 08406 609-823-7300 Inside Thorofare 39 21.187 74 29.239 Concrete ramp that may not have adequate water depth at low tide.

HACKNEY'S BOAT YARD INC

Margate Bridge Road Northfield, NJ 08225 609-641-1379 Lakes Bay 39 21.301′ 74 32.394′ Concrete ramp with adequate water depth at low tide.









SHADY RIVER MARINA

1041 Somers Point Road Egg Harbor Township, NJ 08234 609-625-9428

Great Egg Harbor River 39 23.919 74 43.015 Concrete ramp with adequate water depth at low tide. Fee depends on boat size and day of week.















OCEAN HEIGHTS MARINA

5001 Ocean Heights Avenue Egg Harbor Township, NJ 08234 609-927-1585 Patcong Creek 39 18.894 74 37.742 Concrete ramp with adequate water depth at low tide.

















HIDDEN MILL MARINE CENTER

176 Thompson Lane Egg Harbor Township, NJ 08234 609-927-3627

hiddenmillmarinecenter.com

Great Egg Harbor River 39 21.13' 74 42.30' Concrete ramp with adequate water depth at low tide.













ENGLISH CREEK MARINA

174 Wharf Road Egg Harbor Township, NJ 08234 609-625-0942 Great Egg Harbor River 39 20.075' 74 40.636' Concrete ramp with adequate water depth at low tide. Please call ahead to confirm hours of operation.













CORBIN CITY BOAT RAMP

316 Route 50 Corbin City, NJ 08270 609-628-2673 Tuckahoe River 39 17.933 74 45.193 Concrete ramp with adequate water depth at low tide.





BOAT RAMP AT TUCKAHOE WMA

Route 50 Corbin City, NJ 609-292-2965 Tuckahoe River 39 17.723 74 44.415 Concrete ramp with adequate water depth at low tide. Boat ramp maintenance permit or valid hunting, fishing or trapping license required.







P. BAYSHORE II RESTAURANT & MARINA

824 Bay Avenue Somers Point, NJ 08244 609-653-6772 Great Egg Harbor Bay 39 18.265 74 35.690 Concrete ramp with adequate water depth at low tide.









SMITH'S PIER

910 Bay Avenue Somers Point, NJ 08244 609-653-0190 Great Egg Harbor Bay 39 18.573 74 35.735 Concrete ramp with adequate water depth at low tide.











BEESLEYS POINT PUBLIC LAUNCHING

RAMP

Harbor Road Beesleys Point, NJ 08250 609-628-2011 Great Egg Harbor River 39 17.257 74 37.616 Dirt ramp with adequate water depth at low tide.











OCEAN CITY MUNICIPAL RAMP

Tennessee Avenue & 22nd Street Ocean City, NJ 08226 609-525-9223 Great Egg Harbor 39 16.234' 74 36.234' Concrete ramp with adequate water depth at low tide.













SEA ISLE CITY MUNICIPAL MARINA

42nd Street Sea Isle City, NJ 08243 609-263-4461 609-263-0009 Ludlam Thorofare 39 09.540 74 41.925 Concrete ramp with adequate water depth at low tide.





LARSEN'S MARINA

7 Old Sea Isle Boulevard Sea Isle City, NJ 08243 609-263-1554 Ludlam Thorofare 39 09.429 74 42.032 Concrete ramp with adequate water depth at low tide.





















CORSON'S INLET STATE PARK

Ocean Drive at Foot of Russ Chatman Bridge Woodbine, NJ 08270 609-861-2404 Corson's Inlet 39 12.973 74 38.802 Concrete ramp with adequate water depth at low tide.





PUBLIC RAMP ON WHALE CREEK

Bayview Drive Strathmere, NJ 08248 609-263-6484 Whale Creek 39 11.092 74 40.308 Dirt ramp that may not have adequate water depth at low tide.





AVALON BAY PARK & RAMP

Ocean Drive & 54th Street Avalon, NJ 08202 609-967-8200 Old Man Creek 39 04.903 74 44.303 Concrete ramp with adequate water depth at low tide. A separate ramp is provided for personal watercraft use.











NOB'S BOAT RAMP

534 Old Avalon Boulevard Avalon, NJ 08202 609-967-0346 South Channel 39 06.831 74 44.606 Concrete ramp with adequate water depth at low tide.











STONE HARBOR MUNICIPAL MARINA

81st Street Stone Harbor, NJ 08247 609-368-5102

Gull Island/Thorofare Channel 39 03.876 74 45.230 Concrete ramp with adequate water depth at low tide.











NORTH WILDWOOD BAYFRONT PARK

Corner of New York Avenue & 5th Avenue North Wildwood, NJ 08260 609-522-2955 Beach Creek 39 00.44 74 47.92 Concrete ramp with adequate water depth at low tide. Permit required.















SPICERS CREEK BOAT ACCESS

Wissahickon Avenue Cape May, NJ 08204 609-292-2965


<u>njfishandwildlife.com</u>

Spicers Creek 38 57.046 74 54.593 Concrete ramp with adequate water depth at low tide.









BREE-ZEE-LEE YACHT BASIN

960 Ocean Drive Cape May, NJ 08204 609-884-4849 Cape May Harbor 38 57.24' 74 53.00' Concrete ramp with adequate water depth at low tide.



















NJ Boat Ramps Delaware River/Bay

North to South

njboatramps.org

DELAWARE WATER GAP NATIONAL RECREATION AREA – POXONO

Off Old Mine Road, 8 miles north of Delaware Water Gap Blairstown, NJ 07825 570-426-2452 Delaware River 41 02.422′ 75 01.387′ Concrete ramp.









WORTHINGTON STATE FOREST

Off Old Mine Rd., 3 miles above I-80 bridge Warren County, NJ 908-841-9575 Delaware River 40 00.295 75 06.269 Concrete ramp.



NEW JERSEY DIVISION OF FISH AND WILDLIFE (NJDFW) – BELVIDERE ACCESS

Downstream from Belvidere Bridge Belvidere, NJ 07823 908-852-4317 Delaware River 40 49.673 75 04.973 Concrete ramp.





PHILLIPSBURG BOAT RAMP

Riverside Way, by "free" bridge Phillipsburg, NJ 08865 908-454-7281 Delaware River 40 41.542 75 12.205' Concrete ramp. Fuel nearby.

NJDFW - HOLLAND CHURCH ACCESS

Off River, Road, 1 mile south of Riegelsville Bridge Holland, NJ 08848 908-735-8793 Delaware River 40 34.837 75 11.673 Gravel ramp.





NJDFW - KINGWOOD ACCESS

Route 29, 1 mile south of Frenchtown
Frenchtown, NJ 08825
609-984-1401, 908-735-8793
Delaware River 40 30.703′ 75 03.808′
Boat ramp maintenance permit or valid hunting, fishing or trapping license required. Concrete ramp.



D&R CANAL STATE PARK – BYRAM

Route 29, 3.4 miles north of Stockton Stockton, NJ 08559 609-397-2949 Delaware River 40 24.925 75 02.877 Concrete ramp.





D&R CANAL STATE PARK – BULL'S ISLAND RECREATION AREA

Off Route 29, 3.3 miles north of Stockton Stockton, NJ 08559 609-397-2949 Delaware River 40 24.445′ 75 02.112′ Concrete ramp.

D&R CANAL ST. PK. - LAMBERTVILLE

Off Bridge Street behind Lambertville Station Lambertville, NJ 08530 609-397-2949 Delaware River 40 21.64 74 56.73 Paved ramp.





D&R CANAL STATE PARK – FIREMEN'S EDDY ACCESS

Off Route 29, 1.8 miles south of Lambertville/New Hope Bridge Hopewell, NJ 08560 609-397-2949 Delaware River 40 20.54 74 56.522 Gravel ramp.

CITY OF TRENTON WATERFRONT PARK

1595 Lamberton Road, off Route 29
Trenton, NJ 08601
609-989-3169
Delaware River 40 11.342′ 74 45.217′
Concrete ramp that may not have adequate water depth at low tide.









BORDENTOWN MUNICIPAL RAMP

Bordentown City Park, Park Street Bordentown, NJ 08505 609-298-2950 Ext.11 Delaware River 40 09.029' 74 43.111' Concrete and gravel ramp that may not have adequate water depth at low tide.













FLORENCE TOWNSHIP PUBLIC RAMP

West Front Street & Broad Street Florence, NJ 08518 Delaware River 40 07.473′ 74 48.250′ Concrete ramp with adequate water depth at low tide.











BURLINGTON CITY MUNICIPAL RAMP

Tathem Avenue & East Pearl Street Burlington, NJ 08016 609-386-4070 Delaware River 40 04.906 74 51.030 Concrete ramp with adequate water depth at low tide.













CURTIN MARINA

501 East Pearl Street Burlington, NJ 08016 609-386-4657 Delaware River 40 04.893 74 51.971 Concrete ramp with adequate water depth at low tide.





















HAWK ISLAND MARINA

130 Rancocas Avenue Delanco, NJ 08075 856-461-5094 856-461-1415 Rancocas Creek 40 02.865 74 57.779 Concrete ramp with adequate water depth at low tide.















LIGHTNING JACK'S RIVERSIDE

625 Harrison Street Riverside, NJ 08075 856-461-0086 Rancocas Creek 40 02.387 74 56.739 Concrete ramp with adequate water depth at low tide.













PENNSAUKEN MUNICIPAL BOAT RAMP

Derousse Avenue Pennsauken, NJ 609-292-2965 Delaware River 39 58.45 75 03.946 Concrete ramp with adequate water depth at low tide.





PYNE POINT MARINA SERVICES

North 7th Street Camden, NJ 08102 856-966-1352 Delaware River 39 57.371 75 06.765 Gravel ramp that may not have adequate water depth at low tide.



















WEST DEPTFORD MUNICIPAL BOAT RAMP

End of Center Street West Deptford, NJ 08086 856-845-4004 Delaware River 39 52.617 75 10.763 Concrete ramp that may not have adequate water at low tide.













BRIDGEPORT BOAT YARD (ON RACCOON CREEK)

118 Ferry Road Bridgeport, NJ 08014 856-467-0943 215-852-6239 Raccoon Creek/Delaware River 39 48.419 75 21.719 Concrete ramp.

















PENNSVILLE PUBLIC LAUNCHING RAMP

Riviera Drive Pennsville, NJ 08070 856-678-3089 Ext.4 Delaware River 39 38.889' 75 31.953' Concrete ramp with adequate water depth at low tide.







BARBER'S BASIN

88 Tilbury Road Salem, NJ 08079 856-935-1261 Salem River 39 34.557 75 28.844 Concrete ramp with adequate water depth at low tide.



















SALEM PUBLIC RAMP (PSE&G)

Friendship Drive Salem, NJ 08079 1-888-MARSH Salem River 39 34.176 ' 75 29.904' Concrete ramp with adequate water depth at low tide.







MAD HORSE CREEK WMA

Stowneck Road Canton, NJ 08302 609-292-2965

<u>njfishandwildlife.com</u>

Mad Horse Creek 39 25.269' 75 25.590' Concrete ramp with adequate water depth at low tide. Boat ramp maintenance permit or valid hunting, fishing or trapping license required.









STOWE CREEK STATE PARK

Stowe Creek Road Stowe Creek, NJ 08302 Stowe Creek 39 26.636 75 24.526[°] Dirt ramp that may not have adequate water depth at low tide.

BRIDGETON MUNICIPAL RAMP

South Laurel Street Bridgeton, NJ 08302 732-932-3435 Cohansey River 39 25.595 75 14.160 Concrete ramp with adequate water depth at low tide.











HUSTED'S LANDING INC.

215 Husted Bateman Road Bridgeton, NJ 08302 856-451-8195 Back Creek 39 21.043 75 15.476 Concrete ramp that may not have adequate water depth at high tide.









COHANSEY RIVER WATERSHED WETLAND RESTORATION SITE

666 Back Neck Road Fairfield Township, NJ 08302 www.pseg.com/environment/estuary/overview.jsp Cohansey River 39 22.413 75 17.588 Concrete ramp that may not have adequate water depth at low tide.





GREENWICH BOAT WORKS AND MARINA

Greenwich Pier Road Greenwich, NJ 08323 856-451-7777 Cohansey River 39 23.023 75 21.021 Concrete ramp with adequate water depth at low tide.











HANCOCK HARBOR MARINA

30 Hancock Harbor Road Greenwich, NJ 08323 856-455-2610 Cohansey River 39 22.615 75 21.355 Concrete ramp with adequate water depth at low tide.















SUNDOG MARINA, INC.

91 Newport Landing Road Newport, NJ 08345 856-447-3992 Nantuxent Creek 39 17.49' 75 11.84' Dirt ramp with adequate water depth at low tide.

















BAY POINT MARINA

492 Bay Point Road Bay Point, NJ 08311 856-447-9700 Delaware Bay 39 17.8601' 75 14.853' Concrete ramp that may not have adequate water depth at low tide.





















MONEY ISLAND MARINA

192 Bayview Road/Money Island Newport, NJ 08345 856-447-4974 Nantuxent Creek 39 17.063 75 14.241 Concrete ramp that may not have adequate water depth at low tide.













HIGBEE'S MARINA

8 Downe Avenue Fortescue, NJ 08321 856-447-4157 Delaware Bay 39 14.583' 75 10.195' Please call ahead to confirm hours of operation.





















SPORTSMAN COVE MARINA

69 Delaware Avenue Fortescue, NJ 08321 856-447-3014 Fortescue Creek 39 14.606 75 10.603 Concrete ramp with adequate water depth at low tide.









DIVIDING CREEK BOAT RENTALS

Route 553 Dividing Creek, NJ 08315 856-785-2828 dividingcreek.com

Dividing Creek 39 16.022 75 05.742 Gravel ramp that may not have adequate water depth at low tide.













MILLVILLE MUNICIPAL RAMP

Fowser Road Millville, NJ 08332 609-825-7269 Maurice River 39 22.635 75 02.160 Concrete ramp with adequate water depth at low tide.







PUBLIC ACCESS AT ROUTE 670/ MAURICETOWN ROAD

Bricksboro, NJ 08348 Maurice River 39 17.245 74 59.249 Gravel ramp that may not have adequate water depth at low tide.









RIVER ROAD MARINA

115 River Road Leesburg, NJ 08327 856-785-1273

riverroadmarina.com

Maurice River 39 16.00 74 59.00 Concrete ramp with adequate water depth at low tide. Repair.
















BOB'S ANCHOR MARINA

Matts Landing Road Heislerville, NJ 08324 856-785-9899 Maurice River 39 14.014' 75 00.63' Concrete ramp with adequate water depth at low tide.

















FISHTALE'S MARINA

Matts Landing Road Heislerville, NJ 08324 856-785-0101 856-466-1052 Maurice River 39 13.926 75 00.818 Concrete ramp with adequate water depth at low tide.















PORT NORRIS MARINA

Ogden Avenue Port Norris, NJ 08349 609-785-1205 Maurice River 39 14.254 75 01.310 Concrete ramp with adequate water depth at low tide.























LONG REACH MARINA

2806 High Street Port Norris, NJ 08349 856-785-1818 Maurice River 39 13.940 75 02.008 Concrete ramp with adequate water depth at low tide.



















BOAT RAMP AT HEISLERVILLE WMA

Next to Eastpoint Lighthouse, Lighthouse Road Heislerville, NJ 08324 609-292-2965

nifishandwildlife.com

Maurice River Cove 39 11.787' 75 01.686' Concrete ramp that may not have adequate water depth at low tide.







MAURICE RIVER TOWNSHIP

End of Thompson Beach Road Heislerville, NJ 08324 1-888-MARSHES Delaware Bay 39 12.178 74 59.623 www.pseg.com/environment/estuary/overview.jsp Concrete ramp that may not have adequate water depth at low tide.

PUBLIC ACCESS ON WEST CREEK AT ROUTE 47

Route 47 near Nature Conservancy Delmont, NJ 08270 West Creek 39 13.027 74 55.413 Dirt ramp with adequate water depth at low tide.





DENNIS CREEK WMA

Jake Landing Road Dennisville, NJ 08214 609-292-2965

nifishandwildlife.com

Dennis Creek 39 10.764 74 51.035 Concrete ramp with adequate water depth at low tide. Boat ramp maintenance permit or valid hunting, fishing or trapping license required.



GOSHEN CREEK RAMP AT DENNIS CREEK WMA

End of Goshen Creek Road Goshen, NJ 08218 609-292-2965

njfishandwildlife.com

Goshen Creek 39 08.463' 74 52.121'

Dirt ramp that may not have adequate water depth at low tide.





BAYWAY MARINA

149 Route 47 North Cape May Court House, NJ 08210 609-465-1676 Bidwell Creek 39 07.052' 74 52.139' Concrete ramp with adequate water depth at low tide.















Visit: njboatramps.org

Pennsylvania Boat Ramps Delaware River/Bay

DELAWARE WATER GAP NATIONAL RECREATION AREA (DWGNRA) - MILFORD BEACH

Route 209, .2 miles north of Route 206 Bridge Pike County, PA 570-426-2457 41 18.532′ 74 47.828′ Paved ramp Seasonal fee

DWGNRA – DINGMAN'S FERRY OFF RT. 739 AT DINGMAN'S BRIDGE PIKE COUNTY. PA

570-426-2457 41 13.166′ 74 51.603′ Ramp (concrete ties) Seasonal fee

DWGNRA - ESHBACK

Route 209, between mile markers 6 & 7
Pike County, PA
570-426-2457
41 08.235′ 74 55.555′
Gravel boat launch
No fee

DWGNRA – BUSHKILL

Route 209, 1 mile north of Bushkill Pike County, PA 570-426-2457 41 06.452′ 74 59.012′ Paved ramp Seasonal fee

DWGNRA - SMITHFIELD BEACH

Off River Road, 3 miles north of Shawnee Monroe County, PA 570-426-2457 41 01.77′ 75 02.998′ Ramp (concrete ties) Seasonal fee

NORTHAMPTON COUNTY PARKS – DOE HOLLOW

River Road, upstream from Belvidere Bridge Northampton County, PA 610-746-1975 40 50.26 75 05.818 Cartop trailer No fee

MARTINS CREEK - PP&L

Off Route 611, 5 miles north of Martin's Creek Northampton County, PA 610-498-6254 40 47.367 75 07.055 Primitive launch (sand) No fee

PENNSYLVANIA FISH AND BOAT COMMISSION (PFBC)- SANDTS EDDY ACCESS

Rt. 611, 5.2 miles above Easton Bridge Northampton County, PA 717-626-0228 40 45.49′ 75 11 .28′ Paved ramp No fee

NORTHAMPTON COUNTY PARKS – FROST HOLLOW OVERLOOK

Route 611, 2.3 miles north of Easton Northampton County, PA 610-746-1975 40 43.468′ 75 11.262′ Cartop only No fee

SCOTT PARK BOAT RAMP – EASTON

Larry Holmes Drive, at mouth of the Lehigh River Northampton County, PA 610-250-6711 40 41.398′ 75 12.268′ Ramp (concrete ties) No fee

WIT-HIT-TUK COUNTY PARK

Route 611, 3 miles south of Easton Northampton County, PA 610-746-1975 40 40.163 75 10.967 Cartop only No fee

THEODORE ROOSEVELT REC. AREA

Route 611, 1 mile south of Raubsville Northampton County, PA 610-982-5560 40 37.622′ 75 11.43′ Cartop only No fee

FRY'S RUN PARK

Route 611, 6 miles south of Easton Northampton, PA 610-746-1975 40 37.125′ 75 12.113′ Cartop only No fee

PFBC - RIEGELSVILLE ACCESS

Route 611, just north of junction with Route 212 Bucks County, PA 717-626-0228 40 34.908′ 75 11.765′ Cartop only No fee

PFBC – UPPER BLACK EDDY ACCESS

Route 32, just below Milford Bridge Bucks County, PA 717-626-0228 40 33.918′ 75 05.808′ Ramp (concrete ties) No fee

TINICUM PARK

Route 32, Erwinna Bucks County, PA 610-294-9320 40 30.37′ 75 04.012′ Ramp (concrete ties) No fee

VIRGINIA FORREST RECREATION AREA

Route 32, approx. 2 miles south of Lumberville Bucks County, PA 610-982-5560 40 24.377′ 75 00.45′ Cartop only No fee

PFBC - YARDLEY ACCESS

Route 32 & north end of Yardley Boro Bucks County, PA 717-626-0228 40 14.67' 74 50.168' Paved ramp No fee

NESHAMINY STATE PARK

Street Road, exit off I-95, to State Road & Cedar Avenue, Bensalem Bucks County, PA 215-639-4538 40 04.443′ 74 54.488′ 2 Paved ramps Free for PA residents

CITY OF PHILADELPHIA BOAT RAMP

Linden Avenue Philadelphia, PA 717-626-0228 40 02.538′ 74 59.473′ Paved ramp No fee

PFBC - TACONY ACCESS

Milnor Street & Princeton Avenue Philadelphia, PA 717-626-0228 40 00.927 75 02.687 Paved ramp No fee

PFBC – FRANKFORD ARSENAL ACCESS

5600 block of Tacony Street Philadelphia, PA 717-626-0228 39 58.927′ 75 04.708′ Paved ramp No fee

CITY OF CHESTER BOAT RAMP

Commodore Barry Bridge Delaware County, PA 610-447-7931 39 49.888′ 75 22.223′ Paved ramp No fee

Acknowledgments

The New Jersey Boaters' Ramp Guide project was completed by New Jersey Marine Sciences Consortium (NJMSC) staff, Michael J. Danko, Rory Joyce, Georgeann Sobotka, and Jessica Staats. NJMSC is grateful to the I BOAT NJ Program for funding this assessment and guide. The team would like to thank everyone who provided guidance, editorial comments and information to the project, especially Boat US Trailering Magazine, Marine Trades Association of New Jersey, New Jersey State Police and Stop Aquatic Hitchhikers. A special thank you to Rory Joyce from NJMSC and Genevieve Boehm Clifton from New Jersey Department of Transportation Office of Maritime Resources for persevering with the project as it evolved into its final format, and to the New Jersey Sea Grant Extension Program and the New Jersey Department of Environmental Protection Division of Fish and Wildlife for contributing additional funds towards printing. Finally, we would like to thank all the boat ramp owners for supplying the information necessary to complete this project and for agreeing to be listed in the New Jersey Boater's Ramp Guide. Their willingness to provide access to the water affords us the opportunity to enjoy water-based recreational type activities such as boating, fishing, hunting and wildlife viewing.

This publication was supported by the National Sea Grant College Program of the U.S. Department of Commerce's National Oceanic and Atmospheric Administration under NOAA Grant # NA060AR4170086. The views expressed herein do not necessarily reflect the views of any of those organizations. NJSG-07-655

Acknowledgments Continued



The New Jersey Marine Science Consortium (NJMSC) is a non-profit affiliation of 27 colleges, universities and other organizations whose mission is to serve New Jersey through innovative research, education and outreach designed to address coastal issues, develop marine technology, promote science-based management policy and improve science literacy and informed decision making among its citizens. NJMSC conducts programs that provide broad and unbiased information to help sustain New

Jersey's coastal economy and promote environmental stewardship.



In 1976, the NJMSC was designated as the managing agent for the New Jersey Sea Grant College Program. New Jersey Sea Grant fosters research, education, and stewardship focusing on marine resources. Its capabilities in marine science and outreach have grown steadily. In 1989, the program was designated as a full

Sea Grant College Program, in recognition of its academic and research excellence and strong statewide support.

Michael J. Danko - Marine Fisheries Agent New Jersey Sea Grant Extension Program Building 22, Fort Hancock, NJ 07732 732-872-1300 ext. 29 nimsc.org





New Jersey Department of Transportation's Office of Maritime Resources (NJDOT/OMR) is the state advocate for New Jersey's marine trade industry and plans programs based on local, regional and global factors that affect the economic, environmental, technical, political and cultural climate within which New Jersey's marine trade industry conducts business. The Office recognizes that a thriving marine trades industry is good for New Jersey's economy, coastal environment and quality of life. Boating, fishing, waterborne recreation, tourism/ ecotourism and the local businesses that support these activities along New Jersey navigation channels, provide thousands of jobs and directly contribute to local and

state tax revenues. NJDOT/OMR is proud to manage the I BOAT NJ Program and to be a part of the first ever comprehensive NJ Boat Ramp Guide.

Genevieve Boehm Clifton - Marine Trades Program Manager NJDOT/Office of Maritime Resources MOB 3rd Floor P.O. Box 837 1035 Parkway Avenue, Trenton NJ 08625-0837

609-530-4770 http://www.state.nj.us/transportation/works/maritime/marine_trades.shtm



The New Jersey Department of Environmental Protection, Division of Fish & Wildlife is responsible for protecting and managing the State's fish and wildlife to maximize their long-term biological, recreational and economic values for all New Jerseyans. Goals of the Division of Fish and Wildlife include: maintaining New Jersey's rich variety of fish

and wildlife species at stable, healthy levels and to protect and enhance the many habitats on which they depend; educating New Jerseyans on the values and needs of our fish and wildlife and to foster a positive human/wildlife co-existence; and to maximize the recreational and commercial use of New Jersey's fish and wildlife for both present and future generations.

NJDEP Division of Fish and Wildlife PO Box 400 Trenton, NJ 08625-0400 609-292-2965 njfishandwildlife.com

