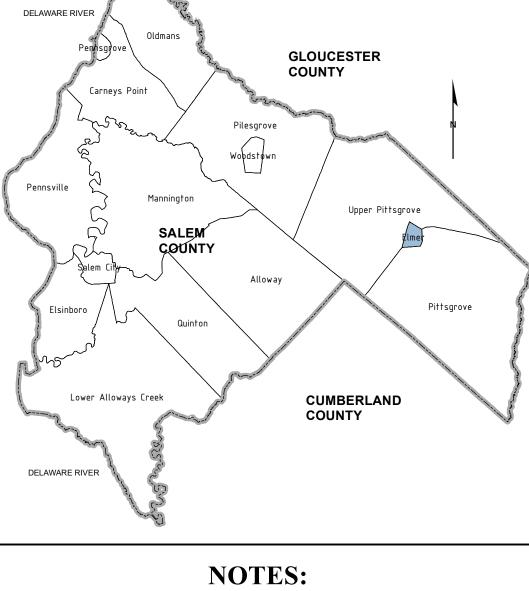


vailable	n from Availabl	on from Availab	from Available	able DEP Sources	ces August, 20
acility Na	Facility N	Facility	Facility Na	y Name	DIS
			Elmer Boro		GWIN
spiiai	unity Hospital	munity Hospital	шу поѕрцат		GWI
LECENE	LEGE	LEG	LEGEND	<u>=GEND</u>	
LEGENL				N IDDEC ADEA	
				NJPDES AREA T-1 & NJPDES AREA EXISTING SE	A D.C. A



OVERVIEW

TURE PUMP STATIONS, MAJOR INTERCEPTORS, RS ARE BEING PROVIDED FOR GENERAL INFORMATION ONLY RVE AS THE BASIS FOR ANY FUTURE CONSISTENCY OR PERMIT REVIEWS UNLESS THE PUMP STATION, MAJOR TRUNK SEWER IS PART OF RALLY FUNDED PROJECT."

V, OR EXPANDED INDUSTRIAL PRETREATMENT ING SIGNIFICANT INDIRECT USER (SUI) PERMITS AND/OR TREATMENT WORKS APPROVALS, AND WHICH ARE LOCATED WITHIN THE SPECIFIED SEWER SERVICE AREA, IS DEEMED TO BE CONSISTENT."

BASEMAP INFORMATION INCLUDING PARCELS, ROADS AND MUNICIPAL BOUNDARY TAKEN FROM THE SALEM COUNTY DATABASE FILE.

"THIS (MAP/PUBLICATION/REPORT) WAS DEVELOPED USING NEW JERSEY DEPARTMENT OF ENVIRONMENTAL PROTECTION GEOGRAPHIC INFORMATION SYSTEM DIGITAL DATA, BUT THIS SECONDARY PRODUCT HAS NOT BEEN VERIFIED BY NJDEP AND IS NOT STATE-AUTHORIZED."

	12-18-13	REV NJPDES-T1 AREAS & TABLE PER NJDEP COMMENTS	DJP			
) .	DATE	REVISION	BY:			
	REVISIONS					

EXISTING FACILITIES AND SERVICE AREA - MAP 2

BOROUGH OF ELMER SALEM COUNTY

WASTEWATER MANAGEMENT PLAN SALEM COUNTY, NEW JERSEY



PITTSGROVE

1 inch = 500 feet

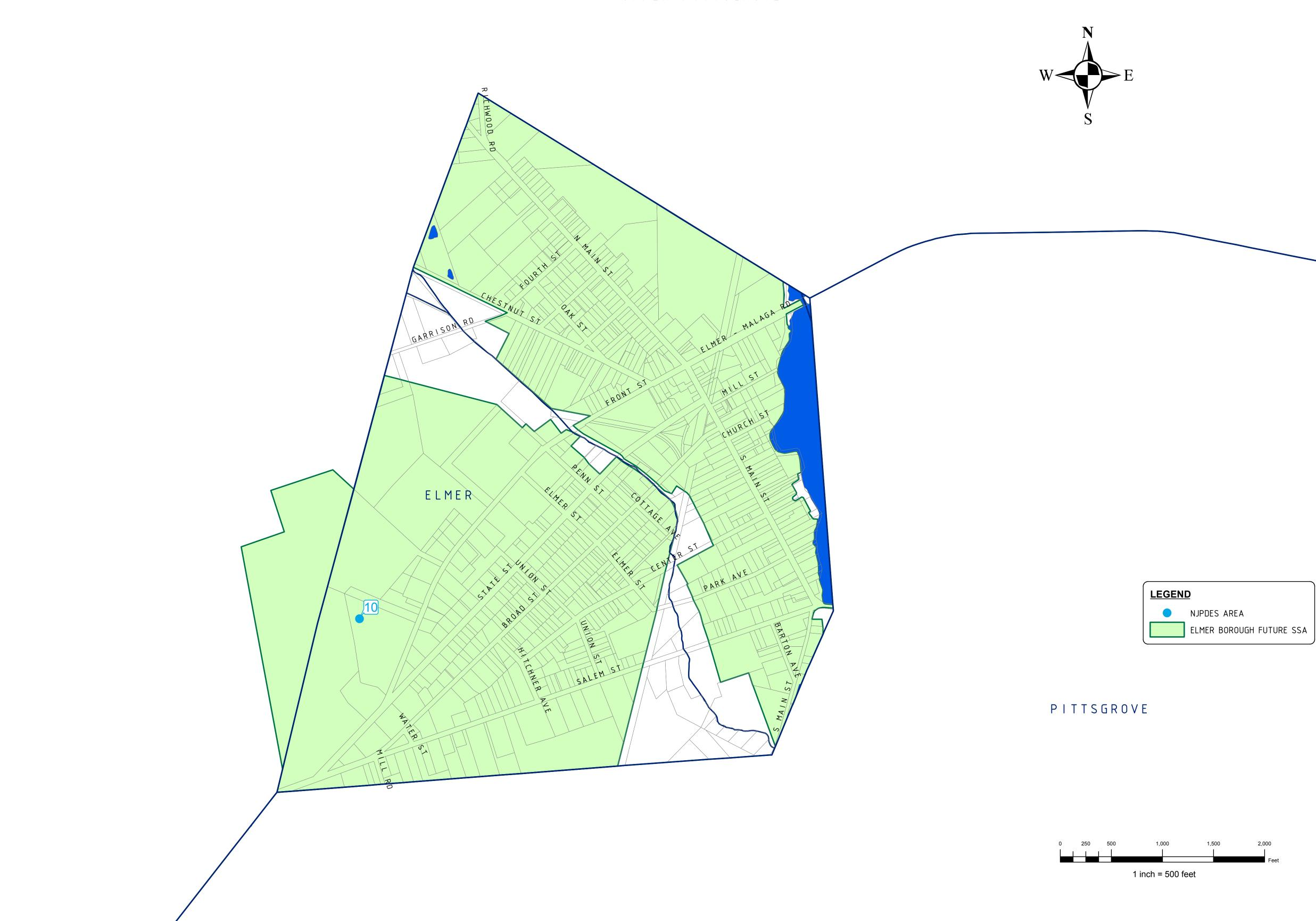
SALEM COUNTY DEPARTMENT OF PLANNING AND AGRICULTURE

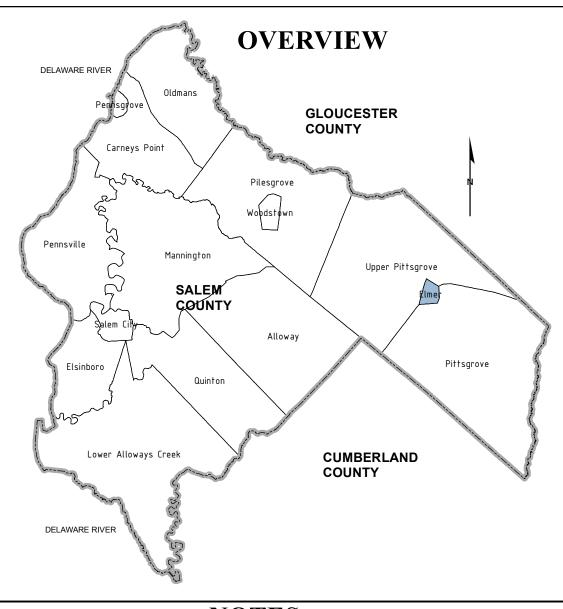
110 FIFTH STREET SALEM, NEW JERSEY

	SICKELS & ASSOCIATES INC.		SHERWOOD MEWS 833 KINGS HIGHWAY WOODBURY, NEW JERSEY 08096-3110		
			N.J. CERTIFICATE OF AUTHORIZATION No. GA27994900 856-848-6800 FAX 848-8520		
	DRAWN BY: DJP	DATE: 2-21-12	SHEET: 1 of 1		
	CHECKED BY: DSP	DWG: F-SALEM WMP	FILE: 5363		

Table #	Summ	ary of information from Available DEP Sourc	es August, 2012
	NJPDES	Facility Name	DIS TYPE
10	NJ0099571	South Jersey Hospital	GWIND

UPPER PITTSGROVE





NOTES:

"PLEASE NOTE THAT WHERE THE VISUAL DEPICTION OF SSA DOES NOT EXPLICITLY INDICATE THE SPECIFIC SEWER SERVICE AREA ASSOCIATED WITH THE WASTEWATER TREATMENT FACILITIES, THE STATEWIDE DIGITIZED SEWER SERVICE AREA MAPPING DOES. THE PUBLICALLY AVAILABLE SEWER SERVICE AREA MAPPING IS AVAILABLE FOR VIEWING ON NJ GEO-WEB AT HTTP://WWW.NJ.GOV/DEP/GIS/GEOWEBSPLASH.HTM.

IT IS ALSO AVAILABLE FOR DOWNLOAD TO USE IN ARCGIS AT HTTP://WWW.NJ.GOV/DEP/GIS/STATESHP.HTML."
"LOCATIONS OF FUTURE PUMP STATIONS, MAJOR INTERCEPTORS, AND TRUNK SEWERS ARE BEING PROVIDED FOR GENERAL INFORMATION ONLY AND WILL NOT SERVE AS THE BASIS FOR ANY FUTURE CONSISTENCY

DETERMINATIONS OR PERMIT REVIEWS UNLESS THE PUMP STATION, MAJOR INTERCEPTOR OR TRUNK SEWER IS PART OF A STATE OR FEDERALLY FUNDED PROJECT."

"ALL EXISTING, NEW, OR EXPANDED INDUSTRIAL PRETREATMENT

FACILITIES REQUIRING SIGNIFICANT INDIRECT USER (SUI) PERMITS AND/OR TREATMENT WORKS APPROVALS, AND WHICH ARE LOCATED WITHIN THE SPECIFIED SEWER SERVICE AREA, IS DEEMED TO BE CONSISTENT."

"PRE-EXISTING GRANT CONDITIONS AND REQUIREMENTS (FROM FEDERAL AND STATE GRANTS OR LOANS FOR SEWERAGE FACILITIES) WHICH PROVIDE FOR RESTRICTION OF SEWER SERVICE TO ENVIRONMENTALLY SENSITIVE AREAS, ARE UNAFFECTED BY ADOPTION OF THIS WMP AND COMPLIANCE IS REQUIRED. PLEASE SEE MUNICIPAL WMP CHAPTERS FOR THE EXISTENCE OF ANY APPLICABLE ENVIRONMENTALLY SENSITIVE AREAS IN WHICH FEDERAL 201 GRANT LIMITATIONS PROHIBIT THE EXTENSION OF SEWER SERVICE"

"INDIVIDUAL SUBSURFACE SEWAGE DISPOSAL SYSTEMS (ISSDS) FOR INDIVIDUAL RESIDENCES CAN ONLY BE CONSTRUCTED IN DEPICTED SEWER SERVICE AREAS IF LEGALLY ENFORCEABLE GUARANTEES ARE PROVIDED, BEFORE SUCH CONSTRUCTION, THAT USE OF SUCH SYSTEMS WILL BE DISCONTINUED WHEN THE DEPICTED SEWER SERVICE BECOMES AVAILABLE. THIS APPLIES TO ISSDS THAT REQUIRE CERTIFICATION FROM THE DEPARTMENT UNDER THE REALTY IMPROVEMENT SEWERAGE AND FACILITIES ACT (NJSA 58:11-23) OR INDIVIDUAL TREATMENT WORKS APPROVAL OR NEW JERSEY POLLUTANT DISCHARGE ELIMINATION SYSTEM PERMITS (UNDER NJAC 7:14A). IT ALSO APPLIES TO ISSDS WHICH REQUIRE ONLY LOCAL APPROVALS.

COMPLIANCE WITH THE CONNECTION REQUIREMENT HAS BEEN DEMONSTRATED THROUGH ADOPTION OF BOROUGH OF ELMER

IN ADDITION TO THE TEXT FOUND IN THE WMP TEMPLATE DOCUMENT THE FOLLOWING IS NEEDED: "PROPOSED DEVELOPMENTS TYING INTO EXISTING AND PROPOSED SEWER SERVICE AREAS WHICH REQUIRE COASTAL PERMITS MUST DEMONSTRATE COMPLIANCE WITH ALL APPLICABLE SECTIONS OF THE COASTAL ZONE MANAGEMENT RULES INCLUDING, BUT NOT LIMITED TO, WETLANDS (N.J.A.C. 7:7E-3.27), WETLANDS BUFFERS (N.J.A.C. 7:7E-3.38), SECONDARY IMPACTS (N.J.A.C. 7:7E-6.3), PUBLIC FACILITY USE POLICIES (N.J.A.C. 7:7E-7.6), WATER QUALITY (N.J.A.C. 7:7E-8.4), GROUND WATER USE (N.J.A.C. 7:7E-8.6) AND THE POLICIES UNDER GENERAL LAND AREAS RULES, SUBCHAPTERS 5, 5A AND 5B"

BASEMAP INFORMATION INCLUDING PARCELS, ROADS AND MUNICIPAL BOUNDARY TAKEN FROM THE SALEM COUNTY DATABASE FILE.

"THIS (MAP/PUBLICATION/REPORT) WAS DEVELOPED USING NEW JERSEY DEPARTMENT OF ENVIRONMENTAL PROTECTION GEOGRAPHIC INFORMATION SYSTEM DIGITAL DATA, BUT THIS SECONDARY PRODUCT HAS NOT BEEN VERIFIED BY NJDEP AND IS NOT STATE-AUTHORIZED."

	9 - 2 - 1 5	ADDED NOTE PER NJDEP COMMENTS	DJP		
	7-14-14	REV PER NJDEP COMMENTS	DJP		
	12-18-13	REV NJPDES-T1 AREAS & TABLE PER NJDEP COMMENTS	DJP		
).	DATE	REVISION	BY:		
REVISIONS					

FUTURE SEWER SERVICE AREA - MAP 3

BOROUGH OF ELMER

SALEM COUNTY

WASTEWATER MANAGEMENT PLAN
SALEM COUNTY, NEW JERSEY



ORDINANCE [INSERT ORDINANCE #]

SALEM COUNTY DEPARTMENT OF PLANNING AND AGRICULTURE

110 FIFTH STREET SALEM, NEW JERSEY

SICKELS &	SHERWOOD MEWS 833 KINGS HIGHWAY WOODBURY, NEW JERSEY 08096-3110		
ASSOCIATES INC.		N.J. CERTIFICATE OF AUTHORIZATION No. GA27994900 856-848-6800 FAX 848-8520	
DRAWN BY: DJP	DATE: 2-21-12	SHEET: 1 of 1	
CHECKED BY: DSP	DWG: F-SALEM WMP	FILE: 5363	

