# Map 1 : Jurisdictional Boundaries Map for Morris County

Amending the Following Areawide Water Quality Management Plans: Northeast, Upper Delaware, Upper Raritan, Sussex County

0 6,300

1 inch = 5,000 Feet

12,600 18,900

Date Adopted:

\_\_\_\_\_ Feet 25,200



LegendImage: Strain Stra

——— Major Roads (County, State, Federal)

**Upper Delaware WQMP Area** 

Data Sources:

<u>Morris County</u> - Wastewater Management Planning Area \*

- Lakes/Waterbodies - Municipal Boundaries - Major Roads (County, State, Federal)

New Jersey Highlands Council

- New Jersey Highlands Council Planning Area Boundary as defined by the New Jersey Highlands Water Protection and Planning Act of 2004 - Polygon (Preservation Area Boundary is also represented.)

NJ Department of Environmental Protection
- Water Quality Management Planning Areas

### <u>Highlands Boundary</u>

East Hanover, Lincoln Park, Chatham Borough, Chatham Township, Madison, Florham Park and Long Hill are not located in the Highlands Region.

Notes:

The Municipal Chapters of the Morris County Wastewater Management Plan for those municipalities identified as Highlands Conforming Towns on this map are being developed through the Highlands Council's Plan Conformance process cooperatively between the Highlands Council and the municipality. These Municipal Chapters will be submitted separately as amendments to the Morris County Wastewater Management Plan when completed and are not addressed herein.

Please refer to individual municipal maps for additional information.\* Washington Township is its own wastewater management planning entity.



# Map 2 : Existing Sewered Areas for Morris County

Amending the Following Areawide Water Quality Management Plans: Northeast, Upper Delaware, Upper Raritan, Sussex County

 $\mathbf{\mathbf{b}}$ 

6,300

18,900 12,600

1 inch = 5,000 Feet

10

Date Adopted:

\_\_\_\_\_l Feet 25,200



Existing Parcels Served by Sewer Florham Park Sewer Utility STP Ajax Terrace WPCP Lakeside Shopping Center Green Valley Shopping Center Arthur Stanlick School Greystone Park Psych Hospital STP Long Hill Township STP Berkshire Valley Golf Course Long Valley Village Wastewater Treatment Hackettstown SSA Butterworth STP Mahlon Dickerson Reservation Hanover SA WWTP Marotta Controls Inc Casa Bianca Restaurant Harding Office Plaza McDonalds Chatham Hill STP/Park Central TP Harding Twp. School Chatham Township WPCP (#1) Hercules Company WPCP Mendham Borough STP Cinders Restaurant Mendham East STP Jefferson Garden Apartments Mendham Golf & Tennis Club Country Oaks Jefferson Hills Garden Apts Mendham Twp Board Of Education Elementary School Quality Inn Ledgewood Courtyard by Marriot Jefferson House Restaurant Jefferson Twp High-Middle School Mendham Twp Board Of Education Middle School Croation Cultural Club Day Top Village Jefferson Village Mendham West WWTP (Westage at Mendham STP) RLM Development Corp Ellen T Briggs School Molitor WPCF (Madison Chatham Joint Meeting STP) Rockaway Valley Aerodrome Jefferson Village Square Ferromonte Plaza Jockey Hollow Camp Moosepac Pond STP Flander's Office and Research Center Jockey Hollow Office Complex Morris Chase Johanson Maufacturing Corp Flanders Valley Business Park Roysons Corporation Morristown STP

Data Sources: <u>Morris County</u>

- Wastewater Management Planning Area
- County Boundary - Lakes/Waterbodies
- Municipal Boundaries - Existing Parcels Served by Sewer ^
- Non Sewer Service Area (ISSDS or Septic Areas) \*\*
- \*\* Data contains municipal input and quality control
- ^ Data contains municipal input and quality control. All municipalities will be updated once municipal chapters have been completed. Municipalities conforming to the Highlands

RMP will be incorporated once data is provided by the Highlands.

Notes:

The Municipal Chapters of the Morris County Wastewater Management Plan for those municipalities identified as Highlands Conforming Towns on this map are being developed through the Highlands Council's Plan Conformance process cooperatively between the Highlands Council and the municipality. These Municipal Chapters will be submitted separately as amendments to the Morris County Wastewater Management Plan when completed and so are not addressed herein.

Please refer to individual municipal maps for additional information.

# Legend

\_\_\_\_\_

Wastewater Management Planning Area County Boundary Municipal Boundaries Highlands Conforming Towns Lakes/Waterbodies

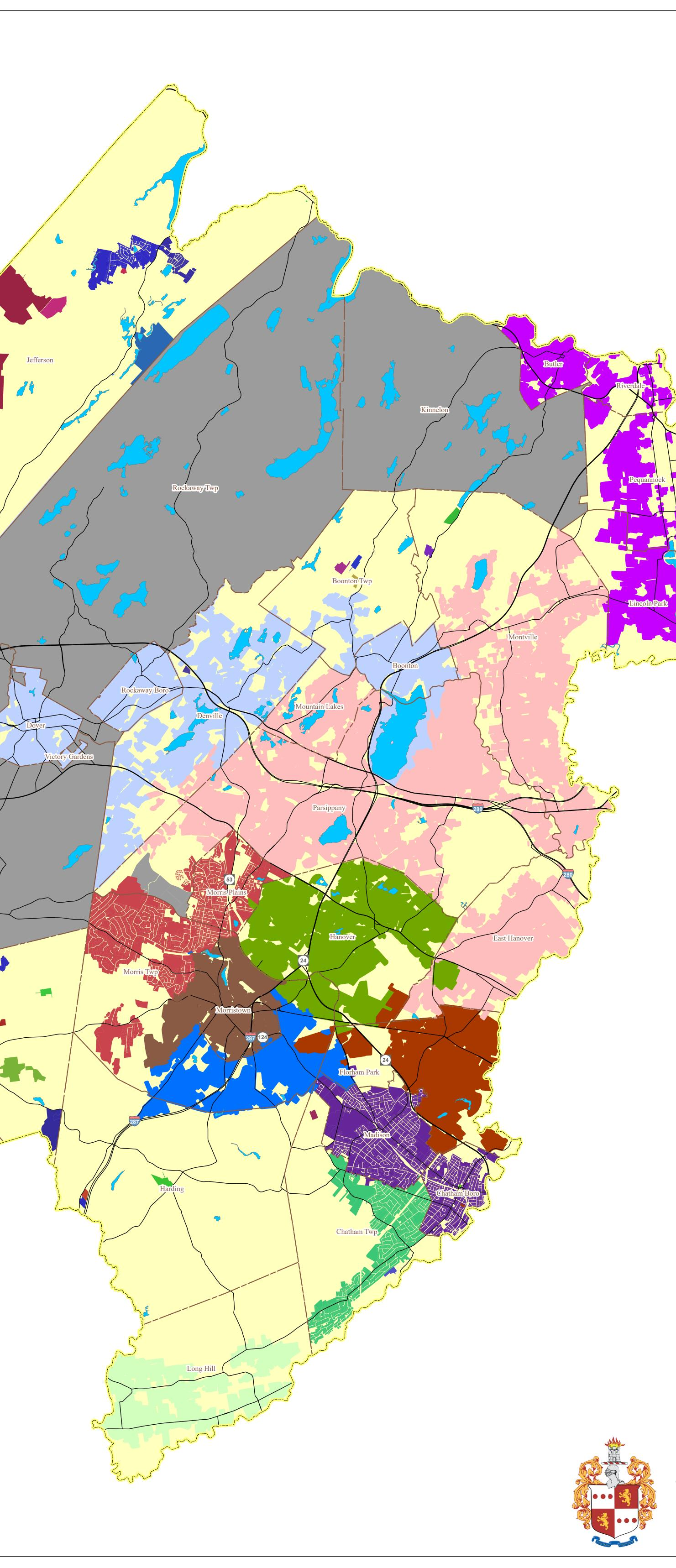
Non Sewer Service Area Major Roads (County, State, Federal)

> Multi-Use Building Musconetcong STP New Orleans Steak House Oak Mobile Home Park Oakwood Village STP Olympus Gym Parsippany-Troy Hills SA Pathmark Supermarket Prudent Publishing RFL Electronics Inc Rockaway Valley Regional SA Roxiticus Country Club

Mount Olive Villages Sewer Company Samsung/Philips Accessories San-Bar Mobile Home Park Sandy Point Mobile Home Park Schooley's Mountain Seneca Garden Apartments Sisters of Christian Charity/Mallinekodt Convent Sonny's Restaurant & 8 Apts St. Huberts Animal Welfare Center Swim & Sport Club Inc. Two Bridges SA United Water Mid-Atlantic (Arlington Hills) STP Wendy's Restaurant White Rock Lake STP Willow Lake Day Camp Woodland Lake Inc. Woodland STP Wyndham Pointe

Chester Twp

181



# Map 3 : Wastewater Service Area Map for Morris County

Amending the Following Areawide Water Quality Management Plans: Northeast, Upper Delaware, Upper Raritan, Sussex County

18,900

1 inch = 5,000 Feet

6,300

12,600

Date Adopted:

\_\_\_\_\_l Feet 25,200



#### Legend Wastewater Management Planning Area County Boundary Municipal Boundaries ——— Major Roads (County, State, Federal) Highlands Conforming Towns Lakes/Waterbodies • New Jersey Surface Water Discharges Outfalls Non Sewer Service Areas Highlands Land Use Capability Zones Conservation Environmentally Constrained Subzone Conservation Zone Existing Community Environmentally Constrained Subzone Existing Community Zone Lake Community Subzone

Protection Zone

Wildlife Management Area

Assigned SSAs		
Future Sewer Service Areas (co		
	Adventure Holdings LLC	
	Almetek Industries Inc	
	Arthur Stanlick School	
	Berkshire Valley Golf Course	
	Casa Bianca Restaurant	
	Chatham Hill STP Park Central TP	
	Cinders Restaurant	
	Country Oaks	
	Courtyard by Marriot	
	Croatian Cultural Club	
	Day Top Village	
	Ellen T Briggs School	
	Flanders Day Camp	
	Flanders Valley Business Park	

## ont.) Flanders Valley Golf Course Green Valley Shopping Center Hacklebarney State Park Harding Office Plaza Harding Twp School Highlander View Apartments Jefferson Gardens Jefferson Hills Garden Apts Jefferson House Restaurant Jefferson Village Square Jefferson Village WTP Jockey Hollow Camp Jockey Hollow Office Complex

Johanson Maufacturing Corp Lakeland Plaza Lakeside Shopping Center Lewis Morris County Park Mahlon Dickerson Reservation Marotta Controls Inc McDonalds Mendham East STP Mendham Golf and Tennis Club Mendham Twp Board Of Education Elementary School Rockaway Valley Aerodrome Jefferson Twp High Middle School Mendham Twp Board Of Education Middle School Morris Chase New Orleans Steak House Oak Mobile Home Park Oakwood Village STP

### Unassigned SSA

Future Sewer Service Areas (cont.) Unassigned SSA (Mine Hill)

### Data Sources:

<u>Morris County</u>

- Wastewater Management Planning Area - Lakes/Waterbodies

- Municipal Boundaries/Highlands Conforming Towns - Non Sewer Service Area \*\*
- \*\* Data contains municipal input and quality control

<u>Highlands Council</u> - Land Use Capability Zones

NJ Department of Environmental Protection

- NJ Surface Water Discharges Outfalls - Future Sewer Service Areas (Assigned & Unassigned)

### Notes

The Municipal Chapters of the Morris County Wastewater Management Plan for those municipalities identified as Highlands Conforming Towns on this map are being developed through the Highlands Council's Plan Conformance process cooperatively between the Highlands Council and the municipality. These Municipal Chapters will be submitted separately as amendments to the Morris County Wastewater Management Plan when completed and so are not addressed herein.

Please refer to individual municipal maps for additional information.

### Assigned SSAs

Long Hill Township STP

Future Sewer Service Areas Ajax Terrace WPCP Morris Butterworth STP Chatham Township WPCP 1 Clover Hill Florham Park Sewer Utility STP Greystone Park Pysch Hospital STP Hackettstown SSA Hanover SA WWTP Hercules Company WPCP

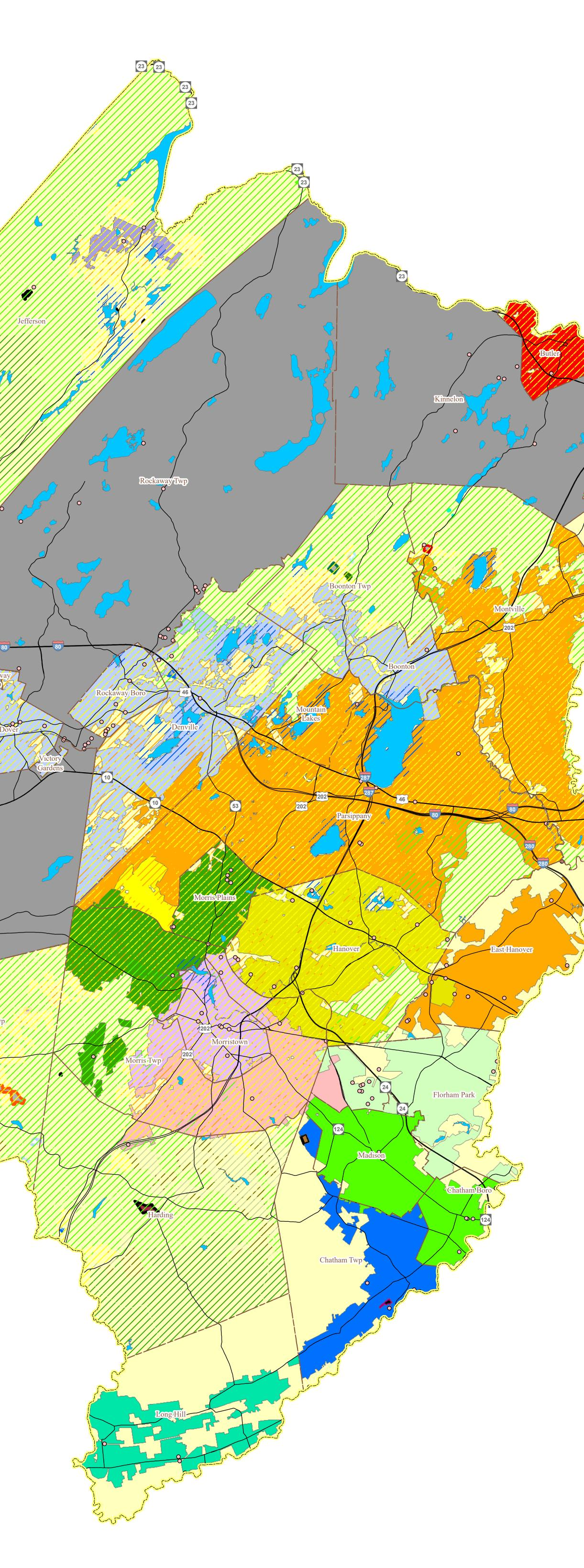
Mendham Borough STP Molitor WPCF Madison Chatham Joint Meeting STP Morris Woodland STP Morristown STP Mount Olive Villages Sewer Company Musconetcong STP Parsippany Troy Hills WTP Rockaway Valley Regional SA Schooley s Mountain WTP Two Bridges SA United Water Mid Atlantic Arlington Hills STP Long Valley Village Wastewater Treatment White Rock Lake STP

Olympus Gym F Sandy Point Mobile Home Park

Passaic River Park Pathmark Supermarket Pompton Queen Diner Proposed Quik Check Rt 15 Prudent Publishing Quality Inn Ledgewood RFL Electronics Inc RLM Development Corp Roxiticus Country club Roysons Corporation Samsung Philips Accessories Wyndham Pointe San Bar Mobile Home Park



Seneca Garden Apartments Sherwood Village Sisters of Christian Charity Sonny s Restaurant and 8 Apts Spa 23 and Racquet Club St Huberts Animal Welfare Center St Luke Parish Swim and Sport Club Inc Viana Associates Inc Wendy s Restaurant Willow Lake Day Camp Woodland Lake Inc




#### Notes:

Surface waters that are designated Category One are listed in the Surface Water Quality Standards at N.J.A.C. 7:9B. The Department's "Surface Water Quality Standards" GIS data layer was utilized to determine these waters. The applicable 300 foot buffer has been applied to these waterways and removed from the proposed sewer service areas on the mapping. Lesser width buffers have not been graphically removed from the sewer service area but are not proposed for sewer service. Jurisdictional determinations by the Department will be utilized to determine the extent of the sewer service area on individual lots.

Pre-existing grant conditions and requirements (from Federal and State grants or loans for sewerage facilities) which provide for restriction of sewer service to environmentally sensitive areas, are unaffected by adoption of this document and compliance is required.

Development in areas mapped as environmentally sensitive features may be subject to special restrictions under Federal or State statutes or rules. Interested persons should check with the Department for the latest information. Depiction of environmental features shall be for general information purposes only, and shall not be construed to define the legal



# Map 5B : Environmental Features -Natural Resources Map for Morris County

Amending the Following Areawide Water Quality Management Plans: Northeast, Upper Delaware, Upper Raritan, Sussex County

6,300

12,600 18,900

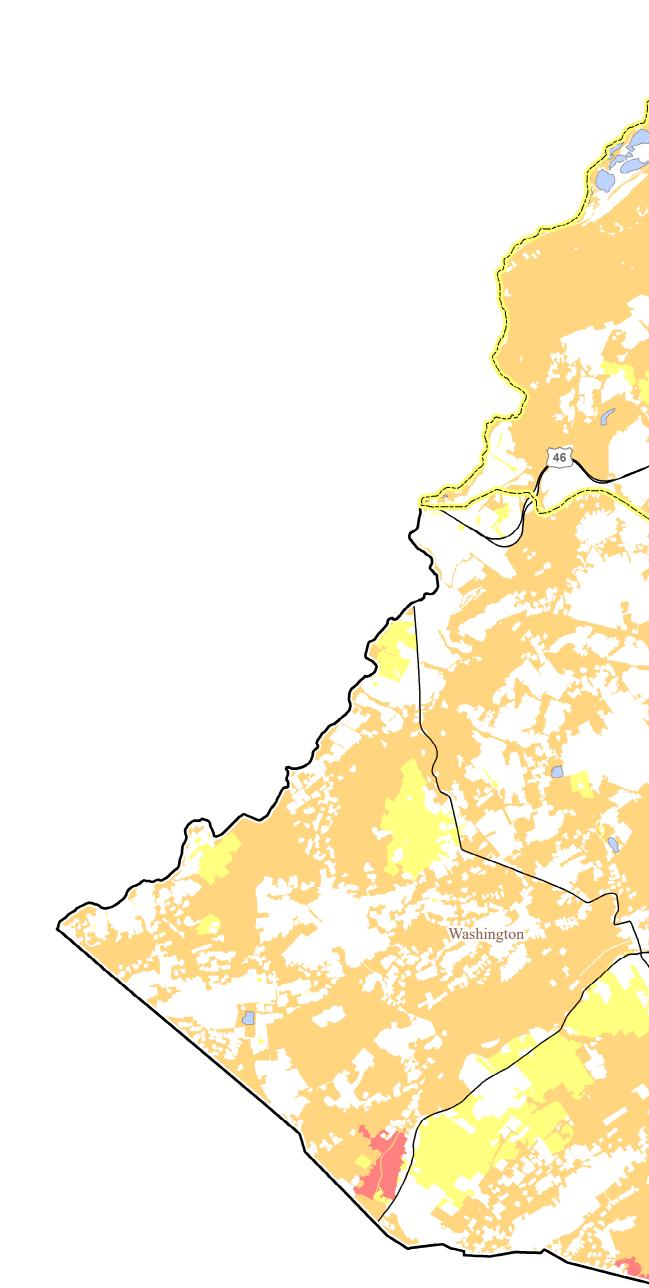
Date Adopted:

\_\_\_\_\_Feet 25,200



Legend		
<u> </u>	/astewater Management Planr	
C	ounty Boundary	
	Iunicipal Boundaries	
N	lajor Roads (County, State, Fe	
L	akes/Waterbodies	
N	atural Heritage Priority Sites	
NJDEP Landscape Data		
R	ank 3 - State Threatened	
R	ank 4 - State Endangered	
R	ank 5 - Federal Listed	

1 inch = 5,000 Feet



Data Sources: Morris County

Mastowator Man

- Wastewater Management Planning Area - Lakes/Waterbodies - Municipal Boundaries - Major Roads (County, State, Federal)

NJ Department of Environmental Protection
- NJDEP Landscape Data - Version 3.3
- Natural Heritage Priority Sites

Notes:

The Municipal Chapters of the Morris County Wastewater Management Plan for those municipalities identified as Highlands Conforming Towns on this map are being developed through the Highlands Council's Plan Conformance process cooperatively between the Highlands Council and the municipality. These Municipal Chapters will be submitted separately as amendments to the Morris County Wastewater Management Plan when completed and so are not addressed herein.

Please refer to individual municipal maps for additional information.

# nning Area

ederal)

