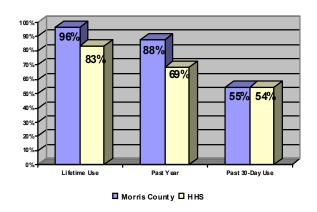
2010 MORRIS COUNTY INTOXICATED DRIVING RESOURCE CENTER STATISTICAL QUICK SHEET

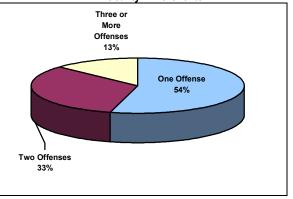
Data were collected on 695 clients in 2010 who went through the Morris County Intoxicated Driver Resource Center program or were monitored by the Morris County IDRC. The following tables and graphs give demographic information about these clients. Clients' reported alcohol and other drug use characteristics are also described. Information was gathered from a mandatory self-administered questionnaire given during the IDRC classes and the counselors' screening/evaluation scoring forms.

	N	%
Gender		
Male	504	72.5
Female	191	27.5
Age		
<21 (16-20)	46	8.4
21-24	83	15.1
25-34	154	28.0
35-49	175	31.8
50 and Over	92	16.7
Race/Ethnicity		
White (non-Hispanic)	414	78.4
Black (non-Hispanic)	15	2.8
Hispanic	76	14.4
Other	23	4.4
Education		
Less than High School	31	5.8
High School Graduate	131	24.7
Some College	197	37.1
College Graduate or Higher	172	32.4
Marital Status		
Single	310	56.9
Married	80	14.7
Divorced/Separated/Other	155	28.4
Household Income		
Under \$25,000	120	24.1
\$25,000-34,999	41	8.2
\$35,000-49,999	67	13.4
Over \$50,000	271	54.3
Employment Status		
Full-Time	270	52.2
Part-Time	57	11.0
Unemployed/Other	190	36.8

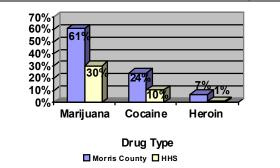
Alcohol Use by Morris County IDRC Clients Compared with 2009 NJ Household Survey



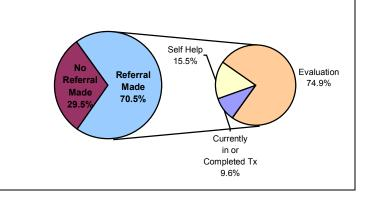




Lifetime Marijuana, Cocaine and Heroin Use by Morris County IDRC Clients Compared with 2009 NJ Household Survey







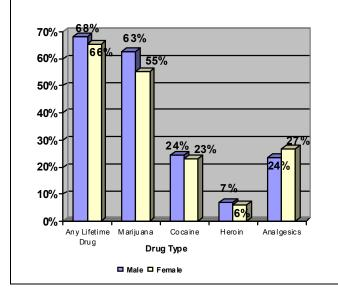
## Morris County IDRC Clients' Demographic Criteria by Referral, Lifetime Drug Use, Two or More Offenses, Tobacco Use and Screening Score Cutoff

## Clients' Treatment/Self-Help History by Screening Score and Referral Status

Treatment/Self-Help History	N	% Clients with Treatment or Self Help History who Scored 9 or more*	% Clients with Treatment or Self Help History who had Referral Made
AA in Lifetime	210	65.7	95.2
Currently in AA	109	69.7	98.2
NA Lifetime	71	80.3	91.6
Currently in NA	28	75.0	92.9
Treatment in Lifetime	151	68.2	94.7
Currently in Treatment	40	72.5	97.5

\*screening score cutoff

Morris County IDRC Clients' Lifetime Drug Use including	
Marijuana, Cocaine, Heroin & Analgesic Use, by Gender	



Screening Score Cuton					
	% Referral Made	% Lifetime Drug	% 2 or more Offenses	% Use Tobacco Products	% Screening Score Above Cutoff of 9
GENDER Male	71.8	68.4	49.4	54.2	42.7
Female	67.0	65.6	36.4	57.1	37.2
AGE <21	73.9	84.8	11.4	69.6	65.2
21-24	69.9	69.9	35.4	54.2	47.0
25-34	71.4	64.9	47.0	63.4	48.7
35-49	76.6	65.5	60.4	49.4	49.1
50 and Over	78.3	65.2	64.8	45.1	60.9
EDUCATION Less than high school	87.1	56.7	66.7	48.4	61.3
High school graduate	77.9	67.9	48.8	67.7	70.2
Some college	75.6	72.6	45.1	59.4	51.3
College graduate or higher	67.4	63.7	51.8	41.5	38.4
RACE/ETHNICITY White	75.9	74.4	52.2	56.9	53.4
Black	*	*	*	*	*
Hispanic	69.7	39.2	43.8	42.7	40.8
Other	*	*	*	*	*
EMPLOYMENT STATUS Employed Full-time	71.5	66.0	50.6	48.9	46.7
Employed part-time	73.7	61.4	42.9	54.4	57.9
Unemployed/other	78.4	71.6	52.2	62.1	57.9
INCOME Under \$25,000	80.0	74.2	50.0	65.8	63.3
\$25,000-34,999	80.5	39.0	60.0	57.5	39.0
\$35,000-49,999	82.1	64.2	63.6	56.7	49.3
\$50,000 +	67.5	71.1	44.3	48.9	48.3

\* Numbers in this category are too small to be meaningful

## Morris County IDRC Clients' Self-Reported Illicit Drug Use

	% Lifetime	% Past Year	% Past 30 days
Marijuana	60.6	20.2	4.5
Cocaine	24.1	4.7	0.5
Heroin	6.7	2.1	0.2
Analgesic	24.5	10.5	2.5
Hallucinogen	17.3	2.0	0.5
Club Drugs	12.8	3.2	0.2
Tranquilizer	11.4	2.3	0.9
Sedative	21.7	14.7	6.8
Stimulant	7.3	1.1	0.5
Inhalant	7.7	0.9	0.2
Methamphetamine	4.3	0.9	0.2
Anabolic Steroids	1.7	0.2	0.2

## 2010 Morris County IDRC Clients' City of Residence

Basking Ridge 1 0.1 1 0.8   Bedminster 1 0.1 0 0   Belmar 1 0.1 0 0   Bernardsville 1 0.1 0 0   Bonton 21 3.0 3 2.4   Bronx 1 0.1 0 0   Budd Lake 19 2.7 4 3.2   Butler 17 2.5 1 0.8   Califon 1 0.1 0 0   Carlatadt 1 0.1 0 0   Center Sandwich 1 0.1 0 0   Chatham 17 2.5 3 2.4   Chester 16 2.3 4 3.2   Dorer 36 5.2 10 7.9   East Hanover 15 2.2 1 0.8   East Stroudsburg 1 0.1 0 0   Florham Park<	Municipality	Number	Percent	Number Age 18-25	Percent
Bedminster 1 0.1 0 0   Belmar 1 0.1 0 0   Beonton 21 3.0 3 2.4   Bronx 1 0.1 0 0   Brokside 3 0.4 0 0   Butler 17 2.5 1 0.8   Califon 1 0.1 0 0   Carlstadt 1 0.1 0 0   Carlstadt 1 0.1 0 0   Chatham 17 2.5 3 2.4   Chester 16 2.3 4 3.2   Convent Station 2 0.3 0 0   Derville 17 2.5 5 3.9   Dover 36 5.2 10 7.9   East Stroudsburg 1 0.1 0 0   Green Pond 1 0.1 0 0   Green Pond 1	Basking Ridge	1	0.1		0.8
Bernardsville 1 0.1 0 0   Boonton 21 3.0 3 2.4   Bronx 1 0.1 0 0   Brookside 3 0.4 0 0   Budd Lake 19 2.7 4 3.2   Butler 17 2.5 1 0.8   Califon 1 0.1 0 0   Carlastadt 1 0.1 0 0   Cedar Knowls 6 0.9 0 0   Center Sandwich 1 0.1 0 0   Center Sandwich 2 0.3 0 0   Derver 36 5.2 10 7.9   East Hanover 15 2.2 1 0.8   East Stroudsburg 1 0.1 0 0   Green Village 1 0.1 0 0   Green Village 1 0.1 0 0 <td< td=""><td></td><td>1</td><td>0.1</td><td>0</td><td>0</td></td<>		1	0.1	0	0
Boonton 21 3.0 3 2.4   Bronx 1 0.1 0 0   Brockside 3 0.4 0 0   Budd Lake 19 2.7 4 3.2   Butler 17 2.5 1 0.8   Califon 1 0.1 0 0   Carlstadt 1 0.1 0 0   Carlstadt 1 0.1 0 0   Chatham 17 2.5 3 2.4   Chester 16 2.3 4 3.2   Convent Station 2 0.3 0 0   Dever 36 5.2 10 7.9   East Stroudsburg 1 0.1 0 0   Green Pond 1 0.1 0 0   Green Village 1 0.1 0 0   Hackensack 1 0.1 0 0   Kinnelson	Belmar	1	0.1	0	0
Bronx 1 0.1 0 0   Brookside 3 0.4 0 0   Butler 17 2.5 1 0.8   Califon 1 0.1 0 0   Caristadt 1 0.1 0 0   Chester 16 2.3 4 3.2   Convent Station 2 0.3 0 0   Denville 17 2.5 5 3.9   Dover 36 5.2 10 7.9   East Hanover 15 2.2 1 0.8   East Stroudsburg 1 0.1 0 0   Green Pond 1 0.1 0 0   Hackensack 1 0.1 0 0   Hackensack		1	0.1	0	0
Brookside 3 0.4 0 0   Budd Lake 19 2.7 4 3.2   Butler 17 2.5 1 0.8   Califon 1 0.1 0 0   Carlstadt 1 0.1 0 0   Cedar Knowls 6 0.9 0 0   Center Sandwich 1 0.1 0 0   Chester 16 2.3 4 3.2   Convent Station 2 0.3 0 0   Denville 17 2.5 5 3.9   Dover 36 5.2 10 7.9   East Hanover 15 2.2 1 0.8   East Stroudsburg 1 0.1 0 0   Green Pond 1 0.1 1 0.8   Green Pond 1 0.1 0 0   Hanover 1 0.1 0 0   Hacke	Boonton	21	3.0	3	2.4
Budd Lake 19 2.7 4 3.2   Butler 17 2.5 1 0.8   Califon 1 0.1 0 0   Carlstadt 1 0.1 0 0   Cedar Knowls 6 0.9 0 0   Center Sandwich 1 0.1 0 0   Chester 16 2.3 4 3.2   Convent Station 2 0.3 0 0   Denville 17 2.5 5 3.9   Dover 36 5.2 10 7.9   East Hanover 15 2.2 1 0.8   East Stroudsburg 1 0.1 0 0   Gillette 1 0.1 0 0   Green Pond 1 0.1 0 0   Green Village 1 1.1 0 0   Hanover 1 0.1 0 0   Hanov	Bronx	1	0.1	0	0
Budd Lake 19 2.7 4 3.2   Butler 17 2.5 1 0.8   Califon 1 0.1 0 0   Carlstadt 1 0.1 0 0   Cedar Knowls 6 0.9 0 0   Center Sandwich 1 0.1 0 0   Chester 16 2.3 4 3.2   Convent Station 2 0.3 0 0   Denville 17 2.5 5 3.9   Dover 36 5.2 10 7.9   East Hanover 15 2.2 1 0.8   East Stroudsburg 1 0.1 0 0   Green Pond 1 0.1 0 0   Green Pond 1 0.1 0 0   Green Pond 1 0.1 0 0   Hanover 1 0.1 0 0   Hanove	Brookside	3	0.4	0	0
Butler 17 2.5 1 0.8   Califon 1 0.1 0 0   Carlstadt 1 0.1 0 0   Carlstadt 1 0.1 0 0   Center Sandwich 1 0.1 0 0   Center Sandwich 1 0.1 0 0   Chester 16 2.3 4 3.2   Convent Station 2 0.3 0 0   Denville 17 2.5 5 3.9   Dover 36 5.2 10 7.9   East Stroudsburg 1 0.1 0 0   Flanders 17 2.5 4 3.2   Florham Park 14 2.0 0 0 0   Green Pond 1 0.1 0 0 0   Hackettstown 3 0.4 0 0 0   Hackettstown 3 0.4	Budd Lake	19		4	3.2
Califon 1 0.1 0 0   Carlstadt 1 0.1 0 0 0   Cedar Knowls 6 0.9 0 0 0   Center Sandwich 1 0.1 0 0 0   Chester 16 2.3 4 3.2 Convent Station 2 0.3 0 0   Denville 17 2.5 5 3.9 Dover 36 5.2 10 7.9   East Hanover 15 2.2 1 0.8 East Stroudsburg 1 0.1 0 0   Florham Park 14 2.0 <td< td=""><td>Butler</td><td>17</td><td>2.5</td><td>1</td><td>0.8</td></td<>	Butler	17	2.5	1	0.8
Cedar Knowls 6 0.9 0 0   Center Sandwich 1 0.1 0 0   Chatham 17 2.5 3 2.4   Chester 16 2.3 4 3.2   Convent Station 2 0.3 0 0   Denville 17 2.5 5 3.9   Dover 36 5.2 10 7.9   East Hanover 15 2.2 1 0.8   East Stroudsburg 1 0.1 0 0   Flanders 17 2.5 4 3.2   Florham Park 14 2.0 0 0   Green Pond 1 0.1 0 0   Hackensack 1 0.1 0 0   Hanover 1 0.1 0 0   Ironia 1 0.1 0 0   Kinnelon 12 1.7 1 0.8   Ki	Califon	1	0.1	0	0
Center Sandwich 1 0.1 0 0   Chatham 17 2.5 3 2.4   Chester 16 2.3 4 3.2   Convent Station 2 0.3 0 0   Denville 17 2.5 5 3.9   Dover 36 5.2 10 7.9   East Hanover 15 2.2 1 0.8   East Stroudsburg 1 0.1 0 0   Flanders 17 2.5 4 3.2   Florham Park 14 2.0 0 0   Green Pond 1 0.1 0 0   Green Village 1 0.1 0 0   Hackettstown 3 0.4 0 0   Hanover 1 0.1 0 0   Ironia 1 0.1 0 0   Kinnelon 12 1.7 1 0.8 <td< td=""><td>Carlstadt</td><td>1</td><td>0.1</td><td>0</td><td>0</td></td<>	Carlstadt	1	0.1	0	0
Center Sandwich 1 0.1 0 0   Chatham 17 2.5 3 2.4   Chester 16 2.3 4 3.2   Convent Station 2 0.3 0 0   Denville 17 2.5 5 3.9   Dover 36 5.2 10 7.9   East Hanover 15 2.2 1 0.8   East Stroudsburg 1 0.1 0 0   Flanders 17 2.5 4 3.2   Florham Park 14 2.0 0 0   Green Pond 1 0.1 0 0   Green Village 1 0.1 0 0   Hackensack 1 0.1 0 0   Hanover 1 0.1 0 0   Ironia 1 0.1 0 0   Kinnelon 12 1.7 1 0.8   K	Cedar Knowls	6	0.9	0	0
Convent Station 2 0.3 0 0   Denville 17 2.5 5 3.9   Dover 36 5.2 10 7.9   East Hanover 15 2.2 1 0.8   East Stroudsburg 1 0.1 0 0   Flanders 17 2.5 4 3.2   Florham Park 14 2.0 0 0   Gillette 1 0.1 0 0   Green Pond 1 0.1 0 0   Hackensack 1 0.1 0 0   Hackettstown 3 0.4 0 0   Hanover 1 0.1 0 0   Ironia 1 0.1 0 0   Kinnelon 12 1.7 1 0.8   Kinnelon 1 0.1 0 0   Lake Hiawatha 13 1.9 1 0.8   Laban		1	0.1	0	0
Convent Station 2 0.3 0 0   Denville 17 2.5 5 3.9   Dover 36 5.2 10 7.9   East Hanover 15 2.2 1 0.8   East Stroudsburg 1 0.1 0 0   Flanders 17 2.5 4 3.2   Florham Park 14 2.0 0 0   Green Pond 1 0.1 0 0   Green Village 1 0.1 0 0   Hackensack 1 0.1 0 0   Hanover 1 0.1 0 0   Hanover 1 0.1 0 0   Ironia 1 0.1 0 0   Kinnelon 12 1.7 1 0.8   Kinnelson 1 0.1 0 0   Lake Hopatcong 12 1.7 2 1.6   Lan	Chatham	17	2.5	3	2.4
Convent Station 2 0.3 0 0   Denville 17 2.5 5 3.9   Dover 36 5.2 10 7.9   East Hanover 15 2.2 1 0.8   East Stroudsburg 1 0.1 0 0   Flanders 17 2.5 4 3.2   Florham Park 14 2.0 0 0   Green Pond 1 0.1 0 0   Green Village 1 0.1 0 0   Hackensack 1 0.1 0 0   Hanover 1 0.1 0 0   Hanover 1 0.1 0 0   Ironia 1 0.1 0 0   Kinnelon 12 1.7 1 0.8   Kinnelson 1 0.1 0 0   Lake Hopatcong 12 1.7 2 1.6   Lan	Chester	16	2.3	4	3.2
Dover 36 5.2 10 7.9   East Hanover 15 2.2 1 0.8   East Stroudsburg 1 0.1 0 0   Flanders 17 2.5 4 3.2   Florham Park 14 2.0 0 0   Gillette 1 0.1 0 0   Green Pond 1 0.1 1 0.8   Green Village 1 0.1 0 0   Hackensack 1 0.1 0 0   Hanover 1 0.1 0 0   Hanover 1 0.1 0 0   Kinnelon 12 1.7 1 0.8   Kinnelson 1 0.1 0 0   Lake Hiawatha 13 1.9 1 0.8   Lake Hopatcong 12 1.7 2 1.6   Laidigewood 5 0.7 1 0.8	Convent Station	2	0.3	0	
Dover 36 5.2 10 7.9   East Hanover 15 2.2 1 0.8   East Stroudsburg 1 0.1 0 0   Flanders 17 2.5 4 3.2   Florham Park 14 2.0 0 0   Gillette 1 0.1 0 0   Green Pond 1 0.1 1 0.8   Green Village 1 0.1 0 0   Hackensack 1 0.1 0 0   Hanover 1 0.1 0 0   Hanover 1 0.1 0 0   Kinnelon 12 1.7 1 0.8   Kinnelson 1 0.1 0 0   Lake Hiawatha 13 1.9 1 0.8   Lake Hopatcong 12 1.7 2 1.6   Laidigewood 5 0.7 1 0.8			2.5		
East Hanover 15 2.2 1 0.8   East Stroudsburg 1 0.1 0 0   Flanders 17 2.5 4 3.2   Florham Park 14 2.0 0 0   Gillette 1 0.1 0 0   Green Pond 1 0.1 1 0.8   Green Village 1 0.1 0 0   Hackensack 1 0.1 0 0   Hanover 1 0.1 0 0   Kinnelon 12 1.7 1 0.8   Kinnelson 1 0.1 0 0   Lake Hiawatha 13 1.9 1 0.8   Lake Hopatcong 12 1.7 2 1.6   Linc	Dover	36	5.2		
East Stroudsburg 1 0.1 0 0   Flanders 17 2.5 4 3.2   Florham Park 14 2.0 0 0   Gillette 1 0.1 0 0   Green Pond 1 0.1 1 0.8   Green Village 1 0.1 0 0   Hackensack 1 0.1 0 0   Hanover 1 0.1 0 0   Hanover 1 0.1 0 0   Ironia 1 0.1 0 0   Kinnelon 12 1.7 1 0.8   Kinnelson 1 0.1 0 0   Lake Hiawatha 13 1.9 1 0.8   Lake Hopatcong 12 1.7 2 1.6   Landing 9 1.3 3 2.4   Lebanon 1 0.1 0 0   Long Branch			2.2	1	
Flanders 17 2.5 4 3.2   Florham Park 14 2.0 0 0   Gillette 1 0.1 0 0   Green Pond 1 0.1 1 0.8   Green Village 1 0.1 0 0   Hackensack 1 0.1 0 0   Hackettstown 3 0.4 0 0   Hanover 1 0.1 0 0   Hanover 1 0.1 0 0   Ironia 1 0.1 0 0   Kinnelon 12 1.7 1 0.8   Kinnelson 1 0.1 0 0   Lake Hiawatha 13 1.9 1 0.8   Lake Hopatcong 12 1.7 2 1.6   Landing 9 1.3 3 2.4   Lebanon 1 0.1 0 0   Long Branch <td></td> <td></td> <td></td> <td>0</td> <td></td>				0	
Florham Park 14 2.0 0 0   Gillette 1 0.1 0 0   Green Pond 1 0.1 1 0.8   Green Village 1 0.1 0 0   Hackensack 1 0.1 0 0   Hackettstown 3 0.4 0 0   Hanover 1 0.1 0 0   Hanover 1 0.1 0 0   Ironia 1 0.1 0 0   Kinnelon 12 1.7 1 0.8   Kinnelson 1 0.1 0 0   Lake Hiawatha 13 1.9 1 0.8   Lake Hopatcong 12 1.7 2 1.6   Landing 9 1.3 3 2.4   Lebanon 1 0.1 0 0   Long Branch 1 0.1 0 0   Long Valley <td>V</td> <td></td> <td></td> <td></td> <td></td>	V				
Gillette 1 0.1 0 0   Green Pond 1 0.1 1 0.8   Green Village 1 0.1 0 0   Hackensack 1 0.1 0 0   Hackettstown 3 0.4 0 0   Hanover 1 0.1 0 0   Ironia 1 0.1 0 0   Kinnelon 12 1.7 1 0.8   Kinnelson 1 0.1 0 0   Lake Hiawatha 13 1.9 1 0.8   Lake Hopatcong 12 1.7 2 1.6   Landing 9 1.3 3 2.4   Lebanon 1 0.1 0 0   Ledgewood 5 0.7 1 0.8   Lincoln Park 19 2.7 2 1.6   Livingston 1 0.1 0 0   Long Branc					
Green Pond 1 0.1 1 0.8   Green Village 1 0.1 0 0   Hackensack 1 0.1 0 0   Hackettstown 3 0.4 0 0   Hanover 1 0.1 0 0   Ironia 1 0.1 0 0   Ironia 1 0.1 0 0   Kinnelon 12 1.7 1 0.8   Kinnelson 1 0.1 0 0   Lake Hiawatha 13 1.9 1 0.8   Lake Hopatcong 12 1.7 2 1.6   Landing 9 1.3 3 2.4   Lebanon 1 0.1 0 0   Ledgewood 5 0.7 1 0.8   Lincoln Park 19 2.7 2 1.6   Livingston 1 0.1 0 0   Long Branch<					
Green Village 1 0.1 0 0   Hackensack 1 0.1 0 0   Hackettstown 3 0.4 0 0   Hanover 1 0.1 0 0   Ironia 1 0.1 0 0   Ironia 1 0.1 0 0   Kinnelon 12 1.7 1 0.8   Kinnelson 1 0.1 0 0   Lake Hiawatha 13 1.9 1 0.8   Lake Hopatcong 12 1.7 2 1.6   Landing 9 1.3 3 2.4   Lebanon 1 0.1 0 0   Ledgewood 5 0.7 1 0.8   Lincoln Park 19 2.7 2 1.6   Livingston 1 0.1 0 0   Long Valley 16 2.3 4 3.2   Madison <td></td> <td></td> <td></td> <td></td> <td>-</td>					-
Hackensack 1 0.1 0 0   Hackettstown 3 0.4 0 0   Hanover 1 0.1 0 0   Ironia 1 0.1 0 0   Ironia 1 0.1 0 0   Kenvill 6 0.9 0 0   Kinnelon 12 1.7 1 0.8   Kinnelson 1 0.1 0 0   Lake Hiawatha 13 1.9 1 0.8   Lake Hopatcong 12 1.7 2 1.6   Landing 9 1.3 3 2.4   Lebanon 1 0.1 0 0   Ledgewood 5 0.7 1 0.8   Lincoln Park 19 2.7 2 1.6   Livingston 1 0.1 0 0   Long Branch 1 0.1 1 0.8   Melilington		1			
Hackettstown 3 0.4 0 0   Hanover 1 0.1 0 0   Ironia 1 0.1 0 0   Kenvill 6 0.9 0 0   Kinnelon 12 1.7 1 0.8   Kinnelson 1 0.1 0 0   Lake Hiawatha 13 1.9 1 0.8   Lake Hopatcong 12 1.7 2 1.6   Landing 9 1.3 3 2.4   Lebanon 1 0.1 0 0   Ledgewood 5 0.7 1 0.8   Lincoln Park 19 2.7 2 1.6   Livingston 1 0.1 0 0   Long Branch 1 0.1 0 0   Long Valley 16 2.3 4 3.2   Madison 12 1.7 3 2.4   Matawan <td></td> <td>1</td> <td></td> <td></td> <td></td>		1			
Hanover10.100Ironia10.100Kenvill60.900Kinnelon121.710.8Kinnelson10.100Lake Hiawatha131.910.8Lake Hopatcong121.721.6Landing91.332.4Lebanon10.100Ledgewood50.710.8Lincoln Park192.721.6Livingston10.100Long Branch10.100Long Valley162.343.2Madison121.732.4Matawan10.110.8Millington20.300Montcliar20.300Montris Plains273.964.7Morris Township40.610.8		3			
Ironia 1 0.1 0 0   Kenvill 6 0.9 0 0   Kinnelon 12 1.7 1 0.8   Kinnelson 1 0.1 0 0   Lake Hiawatha 13 1.9 1 0.8   Lake Hopatcong 12 1.7 2 1.6   Landing 9 1.3 3 2.4   Lebanon 1 0.1 0 0   Ledgewood 5 0.7 1 0.8   Lincoln Park 19 2.7 2 1.6   Livingston 1 0.1 0 0   Long Branch 1 0.1 0 0   Long Valley 16 2.3 4 3.2   Madison 12 1.7 3 2.4   Matawan 1 0.1 1 0.8   Millington 2 0.3 0 0   Montcliar </td <td></td> <td></td> <td></td> <td></td> <td></td>					
Kenvill60.900Kinnelon121.710.8Kinnelson10.100Lake Hiawatha131.910.8Lake Hopatcong121.721.6Landing91.332.4Lebanon10.100Ledgewood50.710.8Lincoln Park192.721.6Livingston10.100Long Branch10.100Long Valley162.343.2Madison121.732.4Matawan10.110.8Millington20.300Montcliar20.300Montris Plains273.964.7Morris Township40.610.8		1			
Kinnelon 12 1.7 1 0.8   Kinnelson 1 0.1 0 0   Lake Hiawatha 13 1.9 1 0.8   Lake Hopatcong 12 1.7 2 1.6   Landing 9 1.3 3 2.4   Lebanon 1 0.1 0 0   Ledgewood 5 0.7 1 0.8   Lincoln Park 19 2.7 2 1.6   Livingston 1 0.1 0 0   Long Branch 1 0.1 0 0   Long Valley 16 2.3 4 3.2   Madison 12 1.7 3 2.4   Matawan 1 0.1 1 0.8   Millington 2 0.3 0 0   Mine Hill 5 0.7 1 0.8   Montcliar 2 0.3 0 0   Morr		6			
Kinnelson10.100Lake Hiawatha131.910.8Lake Hopatcong121.721.6Landing91.332.4Lebanon10.100Ledgewood50.710.8Lincoln Park192.721.6Livingston10.100Long Branch10.100Long Valley162.343.2Madison121.732.4Matawan10.110.8Millington20.300Montcliar20.300Montris Plains273.964.7Morris Township40.610.8					0.8
Lake Hiawatha 13 1.9 1 0.8   Lake Hopatcong 12 1.7 2 1.6   Landing 9 1.3 3 2.4   Lebanon 1 0.1 0 0   Ledgewood 5 0.7 1 0.8   Lincoln Park 19 2.7 2 1.6   Livingston 1 0.1 0 0   Long Branch 1 0.1 0 0   Long Valley 16 2.3 4 3.2   Madison 12 1.7 3 2.4   Matawan 1 0.1 1 0.8   Millington 2 0.3 0 0   Mine Hill 5 0.7 1 0.8   Montcliar 2 0.3 0 0   Morris Plains 27 3.9 6 4.7   Morris Township 4 0.6 1 0.8					
Lake Hopatcong 12 1.7 2 1.6   Landing 9 1.3 3 2.4   Lebanon 1 0.1 0 0   Ledgewood 5 0.7 1 0.8   Lincoln Park 19 2.7 2 1.6   Livingston 1 0.1 0 0   Long Branch 1 0.1 0 0   Long Valley 16 2.3 4 3.2   Madison 12 1.7 3 2.4   Matawan 1 0.1 1 0.8   Millington 2 0.3 0 0   Mine Hill 5 0.7 1 0.8   Montcliar 2 0.3 0 0   Morris Plains 27 3.9 6 4.7		13			0.8
Landing 9 1.3 3 2.4   Lebanon 1 0.1 0 0   Ledgewood 5 0.7 1 0.8   Lincoln Park 19 2.7 2 1.6   Livingston 1 0.1 0 0   Long Branch 1 0.1 0 0   Long Valley 16 2.3 4 3.2   Madison 12 1.7 3 2.4   Matawan 1 0.1 1 0.8   Mendham 7 1.0 1 0.8   Millington 2 0.3 0 0   Montcliar 2 0.3 0 0   Montris Plains 27 3.9 6 4.7   Morris Township 4 0.6 1 0.8					
Lebanon 1 0.1 0 0   Ledgewood 5 0.7 1 0.8   Lincoln Park 19 2.7 2 1.6   Livingston 1 0.1 0 0   Long Branch 1 0.1 0 0   Long Valley 16 2.3 4 3.2   Madison 12 1.7 3 2.4   Matawan 1 0.1 1 0.8   Mendham 7 1.0 1 0.8   Millington 2 0.3 0 0   Mine Hill 5 0.7 1 0.8   Montcliar 2 0.3 0 0   Morris Plains 27 3.9 6 4.7   Morris Township 4 0.6 1 0.8					
Ledgewood50.710.8Lincoln Park192.721.6Livingston10.100Long Branch10.100Long Valley162.343.2Madison121.732.4Matawan10.110.8Mendham71.010.8Millington20.300Mine Hill50.710.8Montcliar20.300Morris Plains273.964.7Morris Township40.610.8	V			0	
Lincoln Park192.721.6Livingston10.100Long Branch10.100Long Valley162.343.2Madison121.732.4Matawan10.110.8Mendham71.010.8Millington20.300Mine Hill50.710.8Montcliar20.300Morris Plains273.964.7Morris Township40.610.8				1	
Livingston10.100Long Branch10.100Long Valley162.343.2Madison121.732.4Matawan10.110.8Mendham71.010.8Millington20.300Mine Hill50.710.8Montcliar20.300Morris Plains273.964.7Morris Township40.610.8					
Long Branch10.100Long Valley162.343.2Madison121.732.4Matawan10.110.8Mendham71.010.8Millington20.300Mine Hill50.710.8Montcliar20.300Morris Plains273.964.7Morris Township40.610.8					
Long Valley162.343.2Madison121.732.4Matawan10.110.8Mendham71.010.8Millington20.300Mine Hill50.710.8Montcliar20.300Montville172.500Morris Plains273.964.7Morris Township40.610.8					
Madison 12 1.7 3 2.4   Matawan 1 0.1 1 0.8   Mendham 7 1.0 1 0.8   Millington 2 0.3 0 0   Mine Hill 5 0.7 1 0.8   Montcliar 2 0.3 0 0   Montris Plains 27 3.9 6 4.7   Morris Township 4 0.6 1 0.8		16			
Matawan 1 0.1 1 0.8   Mendham 7 1.0 1 0.8   Millington 2 0.3 0 0   Mine Hill 5 0.7 1 0.8   Montcliar 2 0.3 0 0   Montris Plains 27 3.9 6 4.7   Morris Township 4 0.6 1 0.8				3	
Mendham 7 1.0 1 0.8   Millington 2 0.3 0 0   Mine Hill 5 0.7 1 0.8   Montcliar 2 0.3 0 0   Montville 17 2.5 0 0   Morris Plains 27 3.9 6 4.7   Morris Township 4 0.6 1 0.8					
Millington 2 0.3 0 0   Mine Hill 5 0.7 1 0.8   Montcliar 2 0.3 0 0   Montville 17 2.5 0 0   Morris Plains 27 3.9 6 4.7   Morris Township 4 0.6 1 0.8					
Mine Hill 5 0.7 1 0.8   Montcliar 2 0.3 0 0   Montville 17 2.5 0 0   Morris Plains 27 3.9 6 4.7   Morris Township 4 0.6 1 0.8					
Montcliar 2 0.3 0 0   Montville 17 2.5 0 0   Morris Plains 27 3.9 6 4.7   Morris Township 4 0.6 1 0.8		5			
Montville 17 2.5 0 0   Morris Plains 27 3.9 6 4.7   Morris Township 4 0.6 1 0.8					
Morris Plains 27 3.9 6 4.7   Morris Township 4 0.6 1 0.8					
Morris Township 4 0.6 1 0.8					
V	Morristown	67	9.7	7	5.5
Mount Arlington 9 1.3 1 0.8					
Mount Tabor 1 0.1 0 0					

Municipality	Number	Percent	Number Age 18-25	Percent
Mountain Lakes	7	1.0	3	2.4
Neptune	1	0.1	0	0
Netcong	6	0.9	0	0
New Gardens	1	0.1	0	0
New Vernon	3	0.4	0	0
New York	2	0.3	0	0
Newark	2	0.3	0	0
Newton	1	0.1	0	0
Oak Ridge	4	0.6	1	0.8
Parlin	1	0.1	0	0
Parsippany	27	3.9	6	4.7
Passaic	1	0.1	0	0
Paterson	1	0.1	0	0
Pequannock	2	0.3	2	1.6
Pine Brook	6	0.9	3	2.4
Point Pleasant	1	0.1	1	0.8
Pompton Plains	12	1.7	3	2.4
Randolph	26	3.8	6	4.7
Red Bank	1	0.1	0	0
Riverdale	5	0.7	3	2.4
Rockaway	42	6.1	13	10.2
Somerset	2	0.3	0	0
Somerville	1	0.1	0	0
Saint Petersburg	1	0.1	0	0
Stirling	3	0.4	0	0
Stroudsburg	1	0.1	0	0
Succasunna	16	2.3	3	2.4
Summit	1	0.1	0	0
Totowa	1	0.1	1	0.8
Towaco	6	0.9	0	0
Verona	1	0.1	0	0
Victory Gardens	1	0.1	1	0.8
Wallington	1	0.1	0	0
Warren	2	0.3	0	0
Wayne	1	0.1	0	0
Westfield	1	0.1	0	0
Wharton	22	3.2	4	3.2
Whippany	12	1.7	5	3.9
Total	1882		127	