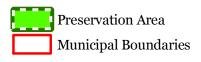
Figure 1: Preservation Area





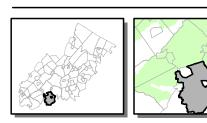




Figure 2: Land Use Capability Map Zones









Figure 3: HUC 14 Boundaries



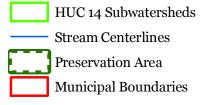
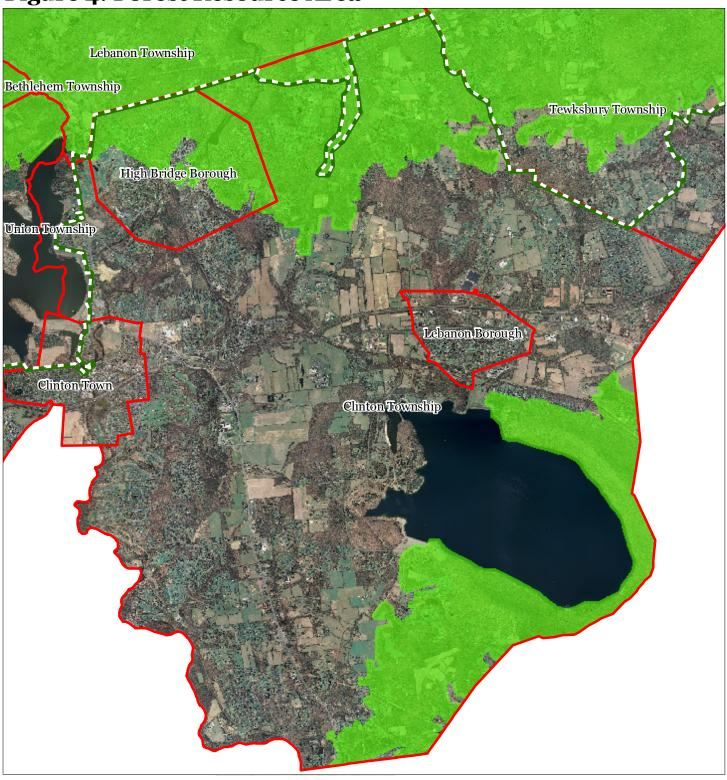




Figure 4: Forest Resource Area





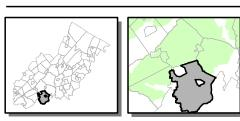




Figure 5: Total Forest Area

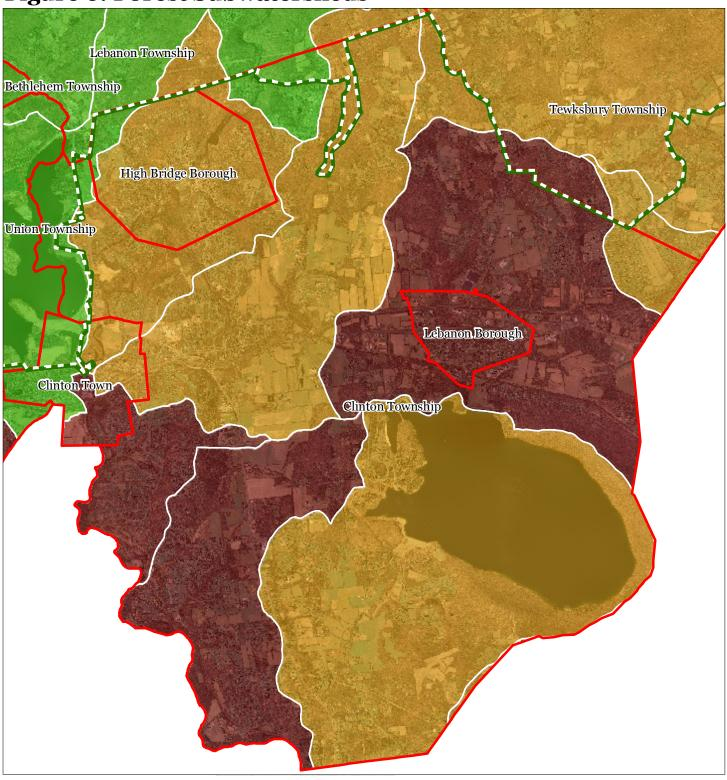


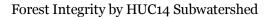






Figure 6: Forest Subwatersheds





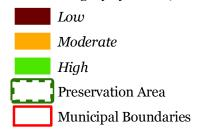






Figure 7: Highlands Open Waters

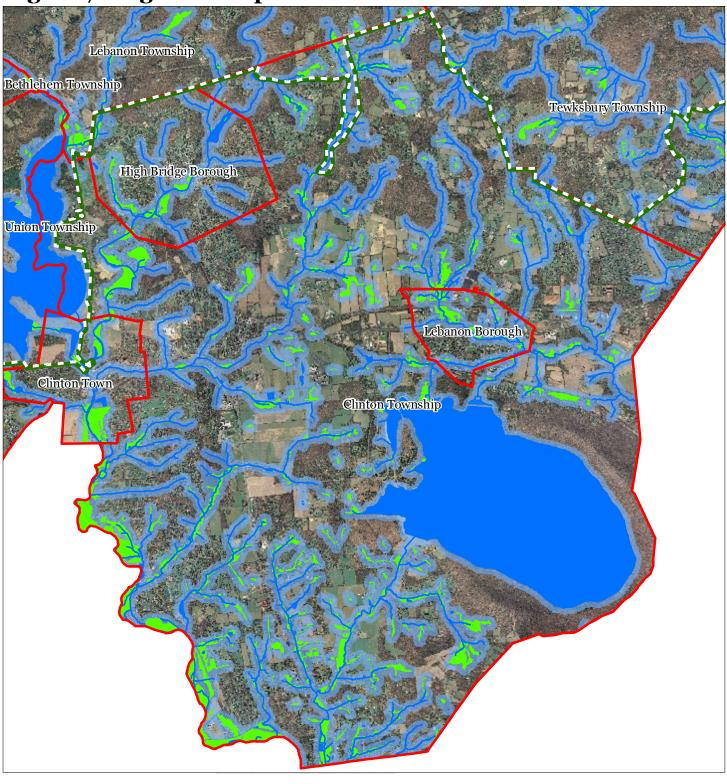








Figure 8: Highlands Riparian Areas

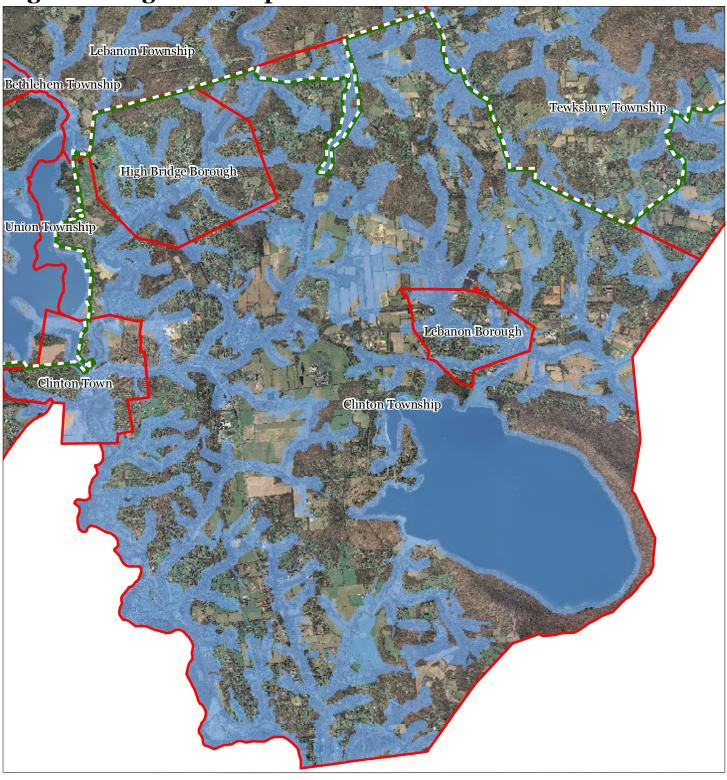
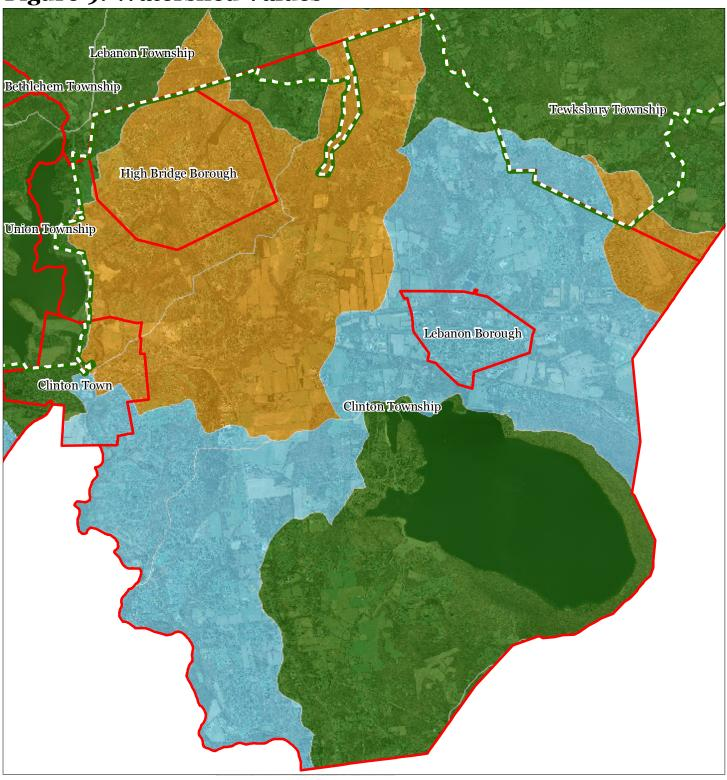








Figure 9: Watershed Values



Watershed Values by HUC14 Subwatershed

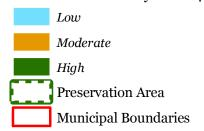
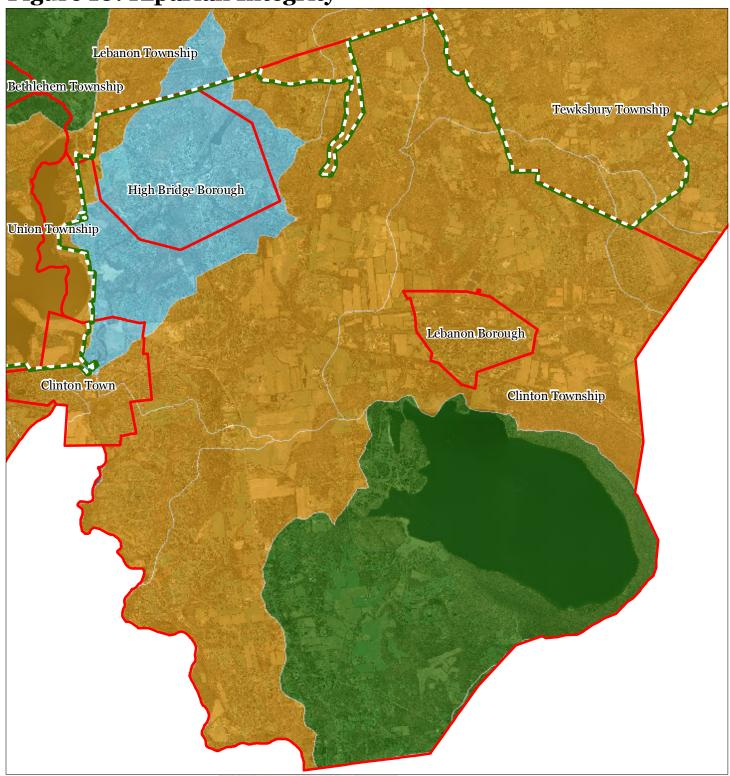






Figure 10: Riparian Integrity



Riparian Integrity by HUC14 Subwatershed







Figure 11: Steep Slopes Protection Areas

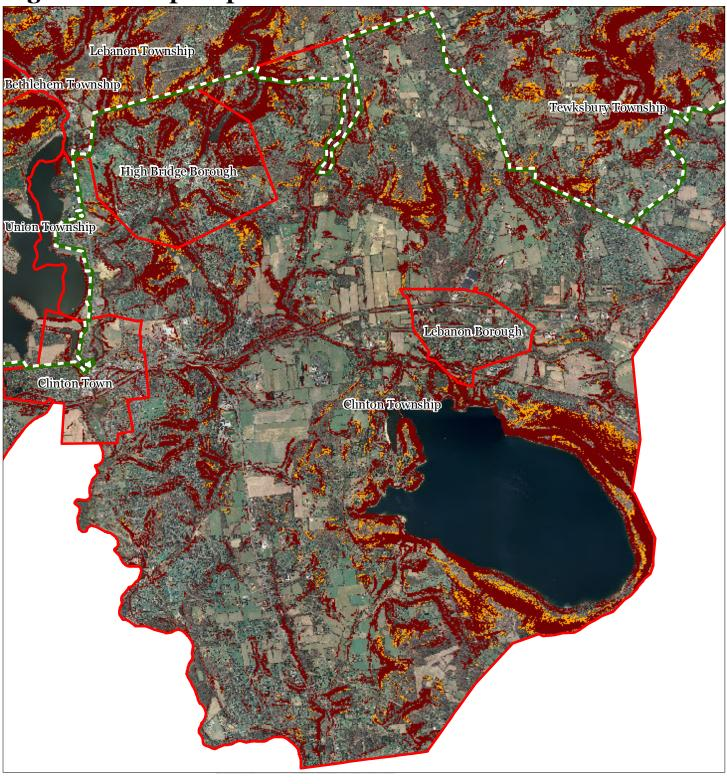








Figure 12: Critical Wildlife Habitat

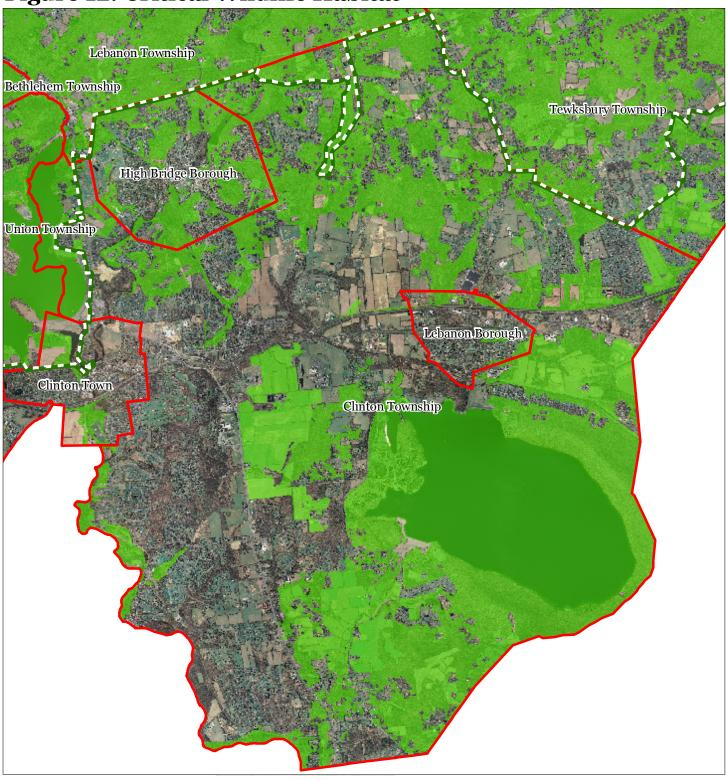
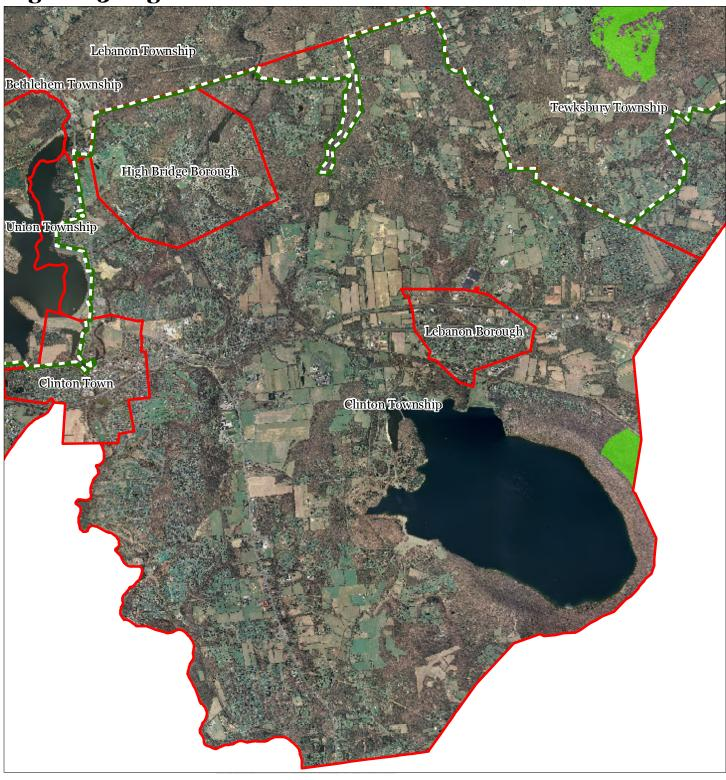








Figure 13: Significant Natural Areas



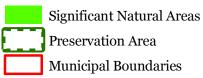
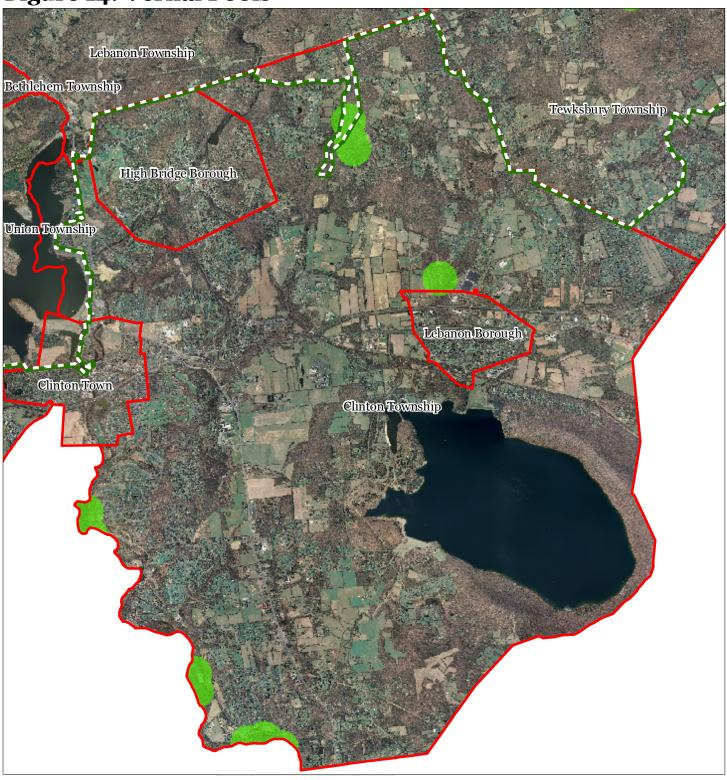






Figure 14: Vernal Pools



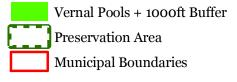








Figure 15: Preserved Lands

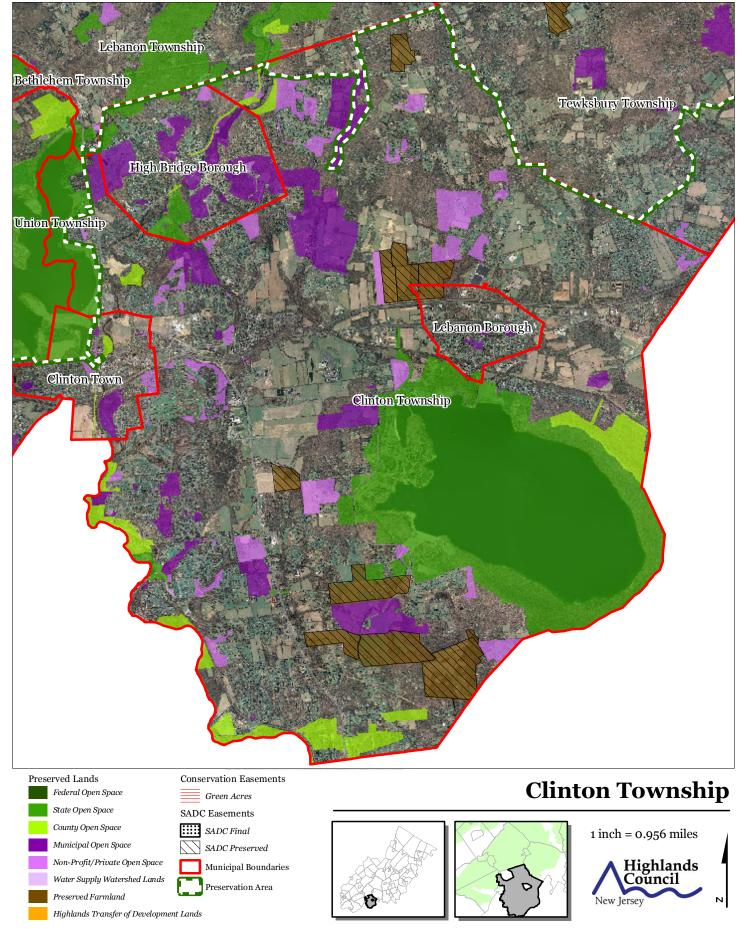
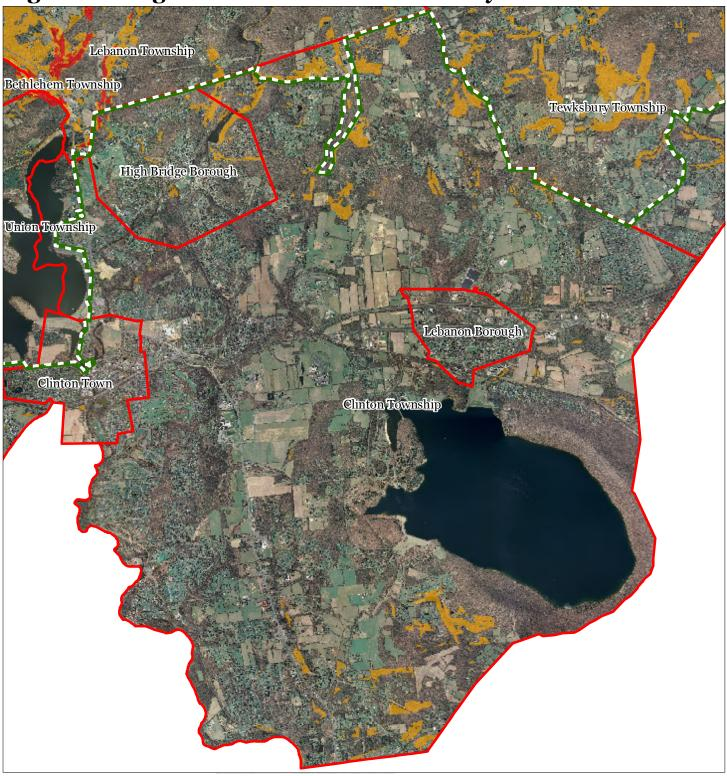


Figure 16: Highlands Conservation Priority Areas



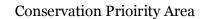


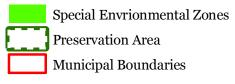


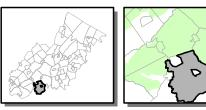




Figure 17: Highlands Special Environmental Zone







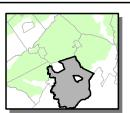
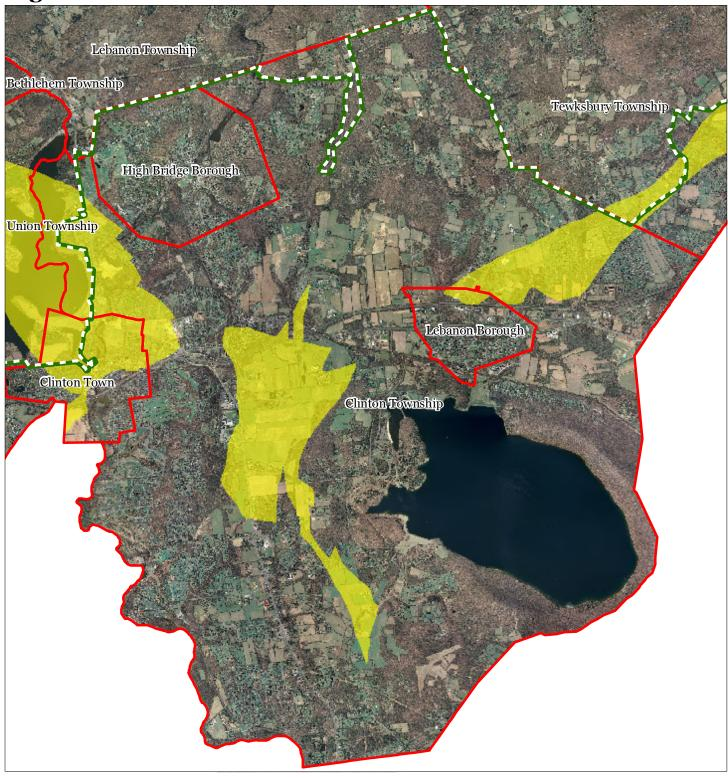




Figure 18: Carbonate Rock Areas



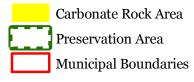






Figure 19: Lake Management Areas

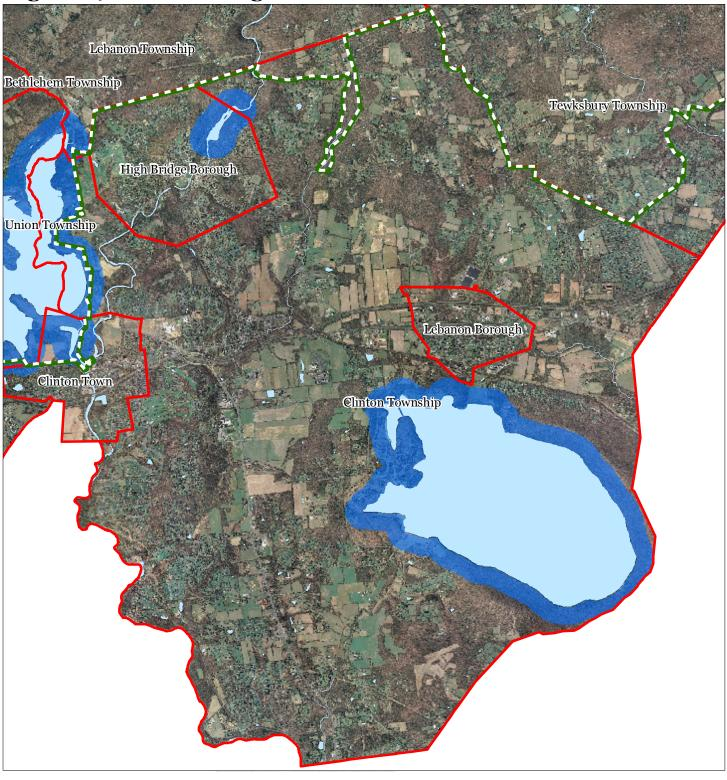
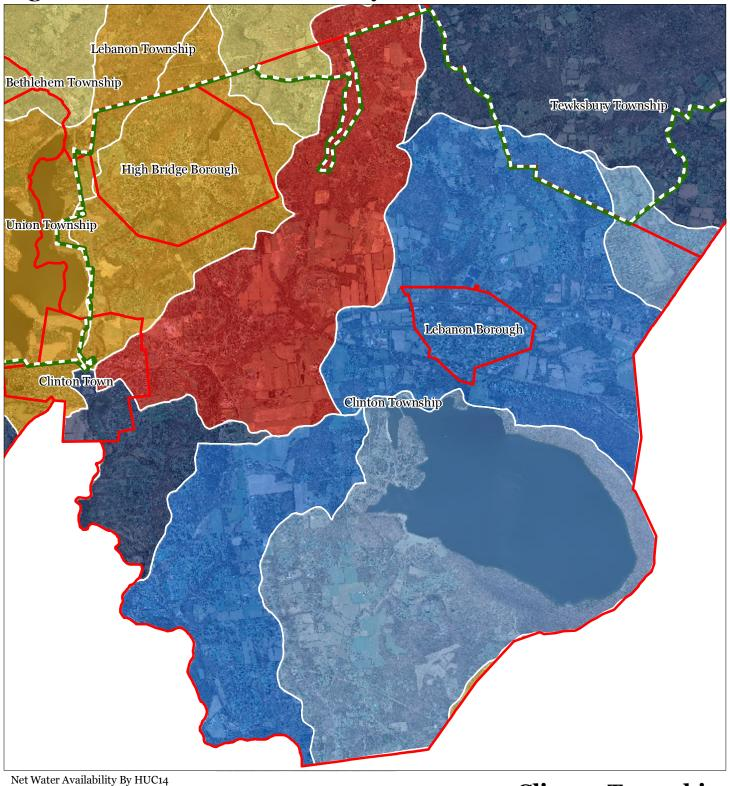








Figure 20: Net Water Availability



Million Gallons Per Day (MGD)

O.10 - 0.39

O.05 - 0.09

O.00 - 0.04

O.09 - 0.10

Municipal Boundaries

Tinch = 0.956 miles

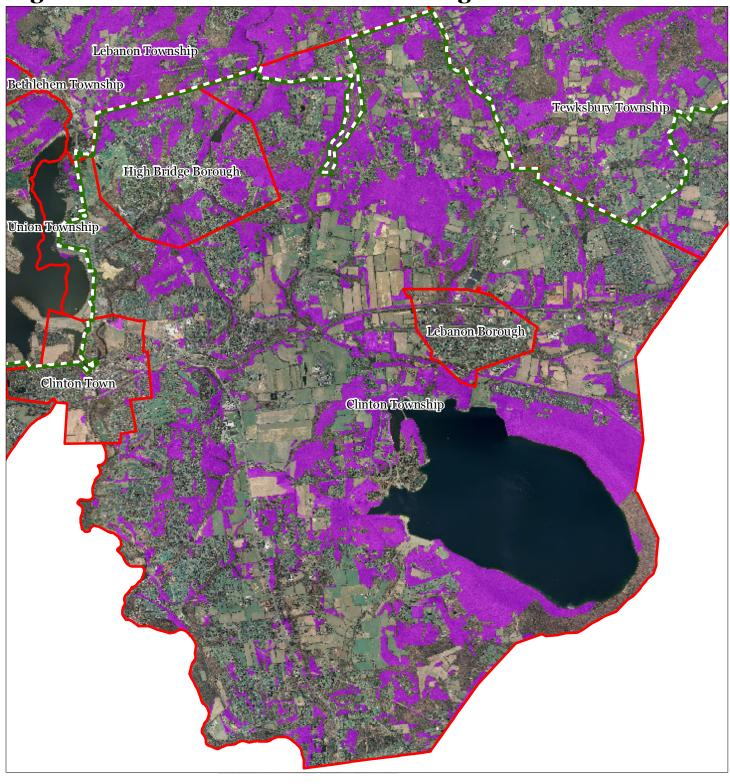
Highlands

Council

New Jersey

N

Figure 21: Prime Ground Water Recharge Areas



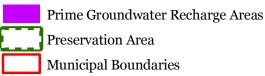
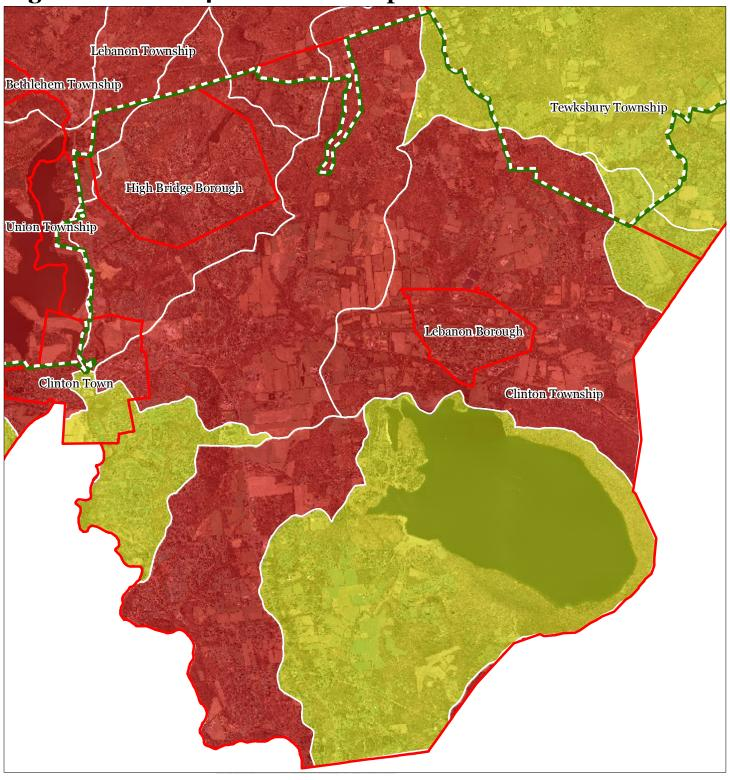






Figure 22: HUC 14s on NJDEP Impaired Waters List



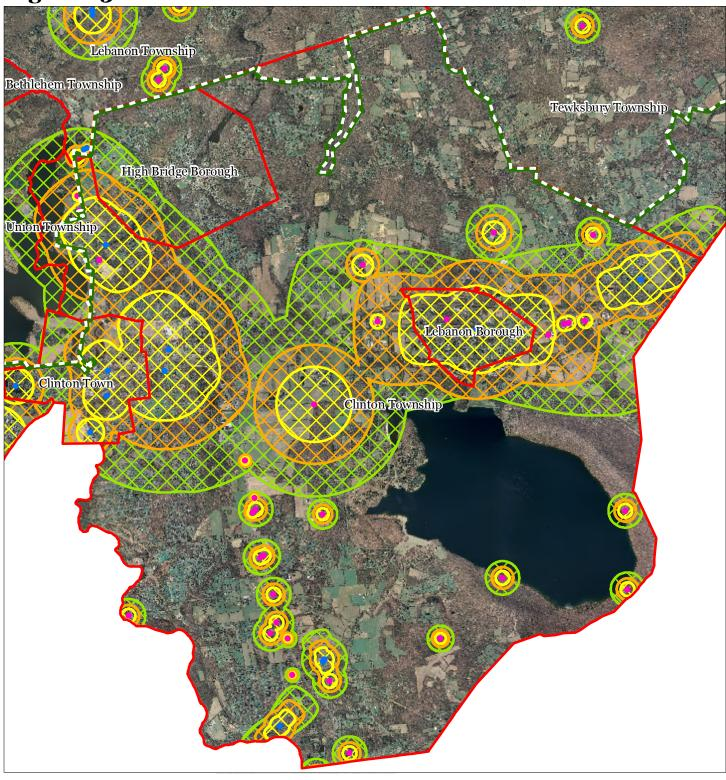
Impaired Waters Overall Assessment by HUC14 Subwatershed Non Impacted Insufficient Data Available Moderate Water Quality Impaired Preservation Area Municipal Boundaries







Figure 23: Wellhead Protection Areas



- Public Community Wells
- Public Non-Community Wells

Wellhead Protection Areas

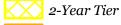




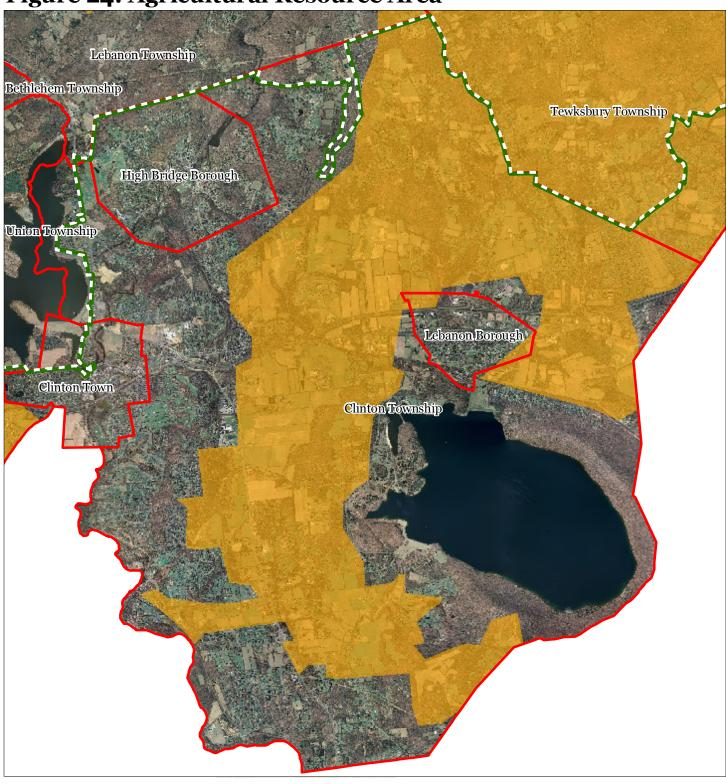


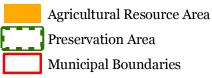






Figure 24: Agricultural Resource Area





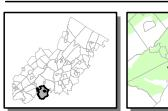
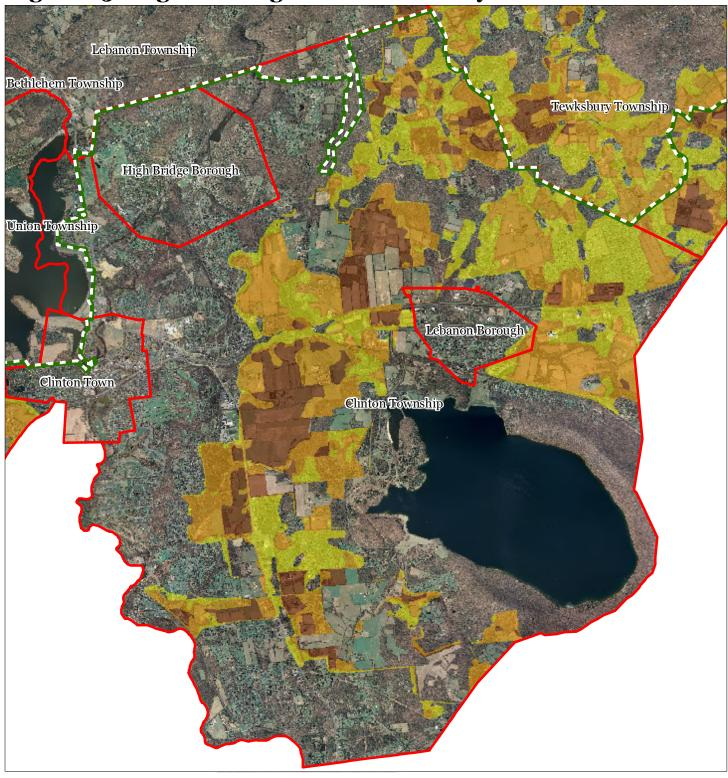






Figure 25: Highlands Agricultural Priority Area





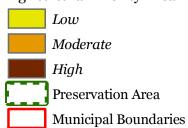






Figure 26: Preserved Farms, SADC Easements, All Agricultural Uses

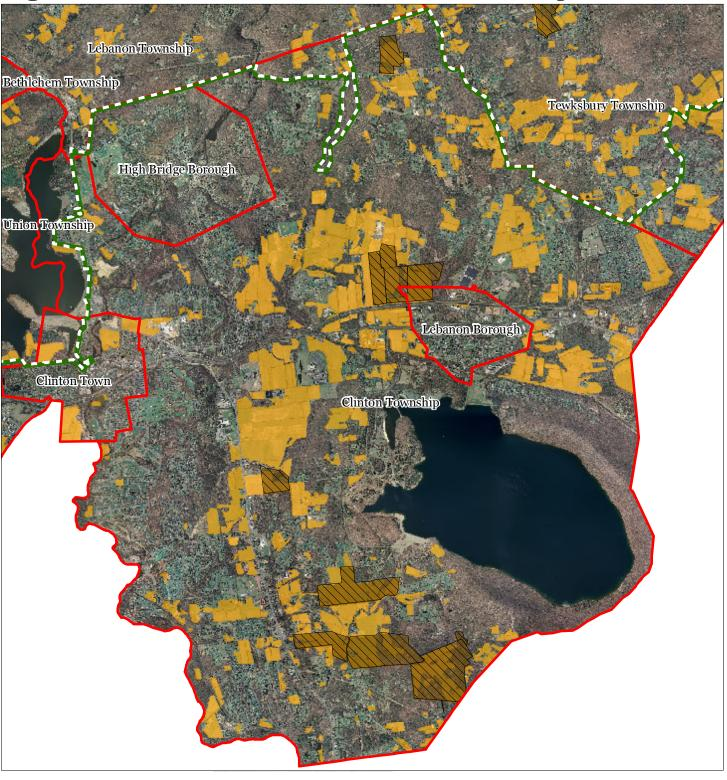
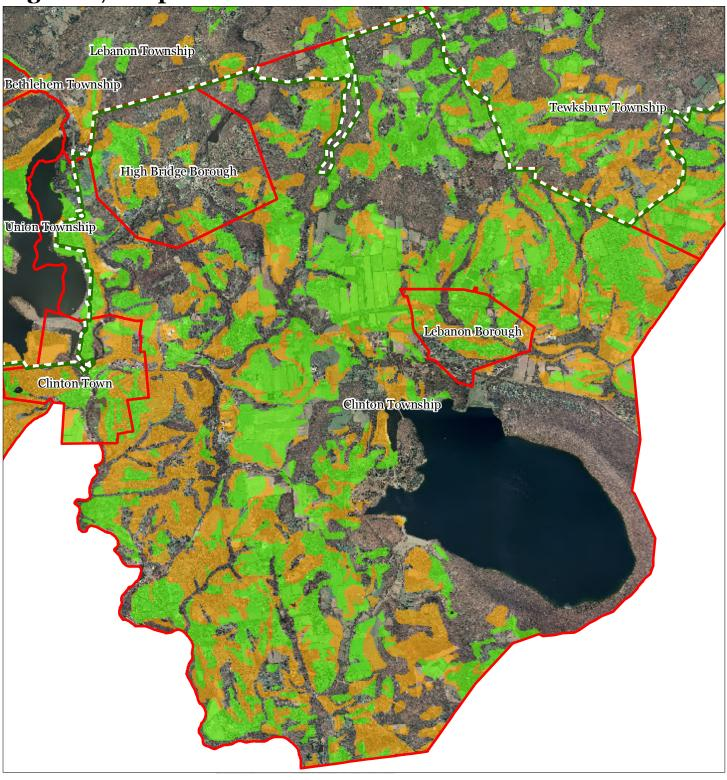






Figure 27: Important Farmland Soils



Important Farmland Soils Prime Farmland Farmland of Local Importance Farmland of Statewide Importance Farmland of Unique Importance Preservation Area Municipal Boundaries





Figure 28: Historic, Cultural, and Archaeological Resources Inventory

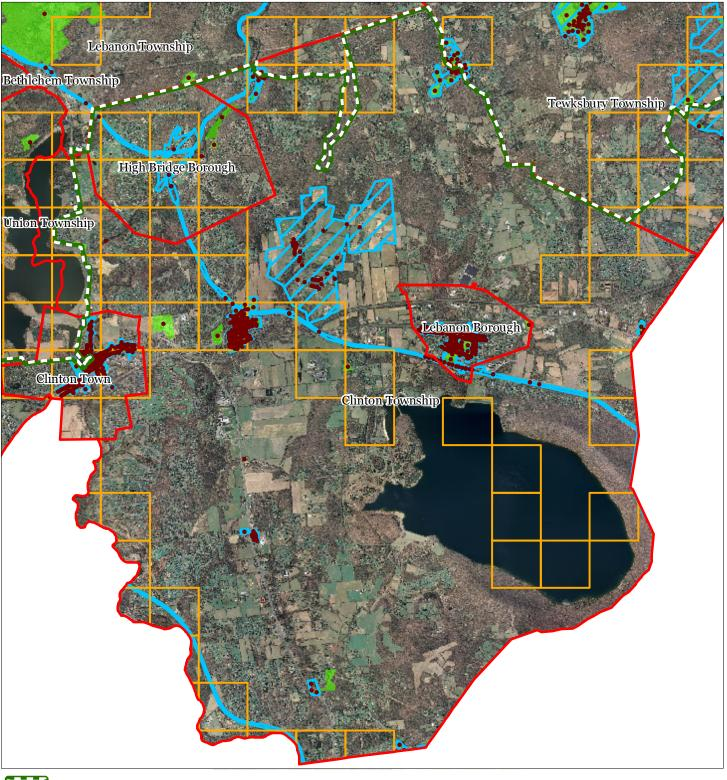
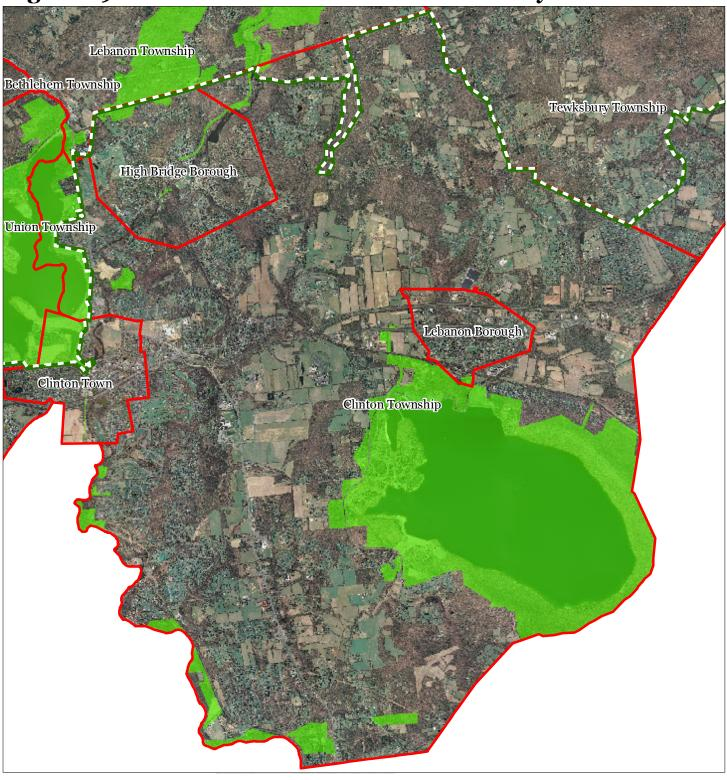








Figure 29: Baseline Scenic Resources Inventory



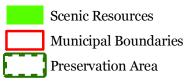
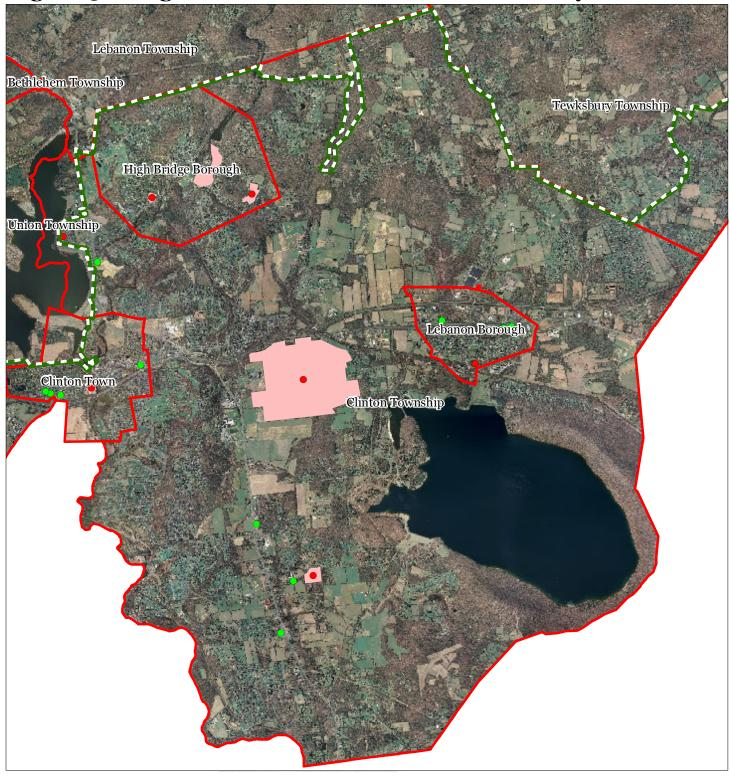




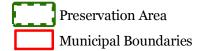


Figure 30: Highlands Contaminated Site Inventory



Highlands Contaminated Site Inventory

- Tier 1 Sites
- Tier 1 Sites (Polygons)
 - Tier 2 Sites





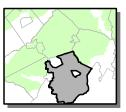
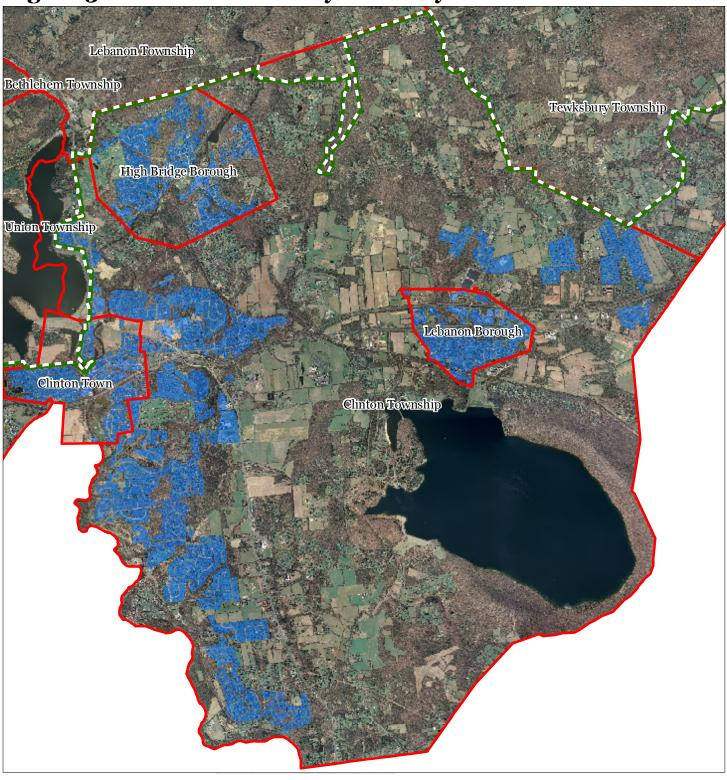




Figure 31: Public Community Water Systems



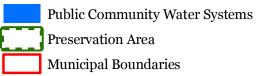
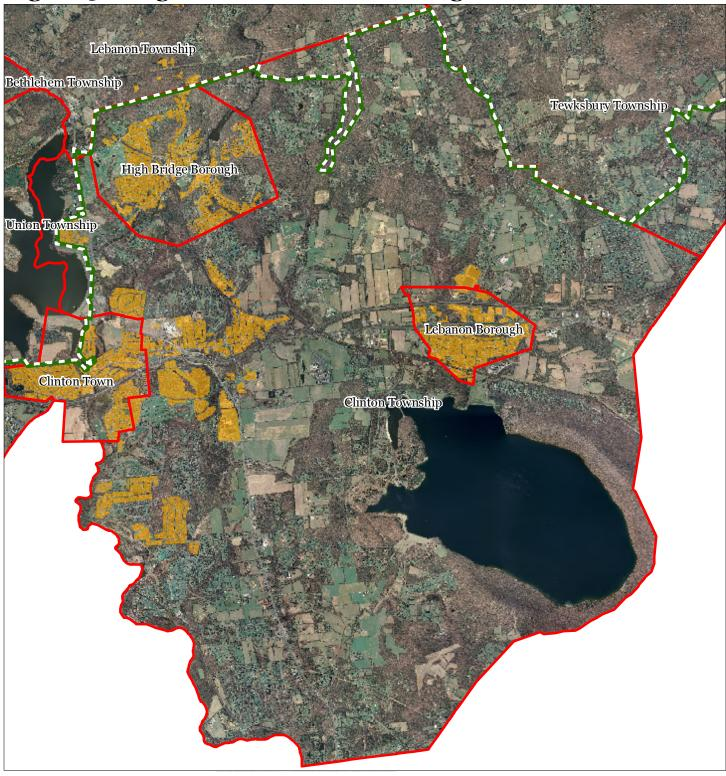






Figure 32: Highlands Domestic Sewerage Facilities



Highlands Domestic Sewerage Facilities

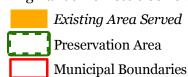
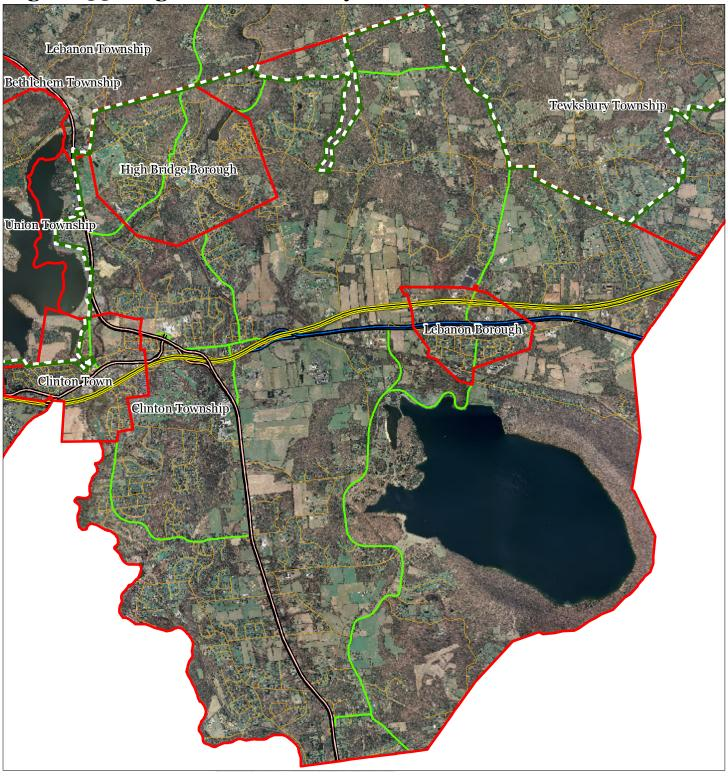






Figure 33: Highlands Roadway Network



Roadway Network

Interstate Highways

— U.S. Routes

----- State Routes

County Routes

Local Routes

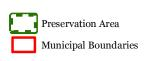








Figure 34: Highlands Transit Network

