Exhibit A: Land Use Capability Map Zones

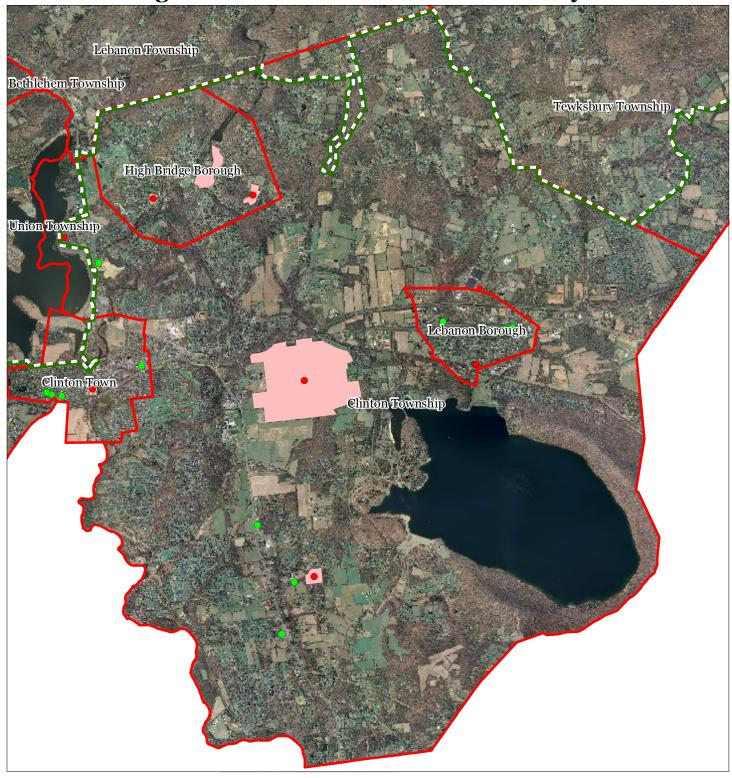


Regional Master Plan Overlay Zone Designation Zone Protection Lakes Greater Than 10 acres Conservation Preservation Area Existing Community Municipal Boundaries Sub-Zone Existing Community Environmentally Constrained Conservation Environmentally Constrained Lake Community Wildlife Management





Exhibit C: Highlands Contaminated Site Inventory



Highlands Contaminated Site Inventory

- Tier 1 Sites
- Tier 1 Sites (Polygons)
 - Tier 2 Sites

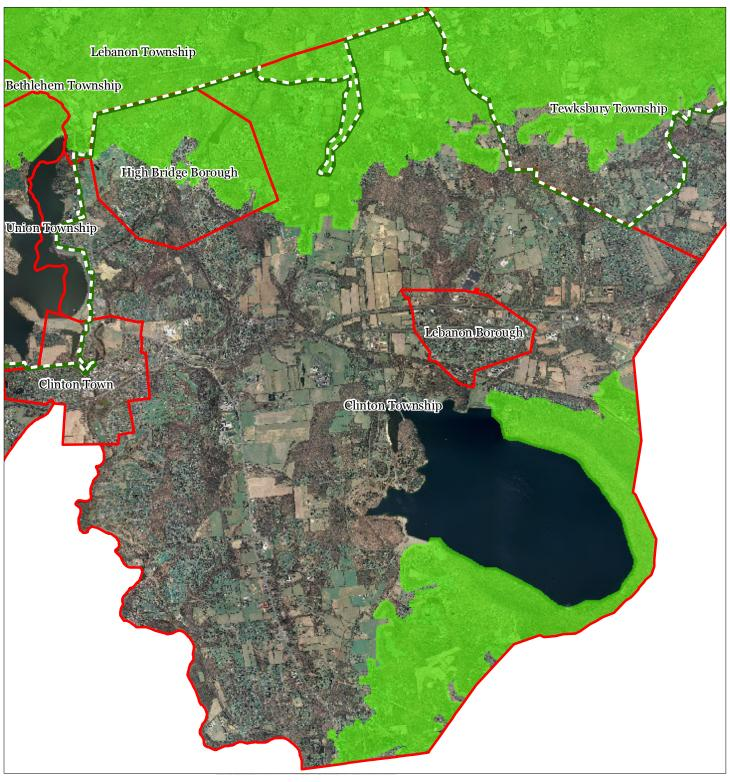








Exhibit E: Forest Resource Area



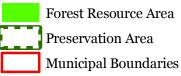






Exhibit F: Total Forest Area









Exhibit H: Highlands Open Waters

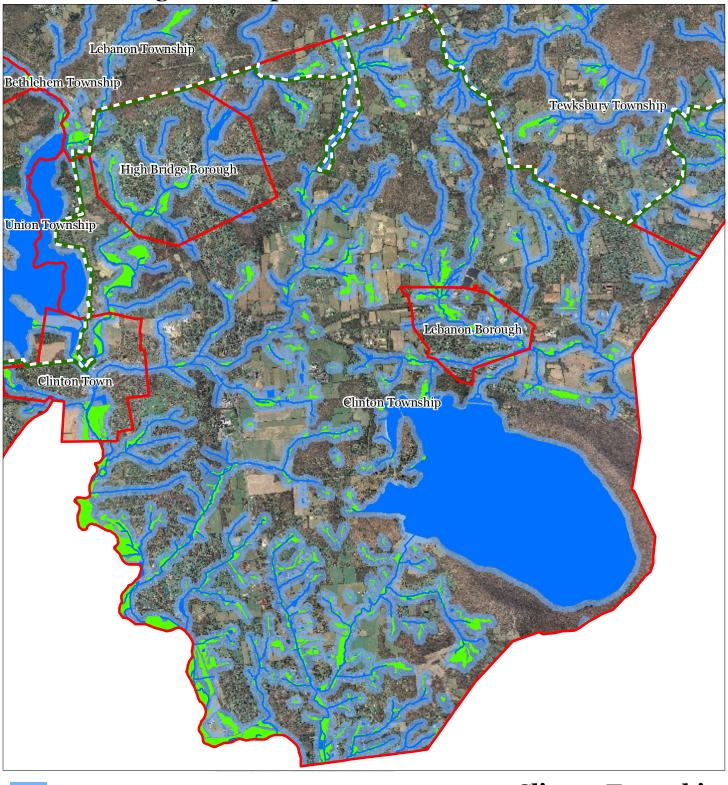
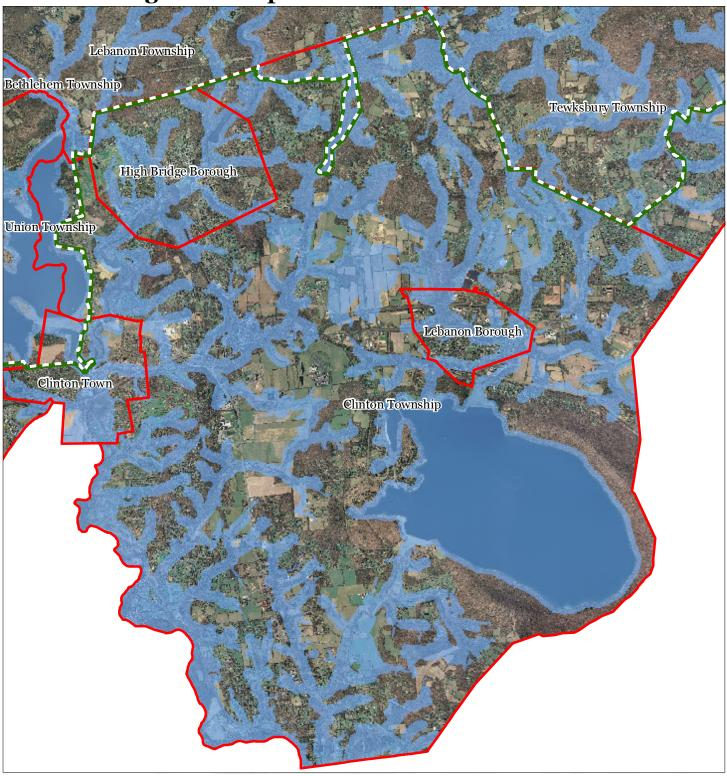








Exhibit I: Highlands Riparian Areas





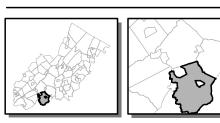




Exhibit L: Steep Slope Protection Areas

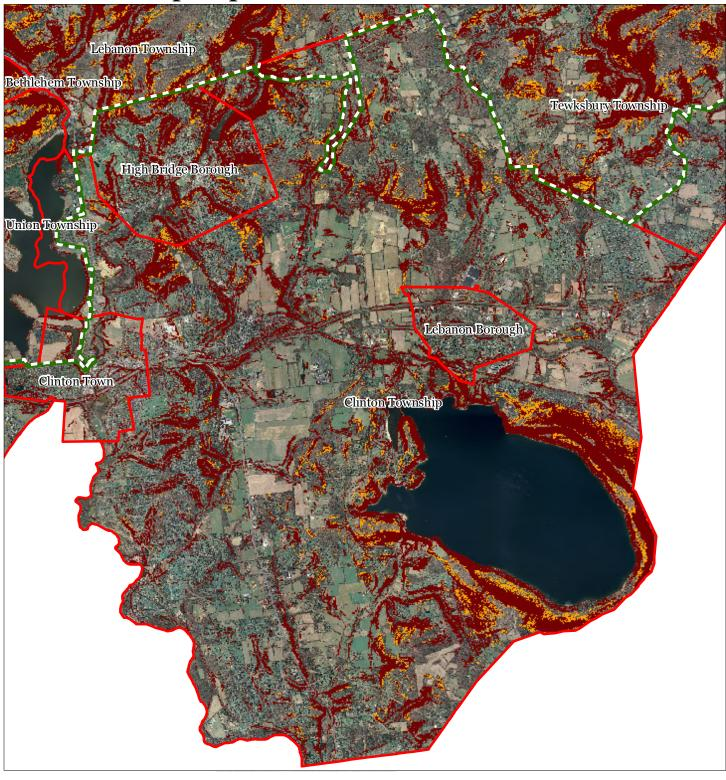
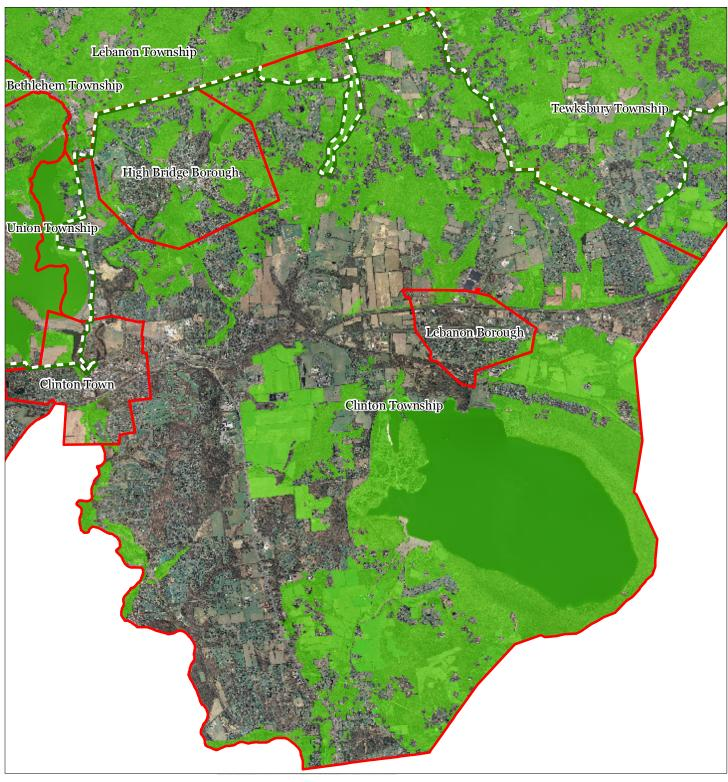








Exhibit M: Critical Wildlife Habitat



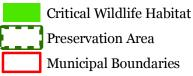
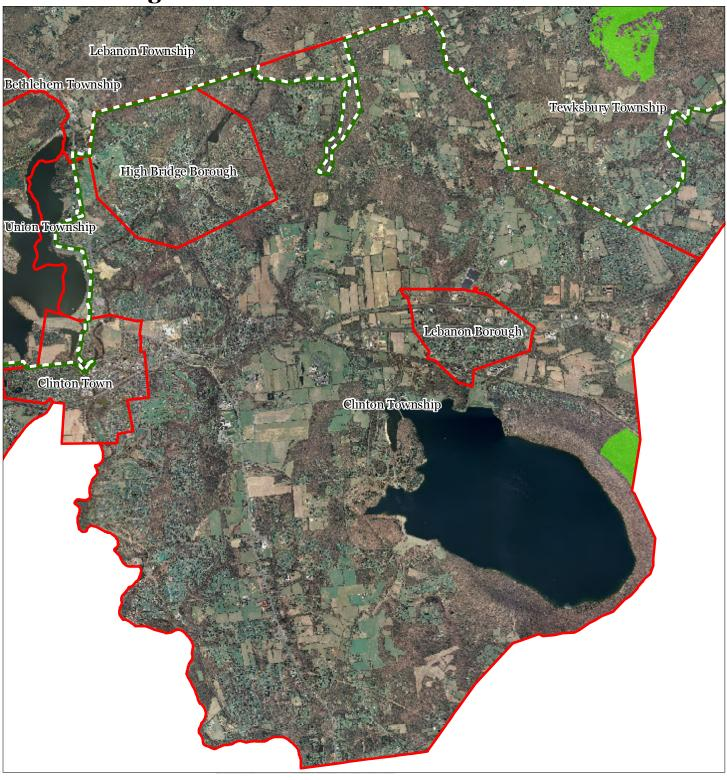








Exhibit N: Significant Natural Areas



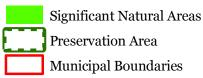






Exhibit O: Vernal Pools

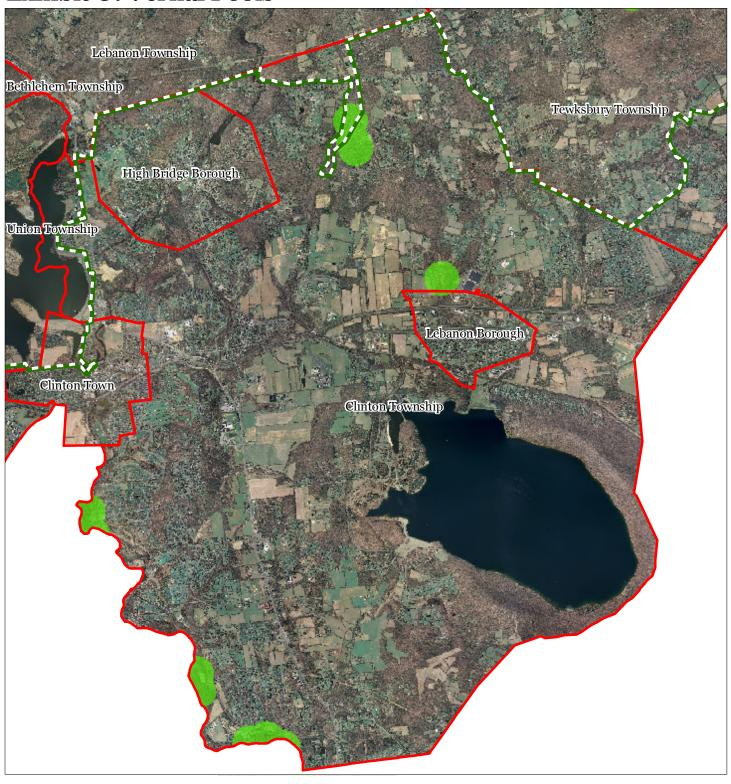
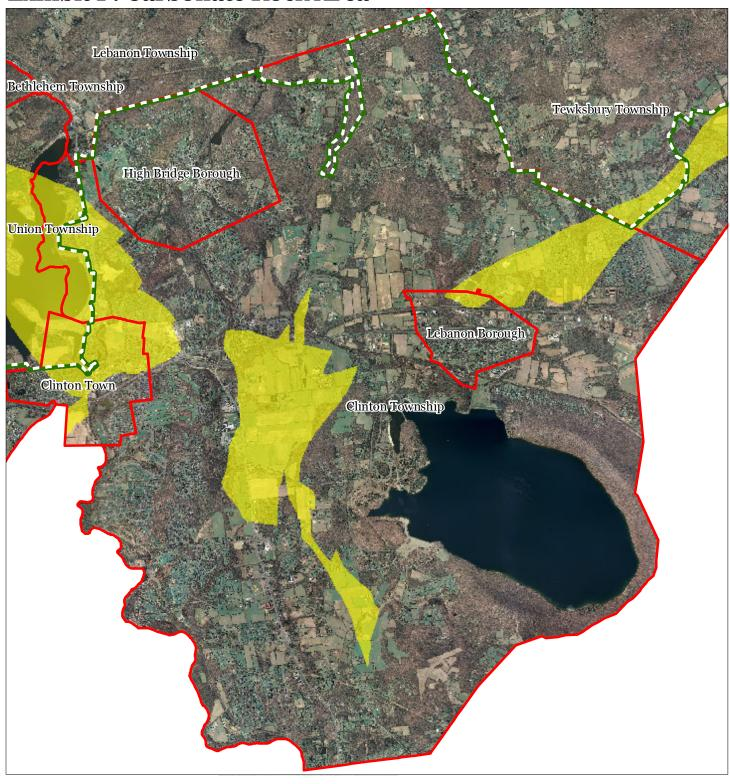








Exhibit P: Carbonate Rock Area



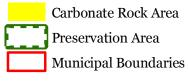
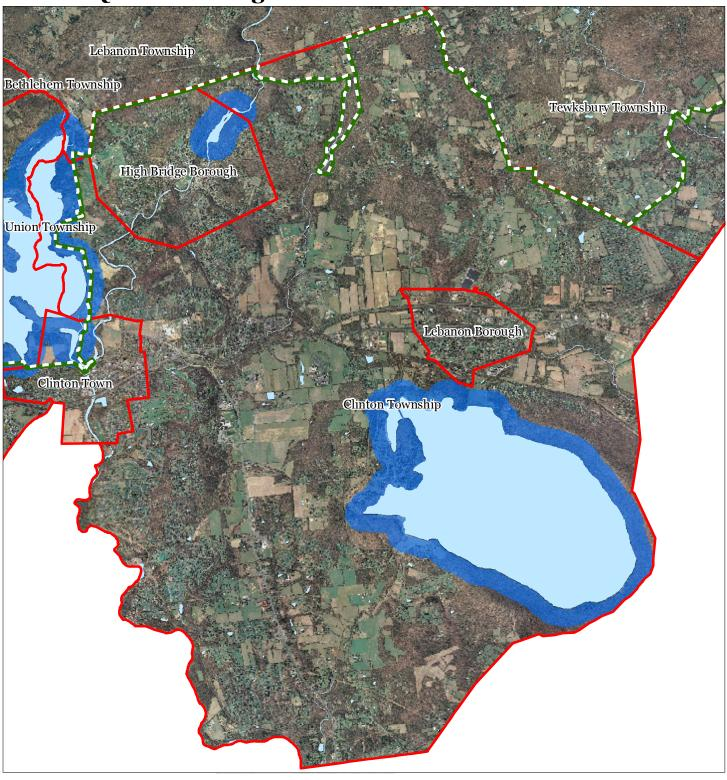








Exhibit Q: Lake Management Area



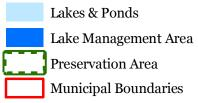
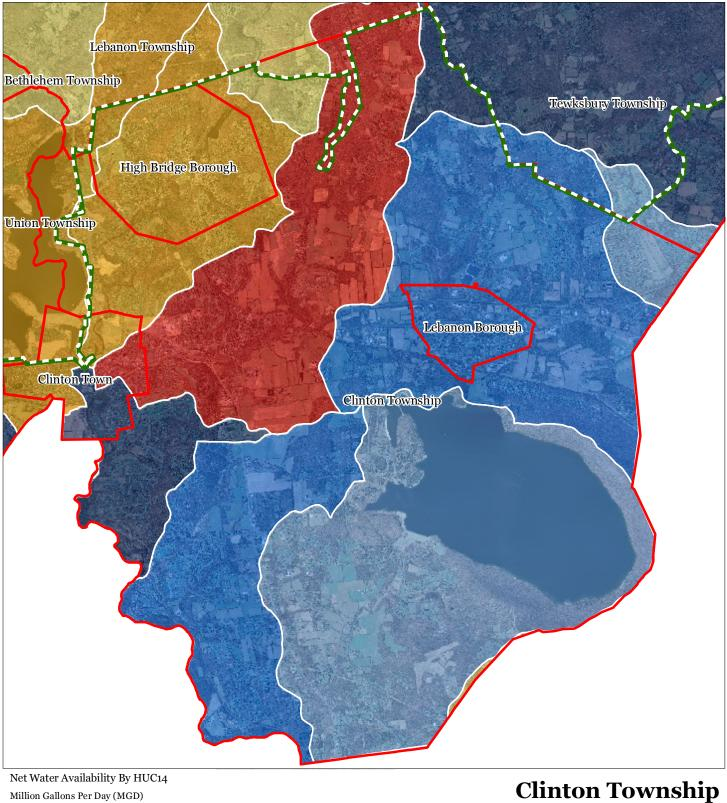






Exhibit R: Net Water Availability



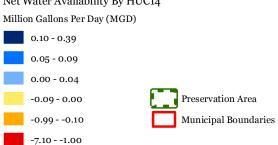
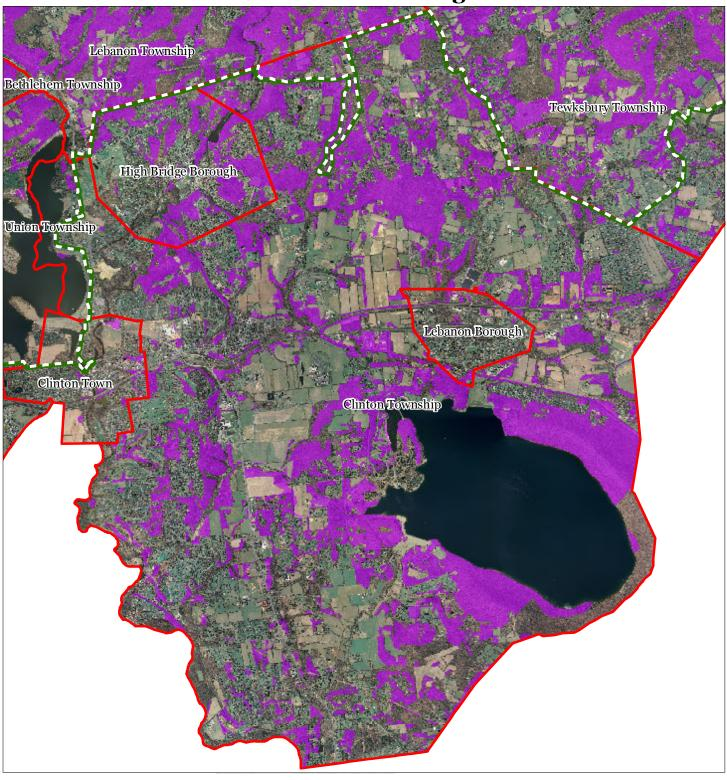






Exhibit S: Prime Ground Water Recharge Areas



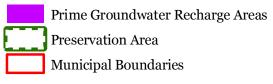
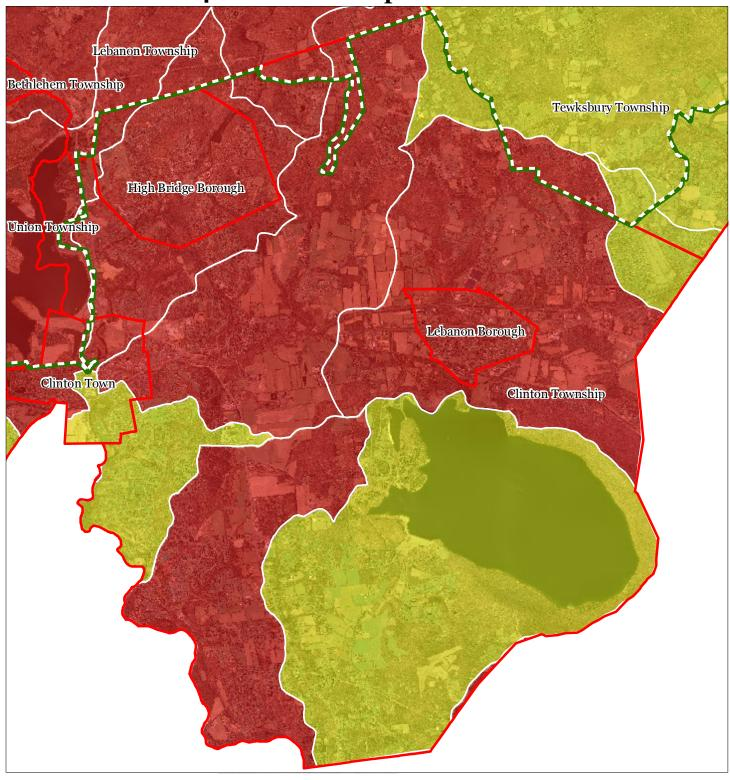






Exhibit T: HUC 14s on NJDEP Impaired Waters List



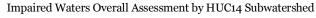
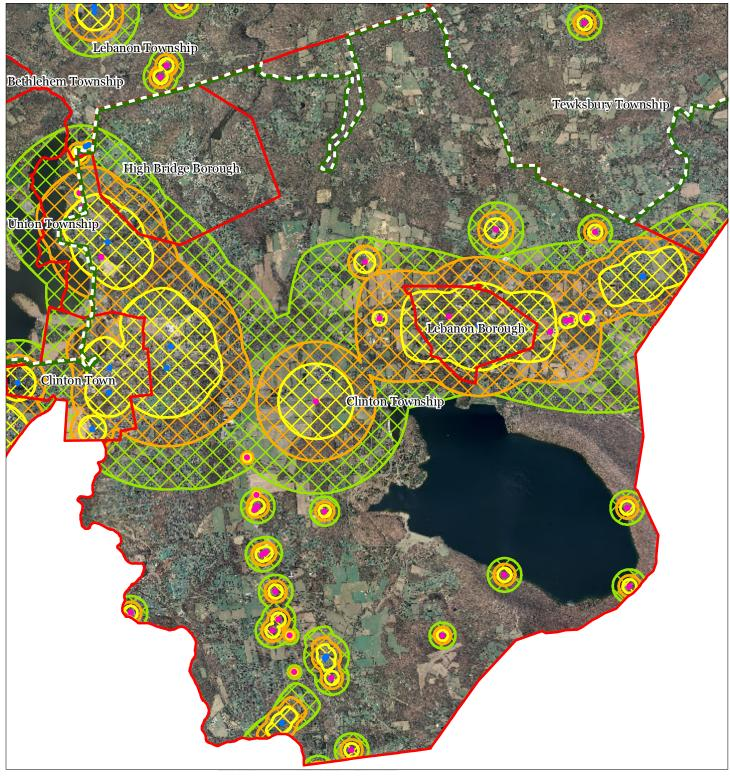






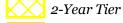


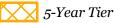
Exhibit U: Wellhead Protection Areas



- Public Community Wells
- Public Non-Community Wells

Wellhead Protection Areas





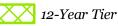










Exhibit V: Public Community Water Systems

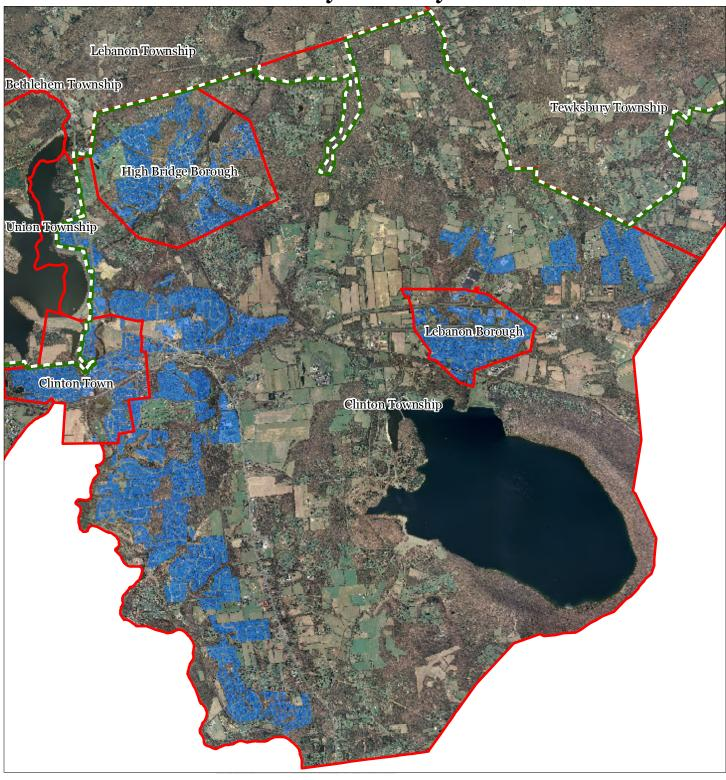
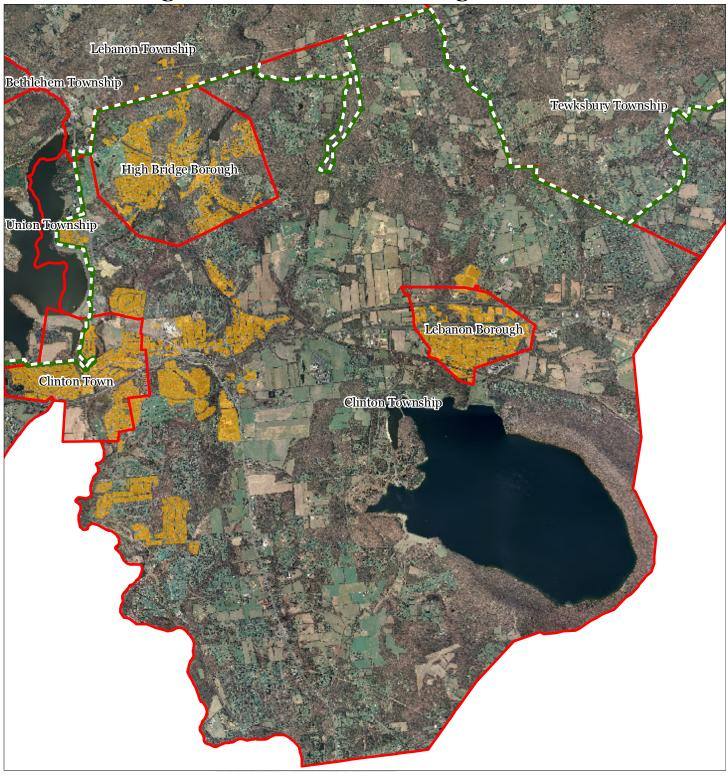








Exhibit W: Highlands Domestic Sewerage Facilities



Highlands Domestic Sewerage Facilities

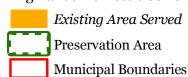
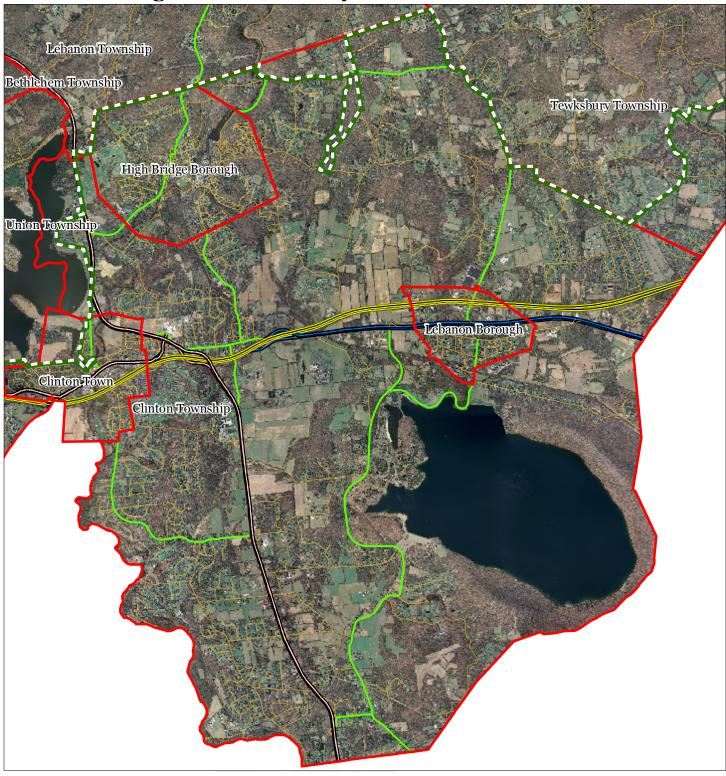








Exhibit Y: Highlands Roadway Network



Roadway Network

Interstate Highways

— U.S. Routes

State Routes

— County Routes

Local Routes


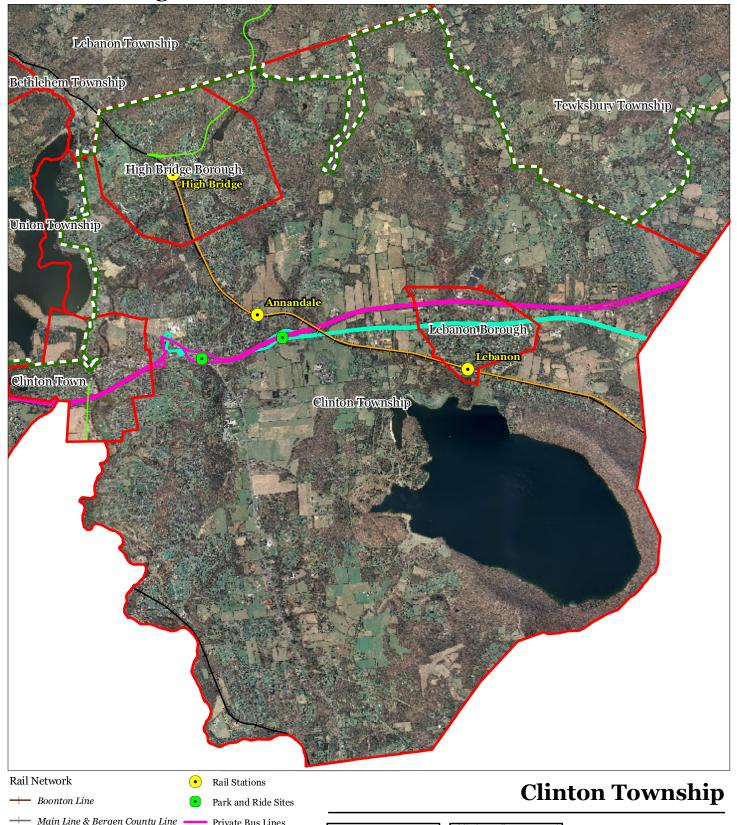








Exhibit Z: Highlands Transit Network



Rail Network Boonton Line Park and Ride Sites Main Line & Bergen County Line Morris and Essex Line Raritan Valley Line Tairports Freight Rail Lines

Abandoned Freight Rail





Exhibit AA: Preserved Lands

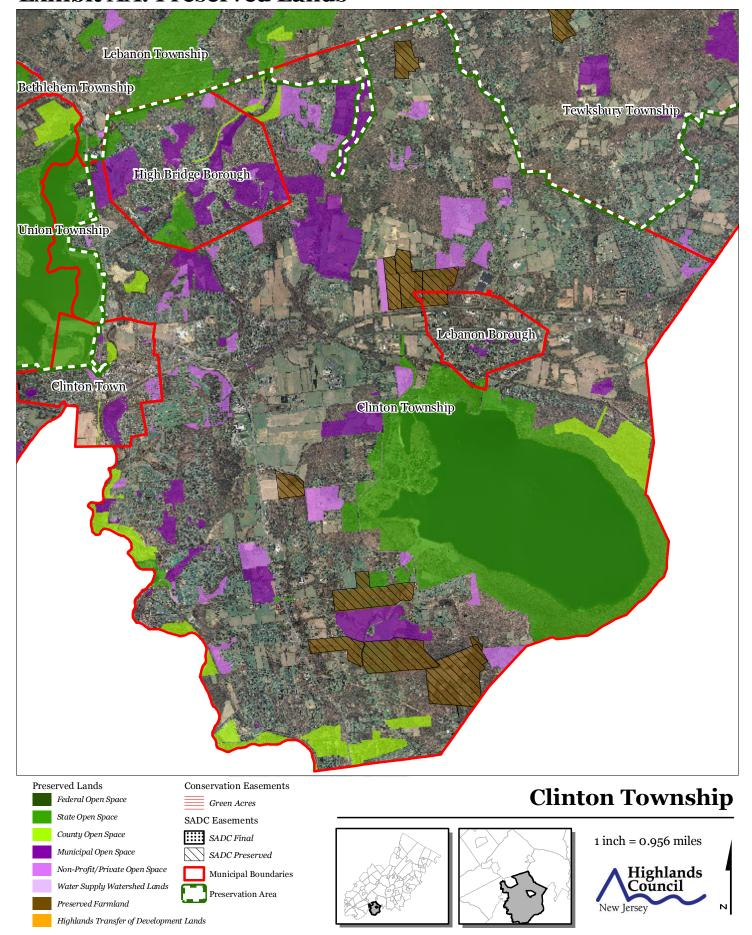
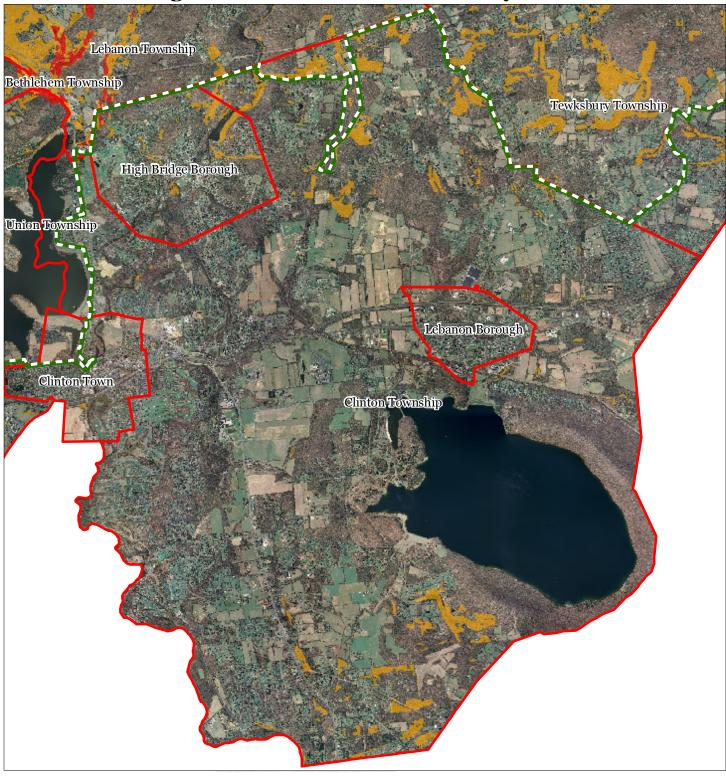


Exhibit BB: Highlands Conservation Priority Areas



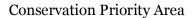
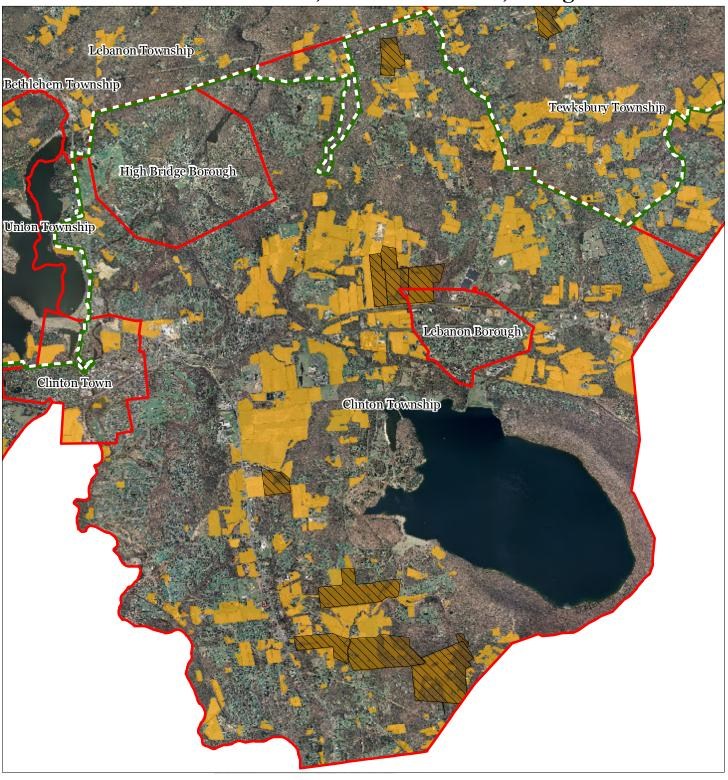


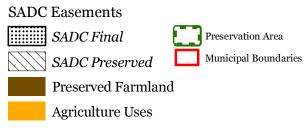






Exhibit DD: Preserved Farms, SADC Easements, All Agricultural Uses



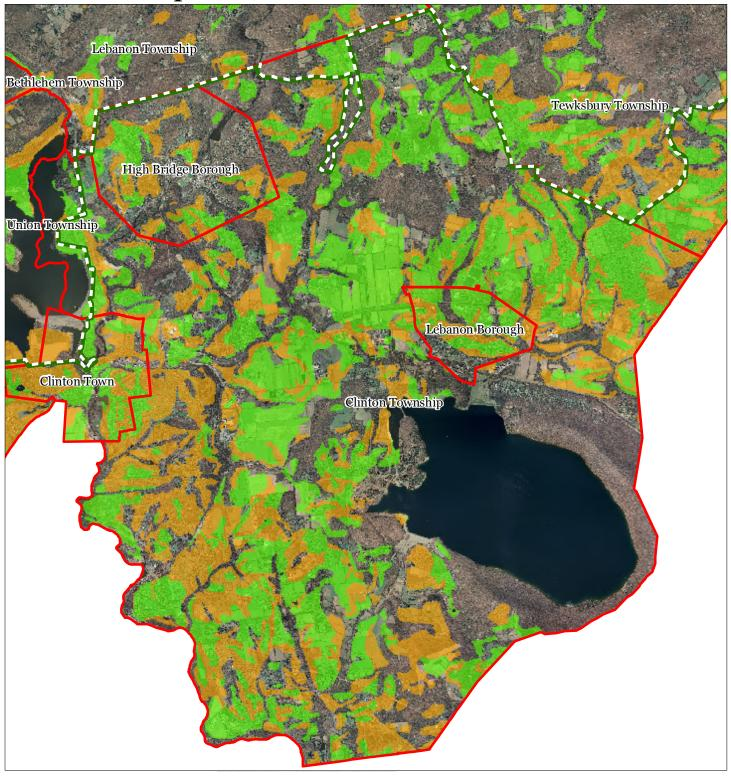


Clinton Township 1 inch = 0.956 miles





Exhibit EE: Important Farmland Soils

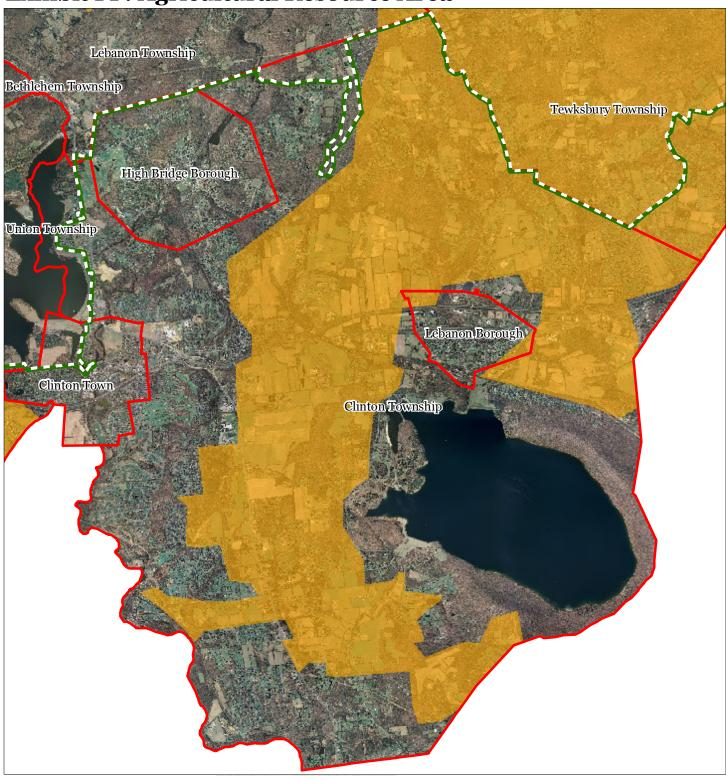


Important Farmland Soils Prime Farmland Farmland of Local Importance Farmland of Statewide Importance Farmland of Unique Importance Preservation Area Municipal Boundaries





Exhibit FF: Agricultural Resource Area










Exhibit GG: Agricultural Priority Area

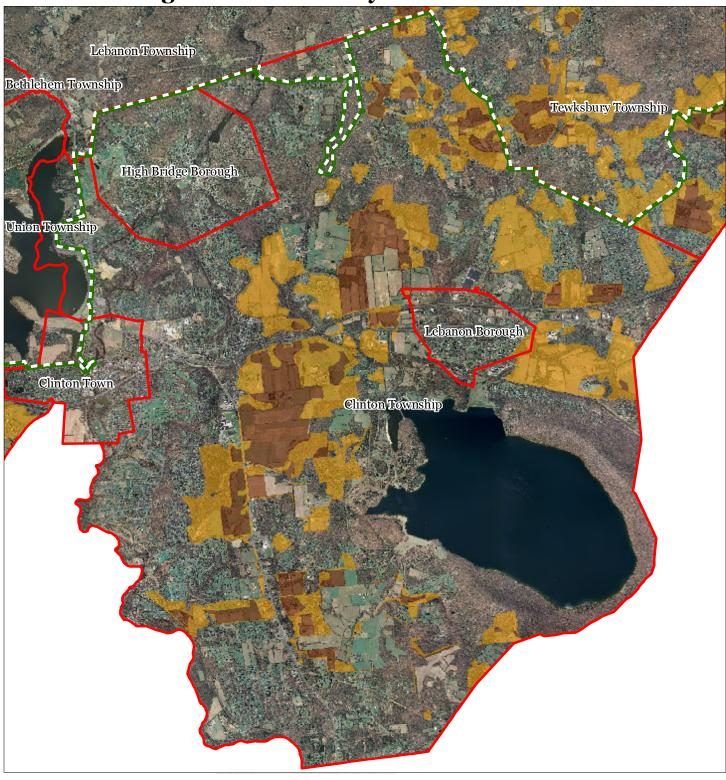










Exhibit HH: Historic, Cultural, and Archaeological Resources Inventory

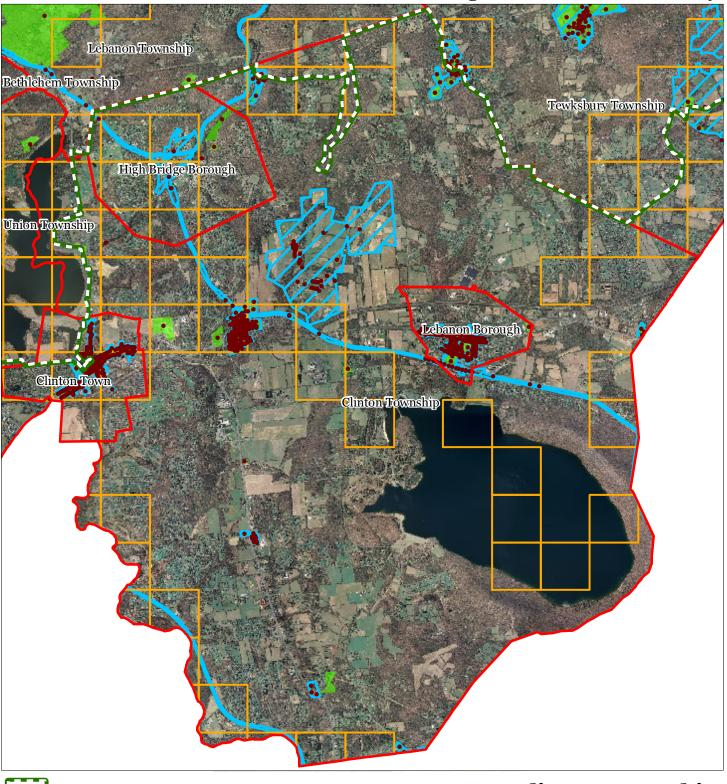
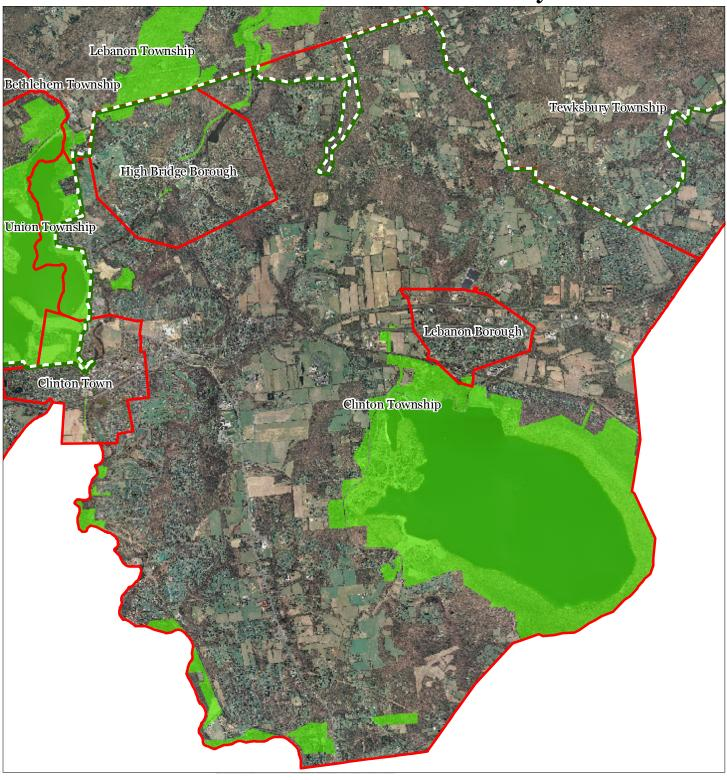








Exhibit II: Baseline Scenic Resources Inventory



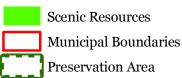
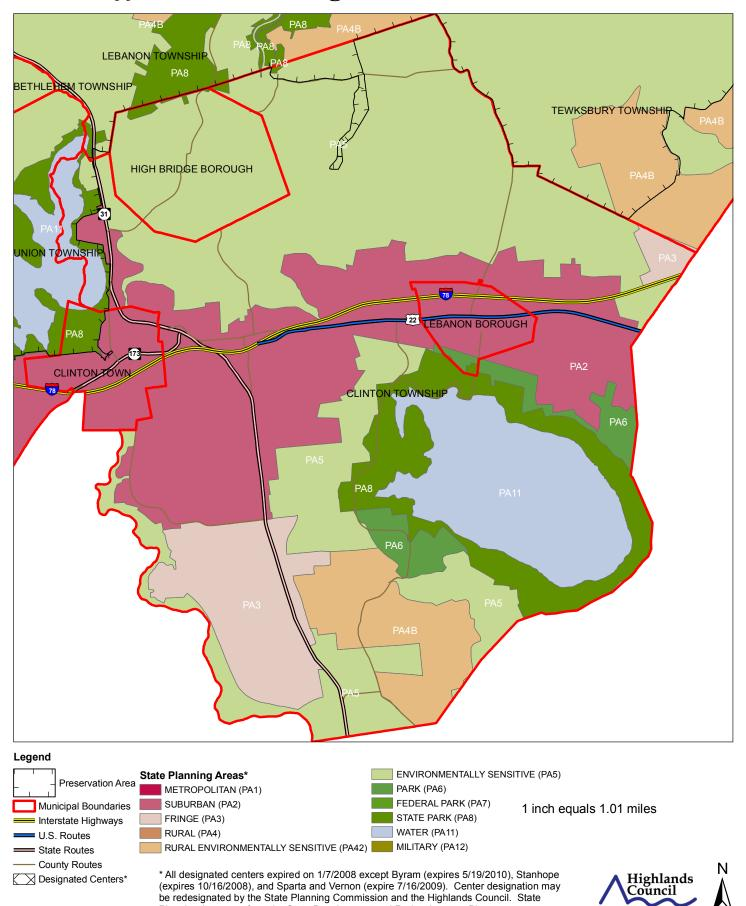






Exhibit JJ: State Planning Areas



Planning Areas are from the State Development and Redevelopment Plan.

March 2012