Exhibit A: Land Use Capability Map Zones



19

Lakes Greater Than 10 acres Conservation reservation Area Existing Community Municipal Boundaries Existing Community Environmentally Constrained Conservation Environmentally Constrained

Protection

Lake Community

Wildlife Management

Sub-Zone


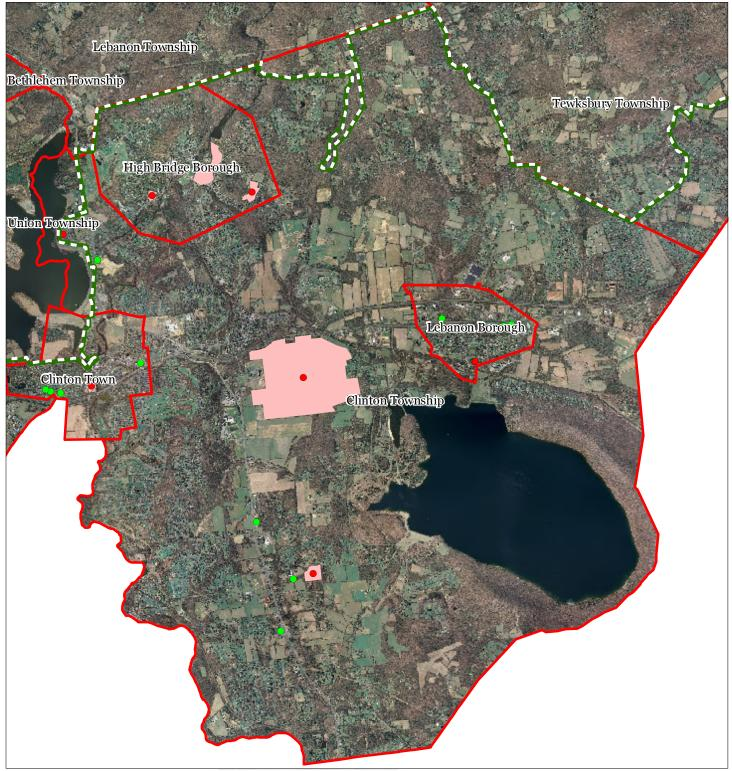


Exhibit C: Highlands Contaminated Site Inventory



Highlands Contaminated Site Inventory

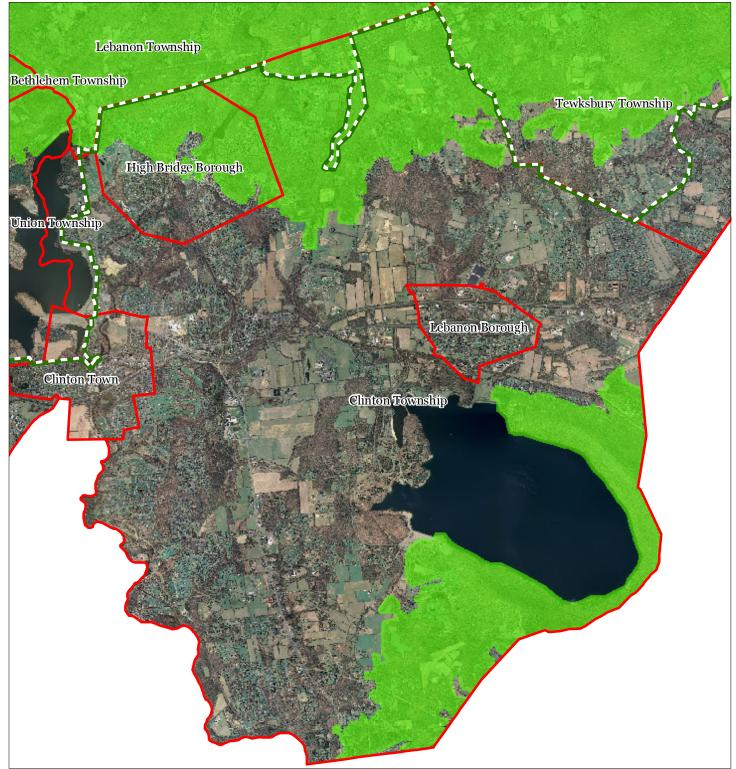
- Tier 1 Sites
 Tier 1 Sites (Polygons)
- Tier 2 Sites
 - Preservation Area
 - Municipal Boundaries







Exhibit E: Forest Resource Area



Forest Resource Area Preservation Area Municipal Boundaries





Exhibit F: Total Forest Area

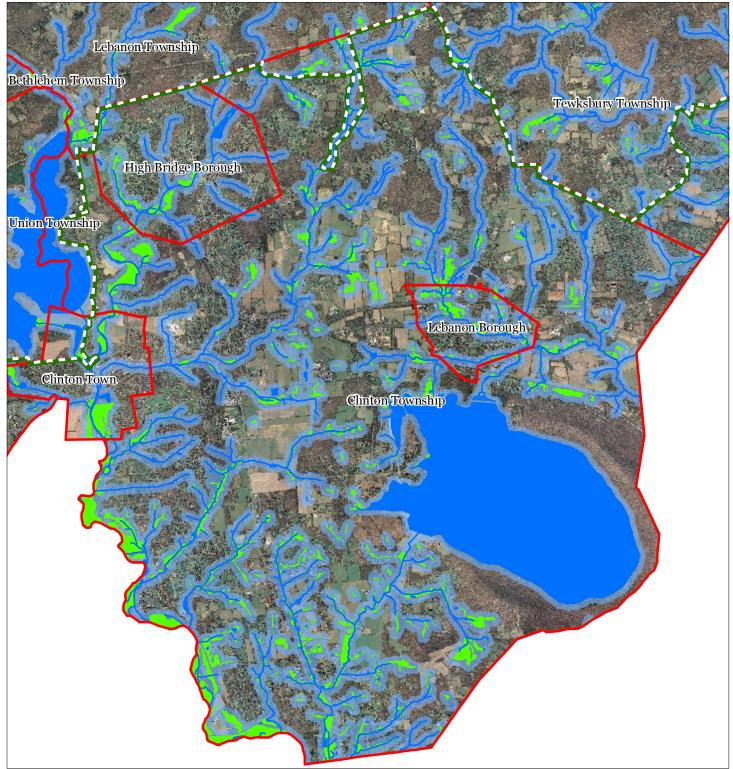


Forested Areas Preservation Area Municipal Boundaries





Exhibit H: Highlands Open Waters



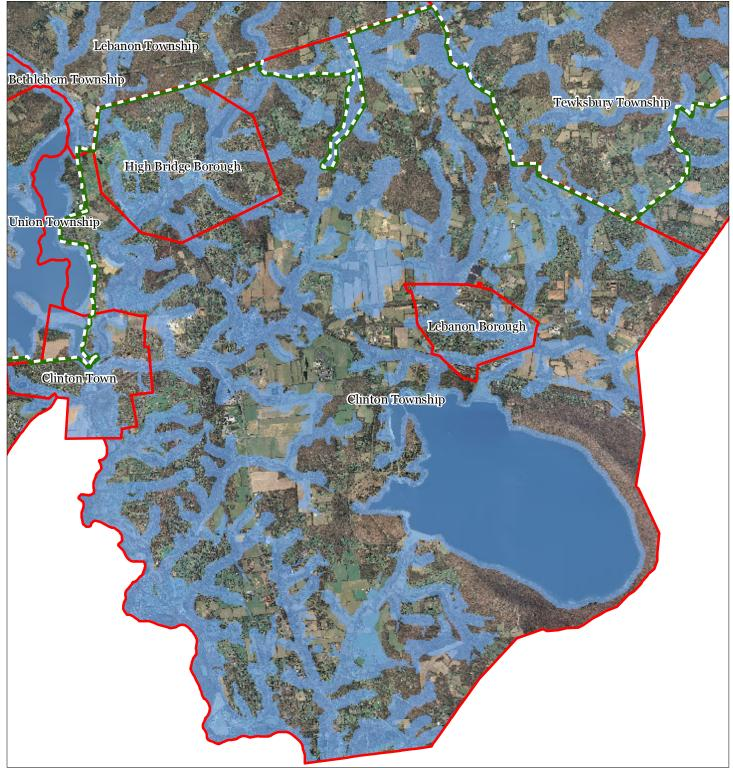
Highlands Open Water Buffers (300ft)

- Streams
- Wetlands
- Lakes & Ponds
- Preservation Area
- Municipal Boundaries





Exhibit I: Highlands Riparian Areas

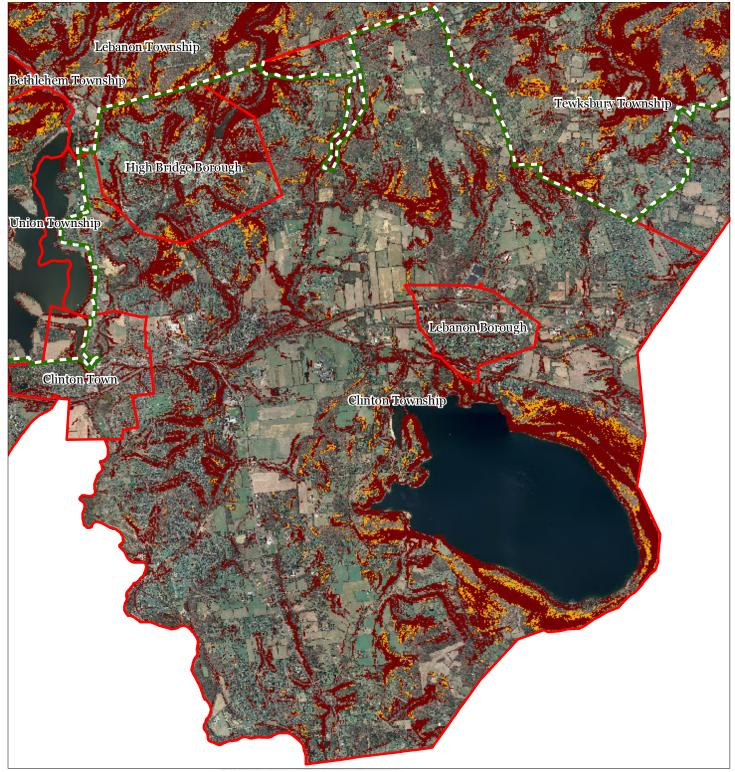


Riparian Area Preservation Area Municipal Boundaries





Exhibit L: Steep Slope Protection Areas



Steep Slopes

 Moderate

 Severe

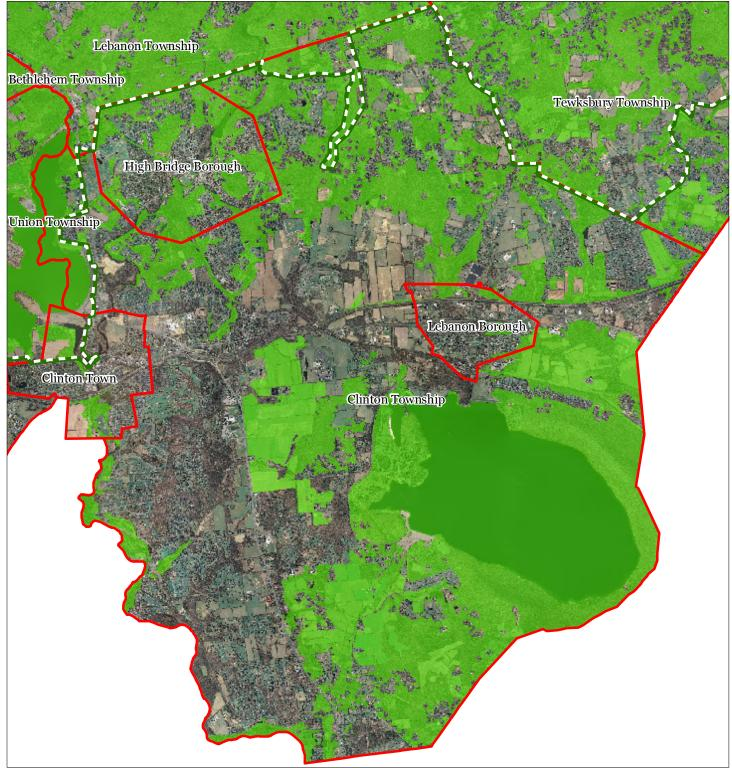
 Preservation Area

 Municipal Boundaries





Exhibit M: Critical Wildlife Habitat

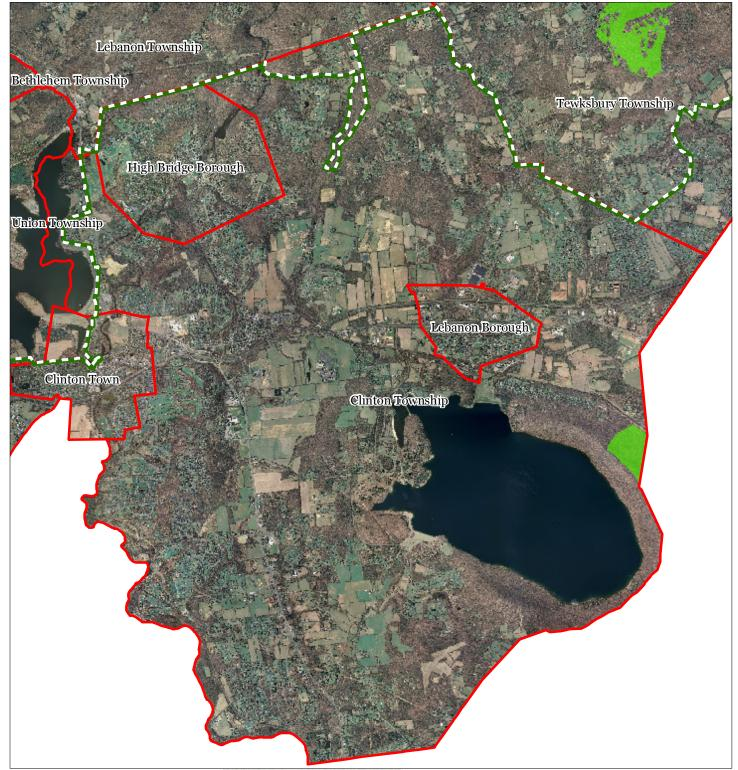


Critical Wildlife Habitat Preservation Area Municipal Boundaries





Exhibit N: Significant Natural Areas

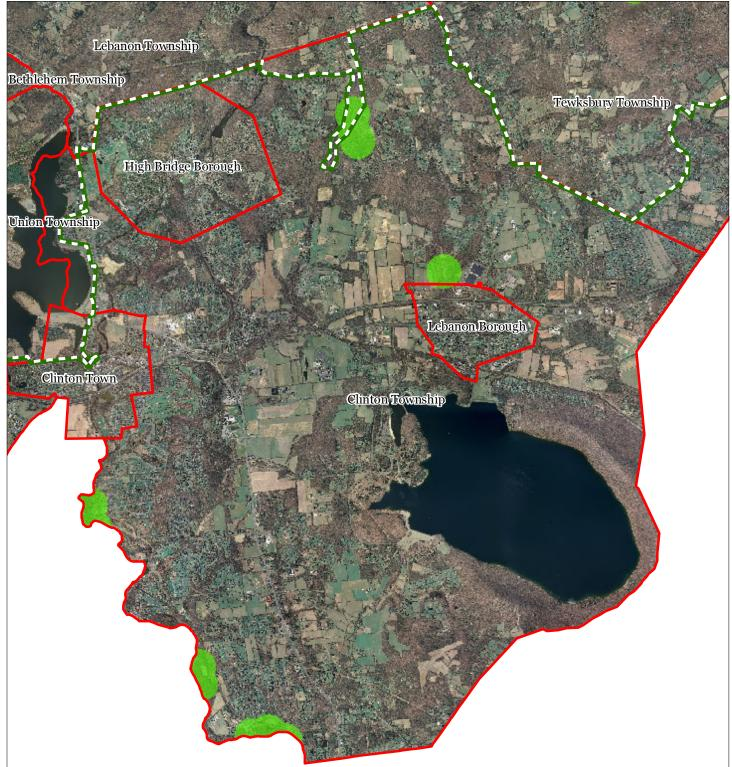


Significant Natural Areas Preservation Area Municipal Boundaries





Exhibit O: Vernal Pools

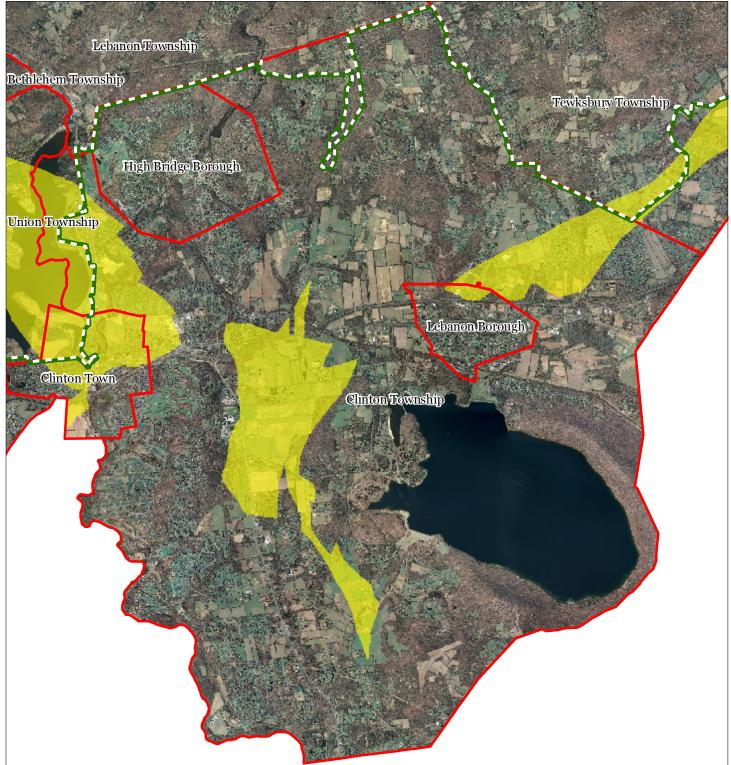


Vernal Pools + 1000ft Buffer Preservation Area Municipal Boundaries





Exhibit P: Carbonate Rock Area

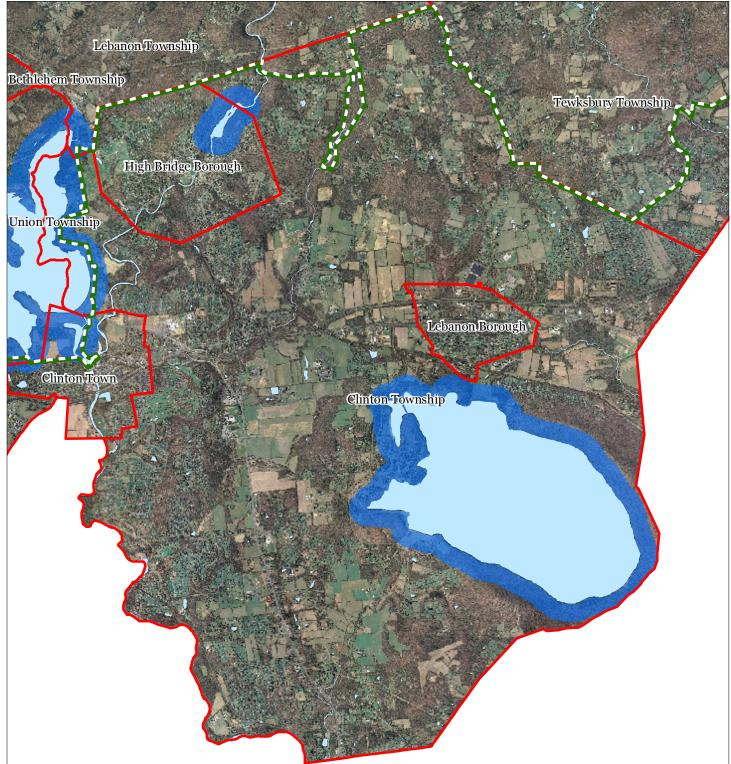


Carbonate Rock Area Preservation Area Municipal Boundaries





Exhibit Q: Lake Management Area

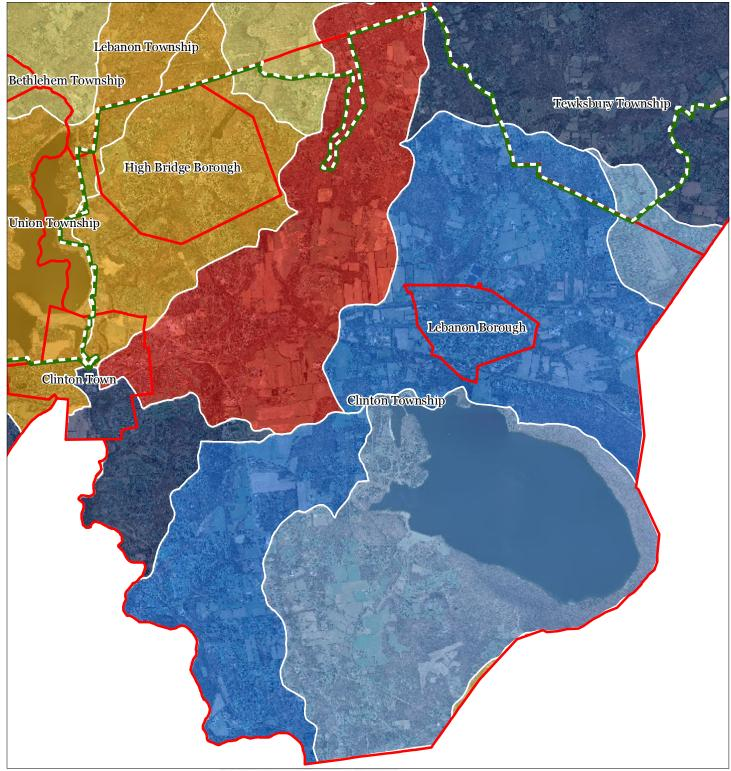


Lakes & Ponds Lake Management Area Preservation Area Municipal Boundaries




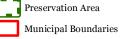


Exhibit R: Net Water Availability



Net Water Availability By HUC14 Million Gallons Per Day (MGD)









1 inch = 0.956 miles Highlands New Jersey N

Exhibit S: Prime Ground Water Recharge Areas



Prime Groundwater Recharge Areas Preservation Area

Municipal Boundaries




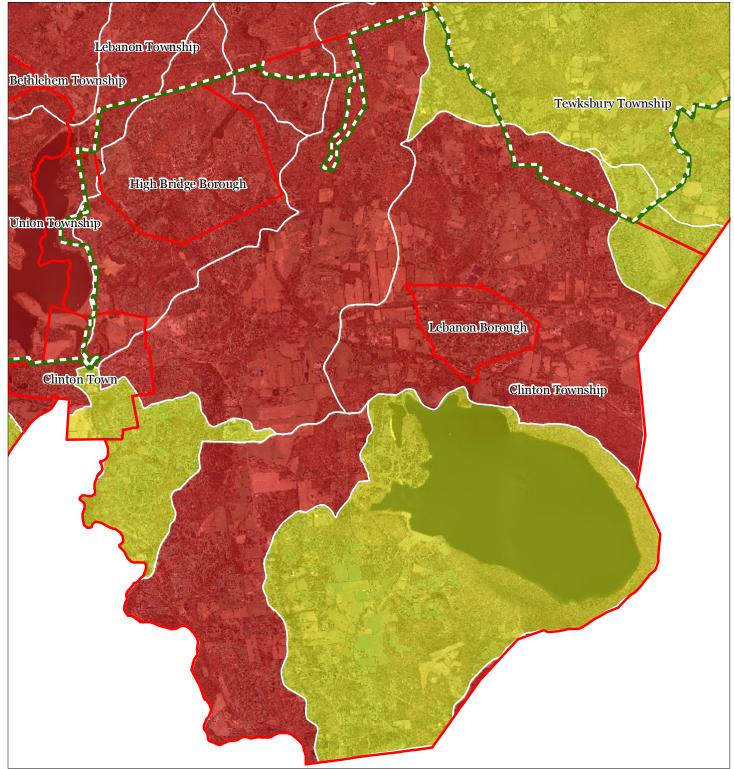


Exhibit T: HUC 14s on NJDEP Impaired Waters List



Impaired Waters Overall Assessment by HUC14 Subwatershed

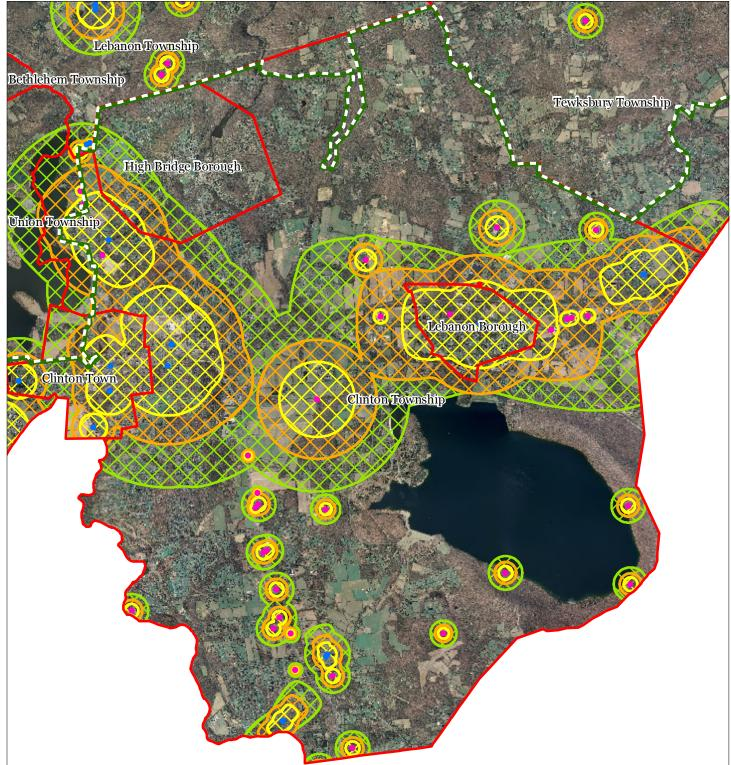
- Non Impacted
 Insufficient Data Available
 Moderate
 Water Quality Impaired
 Preservation Area
 - Municipal Boundaries





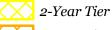


Exhibit U: Wellhead Protection Areas



- Public Community Wells
- Public Non-Community Wells •

Wellhead Protection Areas



5-Year Tier

12-Year Tier


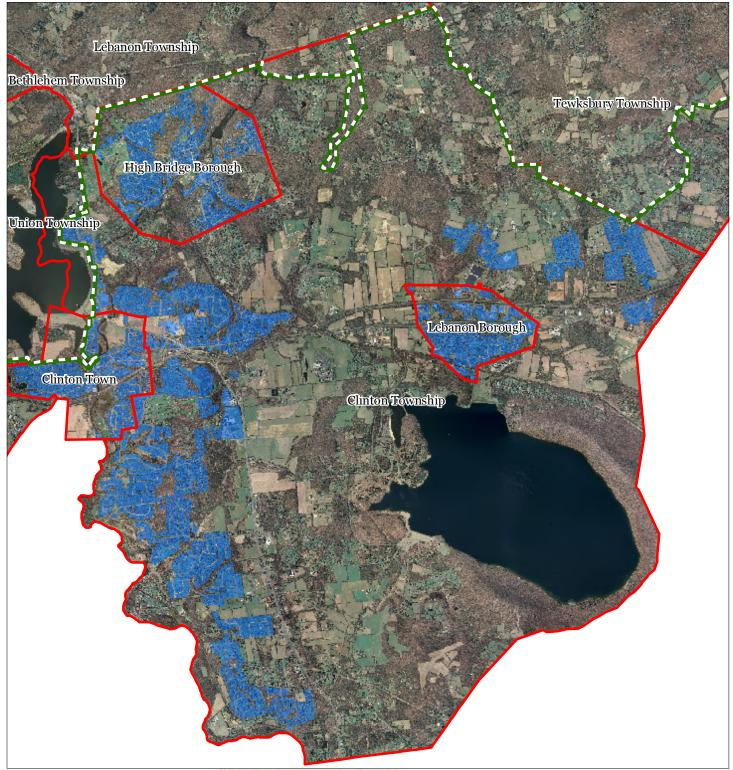








Exhibit V: Public Community Water Systems



Public Community Water Systems Preservation Area

Municipal Boundaries

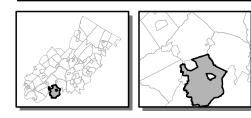
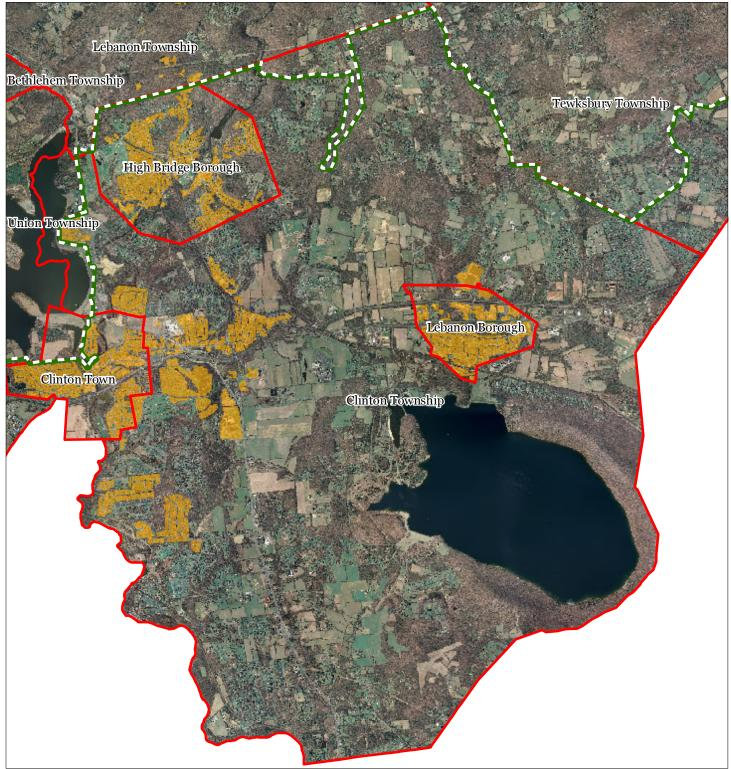




Exhibit W: Highlands Domestic Sewerage Facilities



Highlands Domestic Sewerage Facilities

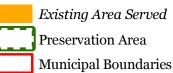
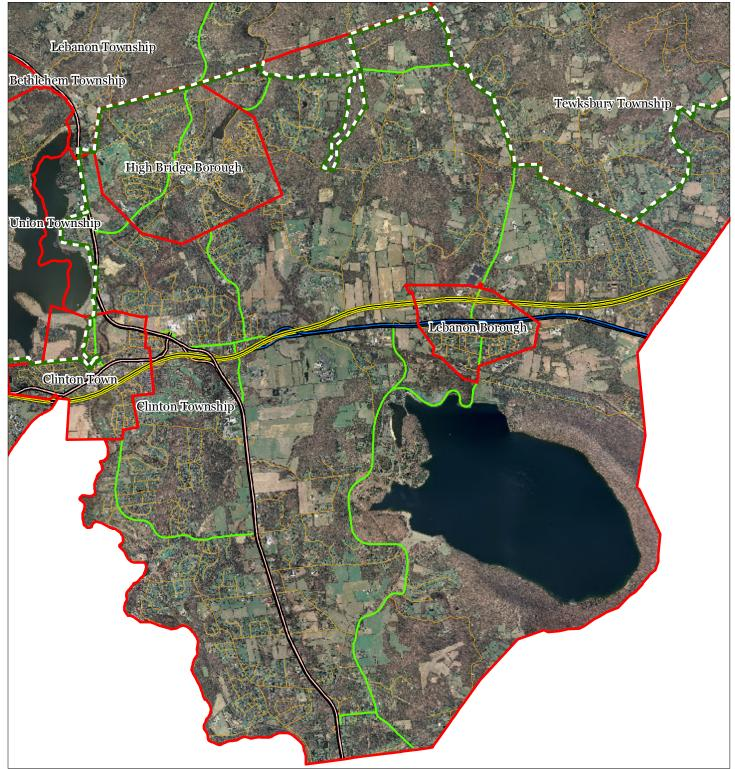






Exhibit Y: Highlands Roadway Network



Roadway Network

- Interstate Highways
- U.S. Routes
- *State Routes*
 - *County Routes*
 - ----- Local Routes

Preservation Area Municipal Boundaries

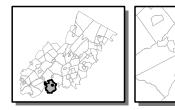




Exhibit Z: Highlands Transit Network

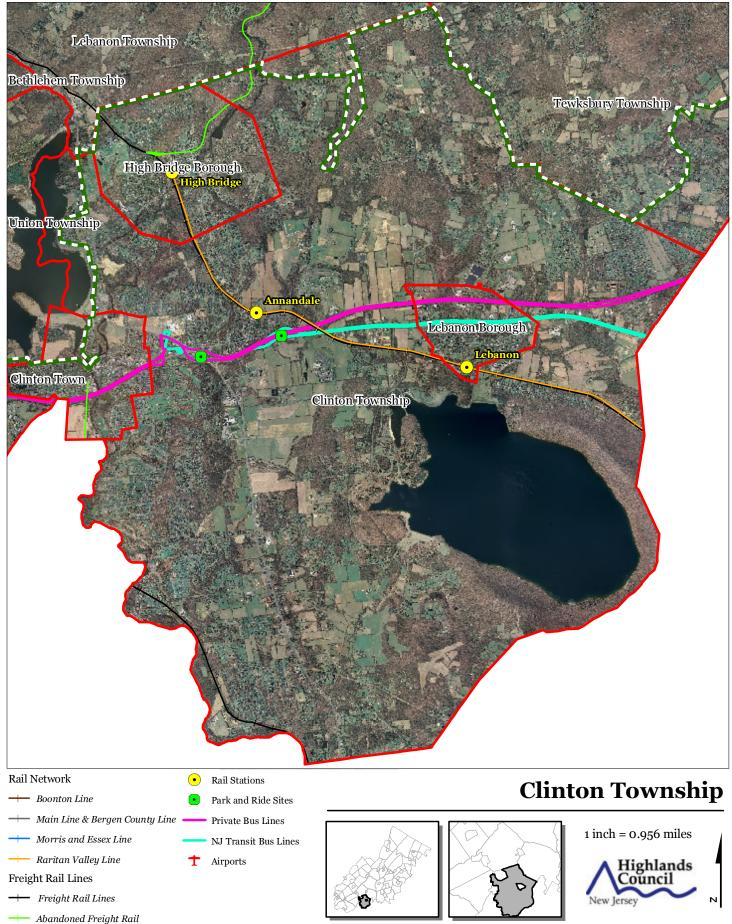
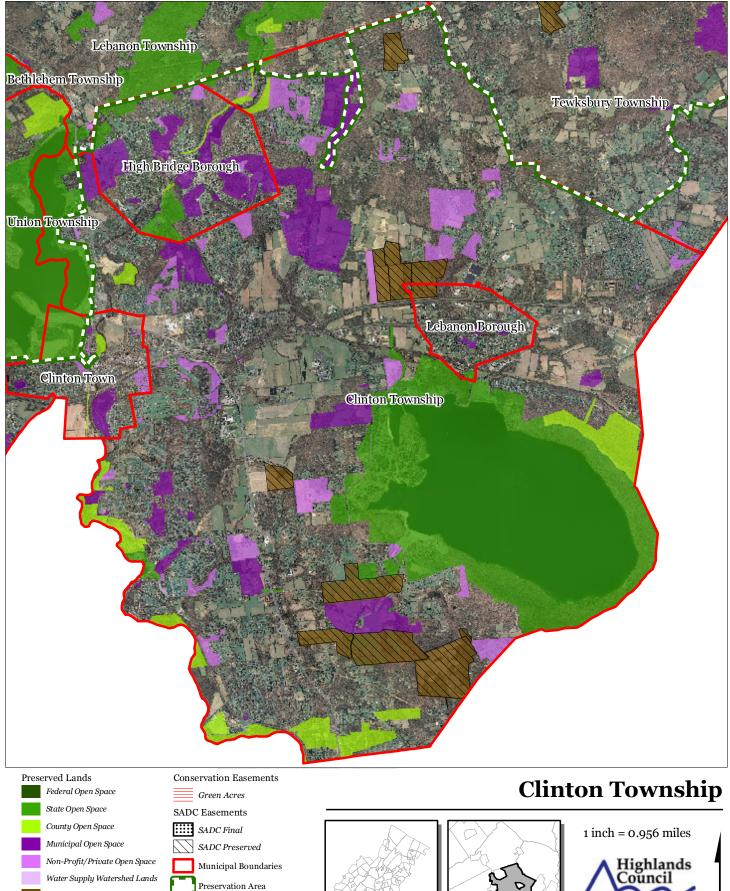


Exhibit AA: Preserved Lands

Preserved Farmland

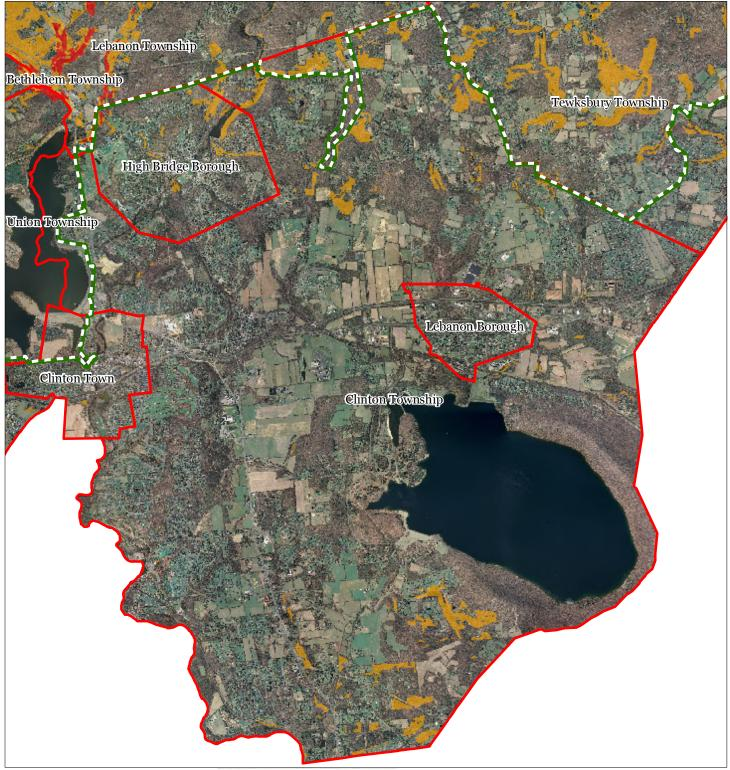
Highlands Transfer of Development Lands



0

New Jersey

Exhibit BB: Highlands Conservation Priority Areas



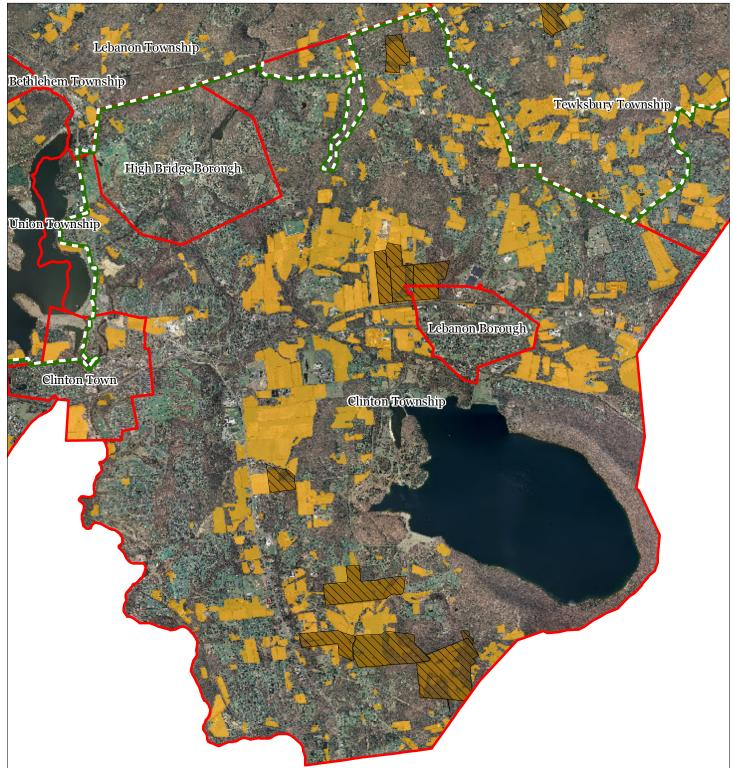
Conservation Priority Area







Exhibit DD: Preserved Farms, SADC Easements, All Agricultural Uses



SADC Easements



SADC Final SADC Preserved

Preserved Farmland

Agriculture Uses

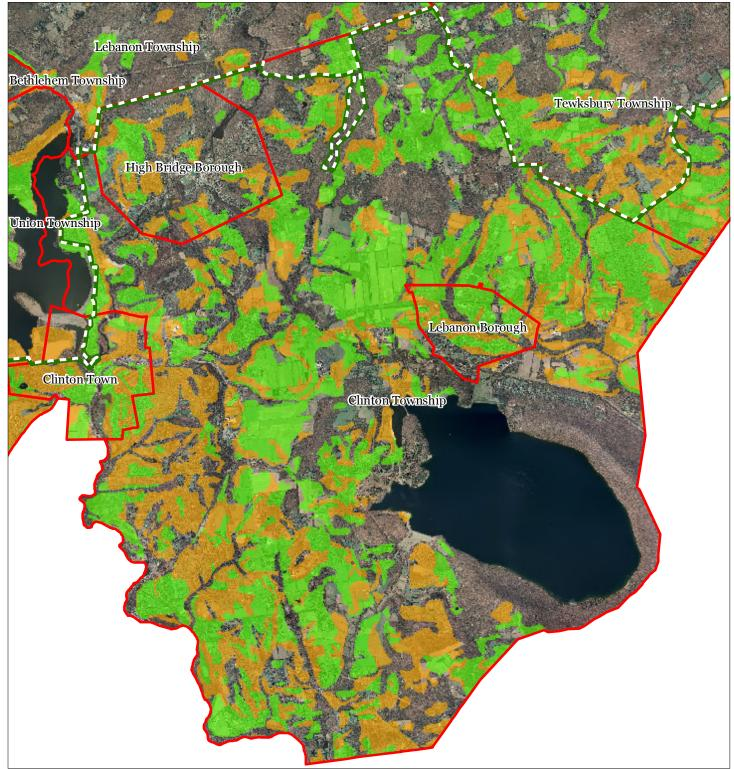
Preservation Area Municipal Boundaries







Exhibit EE: Important Farmland Soils



Important Farmland Soils *Prime Farmland*

- Preservation Area Municipal Boundaries

Farmland of Local Importance

Farmland of Statewide Importance

Farmland of Unique Importance




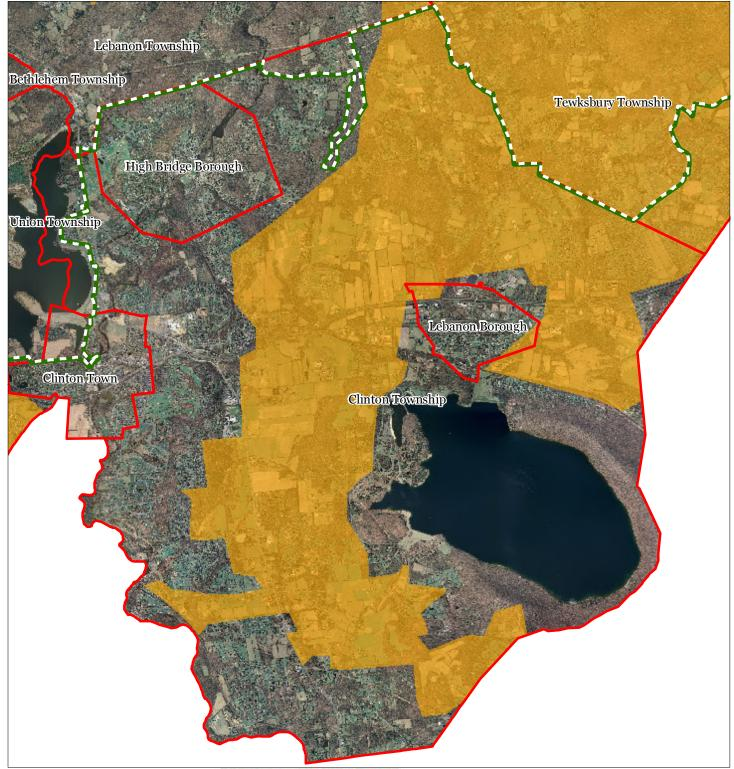


Exhibit FF: Agricultural Resource Area



Agricultural Resource Area Preservation Area Municipal Boundaries

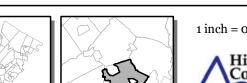
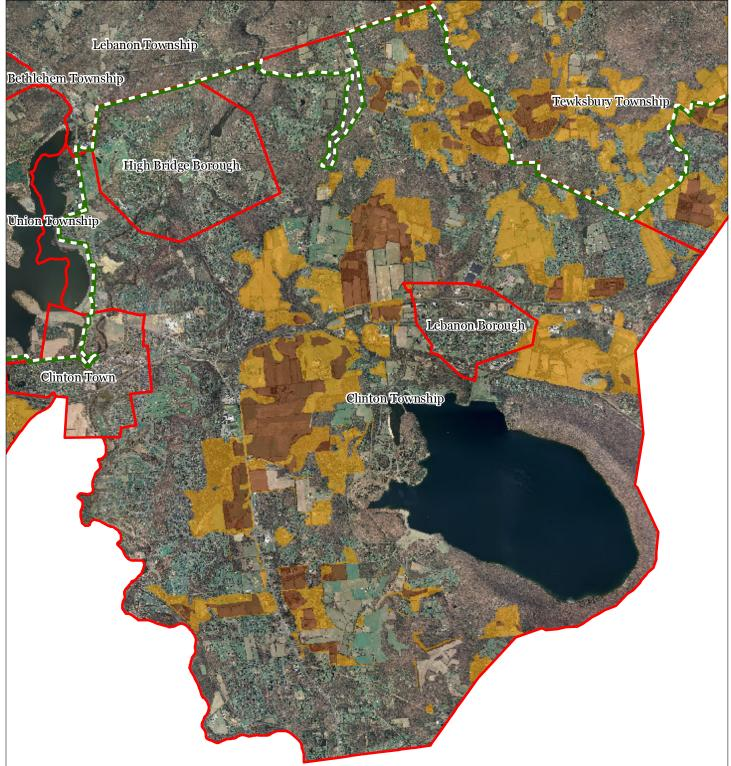




Exhibit GG: Agricultural Priority Area



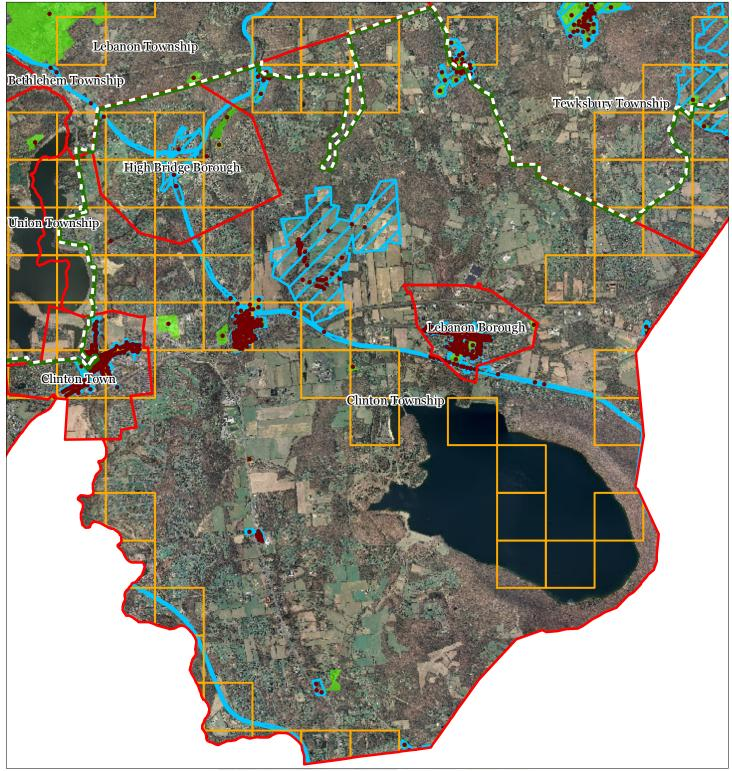
Agricultural Priority Area







Exhibit HH: Historic, Cultural, and Archaeological Resources Inventory

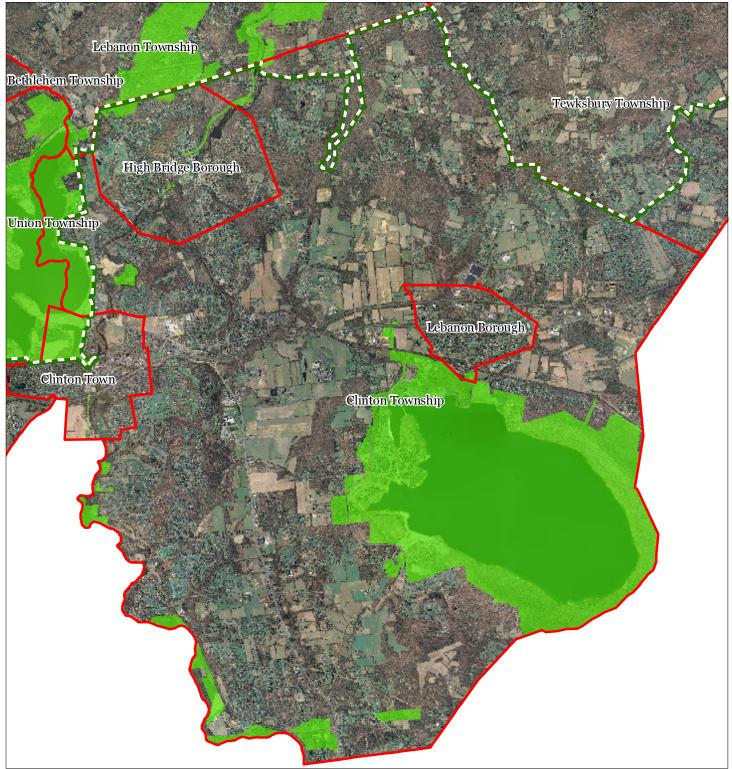


- Preservation Area
 Municipal Boundaries
 Archaeological Grids (1 sqmi)
 NJ Historic Districts
 Historic Property Points
 - Historic Property Polygons





Exhibit II: Baseline Scenic Resources Inventory

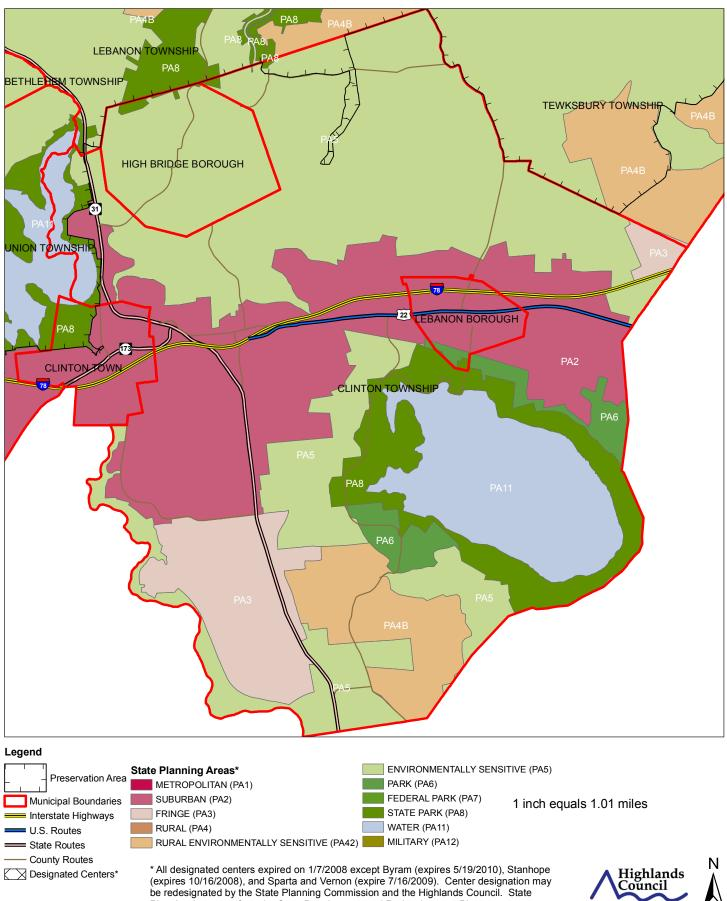


Scenic Resources Municipal Boundaries Preservation Area





Exhibit JJ: State Planning Areas



Planning Areas are from the State Development and Redevelopment Plan.

