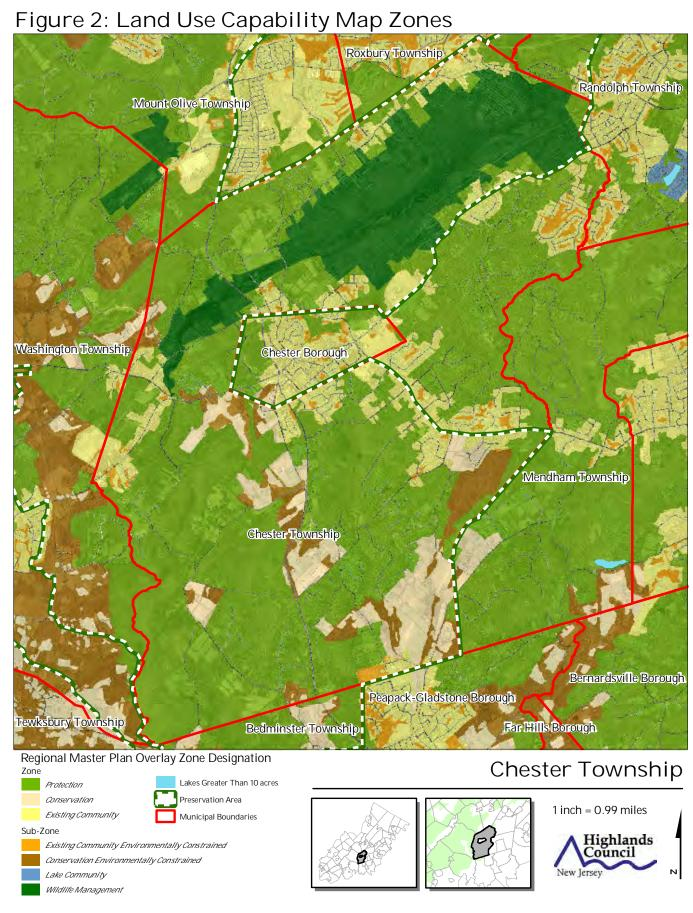


Figure 1: Preservation Area

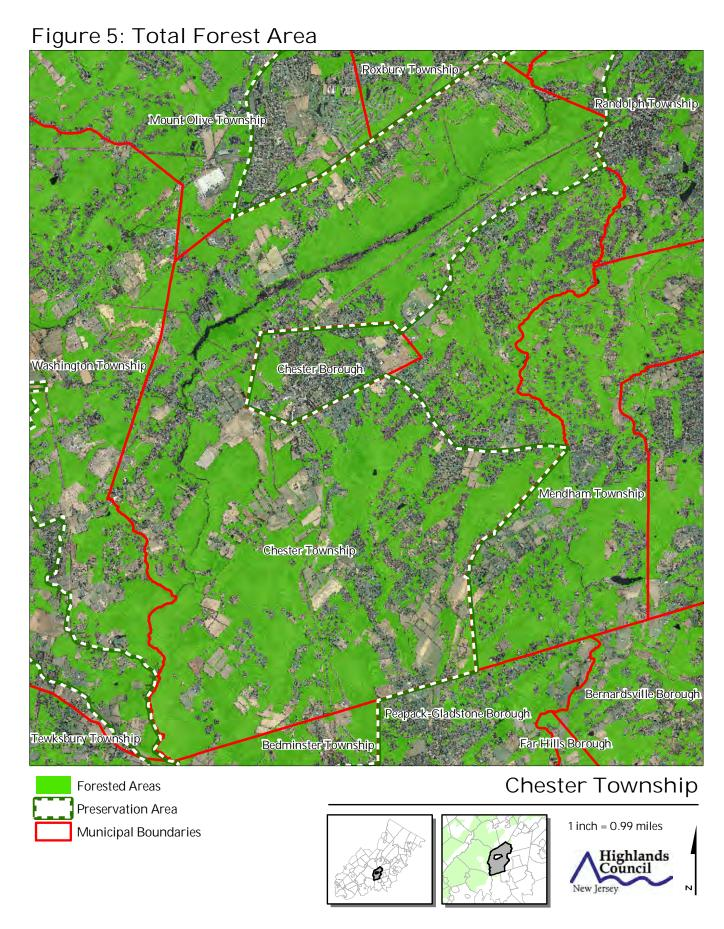


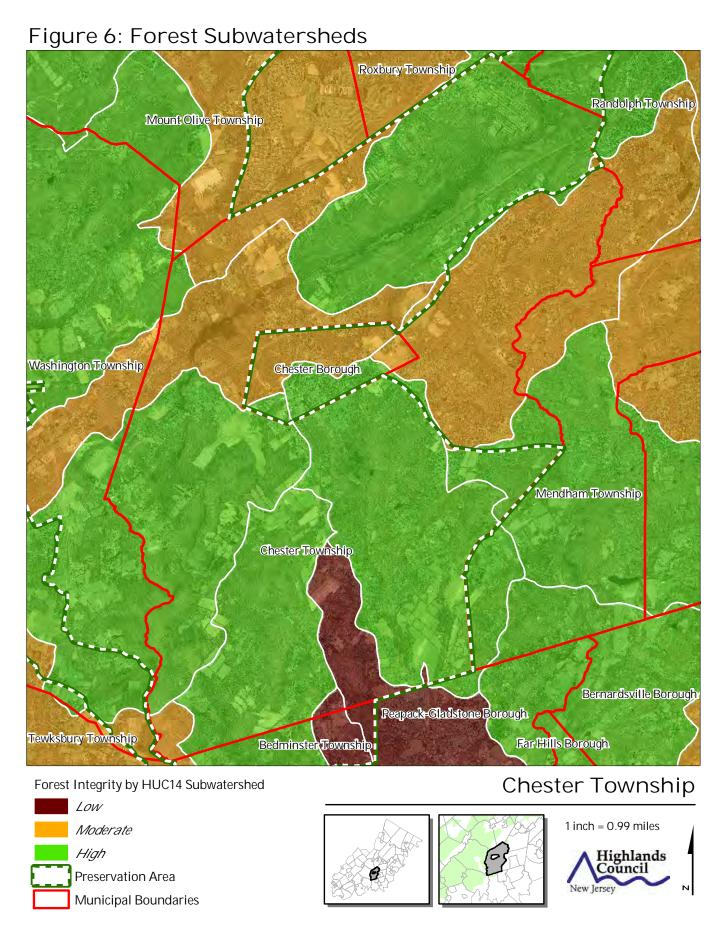


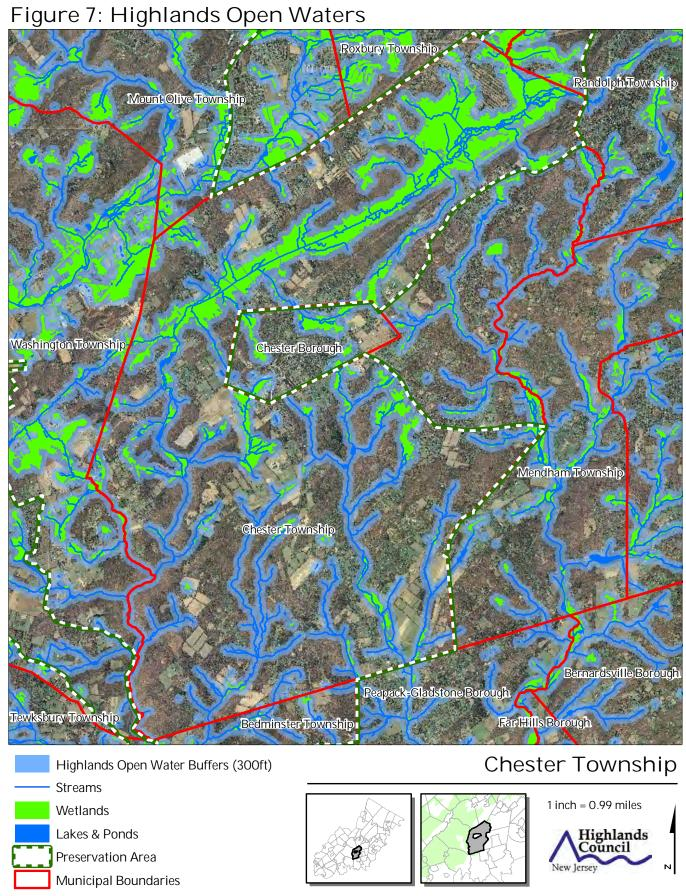
Roxbury Township Randolph Township Mount Olive Township Washington Township Chester Borough Mendham Township Chester Township Bernardsville Borough Peapack=Gladstone Borough Bedminster Township Tewksbury Township Far Hills Borough Chester Township **HUC 14 Subwatersheds** Stream Centerlines 1 inch = 0.99 milesPreservation Area Municipal Boundaries Highlands Council

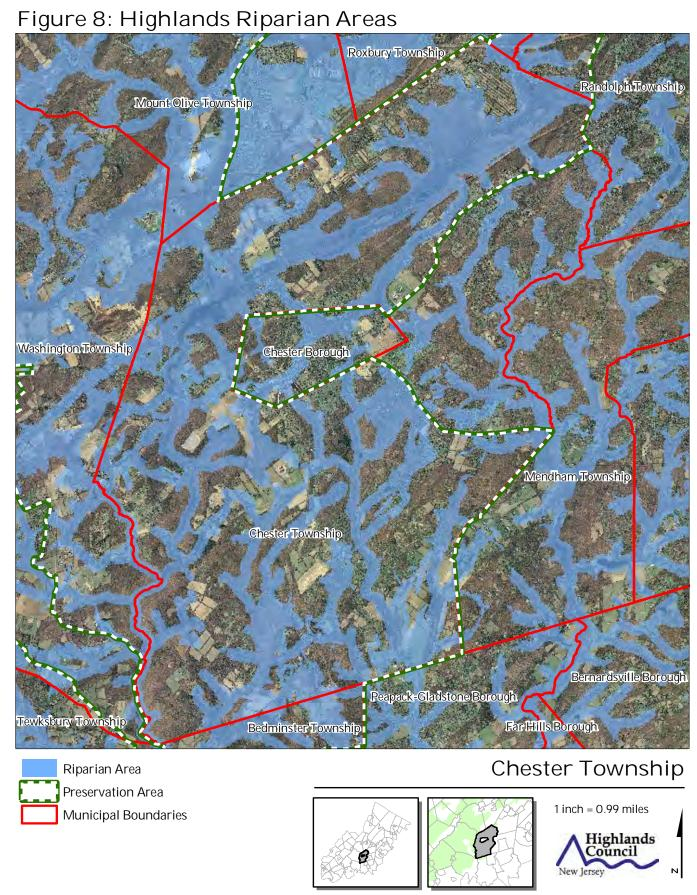
Figure 3: HUC 14 Boundaries

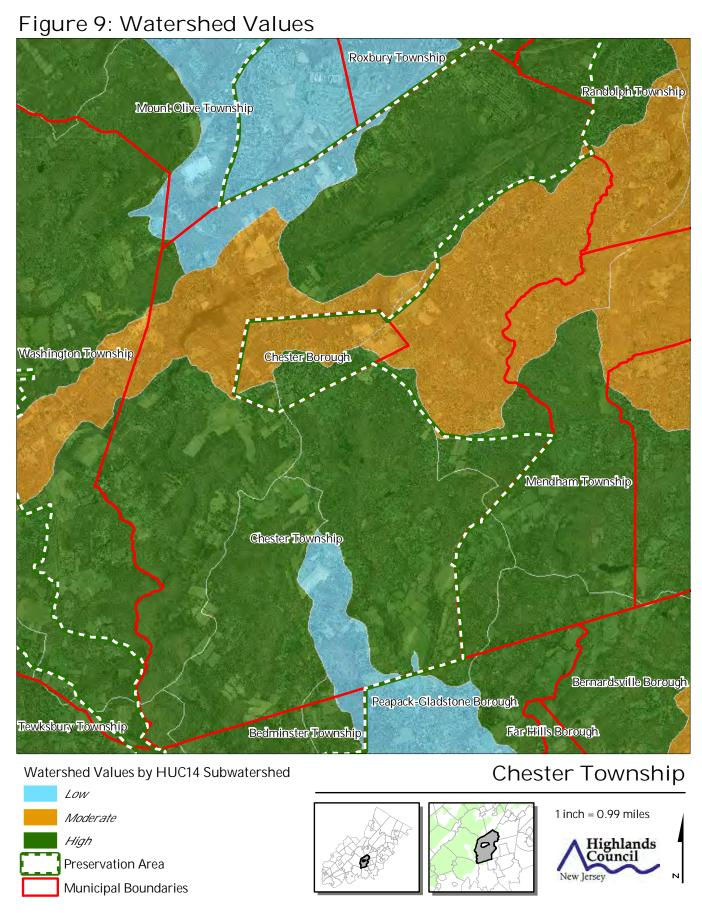


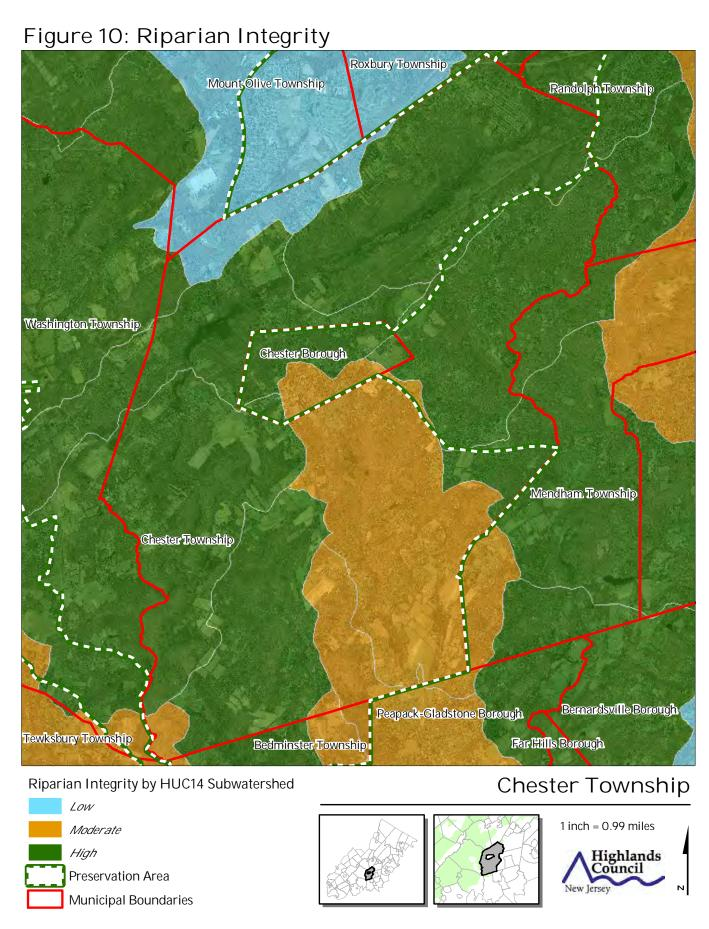












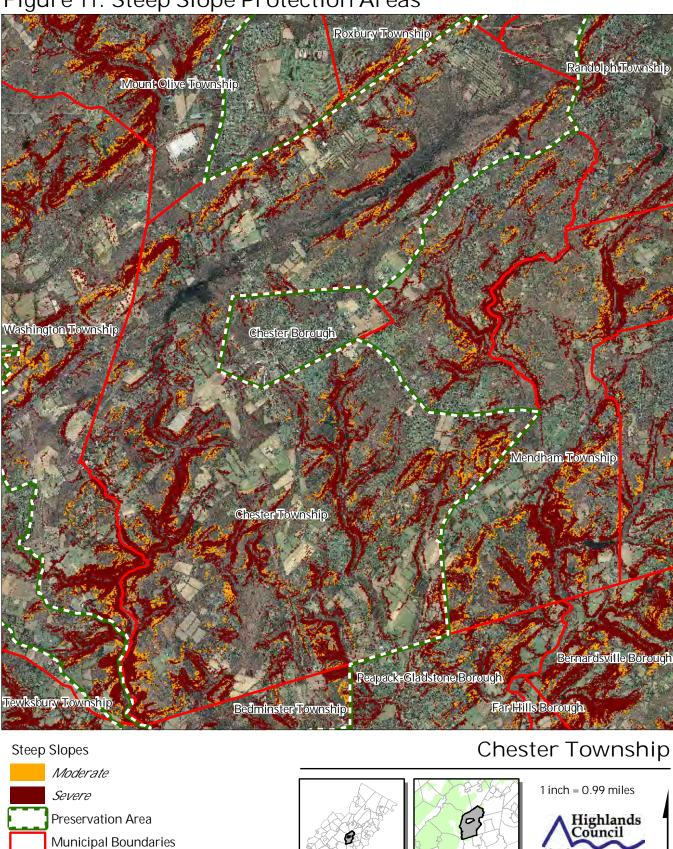


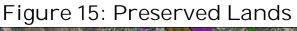
Figure 11: Steep Slope Protection Areas

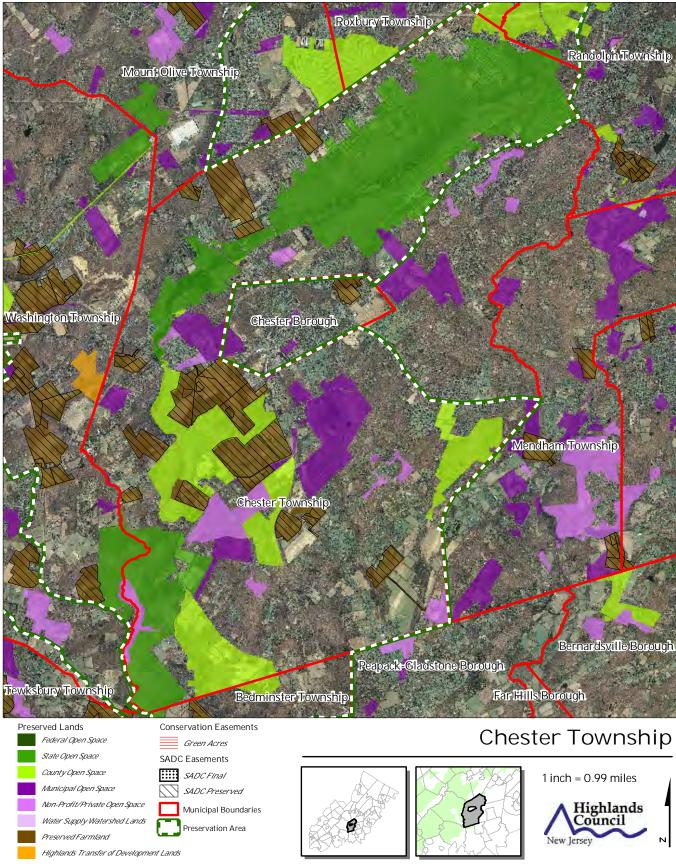




Figure 13: Significant Natural Areas

Figure 14: Vernal Pools Roxbury Township Randolph Township Mount Olive Township **Washington Township** Chester Borough Mendham Township Chester Township Bernardsville Borough Peapack-Gladstone Borough Tewksbury Township Bedminster Township Far Hills Borough Chester Township Vernal Pools + 1000ft Buffer Preservation Area 1 inch = 0.99 milesMunicipal Boundaries Highlands Council





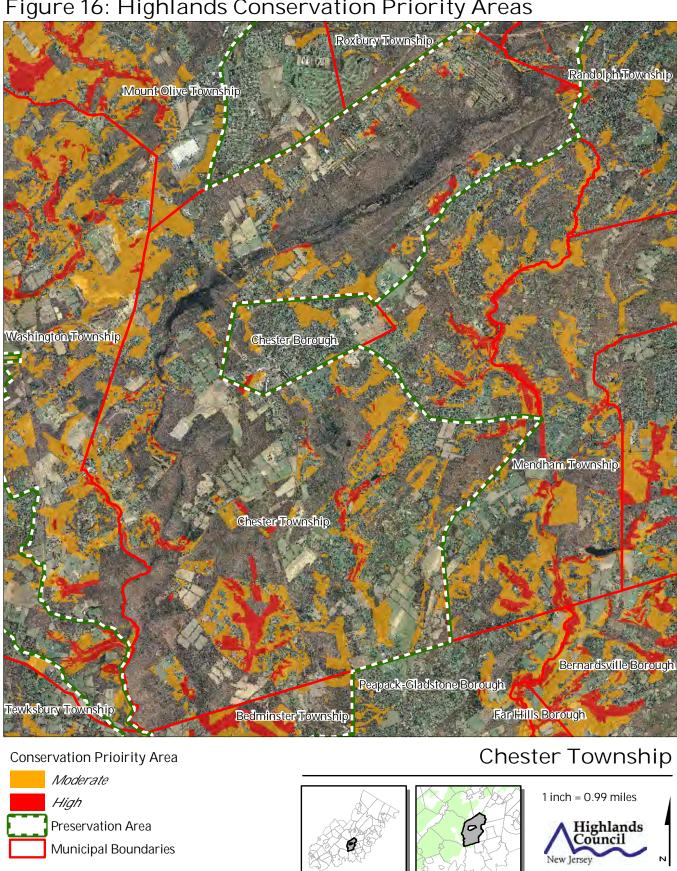
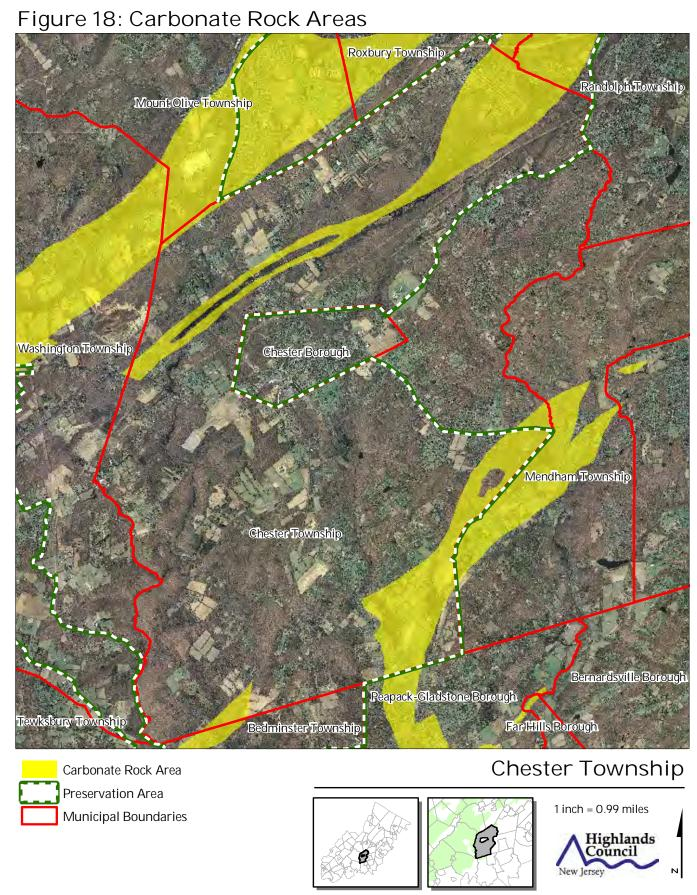
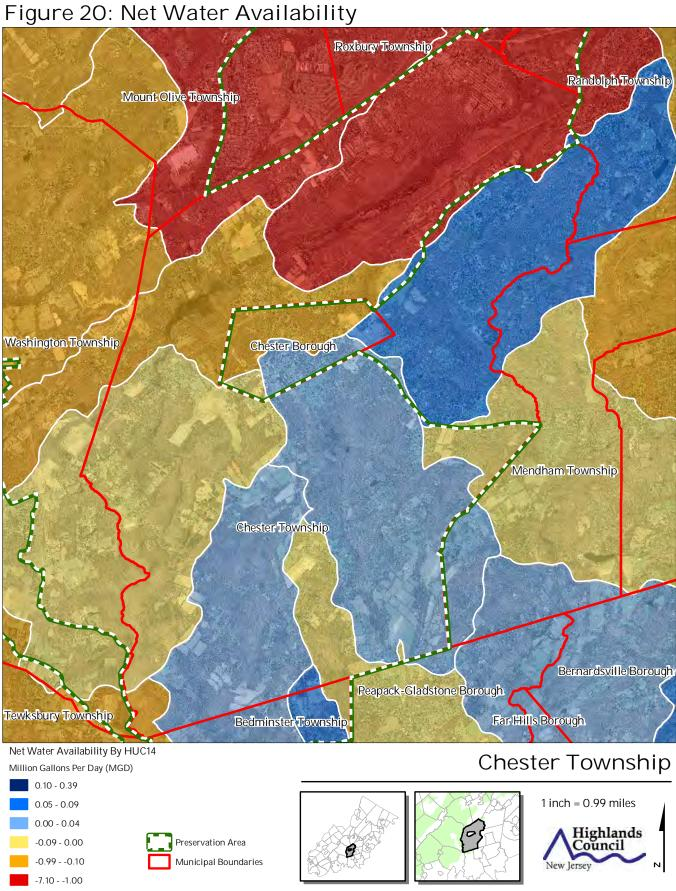


Figure 16: Highlands Conservation Priority Areas





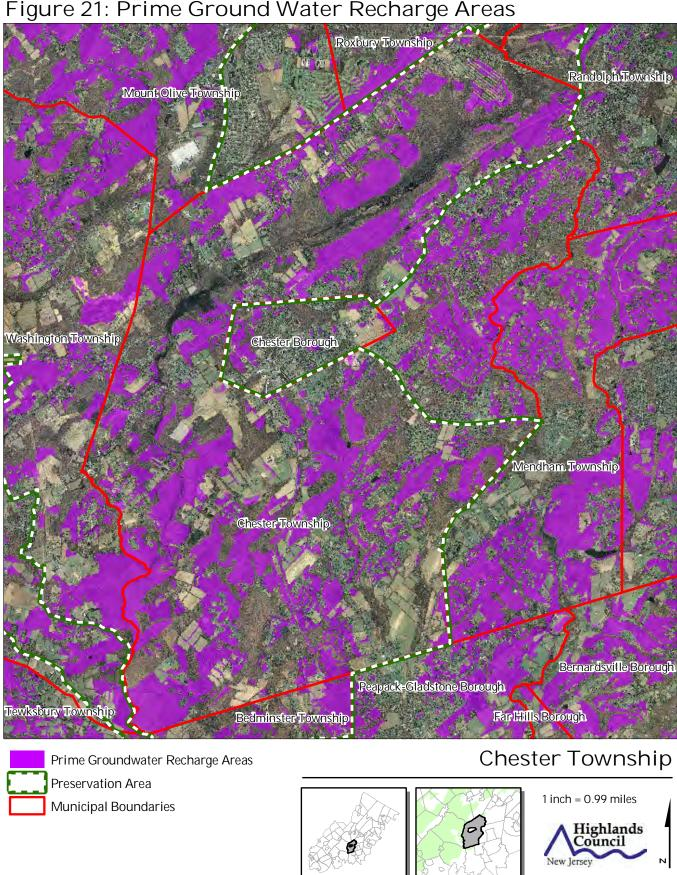
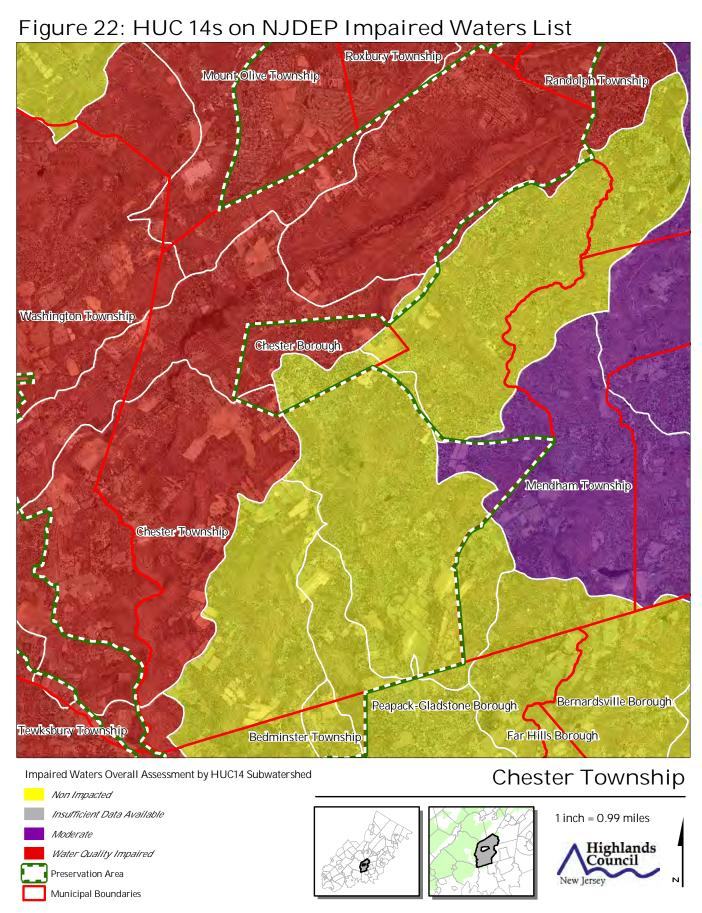


Figure 21: Prime Ground Water Recharge Areas



01/2013

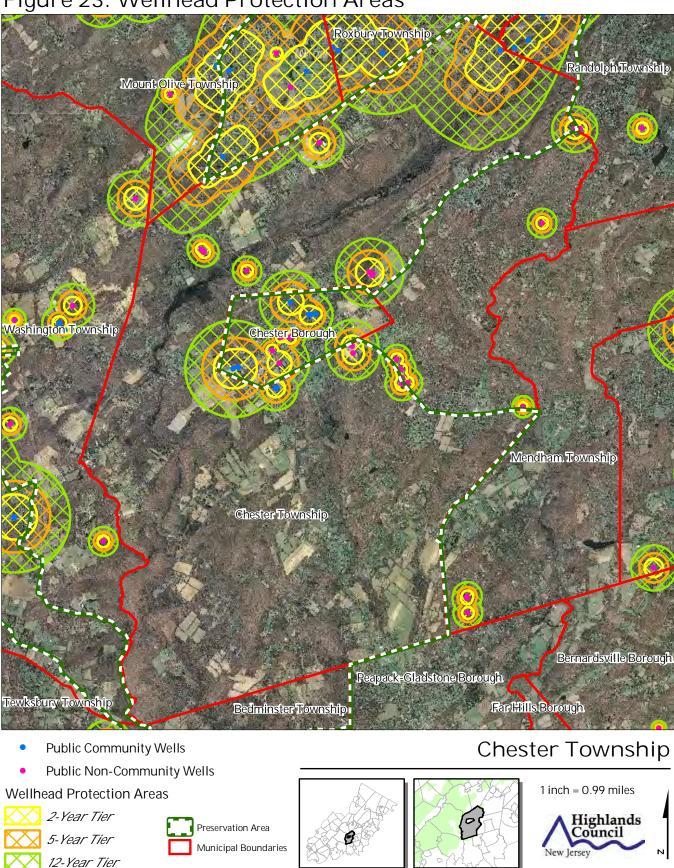


Figure 23: Wellhead Protection Areas

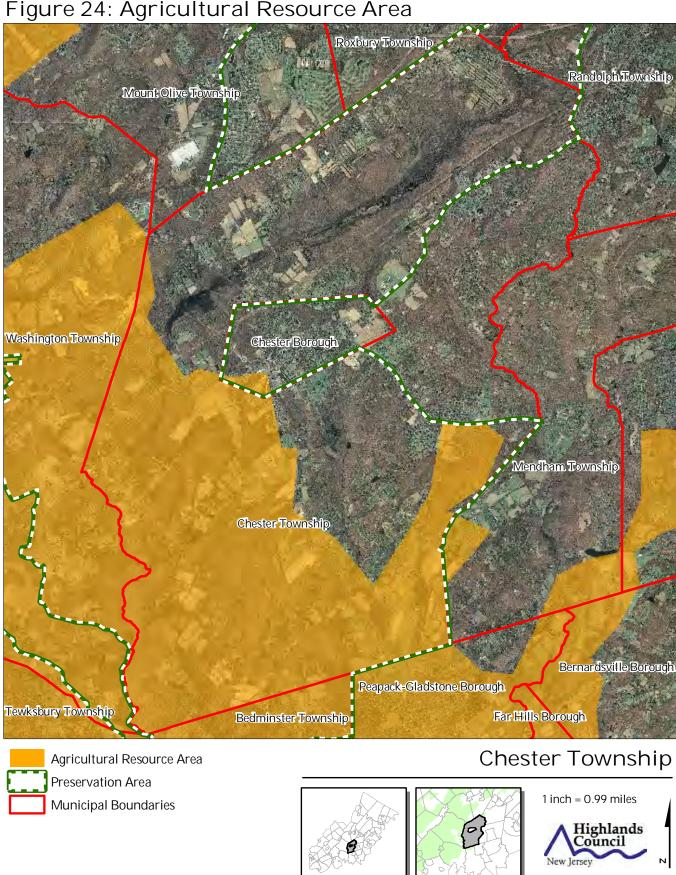
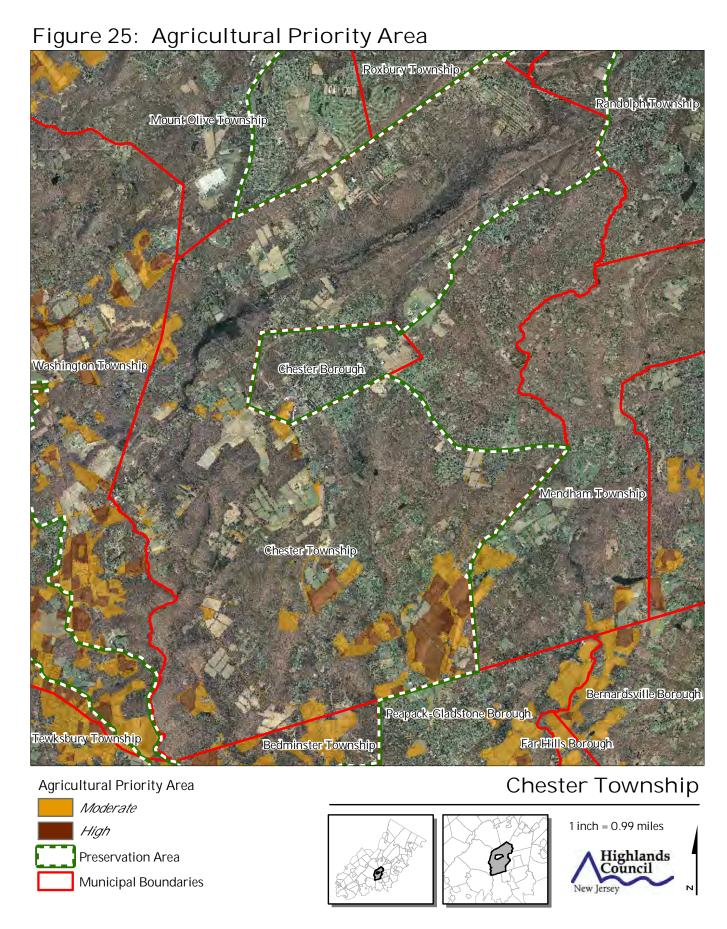
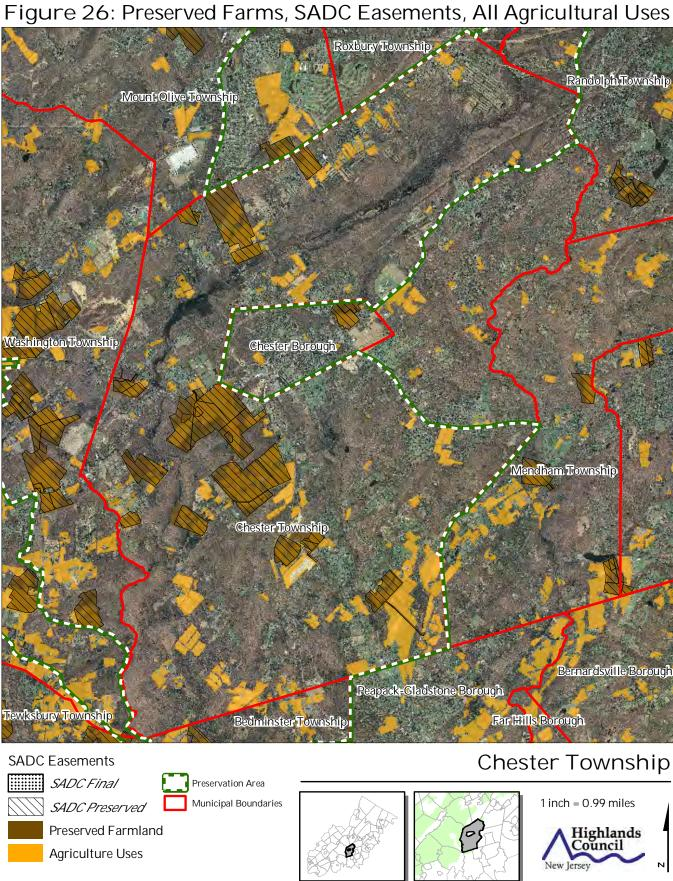


Figure 24: Agricultural Resource Area





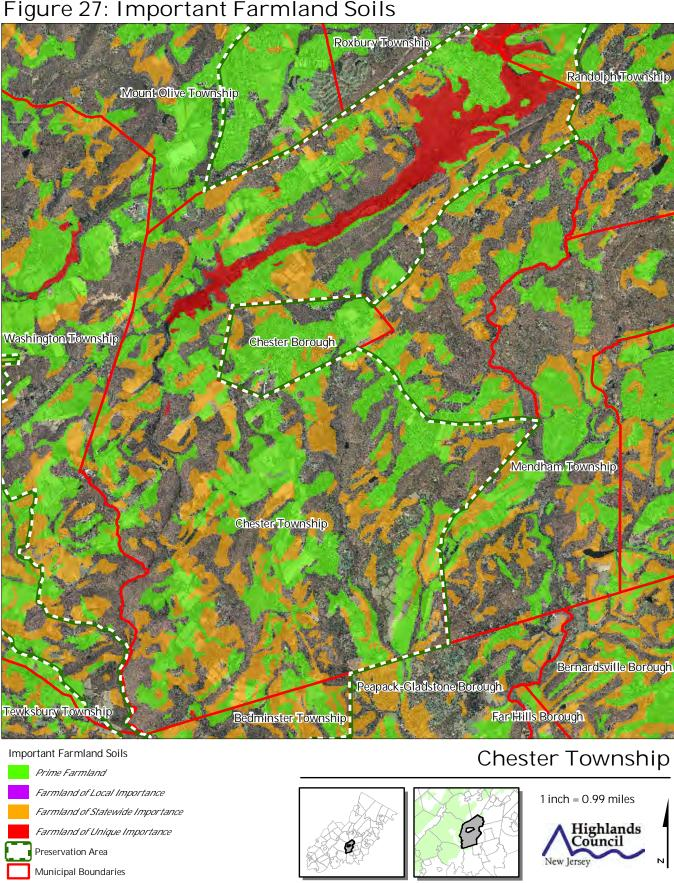
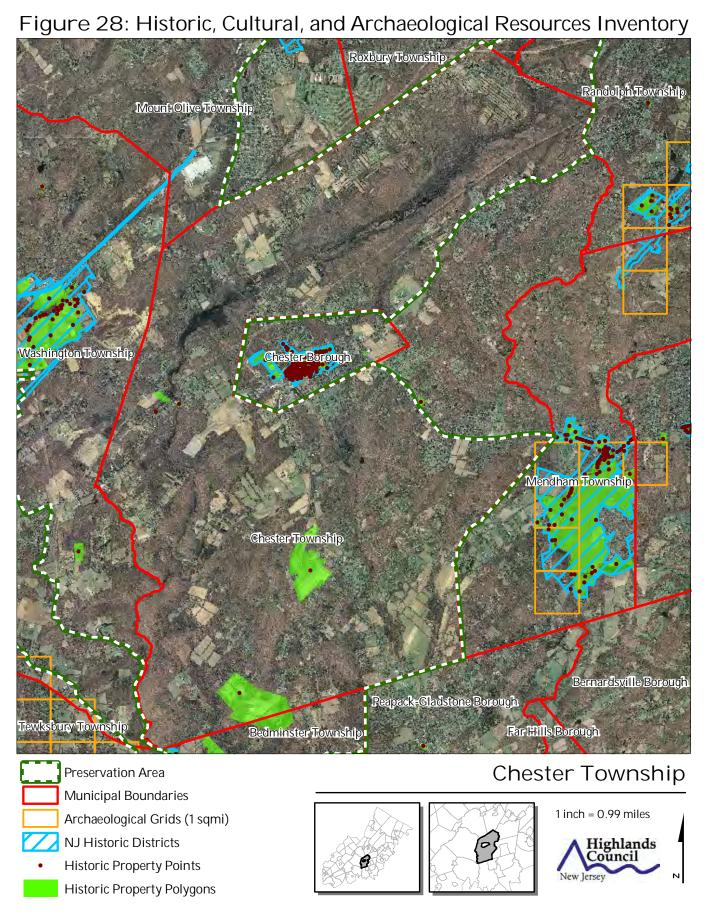


Figure 27: Important Farmland Soils



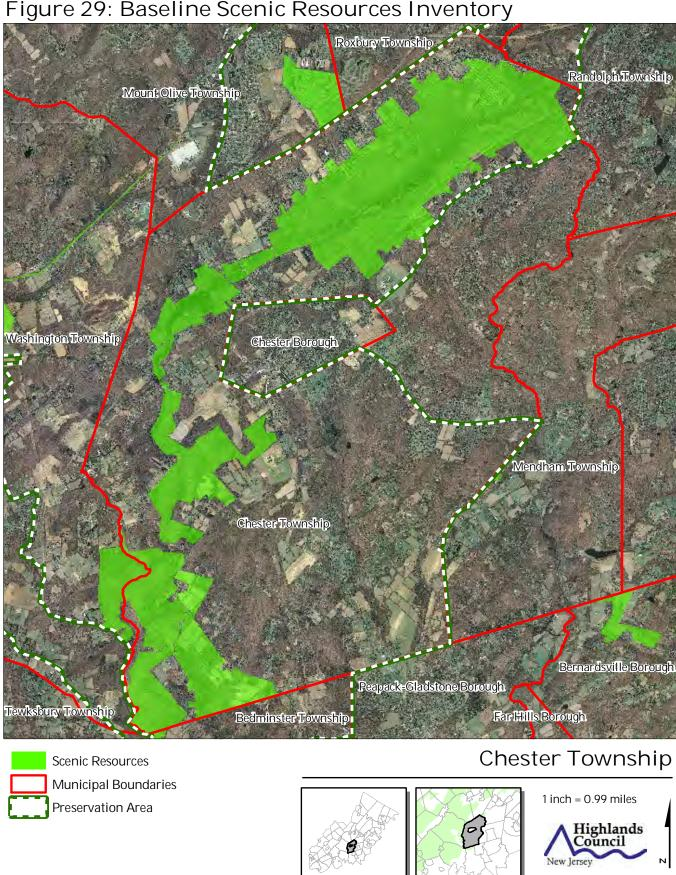
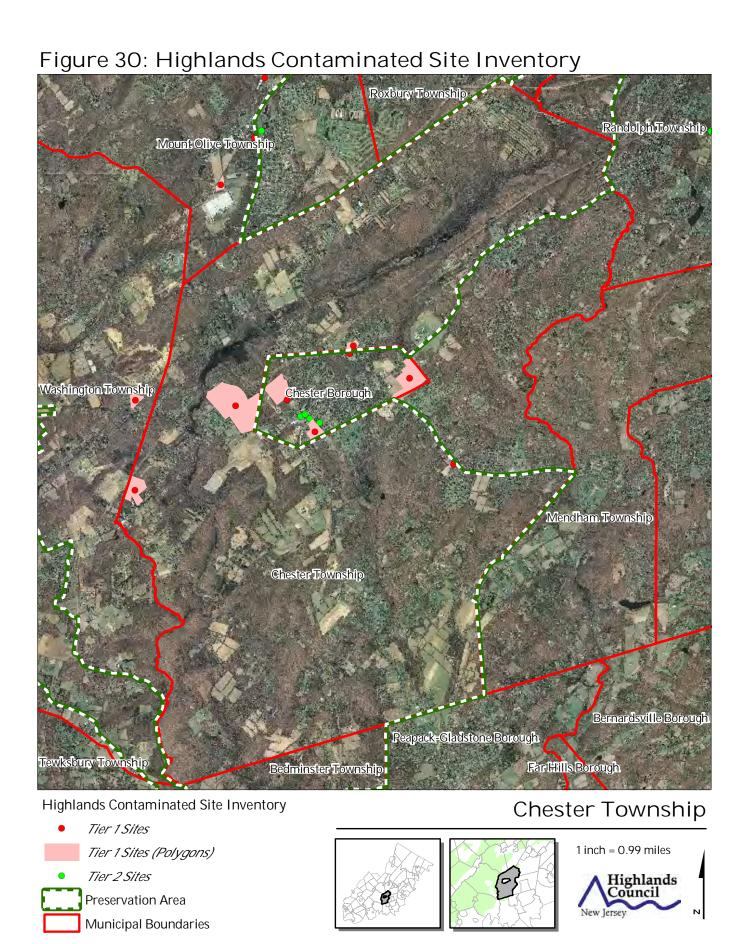
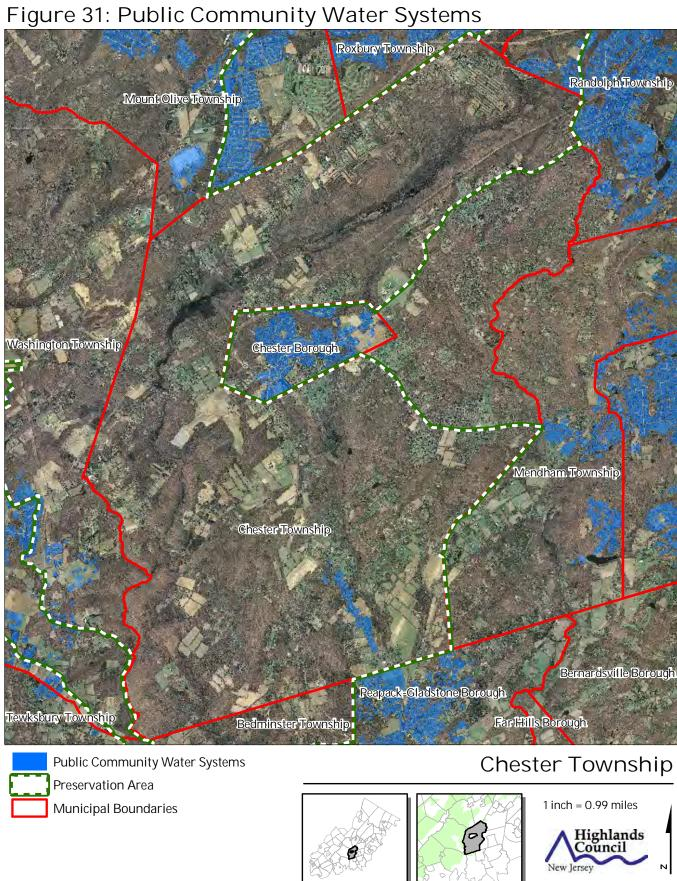


Figure 29: Baseline Scenic Resources Inventory





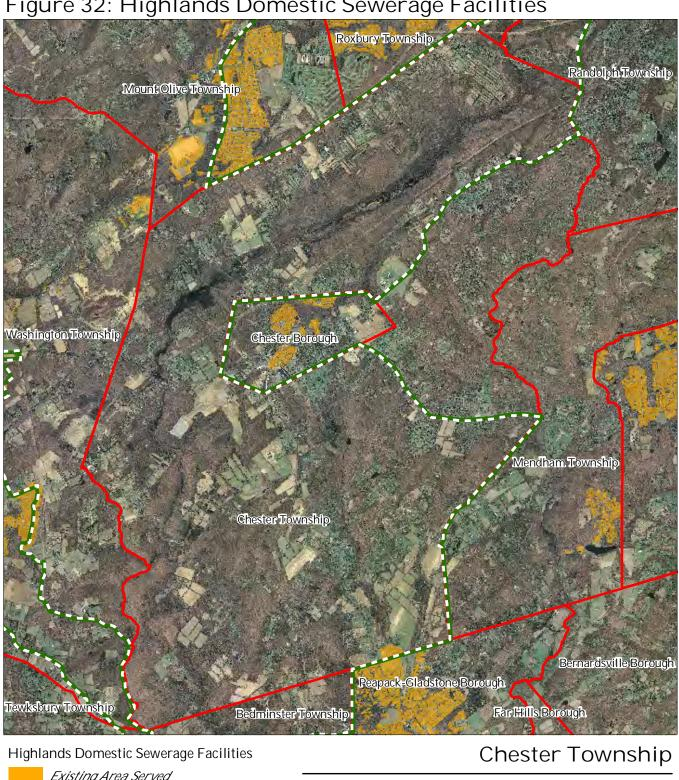
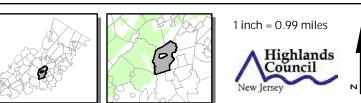
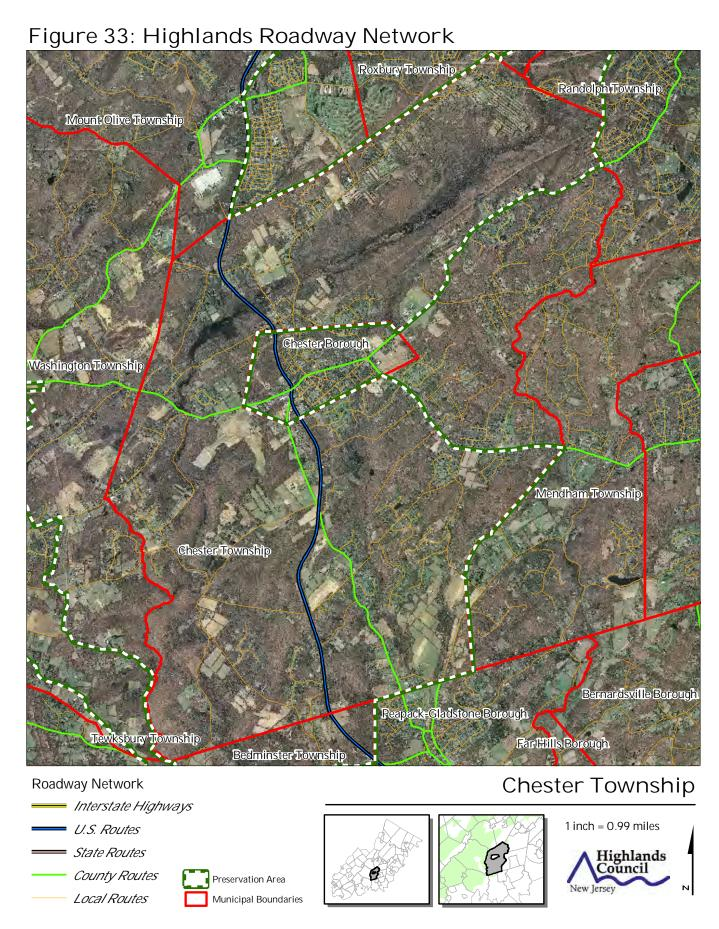


Figure 32: Highlands Domestic Sewerage Facilities

Existing Area Served Preservation Area Municipal Boundaries





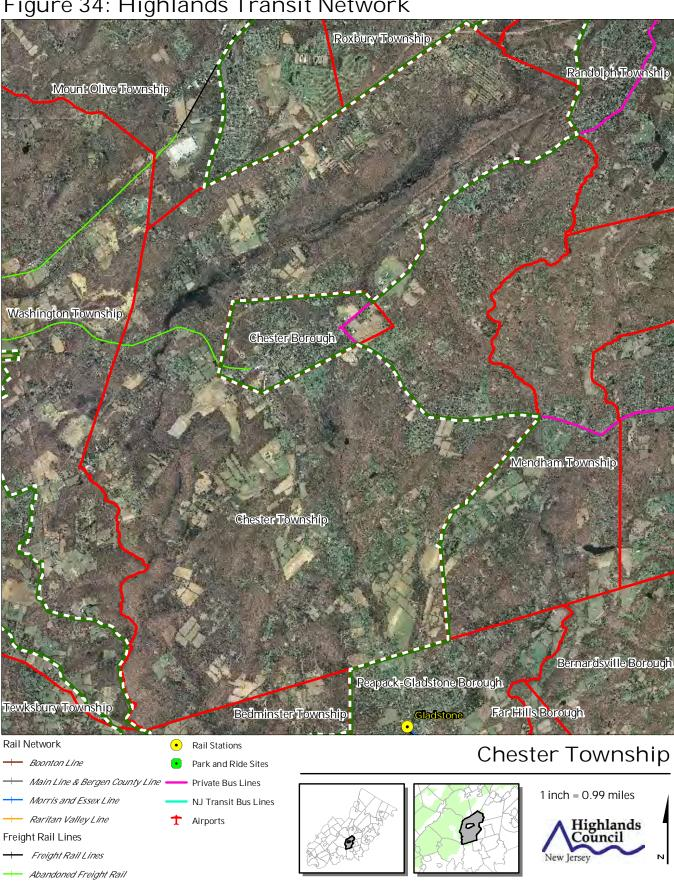


Figure 34: Highlands Transit Network