Exhibit A: Hckbg\]d'<][\`andgArea

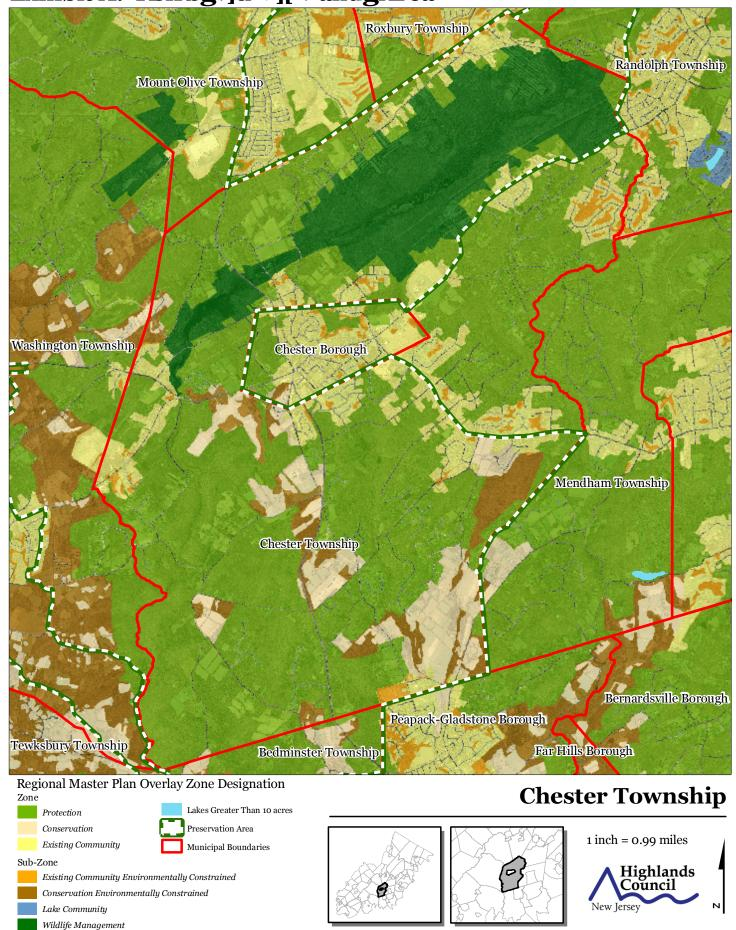
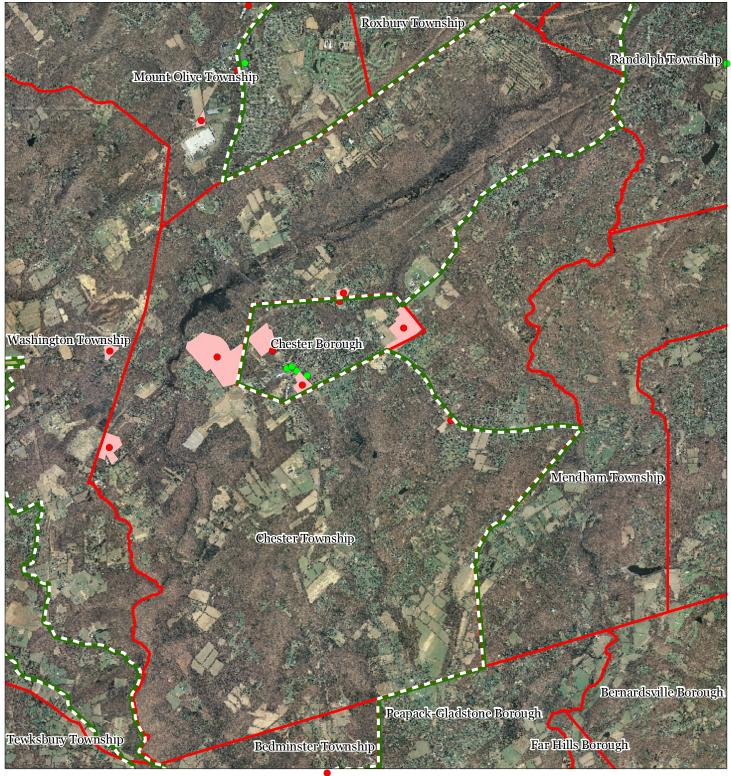
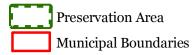


Exhibit B: Highlands Contaminated Site Inventory



Highlands Contaminated Site Inventory

- Tier 1 Sites
- Tier 1 Sites (Polygons)
- Tier 2 Sites



Chester Township







Exhibit C: Preserved Lands

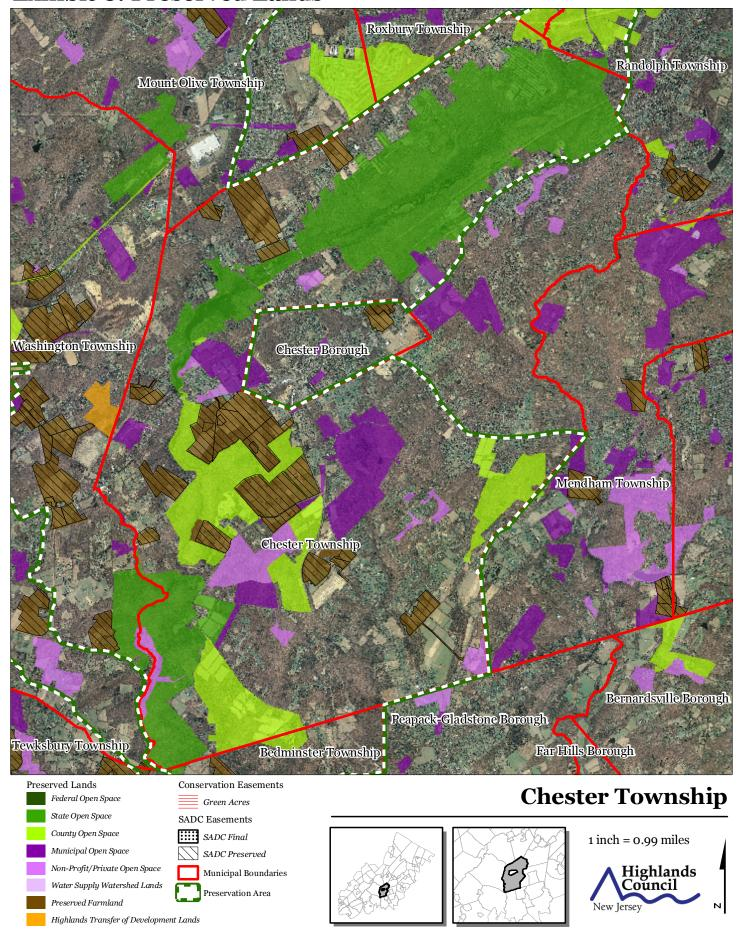
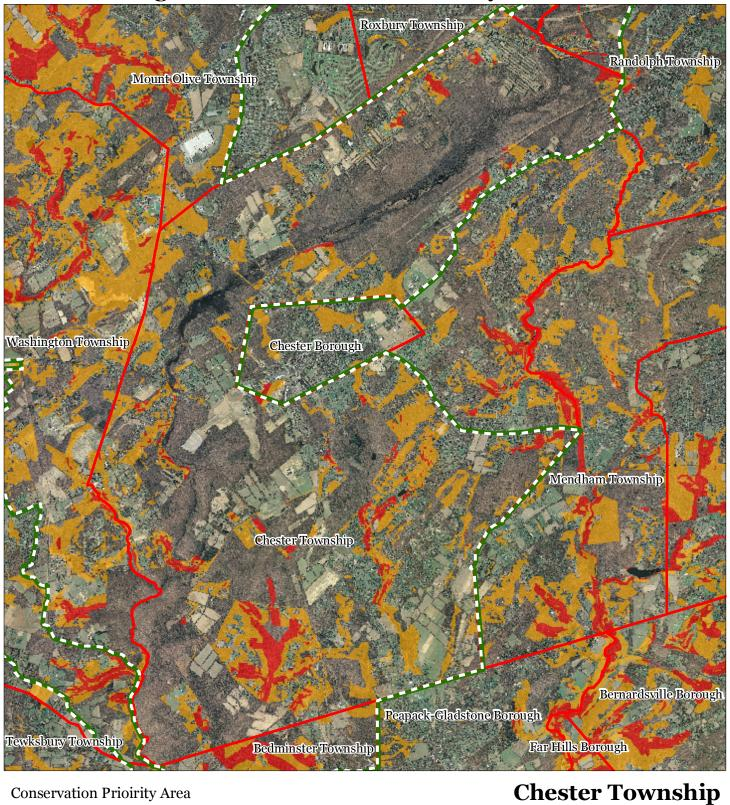
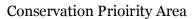


Exhibit D: Highlands Conservation Priority Areas





Municipal Boundaries

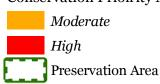
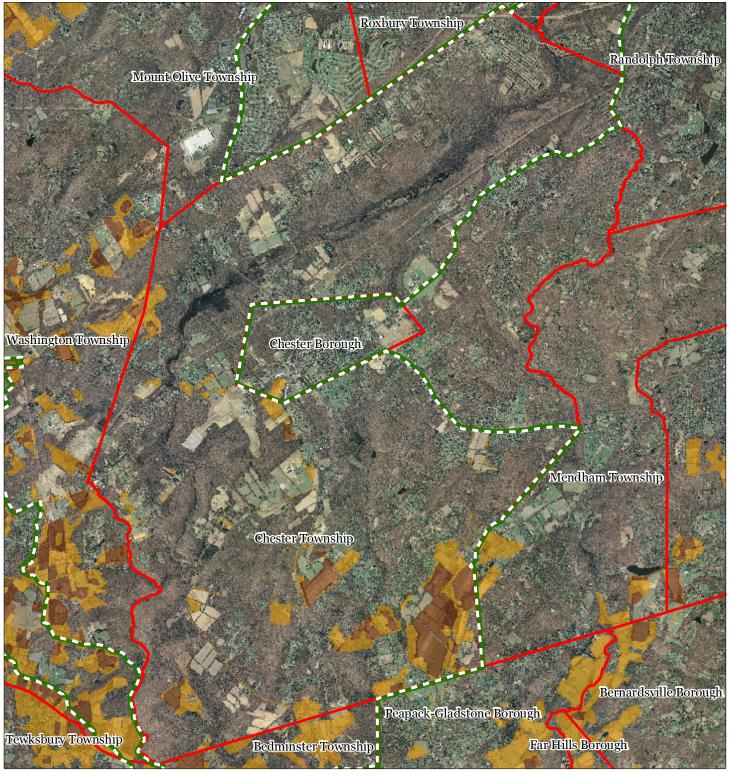




Exhibit E: Agricultural Priority Area







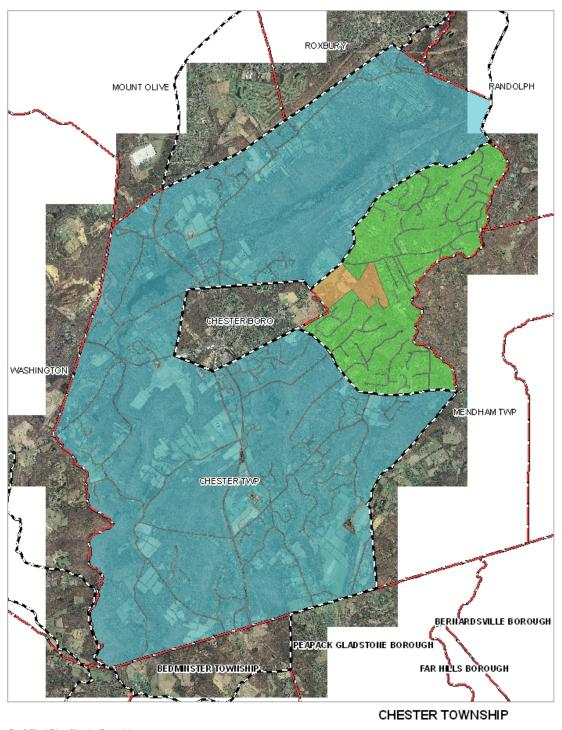
Municipal Boundaries

Chester Township





EXHIBIT F. SDRP PLANNING AREAS



Draft Final Plan Chester Township
Environmentally Sensitive
Local Park - Cross Acceptance
Highlands Preservation
Highlands Preservation Area





1 inch = 1.01 miles

Ritter & Plante Associates, LLC 4220 Main Street Philadelphia, PA 19127 July 9, 2009