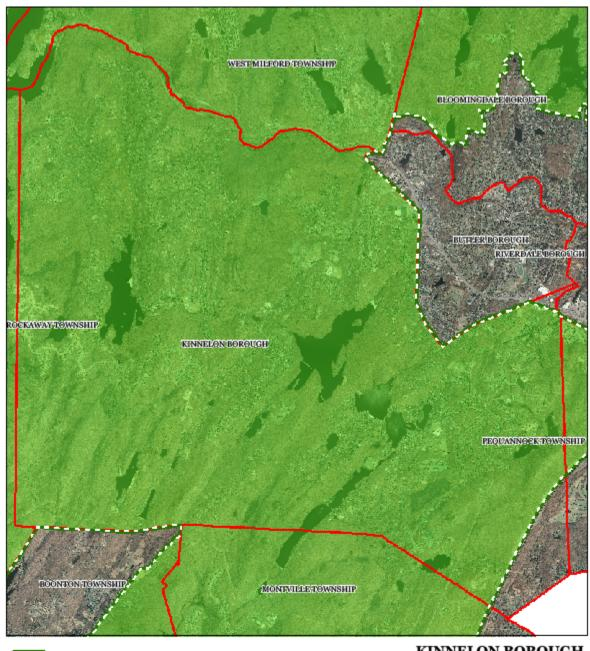

Exhibit A – Borough Highlands Area





KINNELON BOROUGH

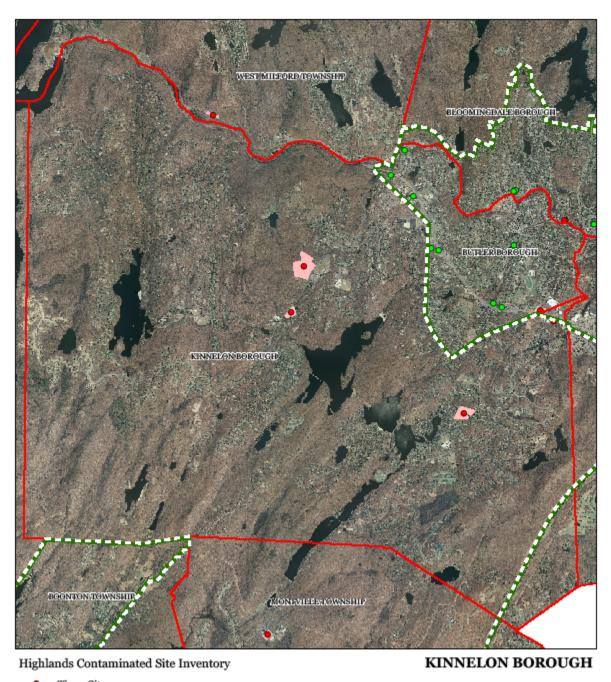






Exhibit B – Borough Land Use Inventory

Exhibit C – Highlands Contaminated Site Inventory



Tier 1 Sites
Tier 1 Sites (Polygons)
Tier 2 Sites
Preservation Area
Municipal Boundaries







Exhibit D – Reserved

Exhibit E – Forest Resource Area

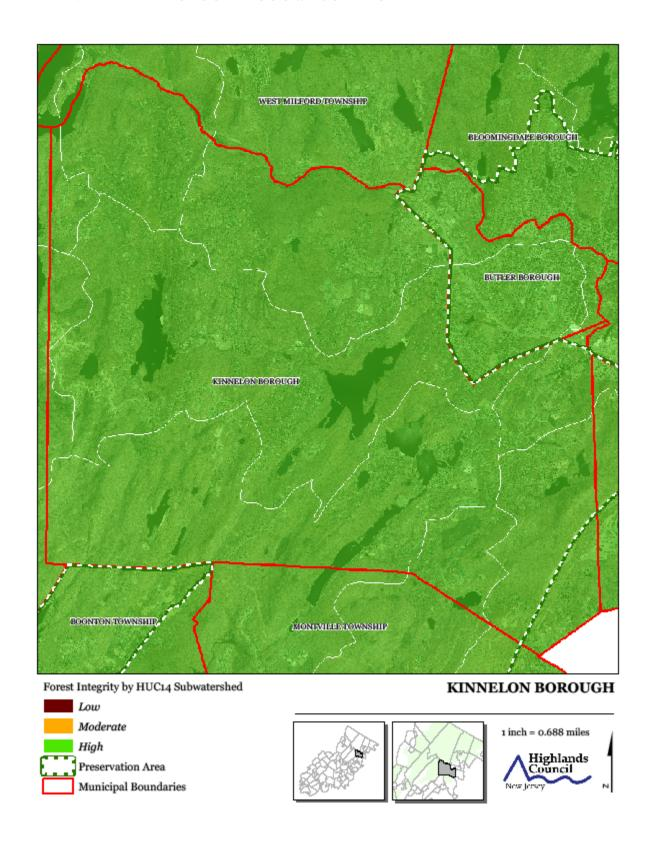


Exhibit F – Total Forest Area

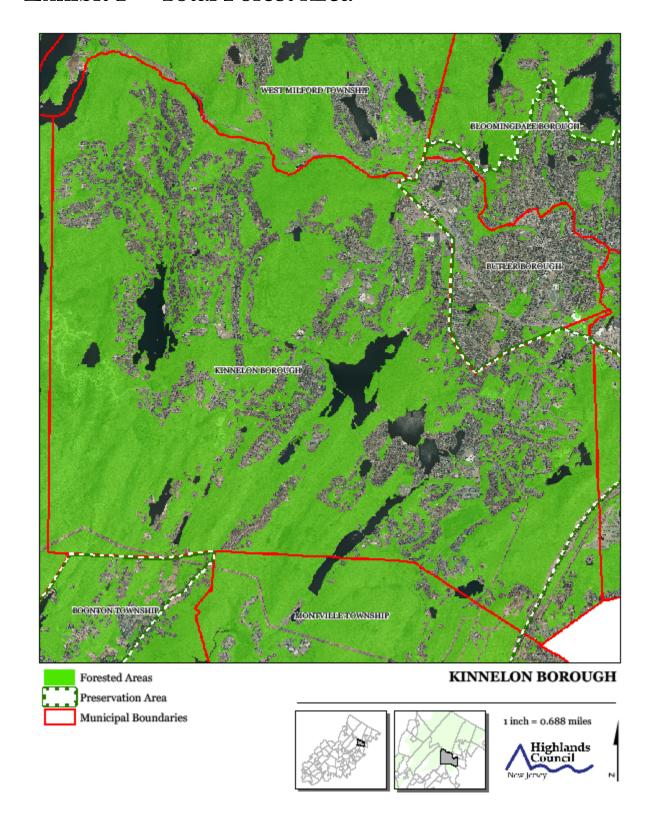


Exhibit G - Forest Subwatersheds

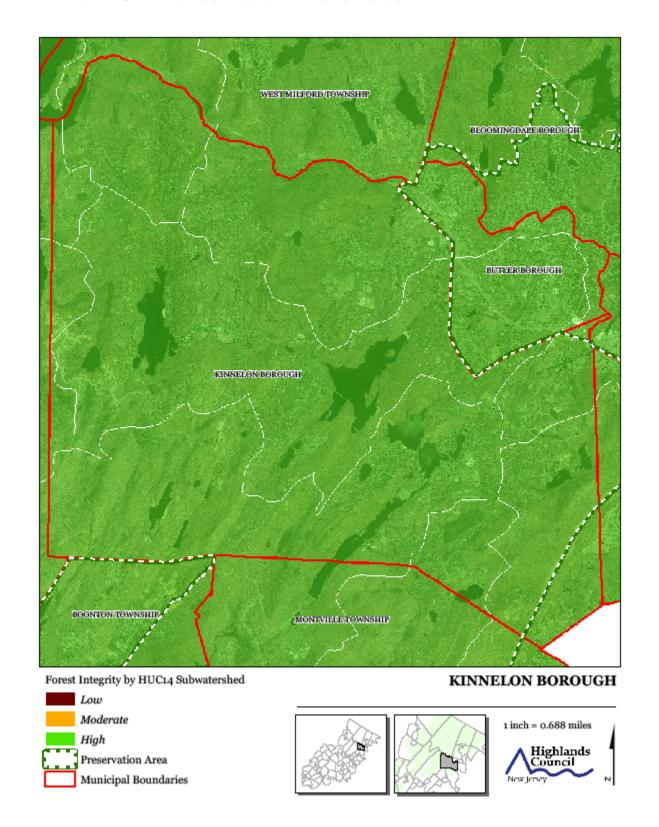


Exhibit H - Highlands Open Waters

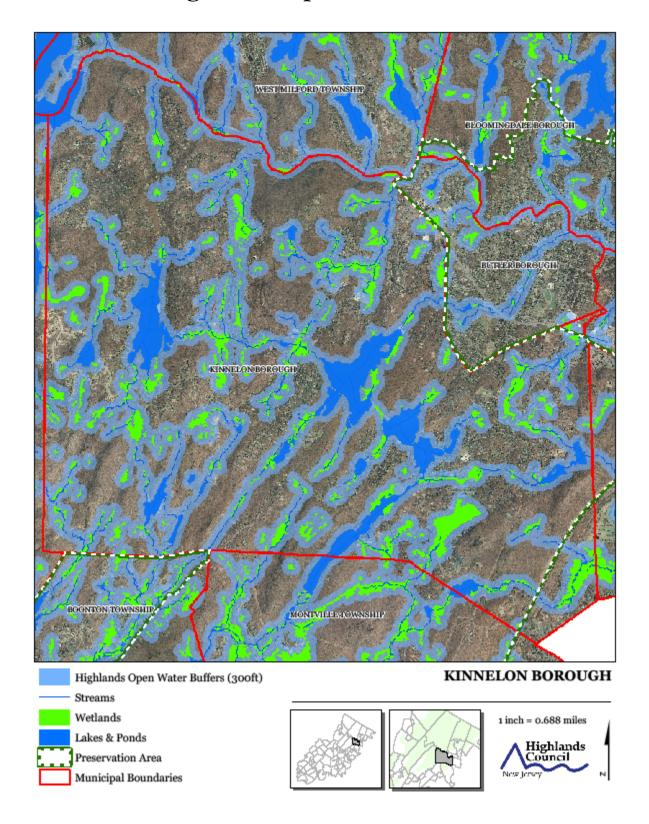


Exhibit I - Highlands Riparian Areas

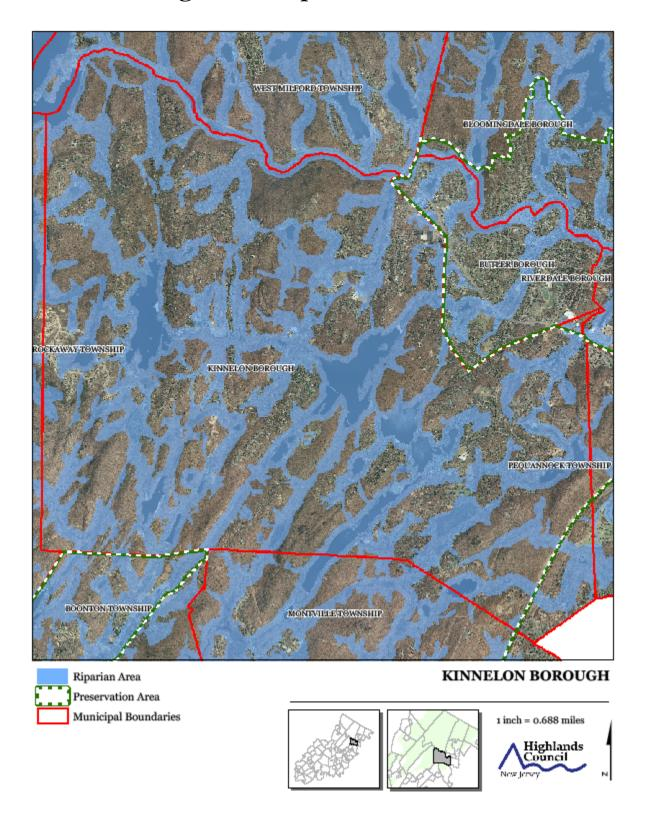


Exhibit J - Watershed Values

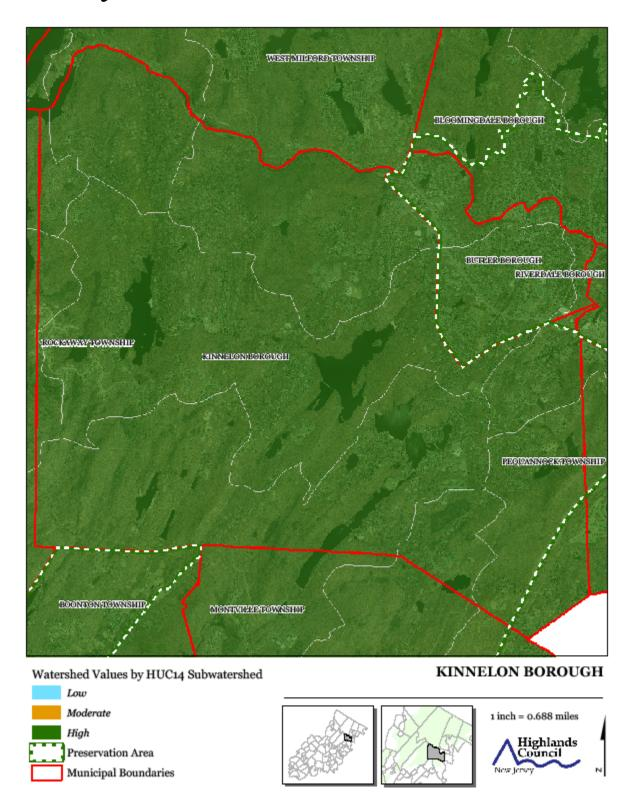


Exhibit K - Riparian Integrity

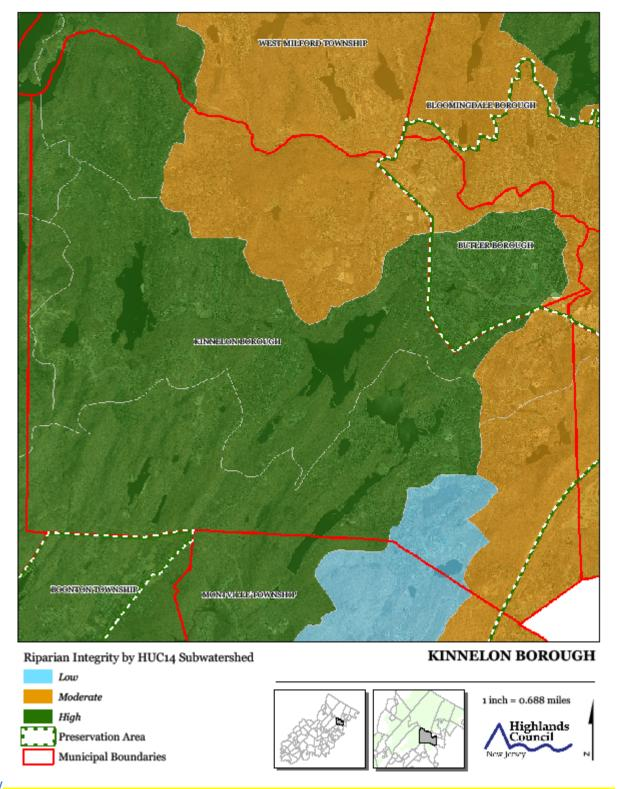


Exhibit L - Steep Slope Protection Areas

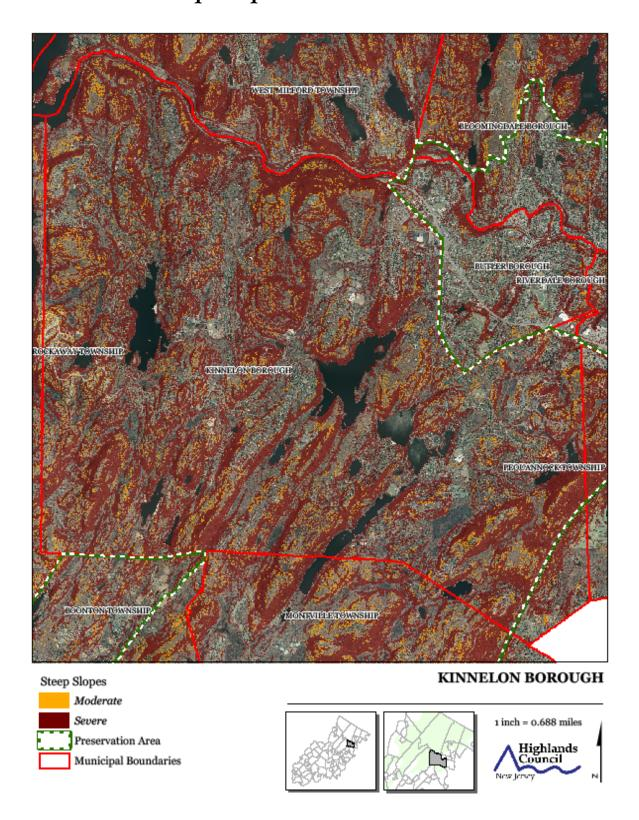


Exhibit M - Critical Wildlife Habitat

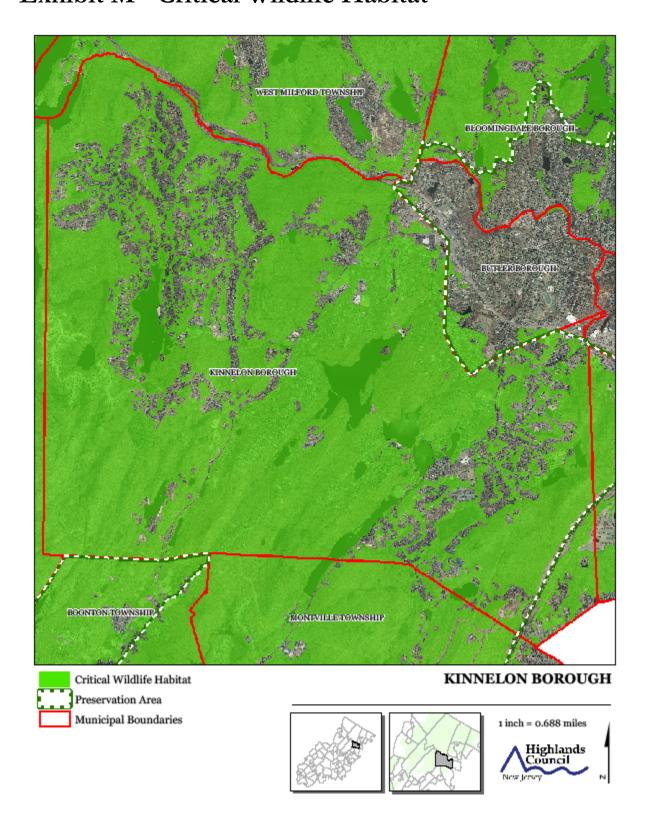


Exhibit N - Reserved

Exhibit O - Vernal Pools

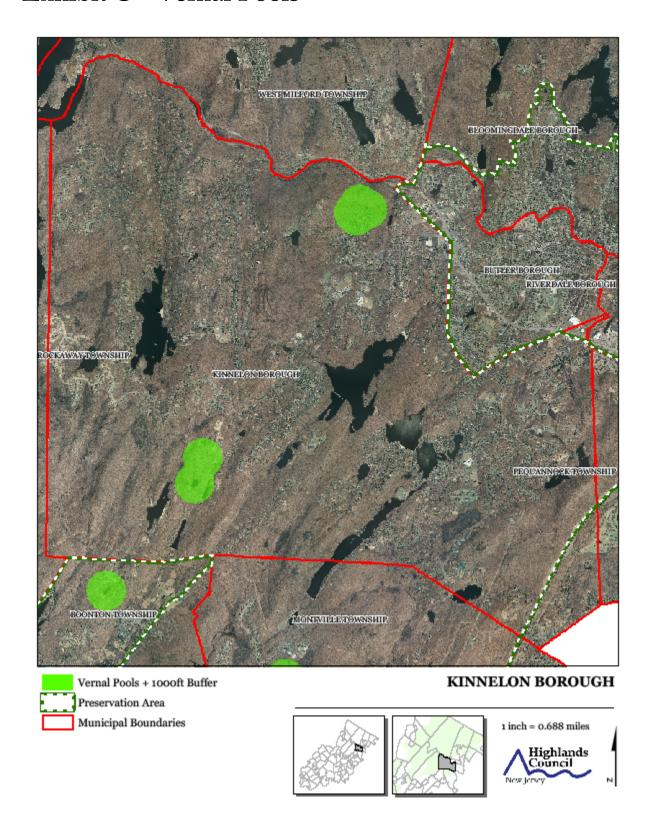


Exhibit P - Reserved

Exhibit Q - Lake Management Area

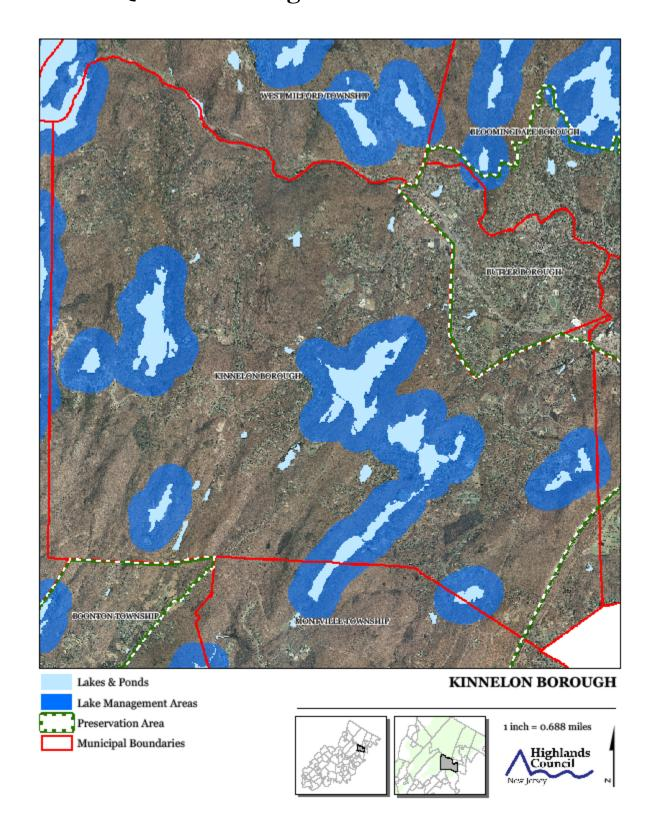


Exhibit R - Net Water Availability

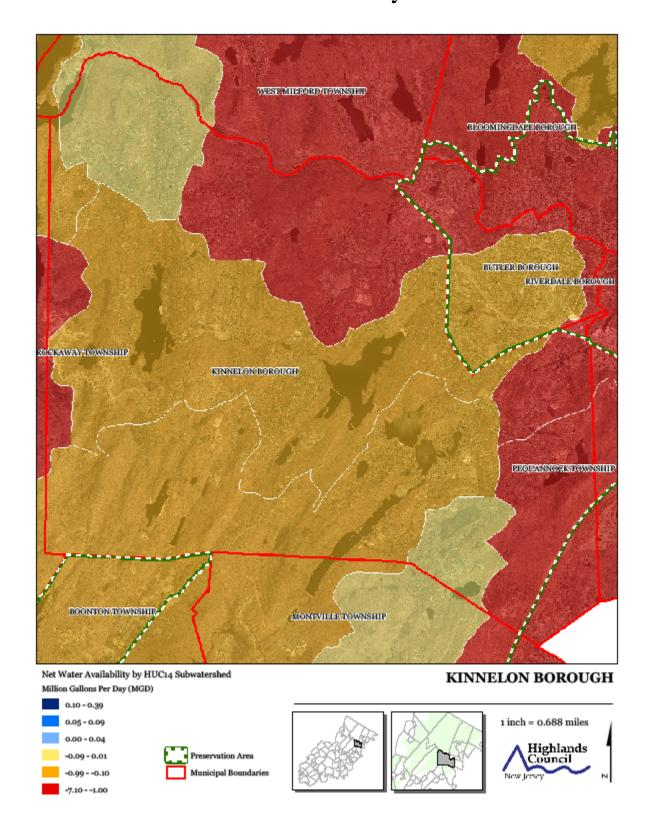


Exhibit S - Prime Ground Water Recharge Areas

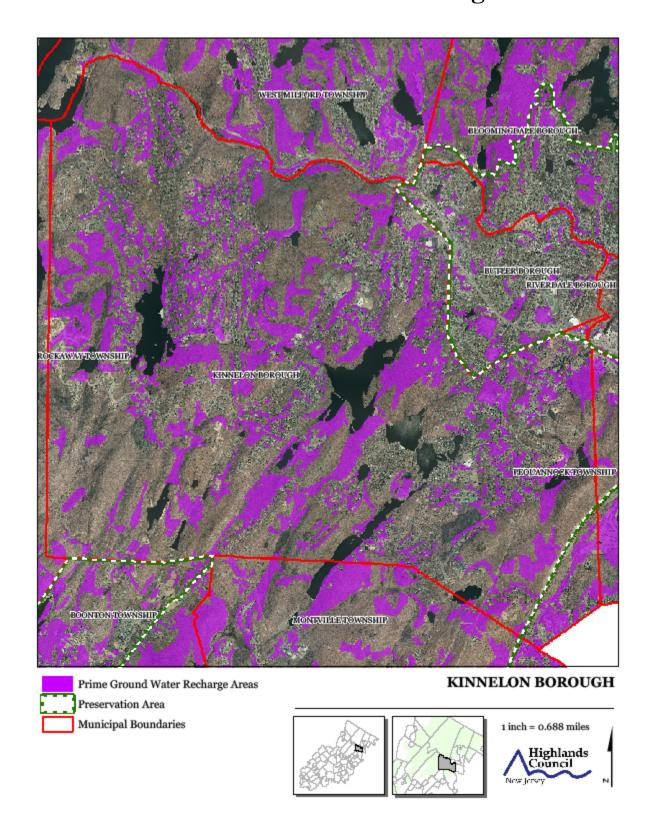


Exhibit T - HUC 14s on NJDEP Impaired Waters List

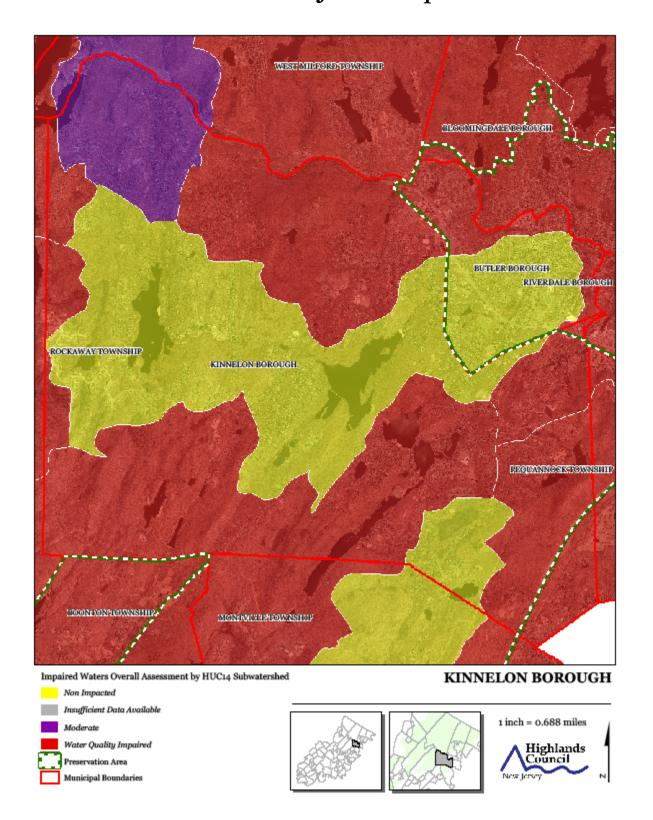
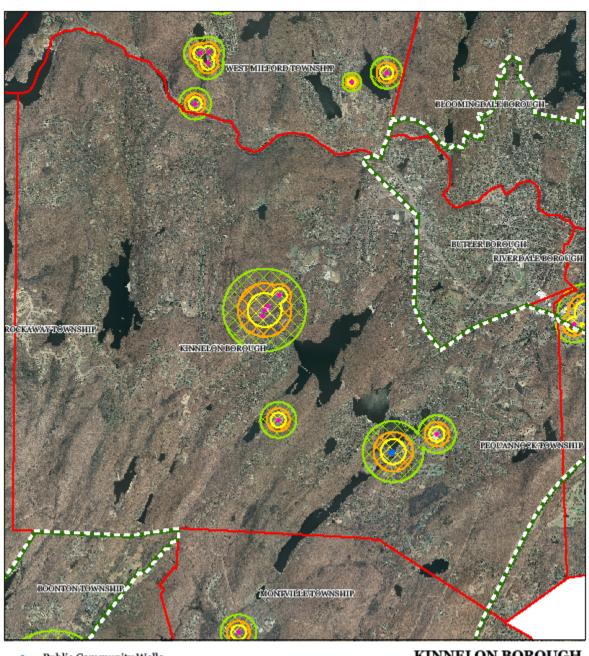


Exhibit U - Wellhead Protection Areas



- Public Community Wells
- Non-Public Community Wells

Wellhead Protection Areas







KINNELON BOROUGH





Exhibit V- Public Community Waster Systems Map

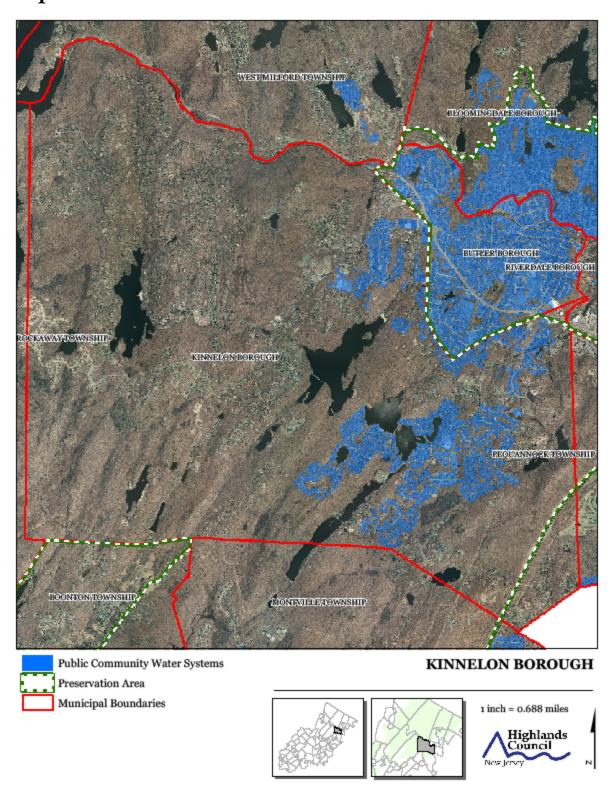
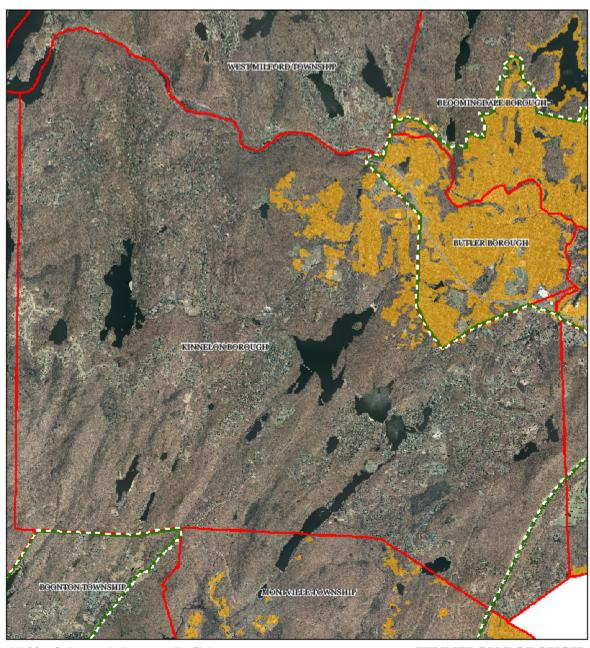
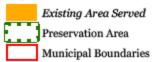


Exhibit W – Highlands Domestic Sewerage Facilities Map



Highlands Domestic Sewerage Facilities



KINNELON BOROUGH





Exhibit X – Reserved

Exhibit Y – Highlands Roadway Network

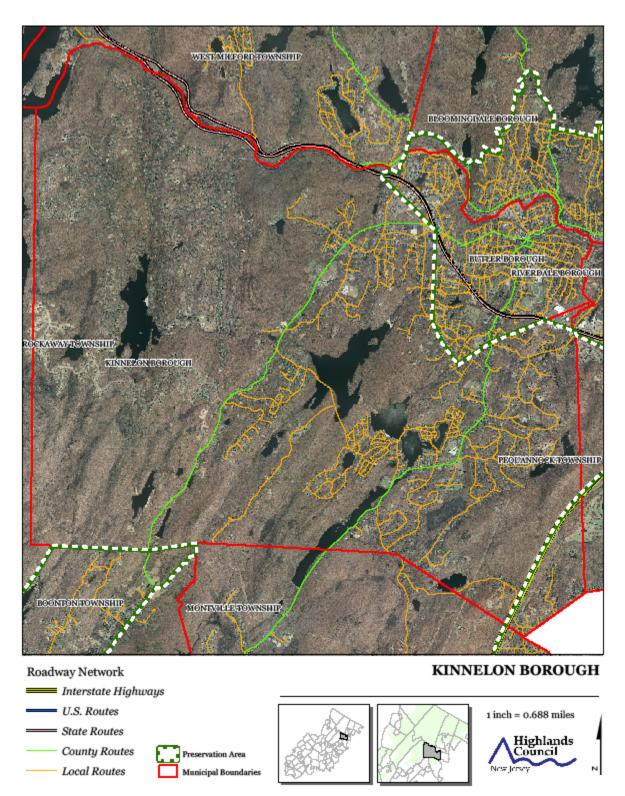


Exhibit Z – Highlands Transit Network

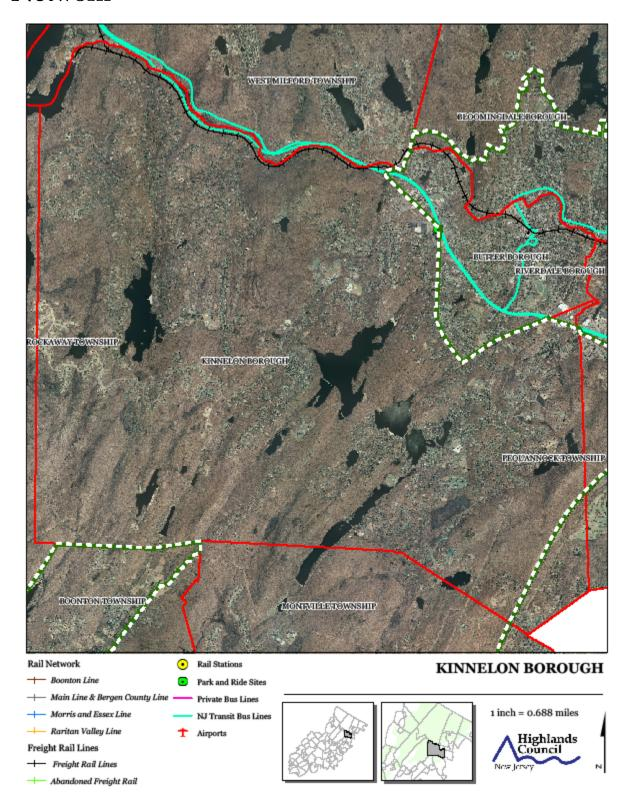


Exhibit AA – Preserved Lands

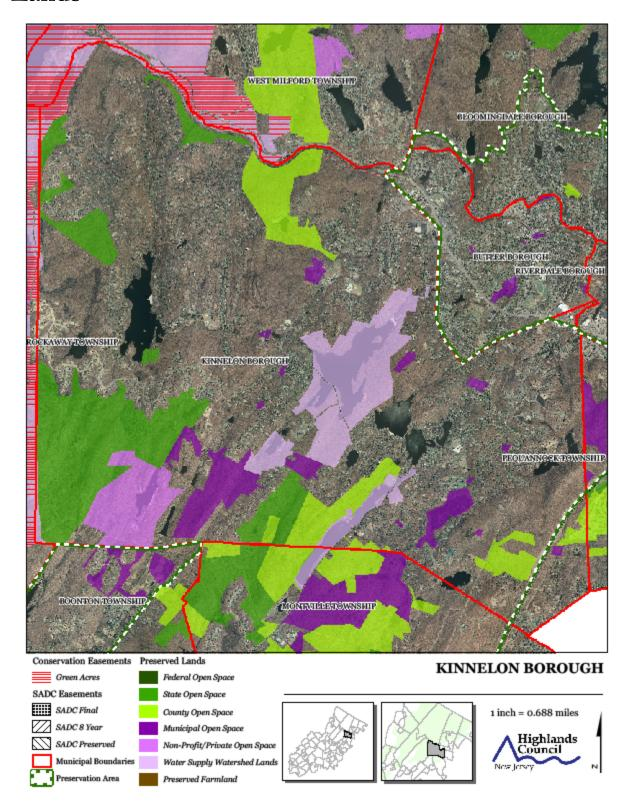


Exhibit BB – Highlands Conservation Priority Areas

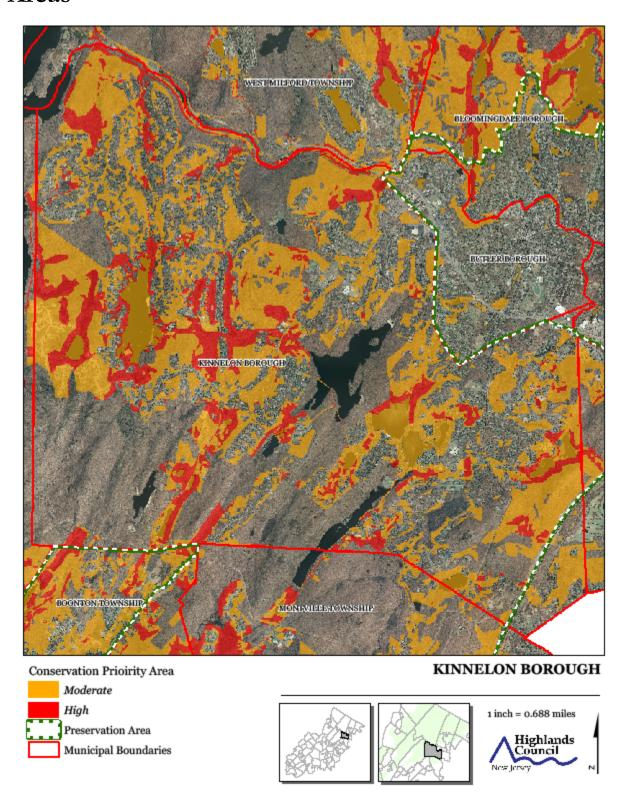
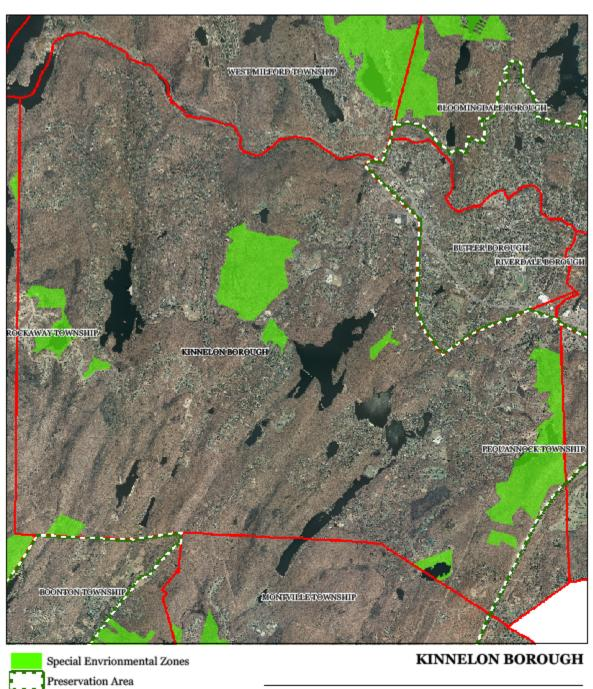


Exhibit CC – Highlands Special Environmental Zone



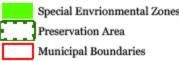






Exhibit DD - Preserved Farms, SADC Easements, All Agricultural

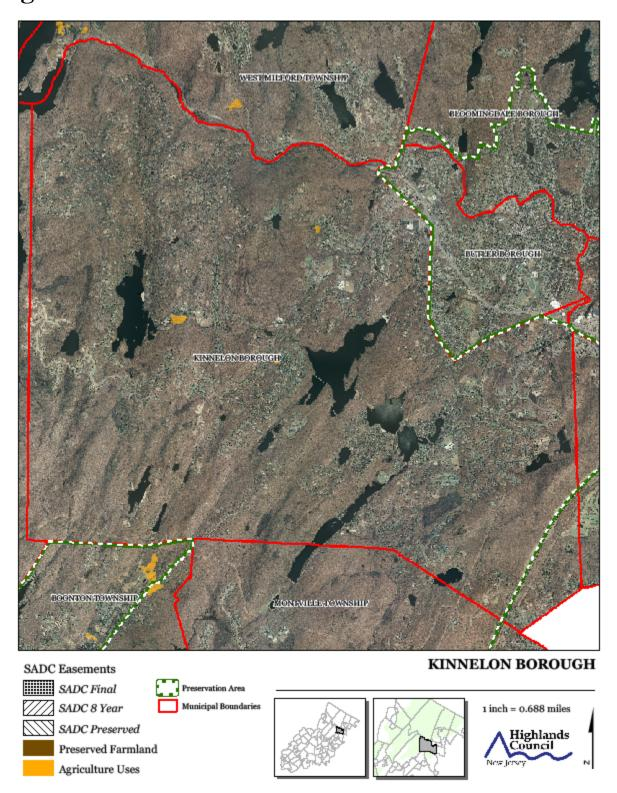


Exhibit EE - Important Farmland Soils

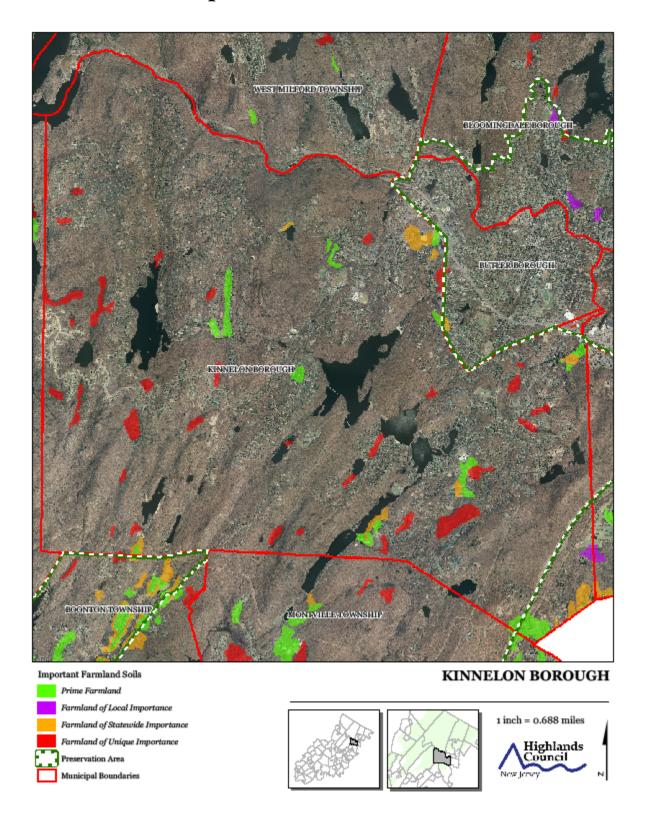


Exhibit FF - Reserved

Exhibit GG - Reserved

Exhibit HH - Historic, Cultural and Archeological Resources Inventory

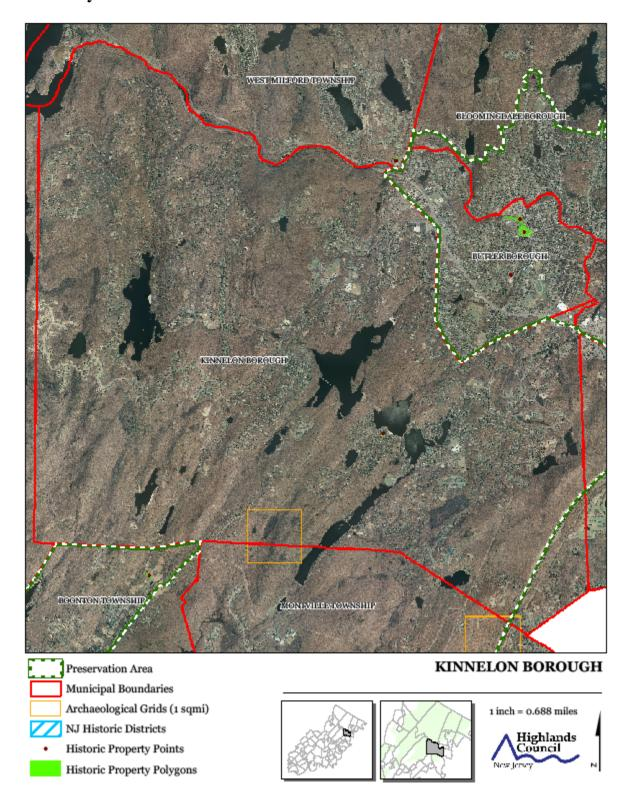


Exhibit II - Baseline Scenic Resources Inventory

