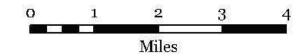


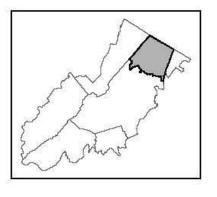
Passaic County Master Plan Highlands Element Exhibit A Preservation Area

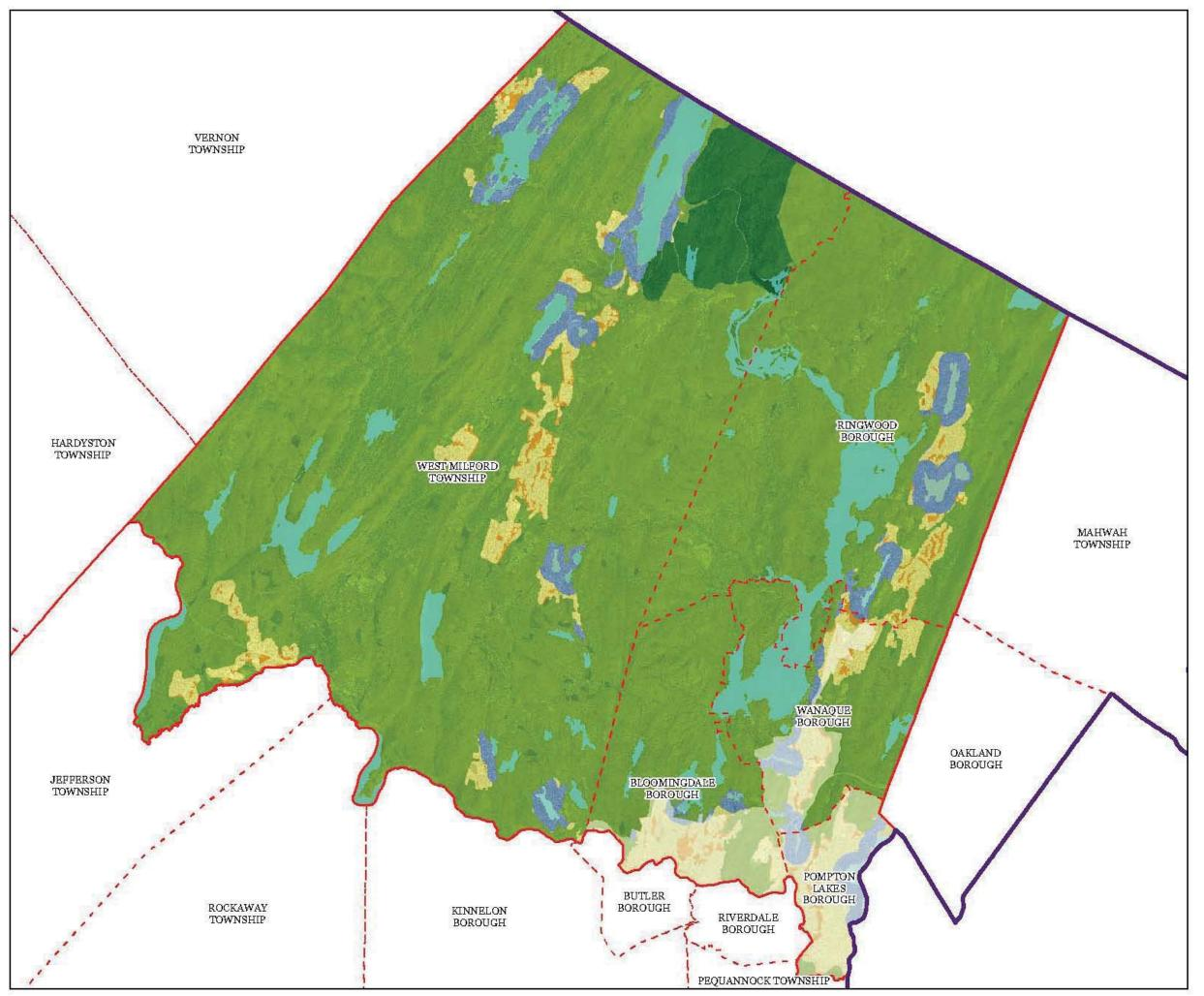


The County of Passaic has not petitioned for Plan Conformance for the Planning Area, and therefore any Planning Area information provided in this document is provided for informational purposes only.







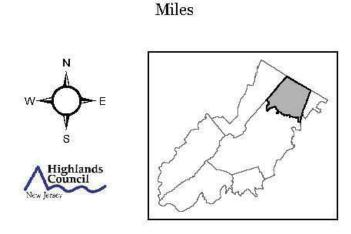


Passaic County Master Plan Highlands Element Exhibit B

Land Use Capability Map Zones



The County of Passaic has not petitioned for Plan Conformance for the Planning Area, and therefore any Planning Area information provided in this document is provided for informational purposes only.



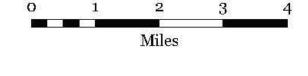


Passaic County Master Plan Highlands Element Exhibit C

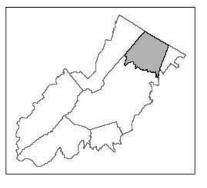
HUC 14 Subwatershed Boundaries

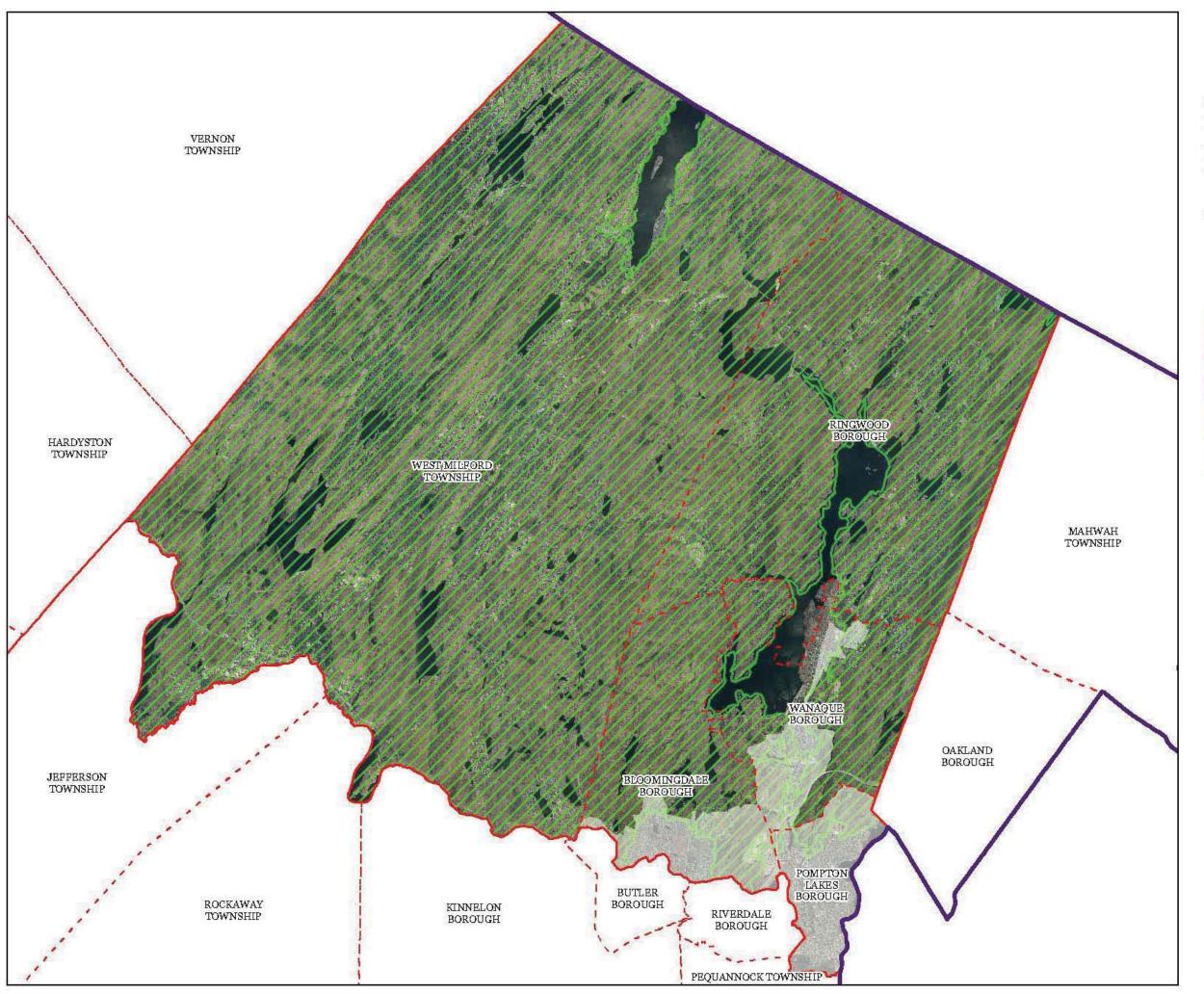


The County of Passaic has not petitioned for Plan Conformance for the Planning Area, and therefore any Planning Area information provided in this document is provided for informational purposes only.







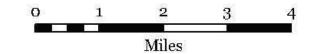


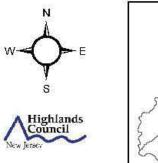
Passaic County Master Plan **Highlands Element** Exhibit D

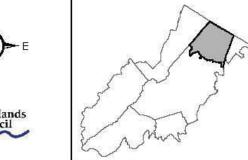
Forest Resource Area

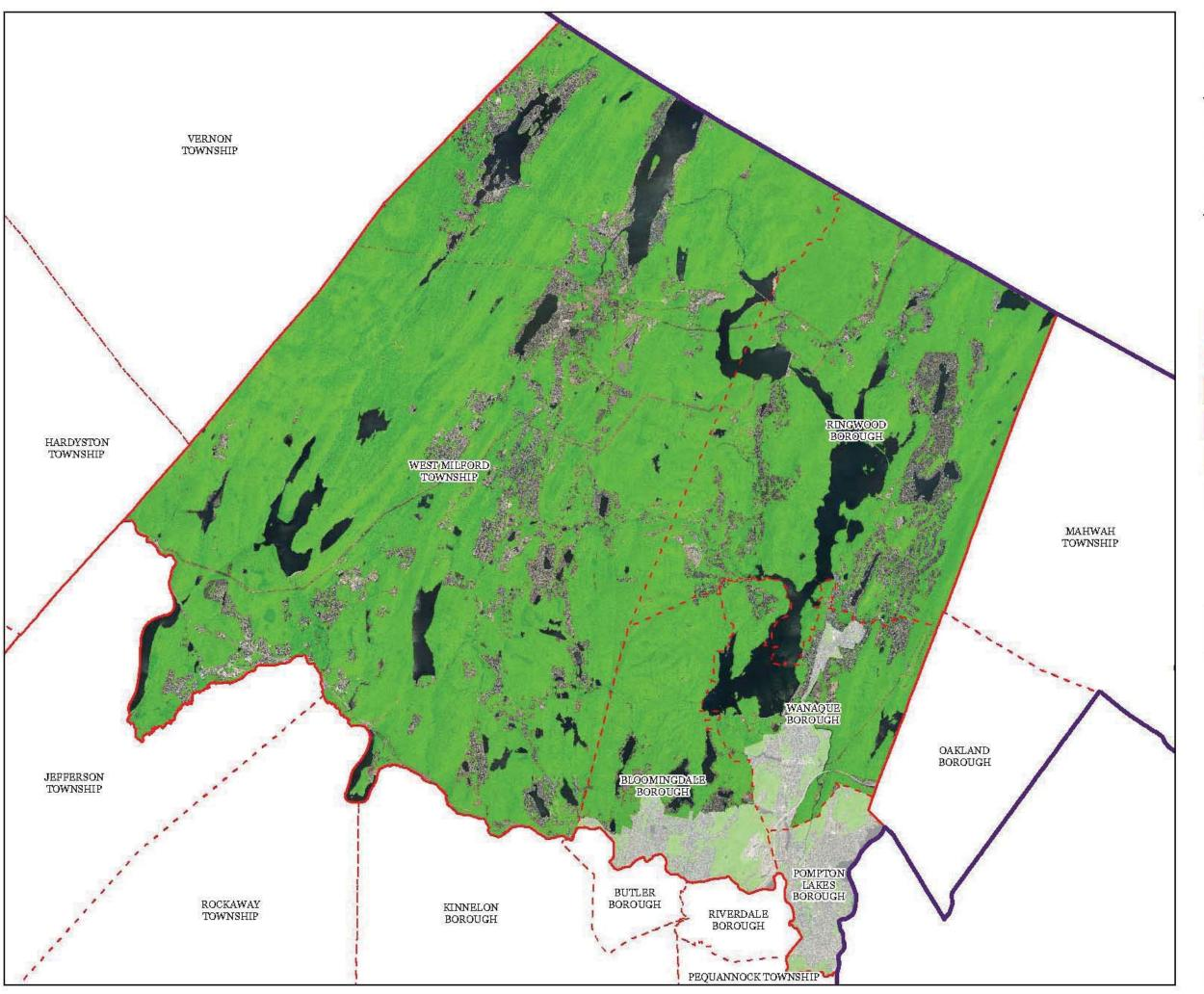


The County of Passaic has not petitioned for Plan Conformance for the Planning Area, and therefore any Planning Area information provided in this document is provided for informational purposes only.







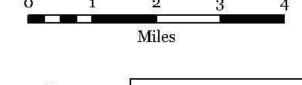


Passaic County Master Plan Highlands Element Exhibit E

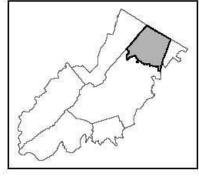
Total Forest Area

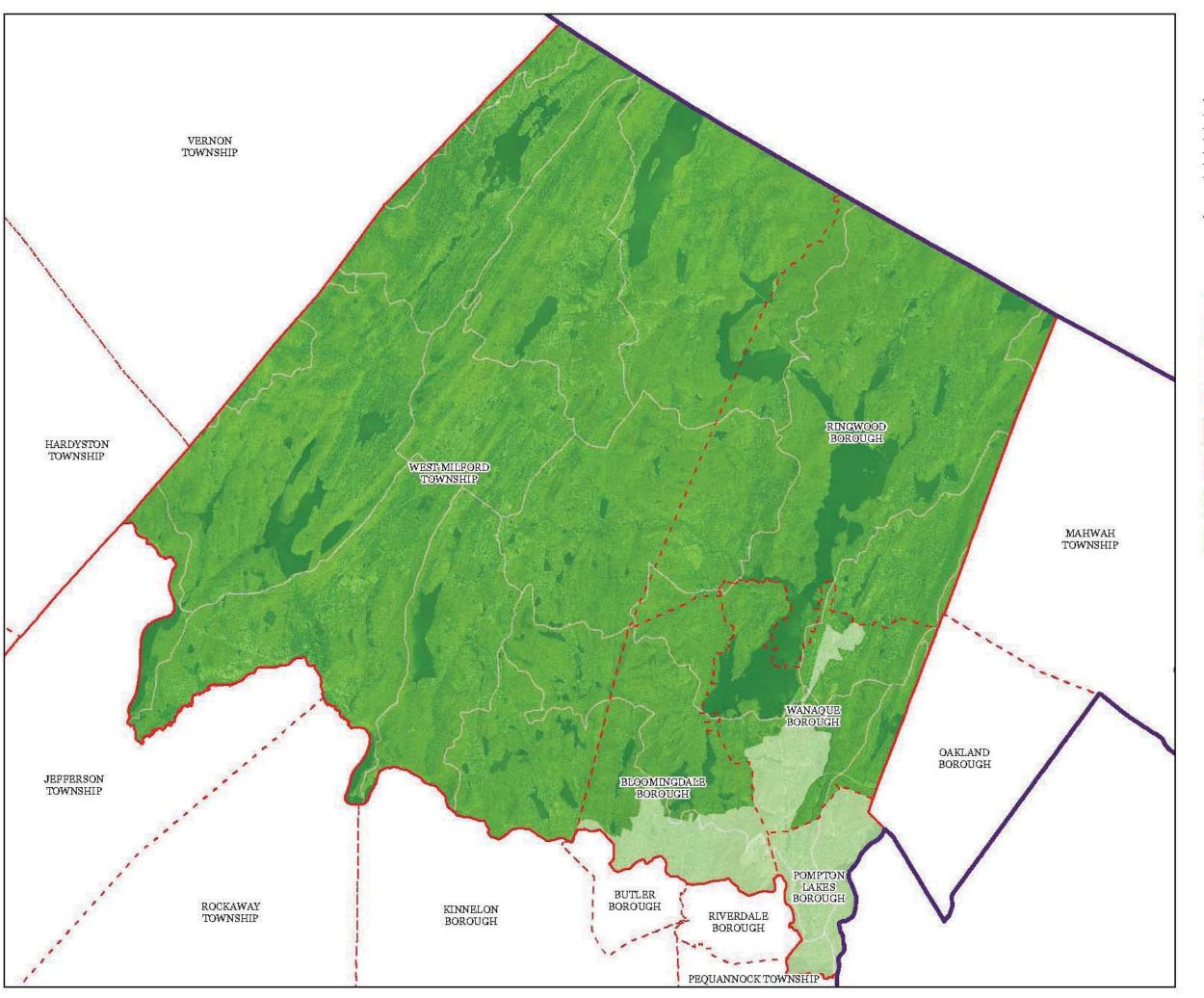


The County of Passaic has not petitioned for Plan Conformance for the Planning Area, and therefore any Planning Area information provided in this document is provided for informational purposes only.









Passaic County Master Plan Highlands Element Exhibit F

Forest Subwatersheds

Forest Integrity by HUC14 Subwatershed

Low Moderate

High

Municipal Boundaries

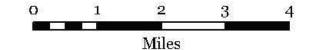
County Boundaries

Highlands Region Boundary

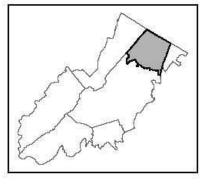
Highlands Preservation Area

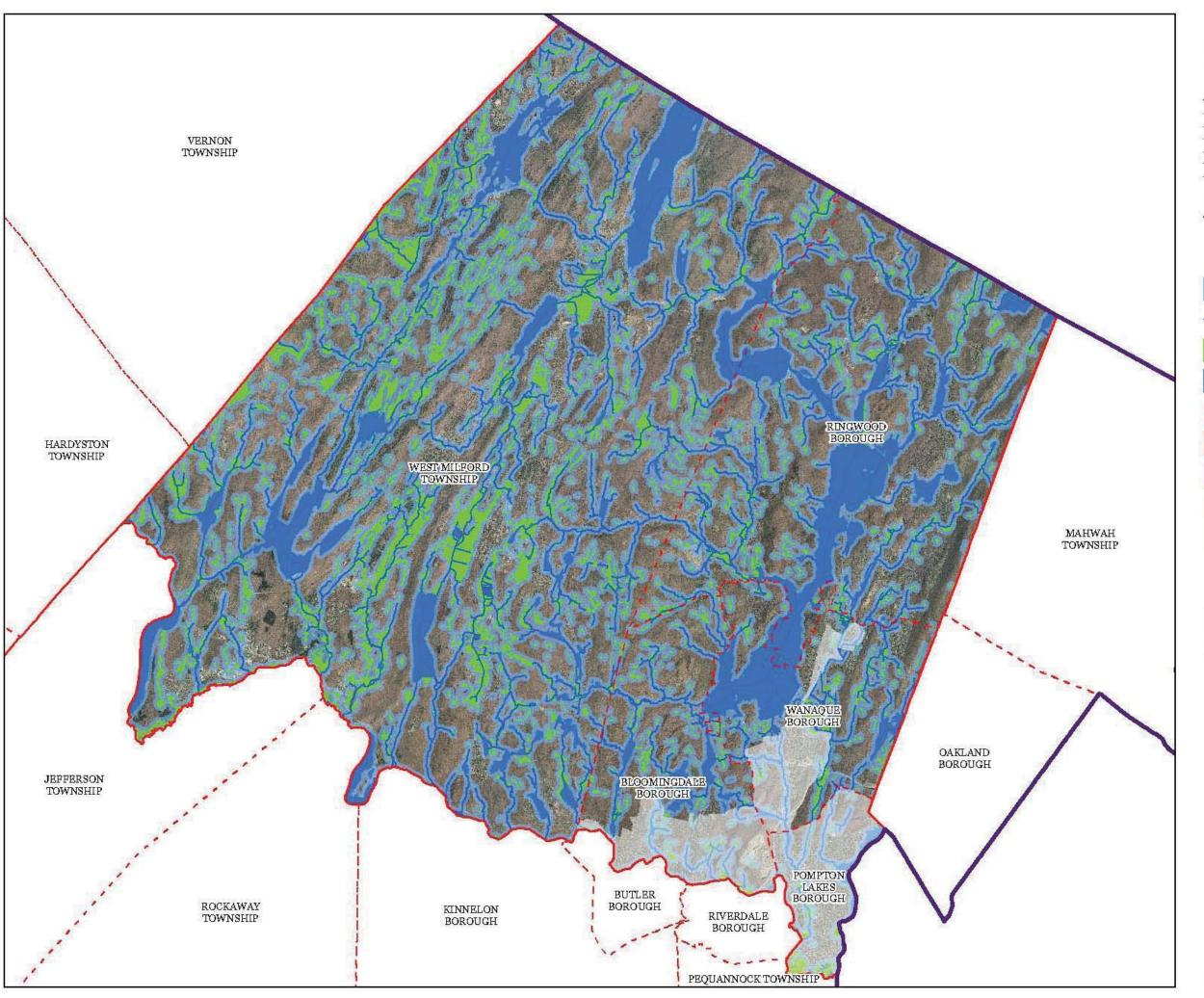
Highlands Planning Area

The County of Passaic has not petitioned for Plan Conformance for the Planning Area, and therefore any Planning Area information provided in this document is provided for informational purposes only.







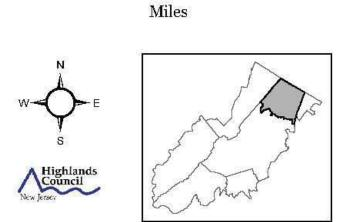


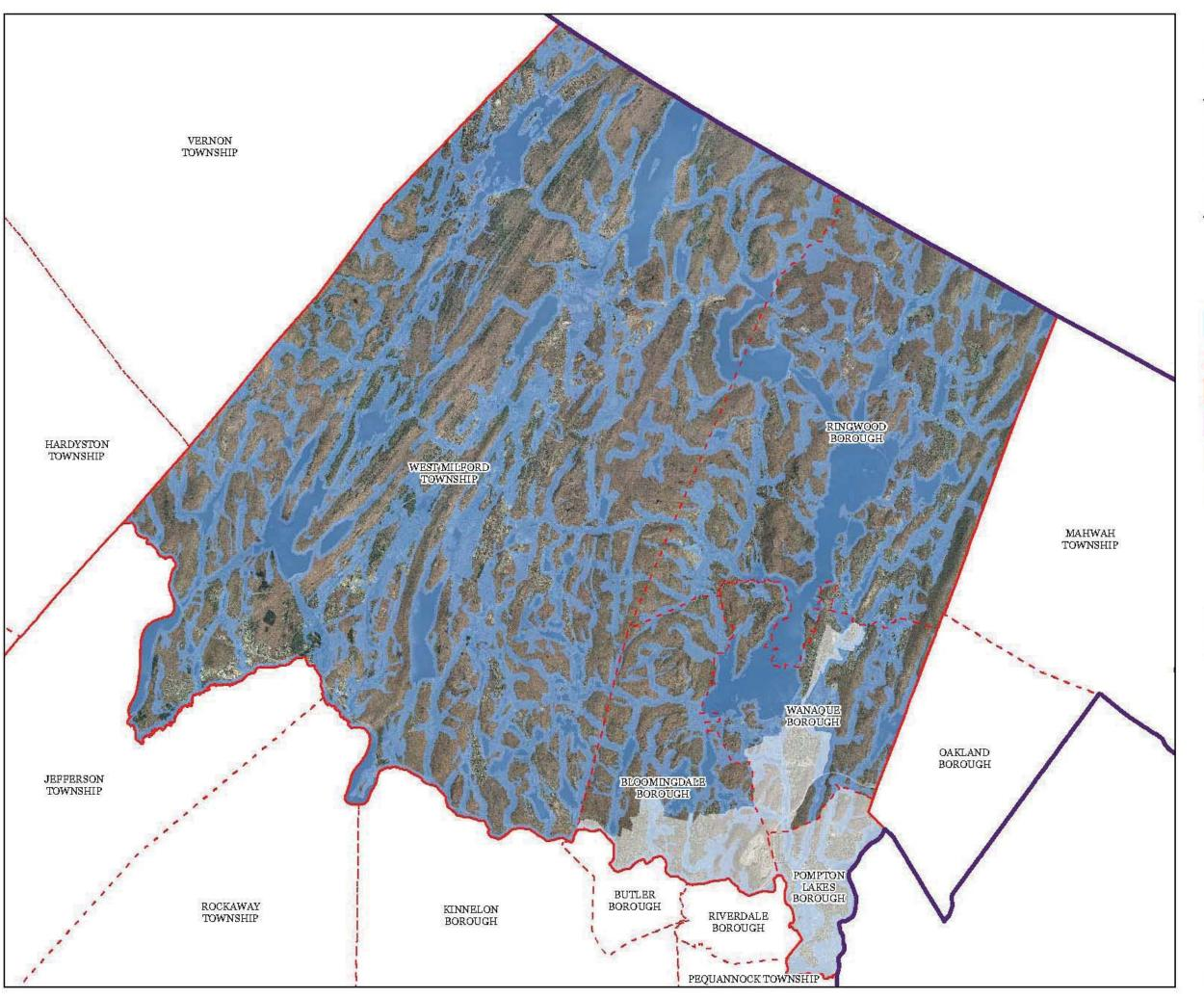
Passaic County Master Plan Highlands Element Exhibit G

Highlands Open Waters



The County of Passaic has not petitioned for Plan Conformance for the Planning Area, and therefore any Planning Area information provided in this document is provided for informational purposes only.



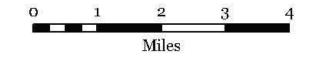


Passaic County Master Plan Highlands Element Exhibit H

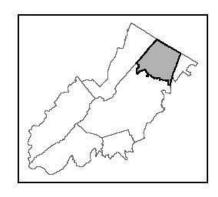
Highlands Riparian Areas

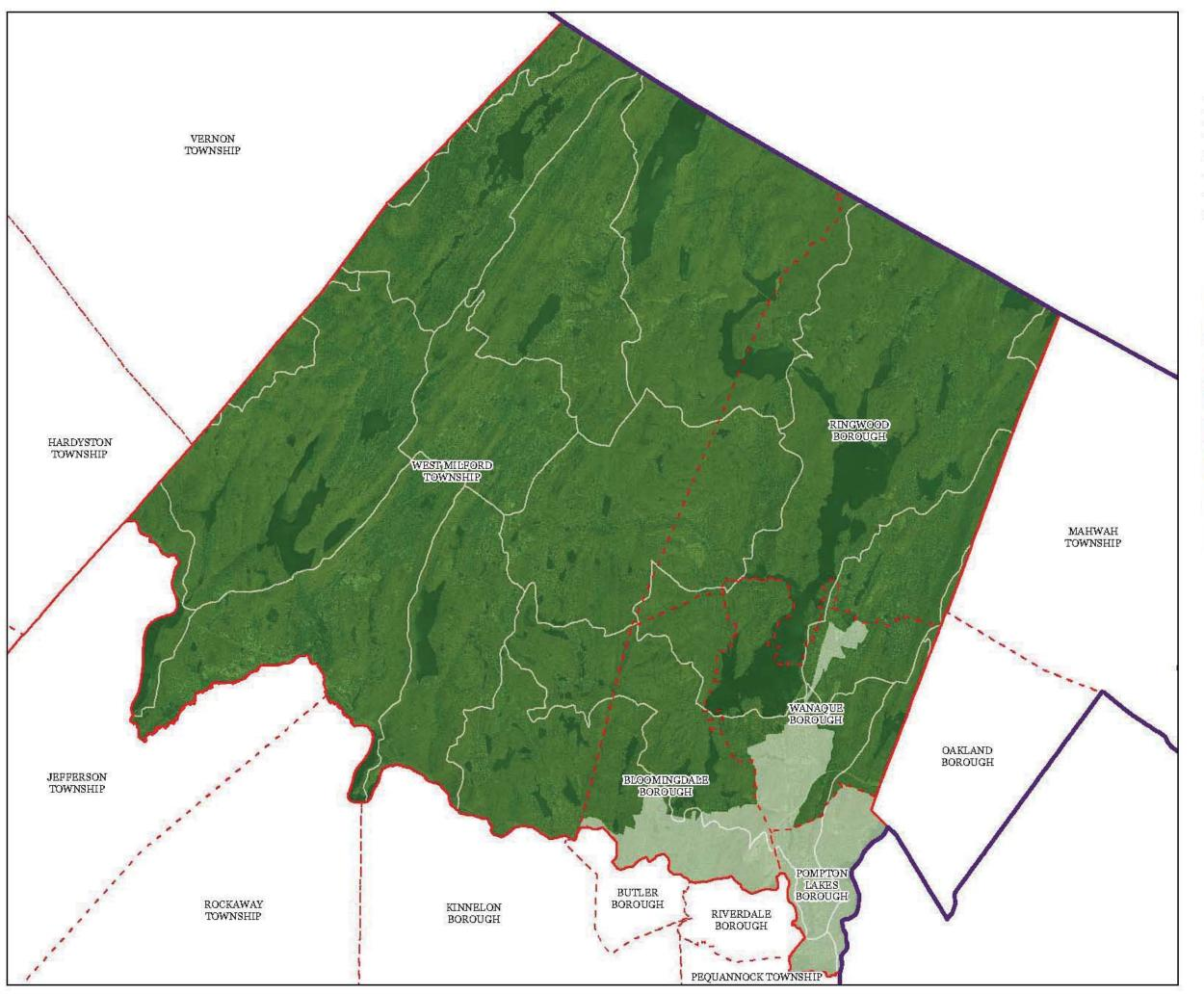


The County of Passaic has not petitioned for Plan Conformance for the Planning Area, and therefore any Planning Area information provided in this document is provided for informational purposes only.









Passaic County Master Plan Highlands Element Exhibit I

Watershed Value

Watershed Values by HUC14 Subwatershed

Low

Moderate

Hìgh

! Municipal Boundaries

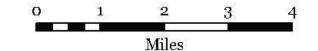
County Boundaries

Highlands Region Boundary

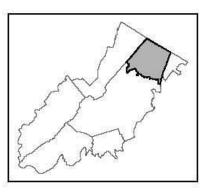
Highlands Preservation Area

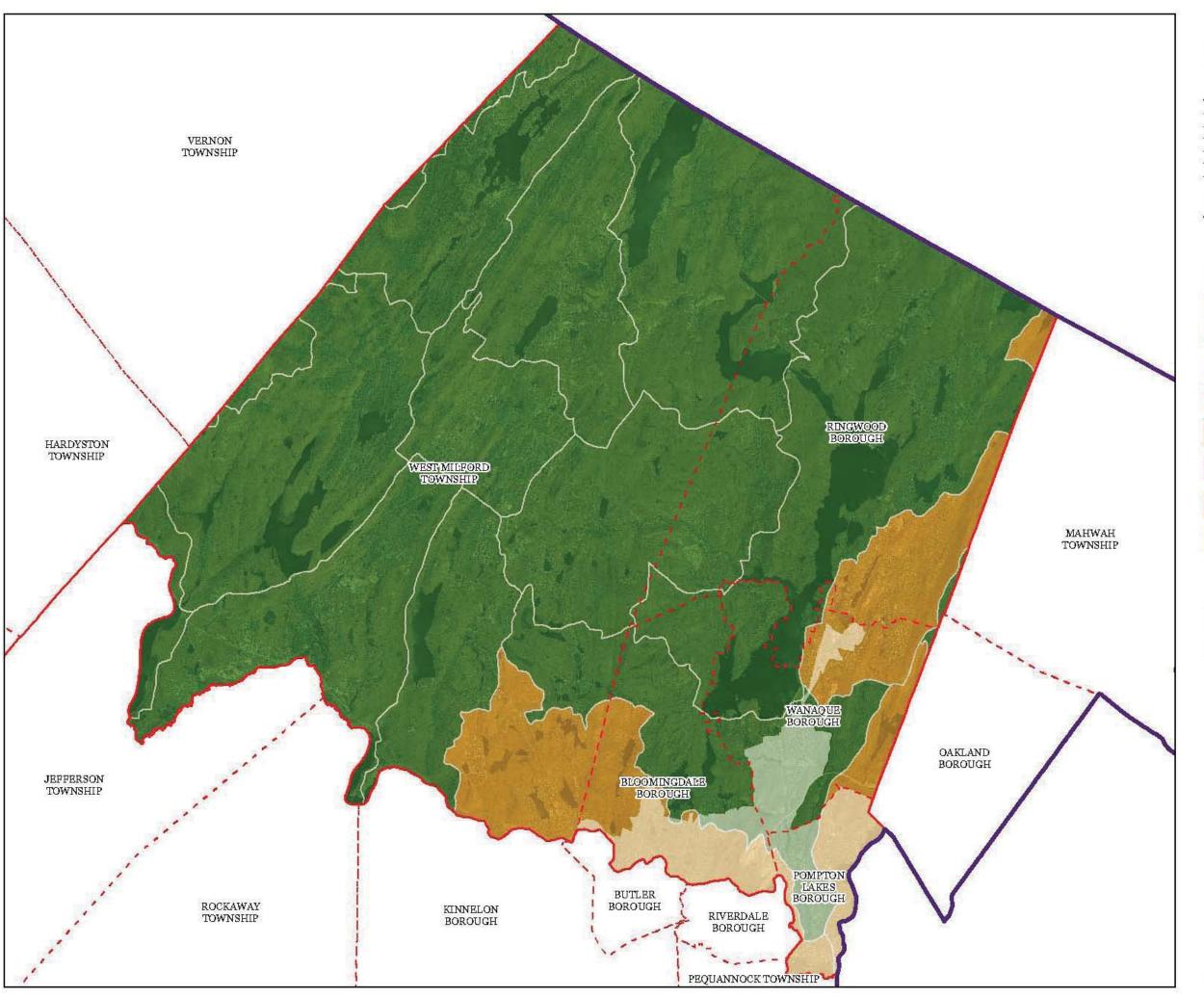
Highlands Planning Area

The County of Passaic has not petitioned for Plan Conformance for the Planning Area, and therefore any Planning Area information provided in this document is provided for informational purposes only.









Passaic County Master Plan Highlands Element Exhibit J

Riparian Integrity

Riparian Integrity by HUC14 Subwatershed

Low

Moderate



High



Municipal Boundaries



County Boundaries



Highlands Region Boundary

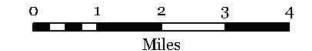


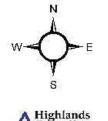
Highlands Preservation Area



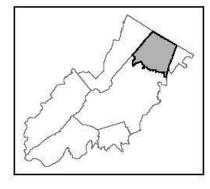
Highlands Planning Area

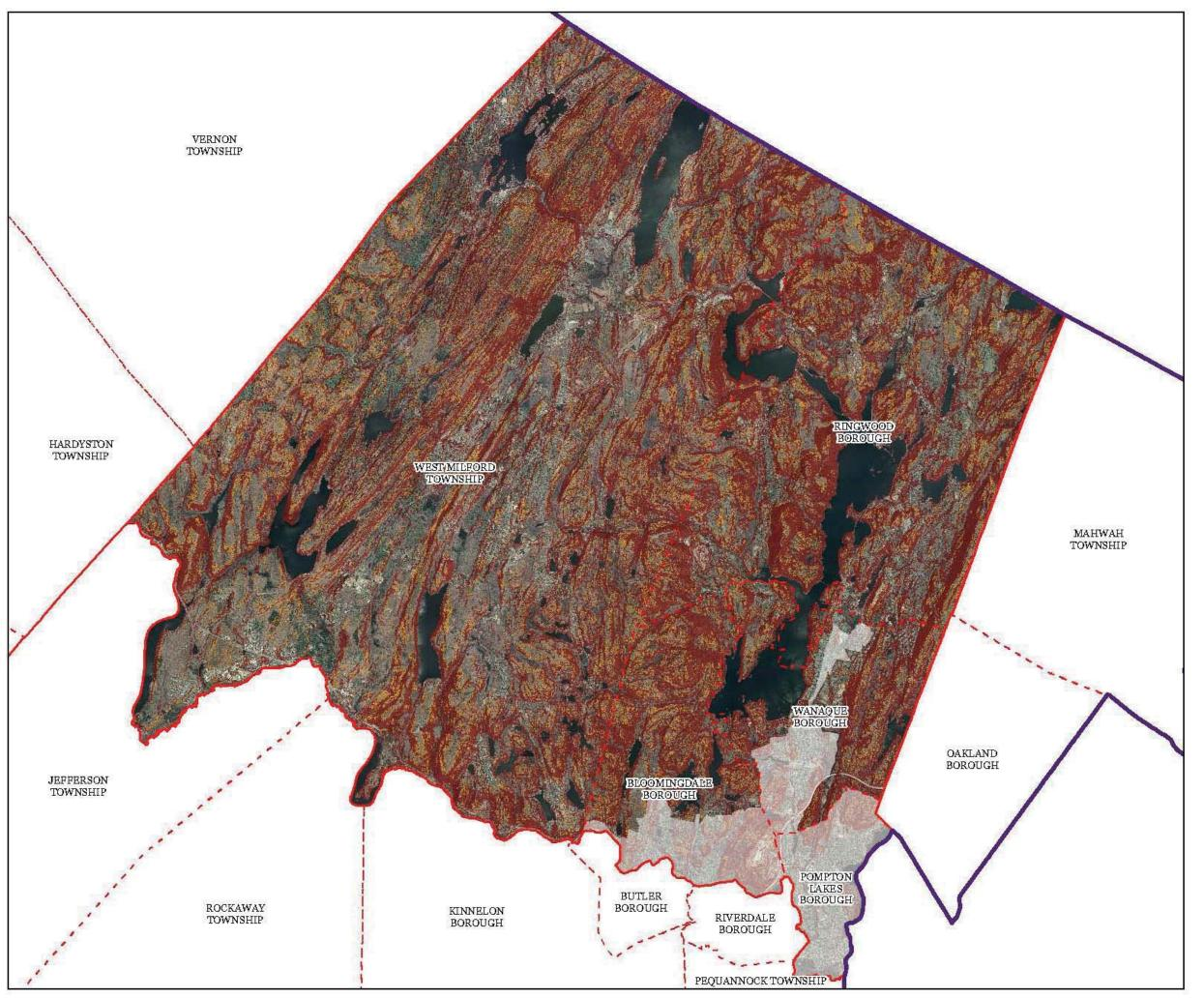
The County of Passaic has not petitioned for Plan Conformance for the Planning Area, and therefore any Planning Area information provided in this document is provided for informational purposes only.









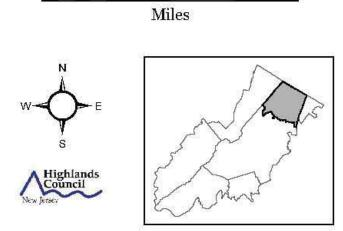


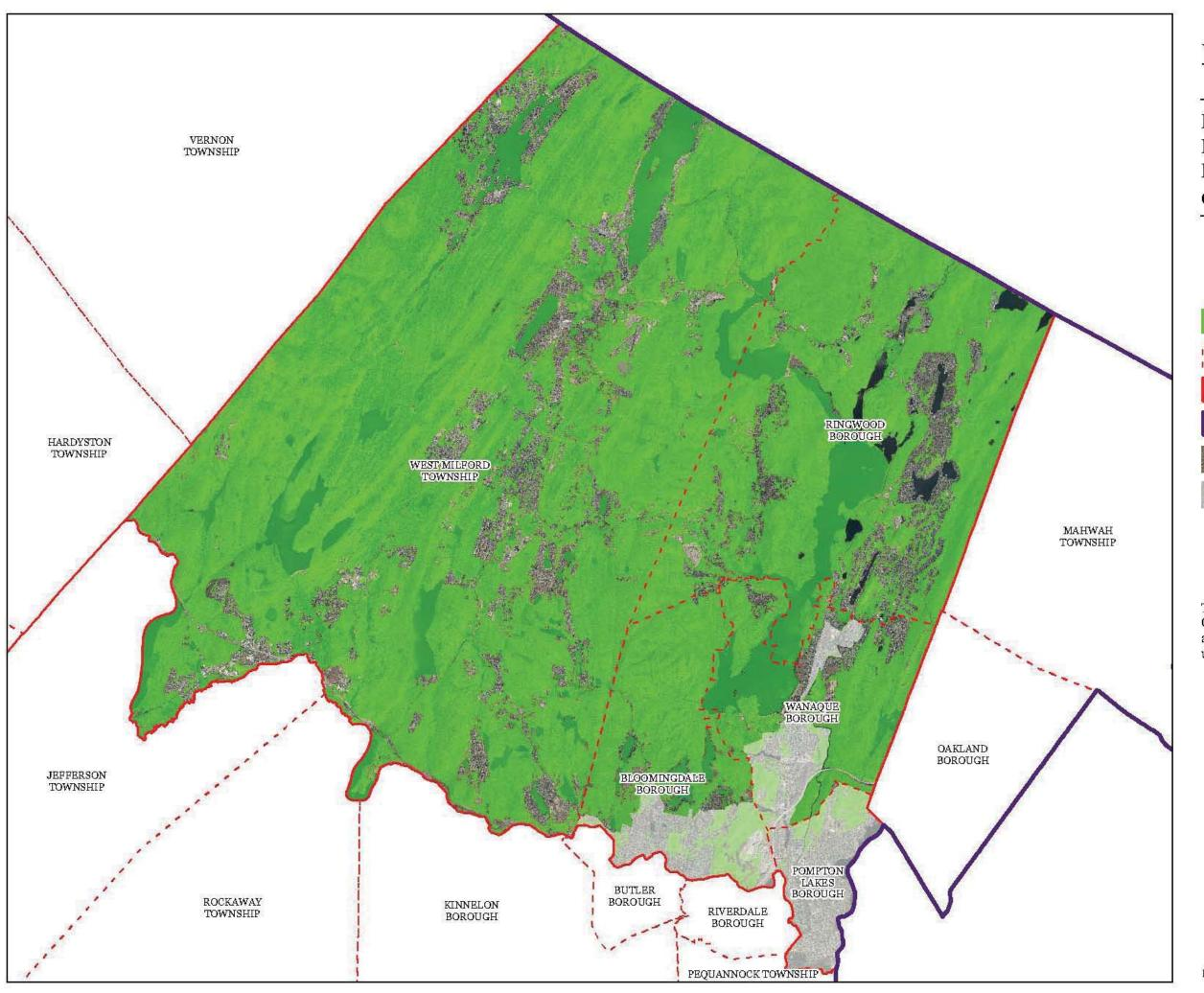
Passaic County Master Plan Highlands Element Exhibit K

Steep Slopes Protection Areas



The County of Passaic has not petitioned for Plan Conformance for the Planning Area, and therefore any Planning Area information provided in this document is provided for informational purposes only.



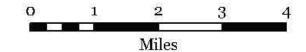


Passaic County Master Plan Highlands Element Exhibit L

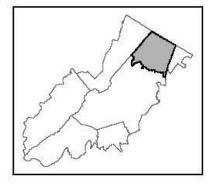
Critical Wildlife Habitat

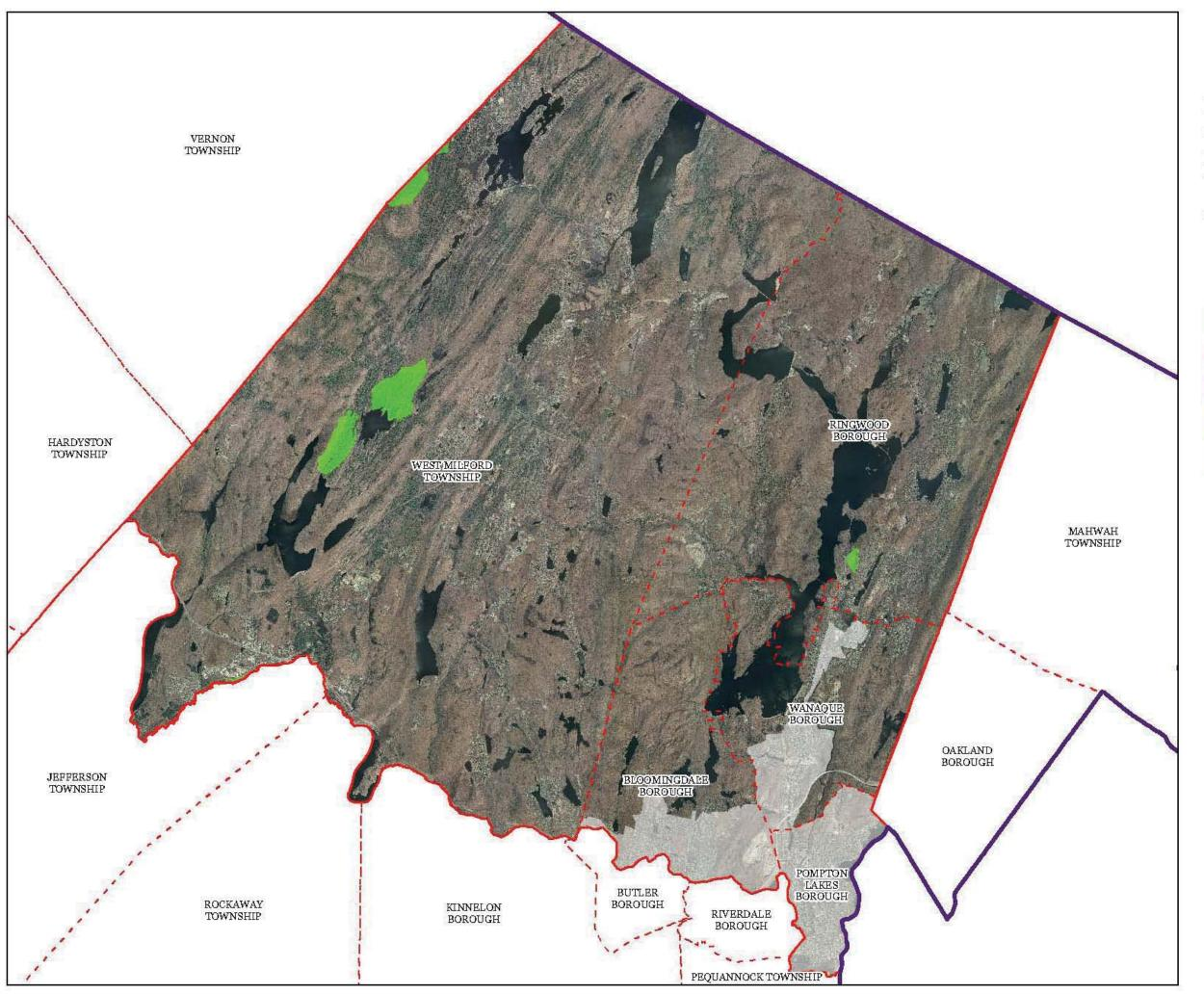


The County of Passaic has not petitioned for Plan Conformance for the Planning Area, and therefore any Planning Area information provided in this document is provided for informational purposes only.







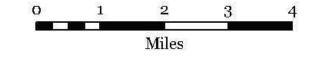


Passaic County Master Plan Highlands Element Exhibit M


Significant Natural Areas

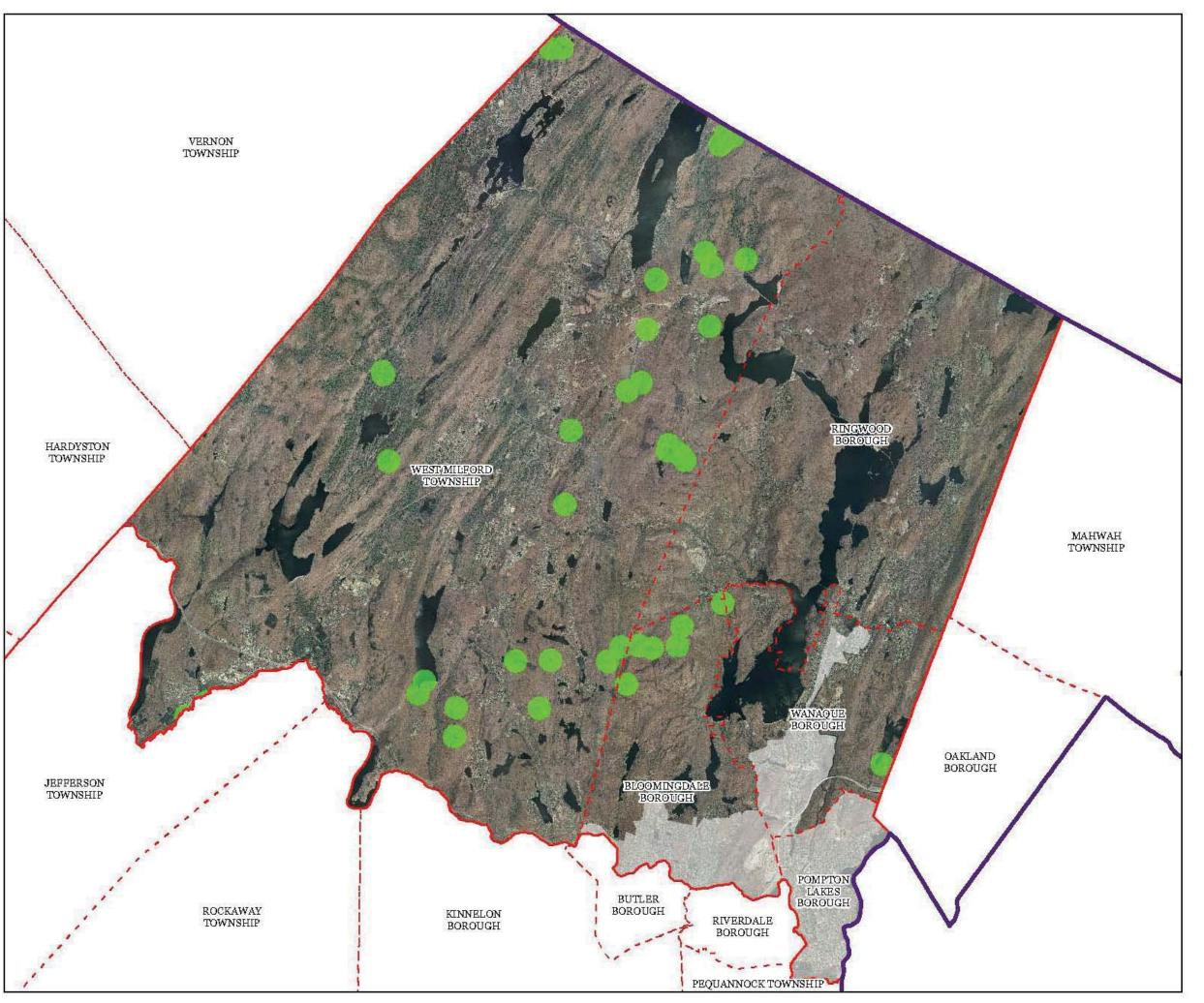


The County of Passaic has not petitioned for Plan Conformance for the Planning Area, and therefore any Planning Area information provided in this document is provided for informational purposes only.





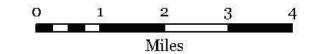


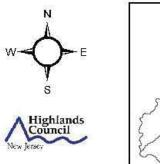


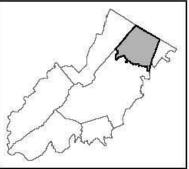
Passaic County Master Plan Highlands Element Exhibit N Vernal Pools



The County of Passaic has not petitioned for Plan Conformance for the Planning Area, and therefore any Planning Area information provided in this document is provided for informational purposes only.








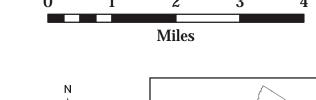



Passaic County Master Plan Highlands Element Exhibit O

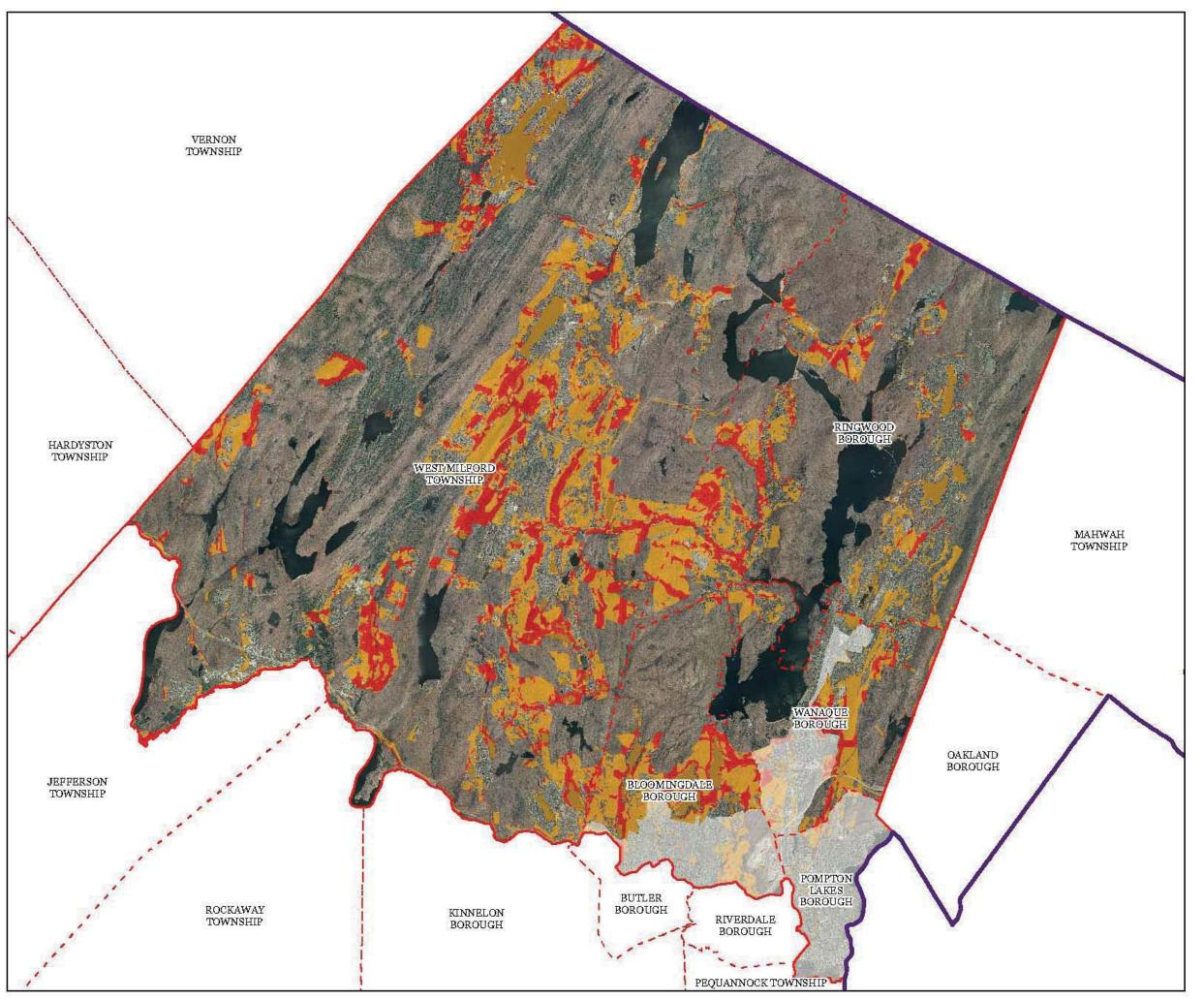
Preserved Lands (Includes: Preserved Farmlands, Federal, State, County, Municipal, Non-profit & **Authorities, and Conservation Easements)**



The County of Passaic has not petitioned for Plan Conformance for the Planning Area, and therefore any Planning Area information provided in this document is provided for informational purposes only.







Passaic County Master Plan Highlands Element Exhibit P

Highlands Conservation Priority Areas





Moderate



Hìgh



Municipal Boundaries



County Boundaries



Highlands Region Boundary

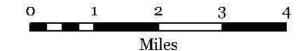


Highlands Preservation Area

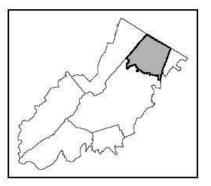


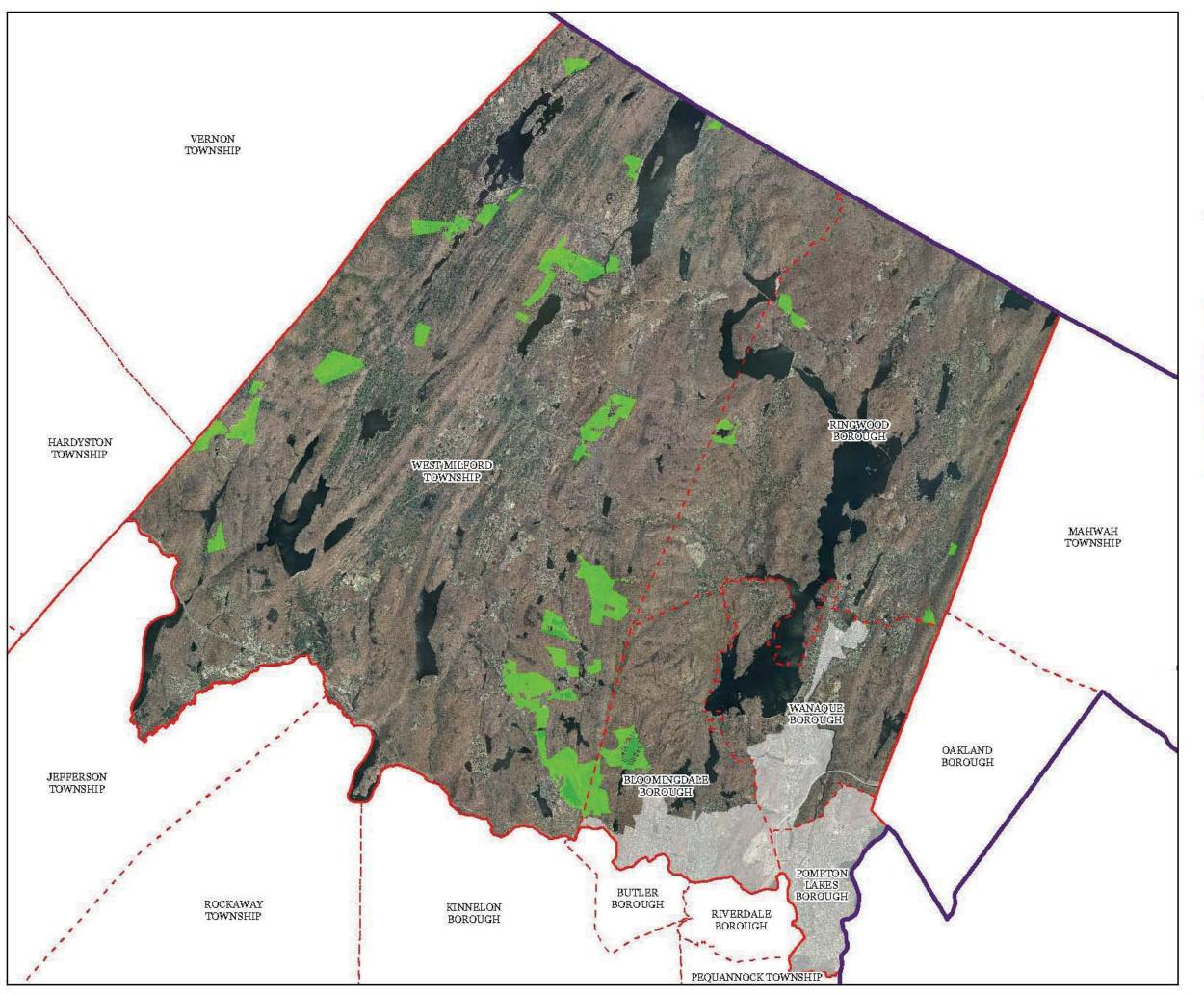
Highlands Planning Area

The County of Passaic has not petitioned for Plan Conformance for the Planning Area, and therefore any Planning Area information provided in this document is provided for informational purposes only.







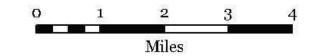



Passaic County Master Plan Highlands Element Exhibit Q

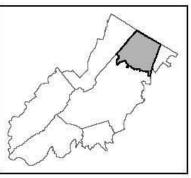
Highlands Special Environmental Zones

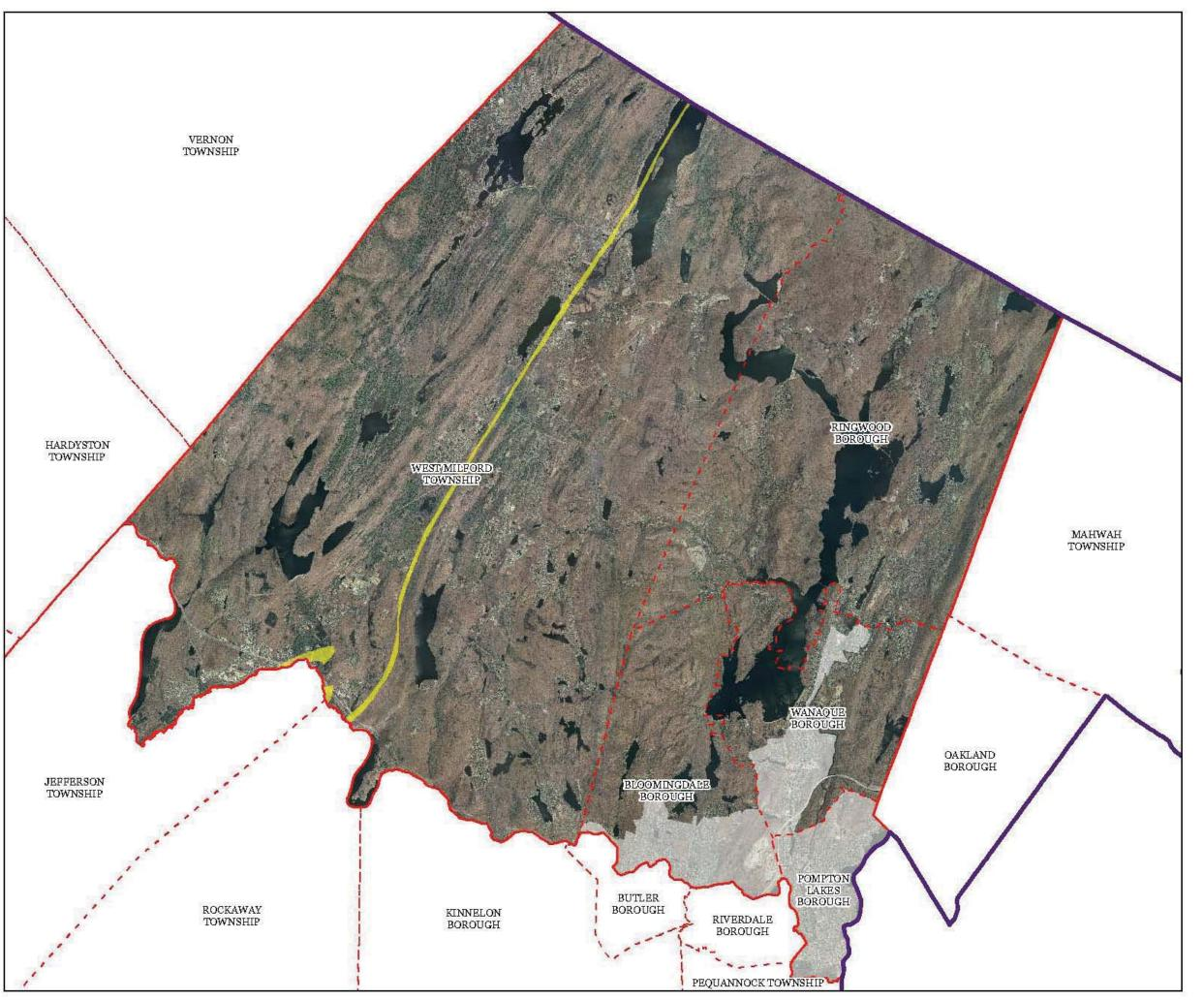


The County of Passaic has not petitioned for Plan Conformance for the Planning Area, and therefore any Planning Area information provided in this document is provided for informational purposes only.










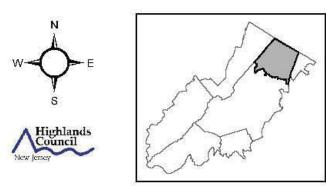
Passaic County Master Plan Highlands Element Exhibit R

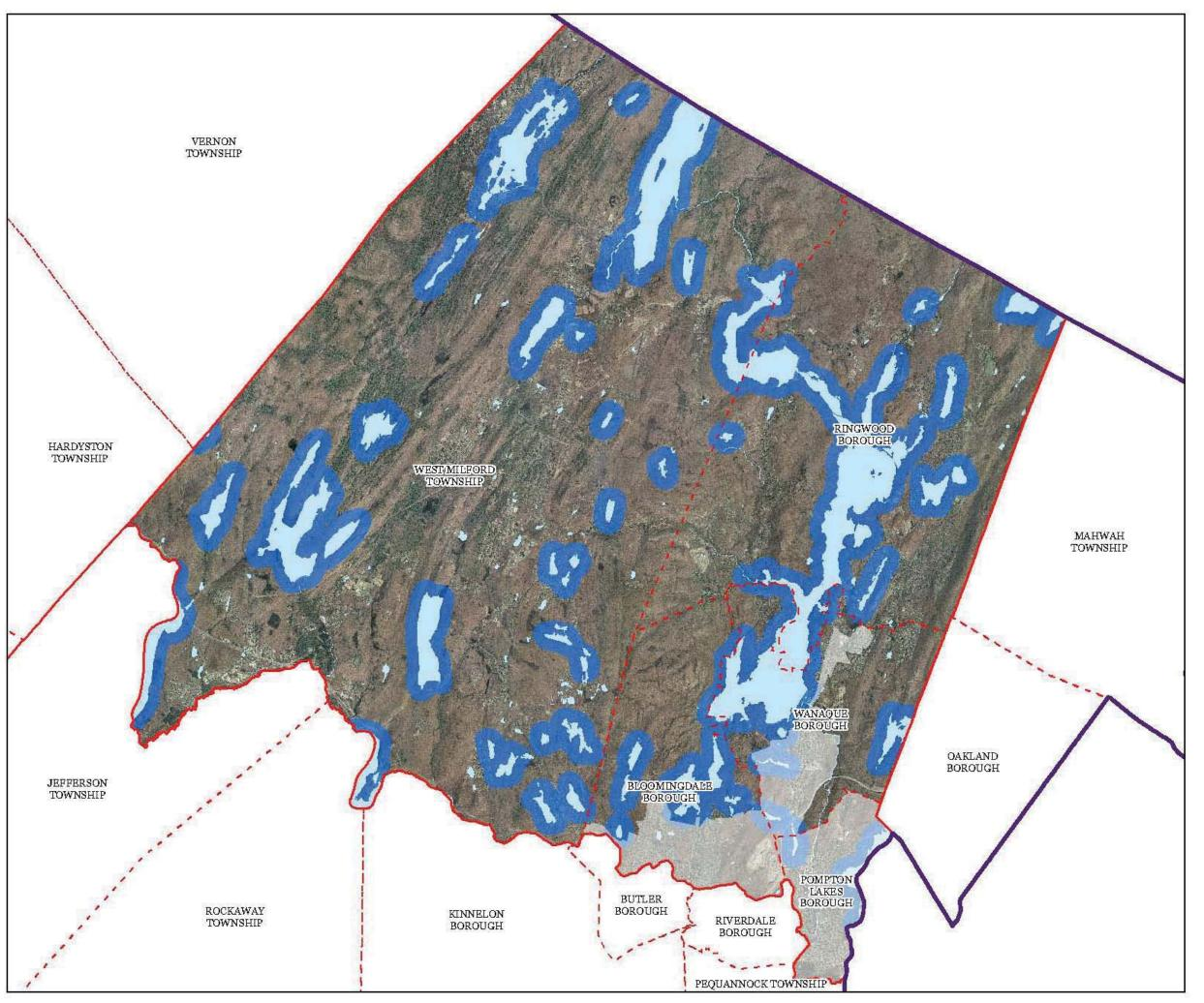
Carbonate Rock Areas



The County of Passaic has not petitioned for Plan Conformance for the Planning Area, and therefore any Planning Area information provided in this document is provided for informational purposes only.





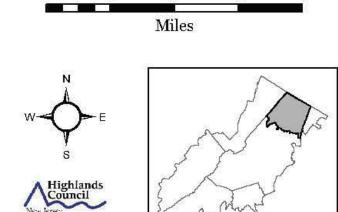


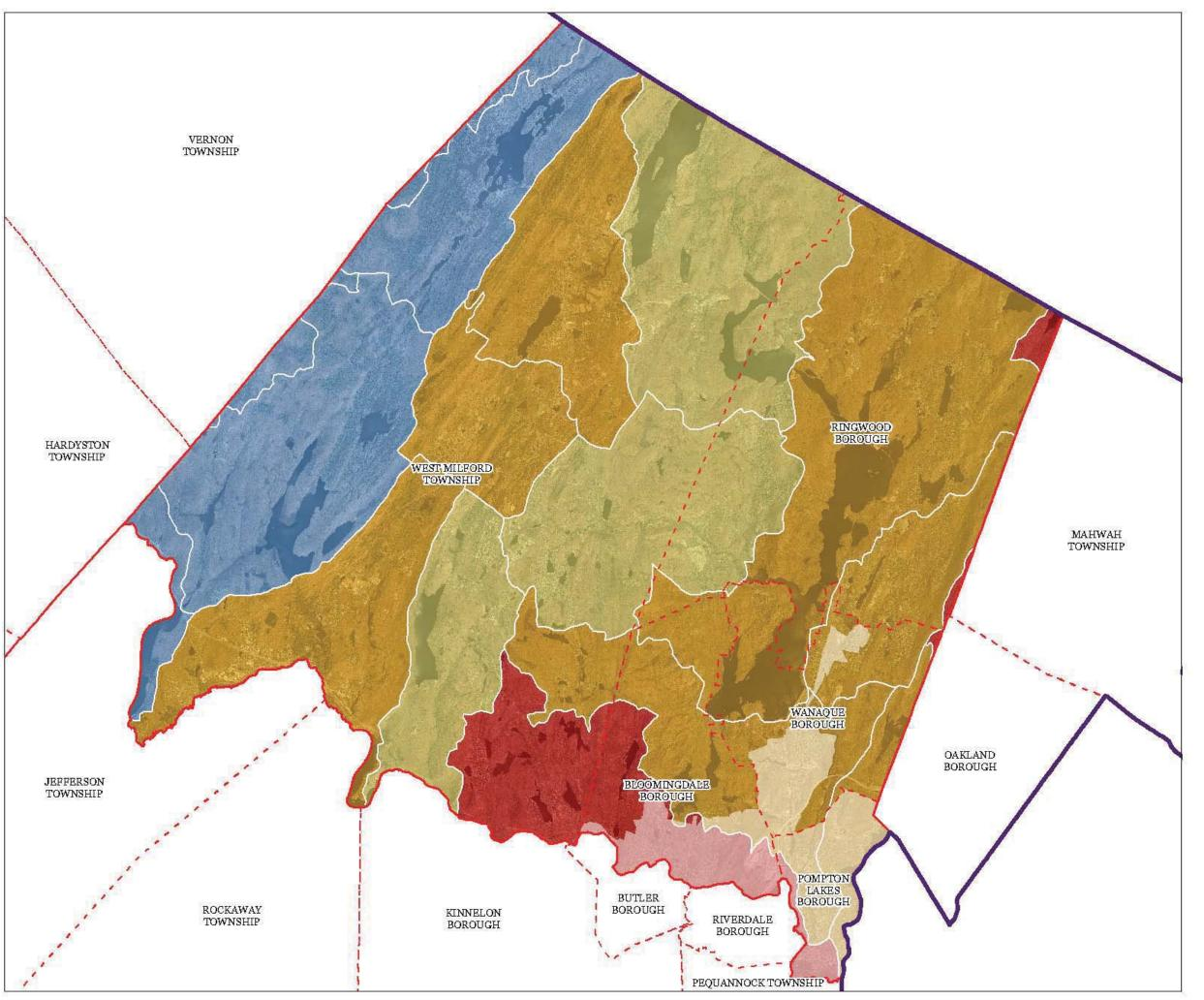
Passaic County Master Plan Highlands Element Exhibit S

Lake Management Area



The County of Passaic has not petitioned for Plan Conformance for the Planning Area, and therefore any Planning Area information provided in this document is provided for informational purposes only.






Passaic County Master Plan Highlands Element Exhibit T

Net Water Availability

Net Water Availability By HUC14 Subwatershed

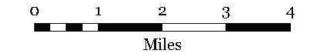
Million Gallons Per Day (MGD)



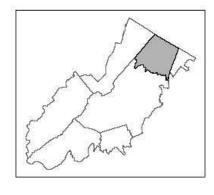
-7.10 - -1.00

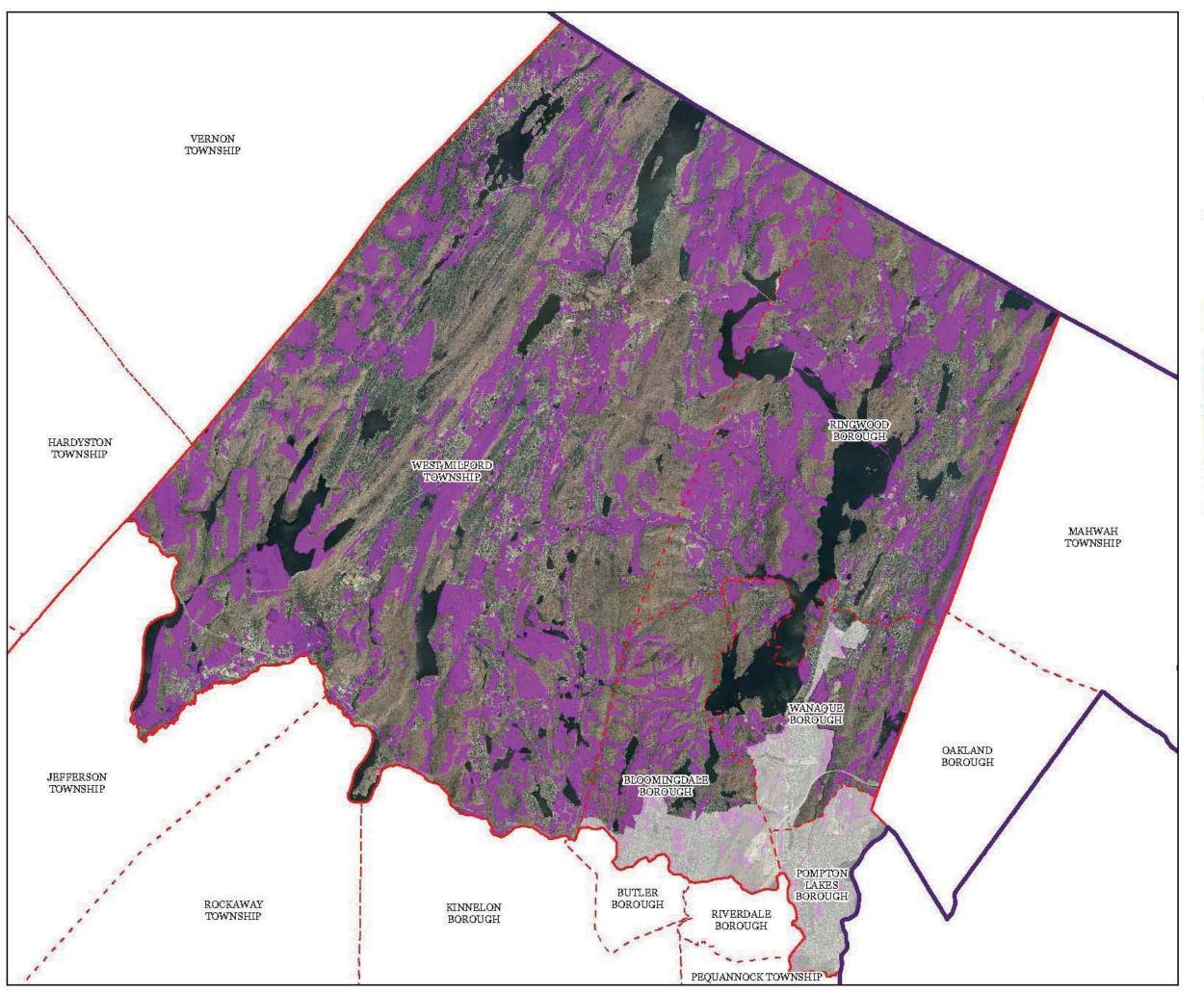
Highlands Planning Area

The County of Passaic has not petitioned for Plan Conformance for the Planning Area, and therefore any Planning Area information provided in this document is provided for informational purposes only.







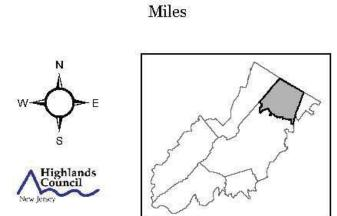


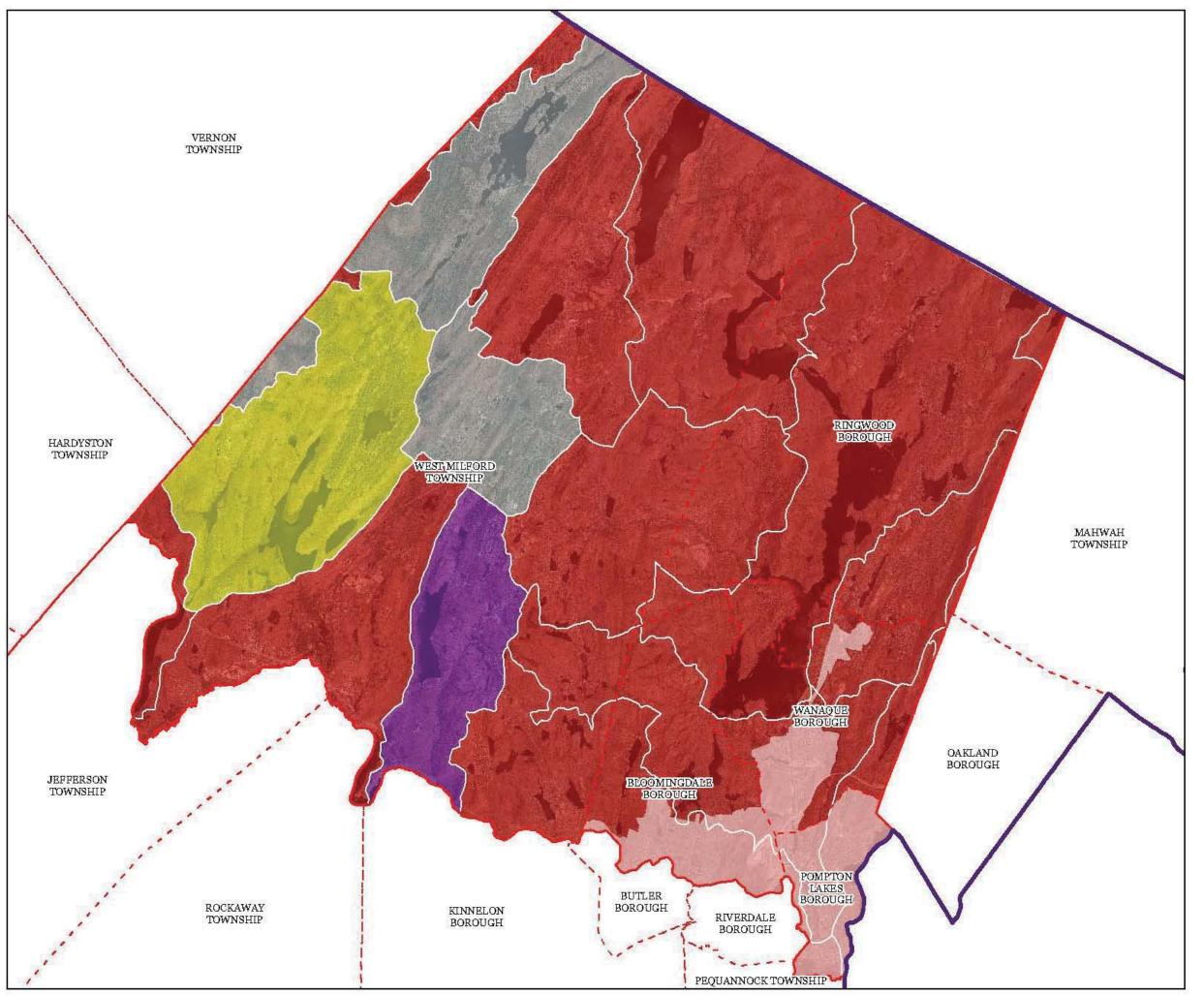
Passaic County Master Plan Highlands Element Exhibit U

Prime Ground Water Recharge Areas



The County of Passaic has not petitioned for Plan Conformance for the Planning Area, and therefore any Planning Area information provided in this document is provided for informational purposes only.





Passaic County Master Plan
Highlands Element
Exhibit V
HUC 14 Subwatersheds on NJDEP
Impaired Waters List

Impaired Waters Overall Assessment by HUC14 Subwatershed

Non Impacted

Insufficient Data Available

Moderate

Water Quality Impaired

_____ Municipal Boundaries

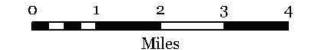
County Boundaries

Highlands Region Boundary

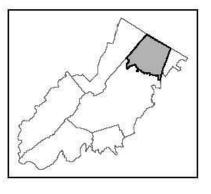
Highlands Preservation Area

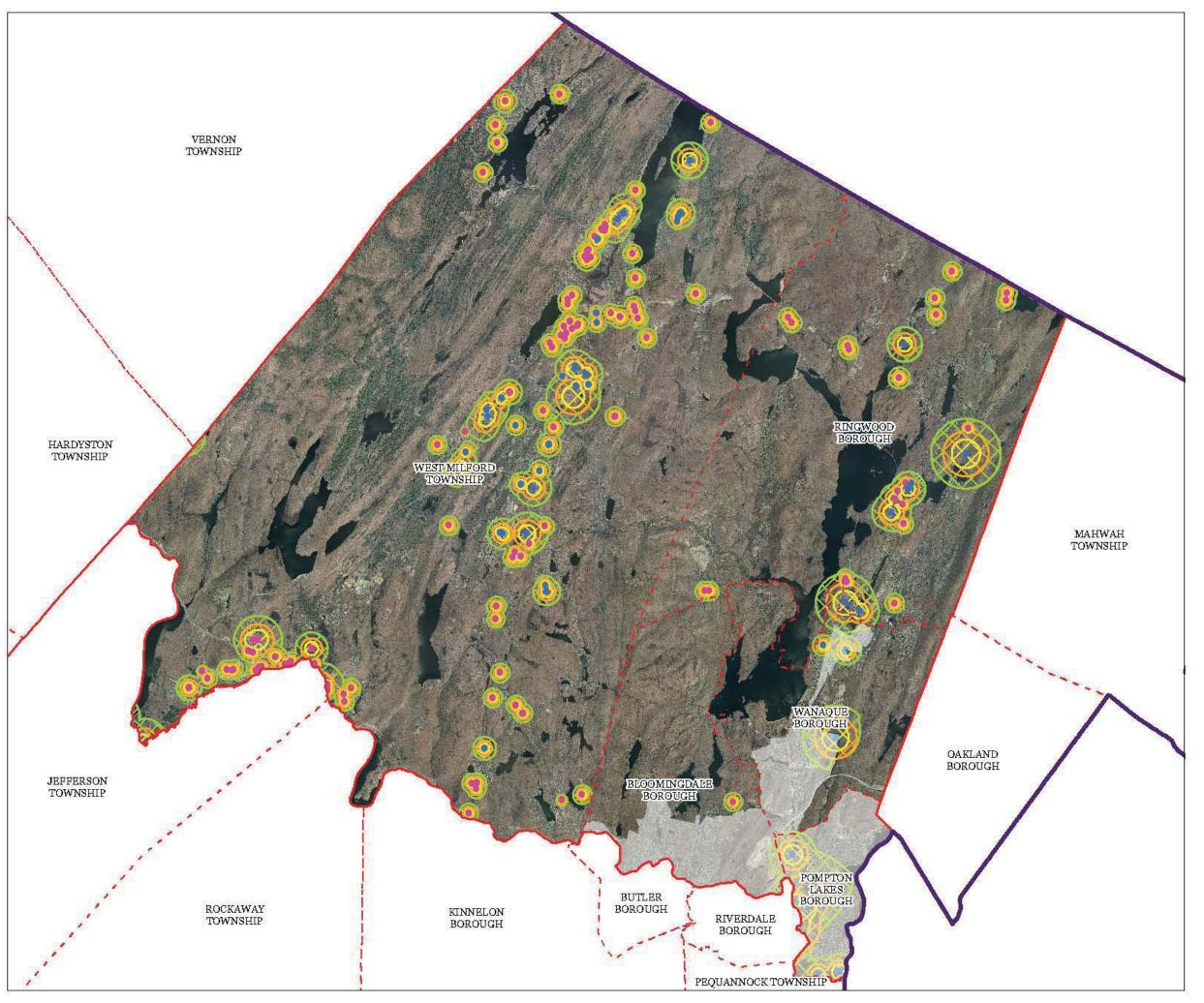
Highlands Planning Area

The County of Passaic has not petitioned for Plan Conformance for the Planning Area, and therefore any Planning Area information provided in this document is provided for informational purposes only.









Passaic County Master Plan Highlands Element Exhibit W

Wellhead Protection Areas

- Public Community Wells
- Public Non-Community Wells

Wellhead Protection Areas

2-Year Tier

5-Year Tier

12-Year Tier

Municipal Boundaries

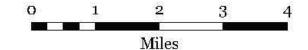
County Boundaries

Highlands Region Boundary

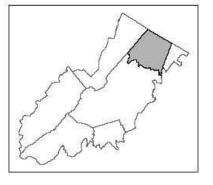
Highlands Preservation Area

Highlands Planning Area

The County of Passaic has not petitioned for Plan Conformance for the Planning Area, and therefore any Planning Area information provided in this document is provided for informational purposes only.

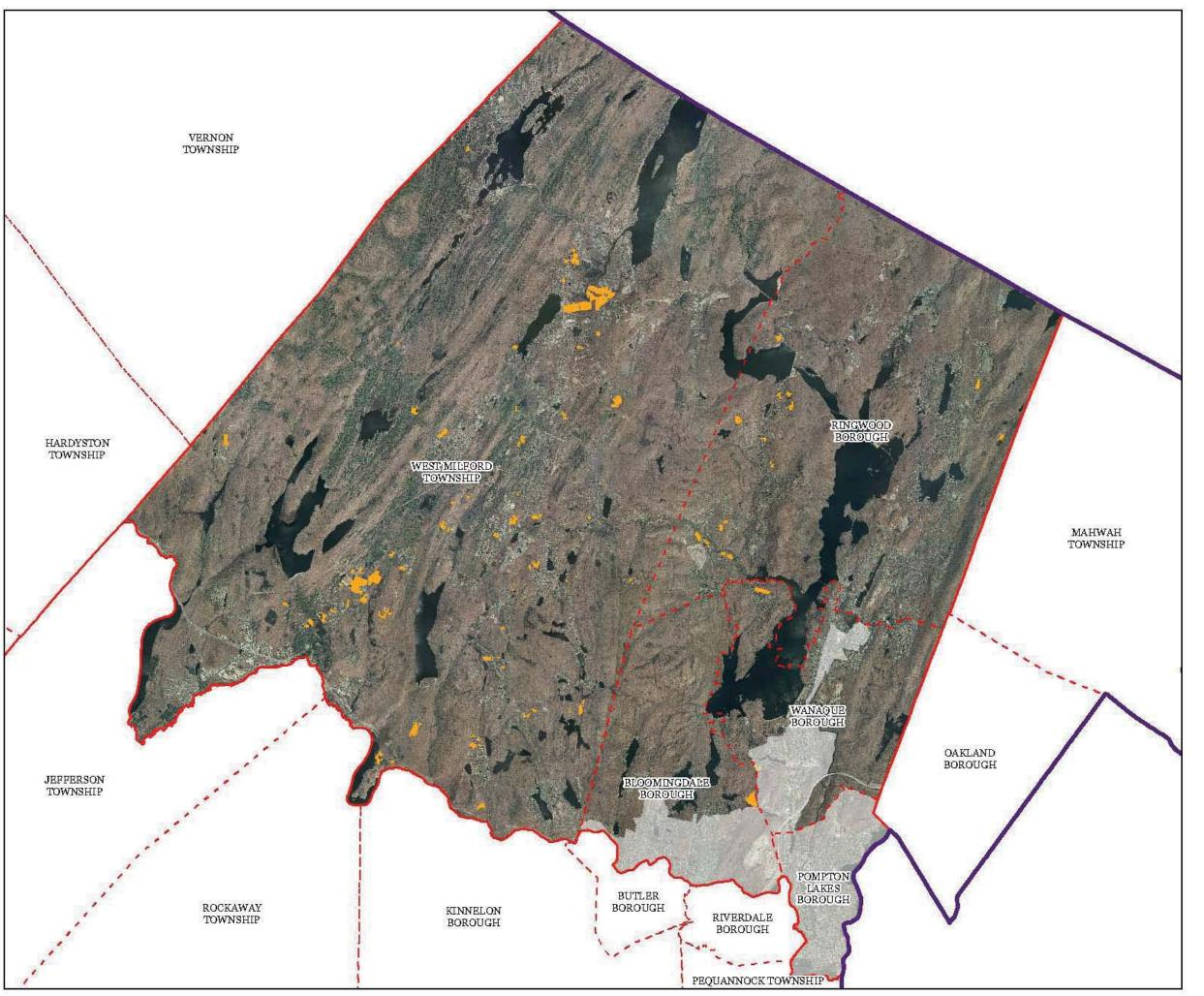






RESERVED

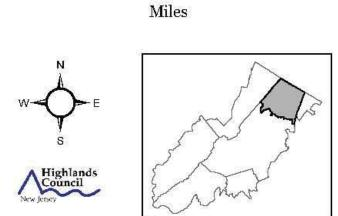
RESERVED

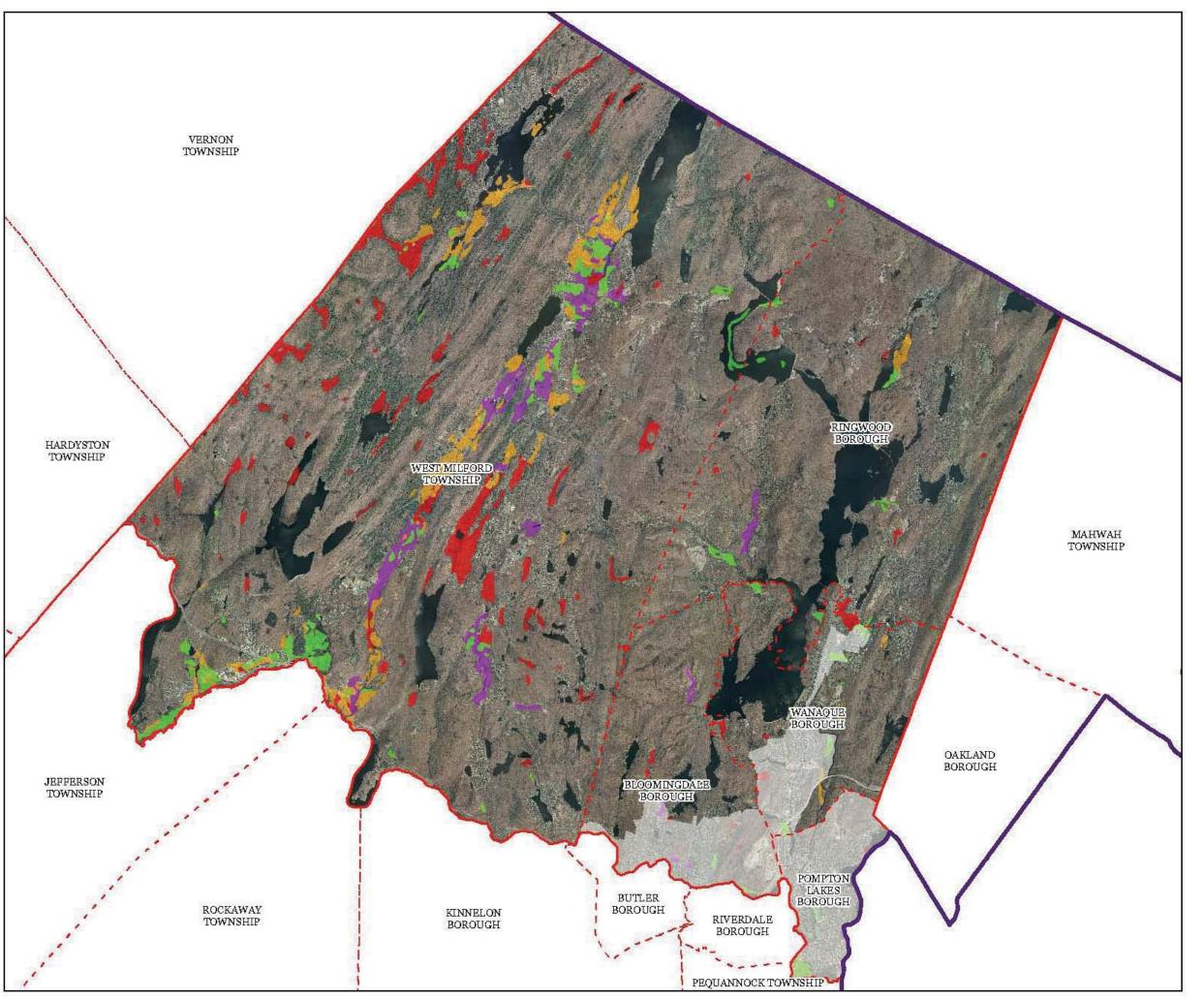


Passaic County Master Plan
Highlands Element
Exhibit Z
Preserved Farms, SADC Easements,
All Agricultural Uses



The County of Passaic has not petitioned for Plan Conformance for the Planning Area, and therefore any Planning Area information provided in this document is provided for informational purposes only.





Passaic County Master Plan Highlands Element Exhibit AA Important Farmland Soils

Important Farmland Soils

Prime Farmland

Farmland of Local Importance

Farmland of Statewide Importance

Farmland of Unique Importance

| Municipal Boundaries

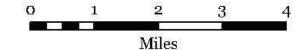
County Boundaries

Highlands Region Boundary

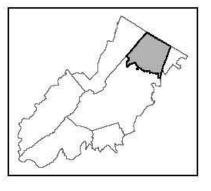
Highlands Preservation Area

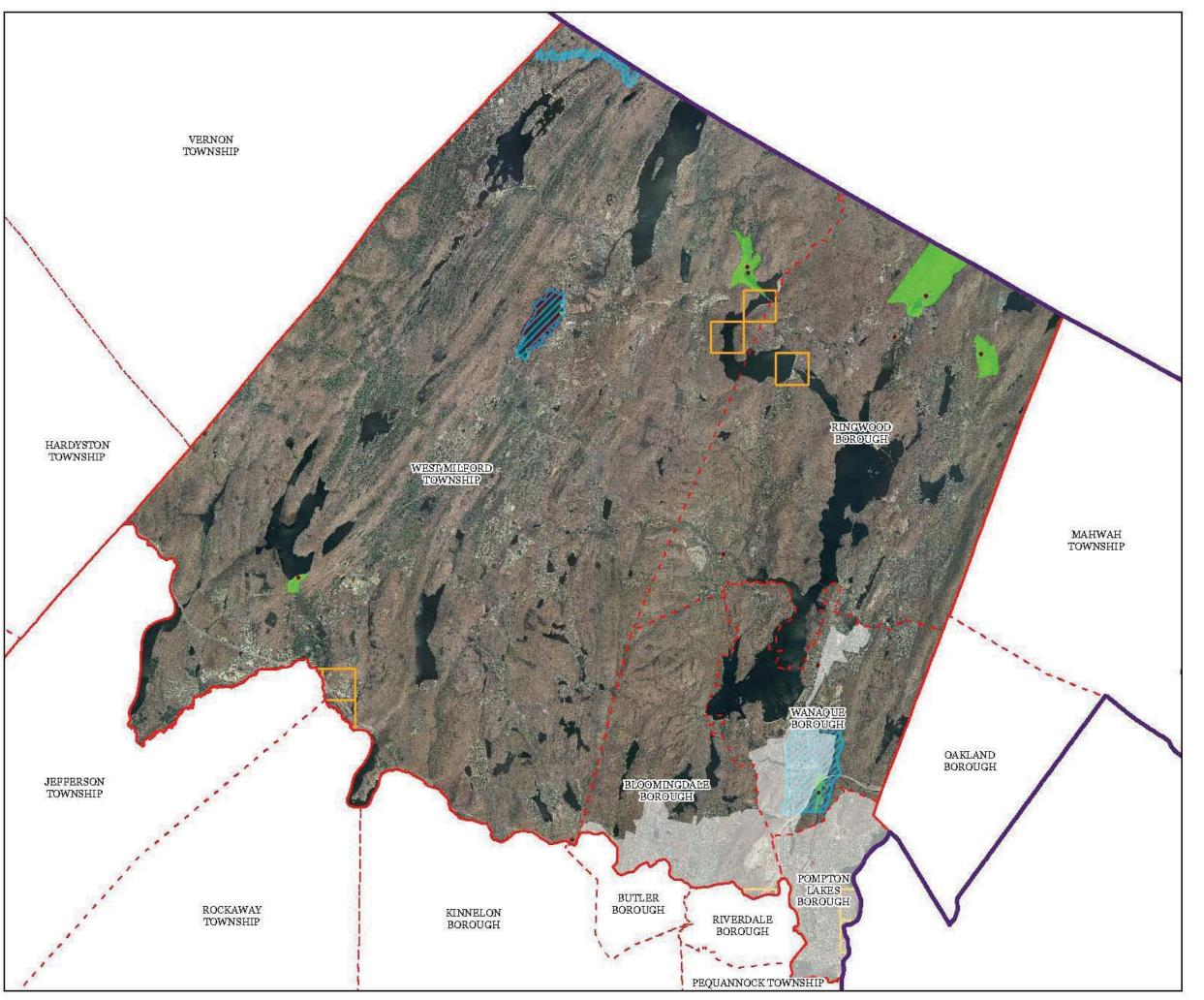
Highlands Planning Area

The County of Passaic has not petitioned for Plan Conformance for the Planning Area, and therefore any Planning Area information provided in this document is provided for informational purposes only.





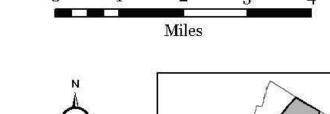




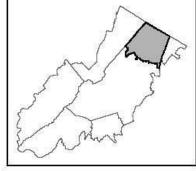
Passaic County Master Plan
Highlands Element
Exhibit BB
Historic, Cultural, and Archeological
Resources Inventory

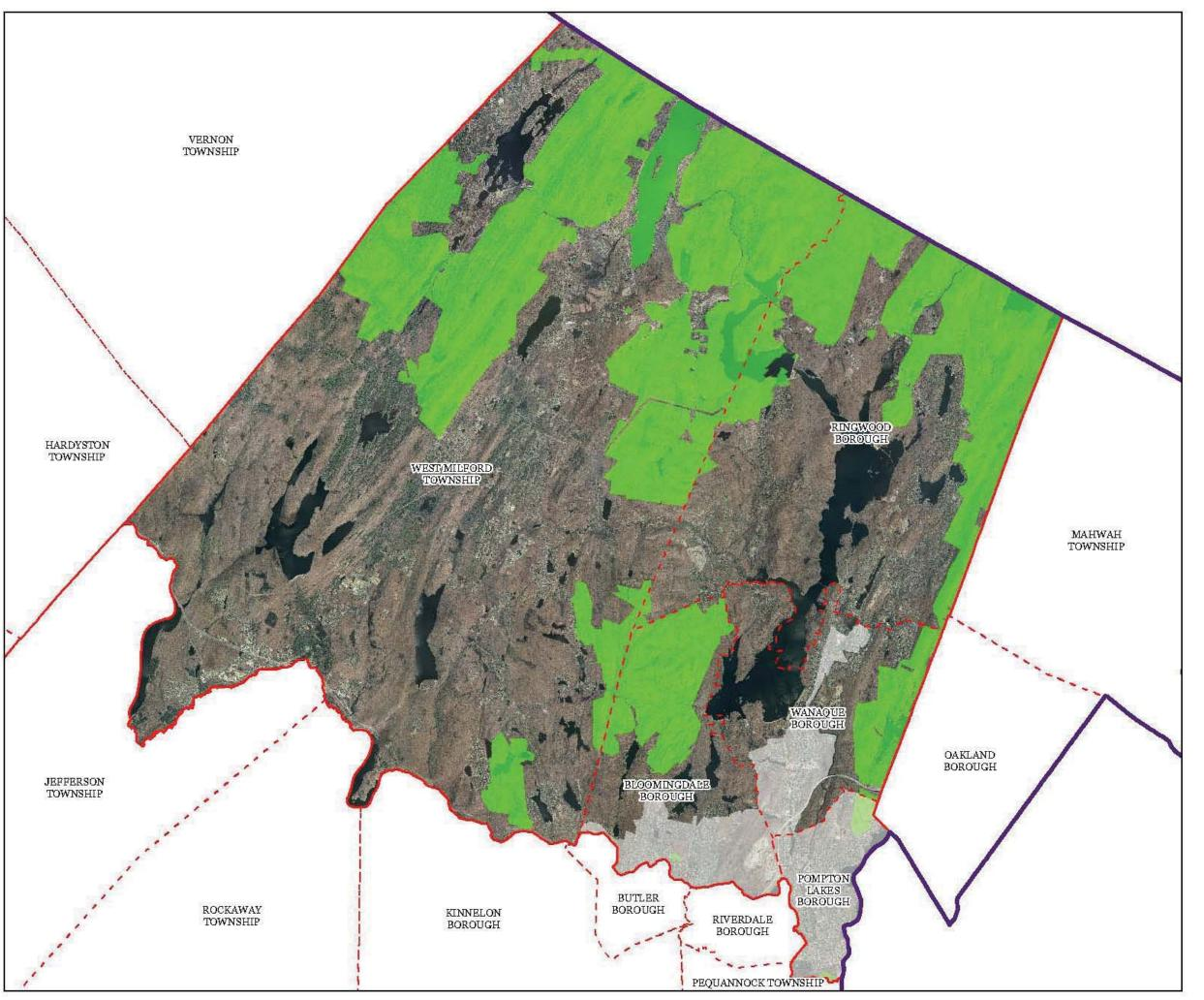


The County of Passaic has not petitioned for Plan Conformance for the Planning Area, and therefore any Planning Area information provided in this document is provided for informational purposes only.







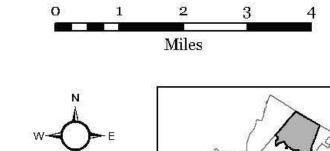


Passaic County Master Plan Highlands Element Exhibit CC

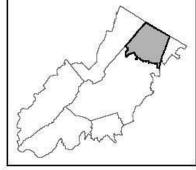
Baseline Scenic Resources Inventory

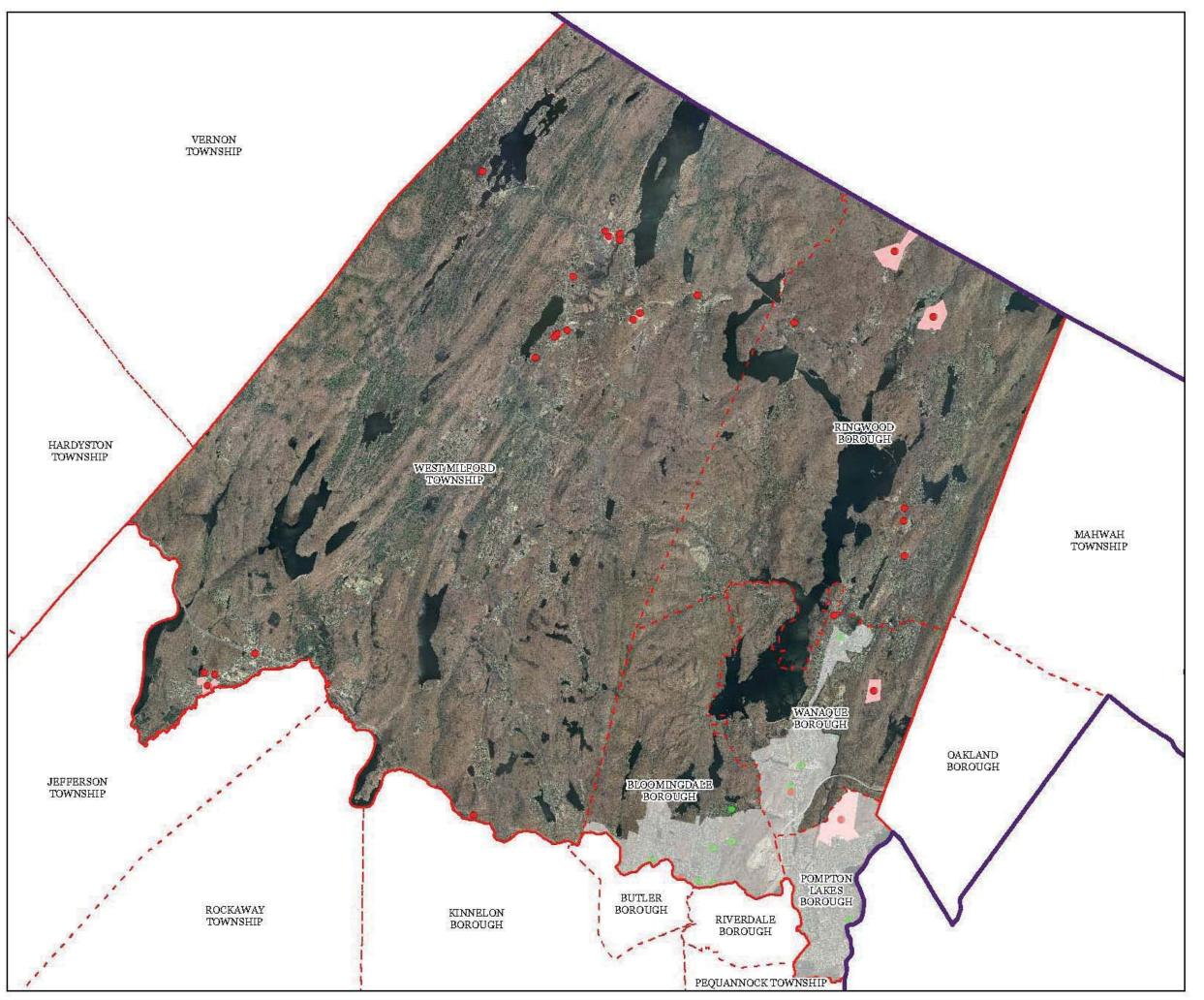


The County of Passaic has not petitioned for Plan Conformance for the Planning Area, and therefore any Planning Area information provided in this document is provided for informational purposes only.









Passaic County Master Plan Highlands Element Exhibit DD

Highlands Contaminated Site Inventory

Highlands Contaminated Site Inventory

Tier 1 Sites

Tier 1 Sites (Polygons)

Tier 2 Sites

Municipal Boundaries


County Boundaries

Highlands Region Boundary

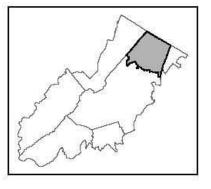
Highlands Preservation Area

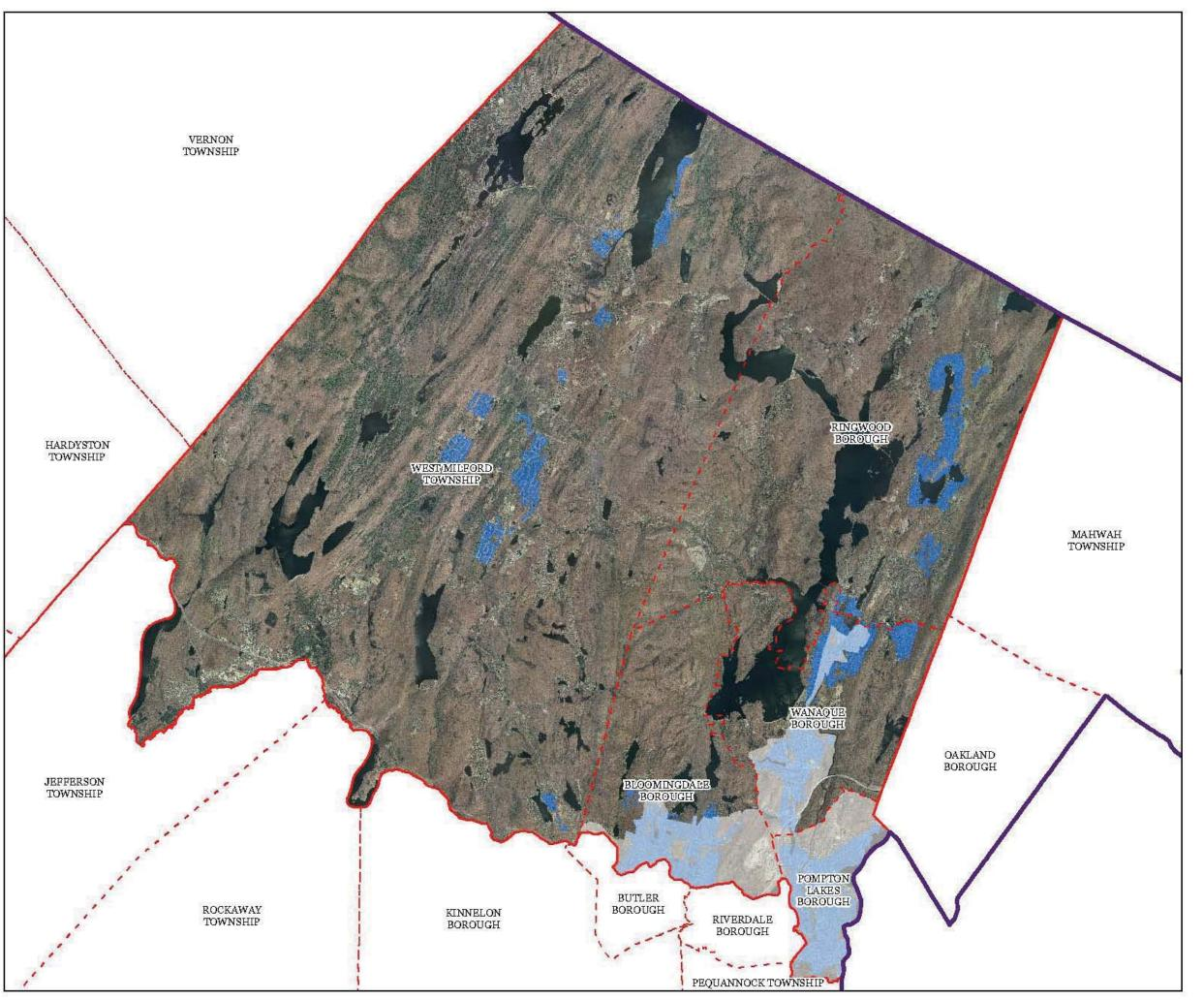
Highlands Planning Area

The County of Passaic has not petitioned for Plan Conformance for the Planning Area, and therefore any Planning Area information provided in this document is provided for informational purposes only.







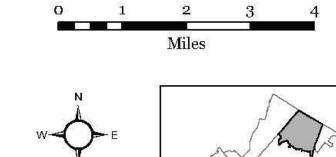


Passaic County Master Plan Highlands Element Exhibit EE

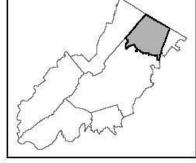
Public Community Water Systems

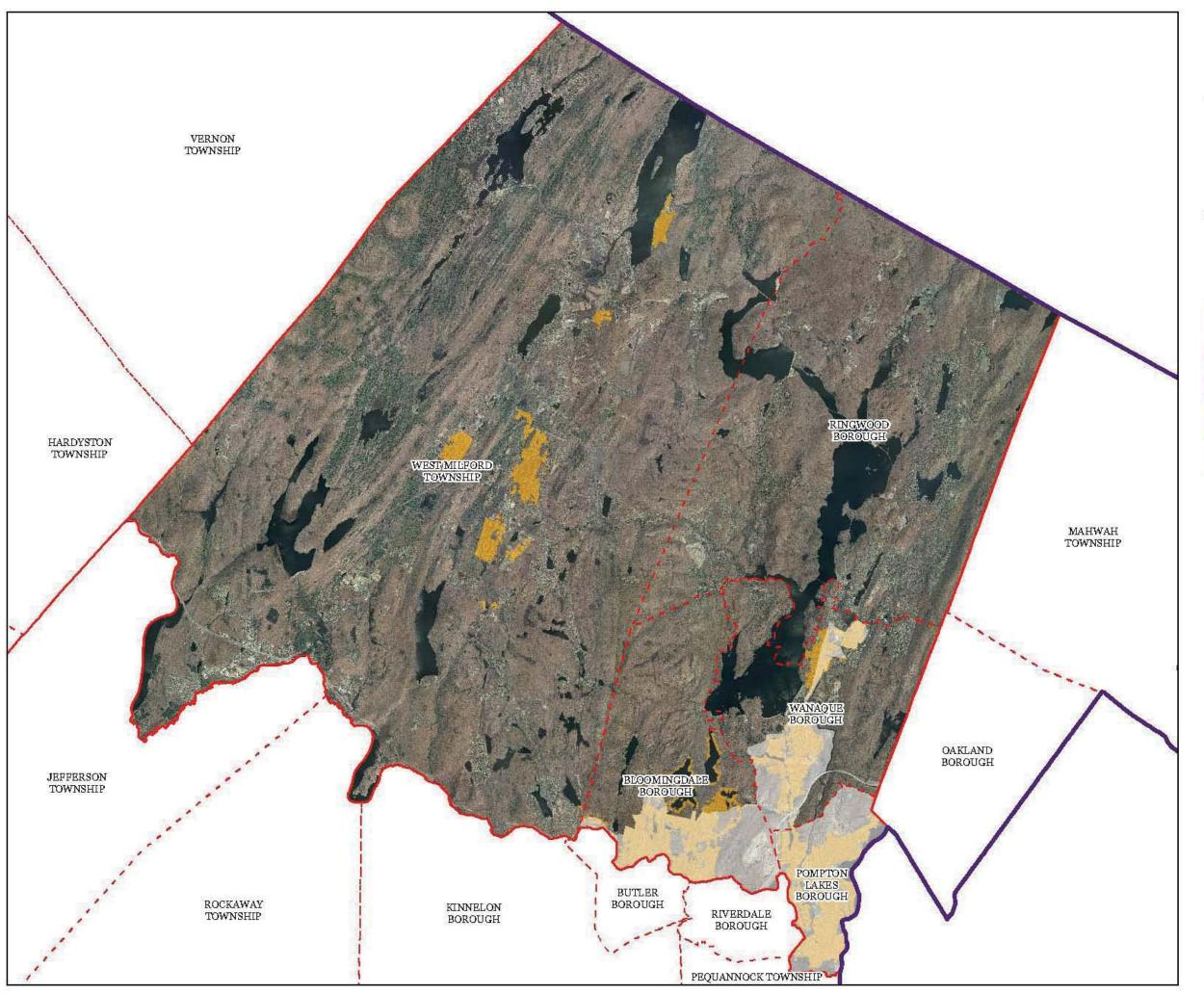


The County of Passaic has not petitioned for Plan Conformance for the Planning Area, and therefore any Planning Area information provided in this document is provided for informational purposes only.







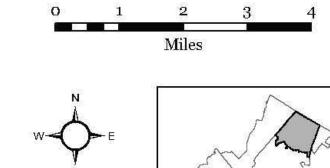


Passaic County Master Plan Highlands Element Exhibit FF

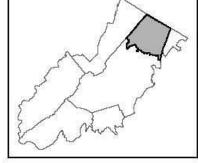
Highlands Domestic Sewerage Facilities

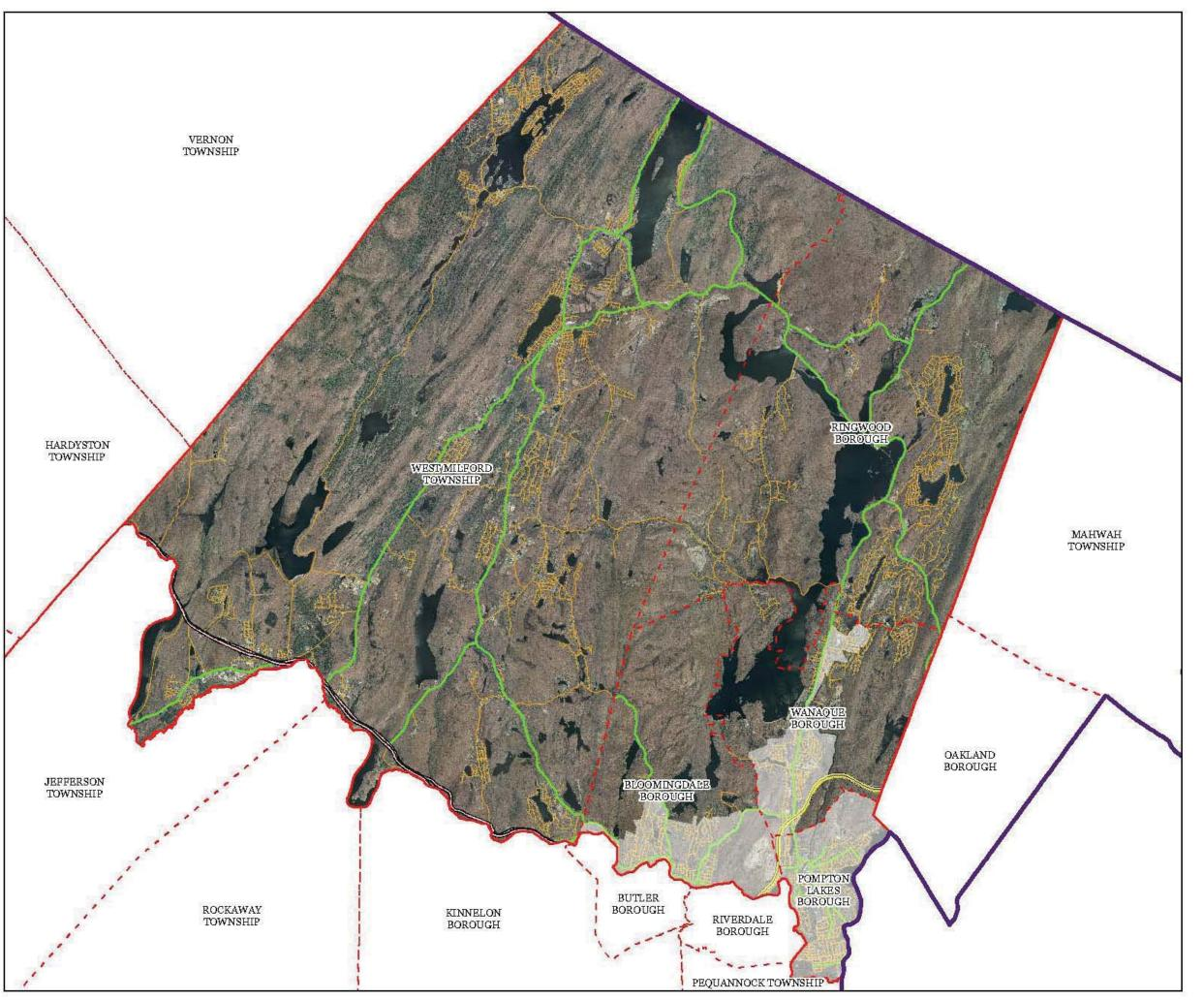


The County of Passaic has not petitioned for Plan Conformance for the Planning Area, and therefore any Planning Area information provided in this document is provided for informational purposes only.









Passaic County Master Plan Highlands Element Exhibit GG Highlands Roadway Network

Roadway Network

— Interstate Highways

— U.S. Routes

— State Routes

— County Routes

Local Routes

Municipal Boundaries

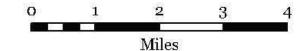
County Boundaries

Highlands Region Boundary

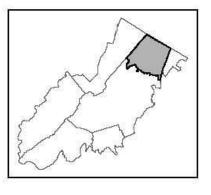
Highlands Preservation Area

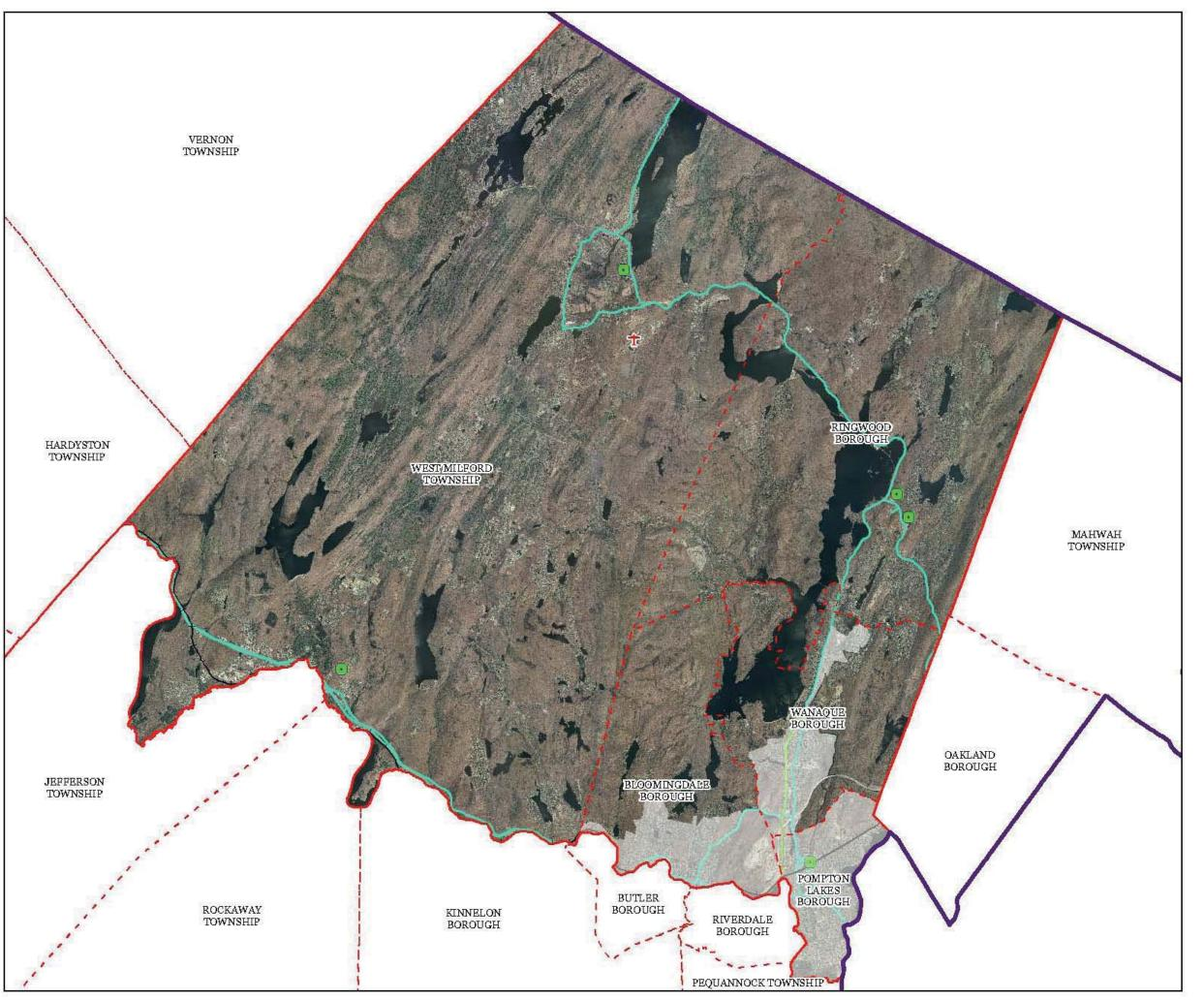
Highlands Planning Area

The County of Passaic has not petitioned for Plan Conformance for the Planning Area, and therefore any Planning Area information provided in this document is provided for informational purposes only.







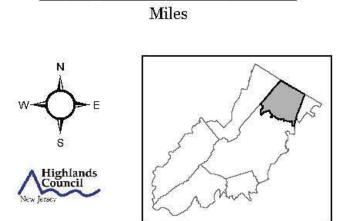


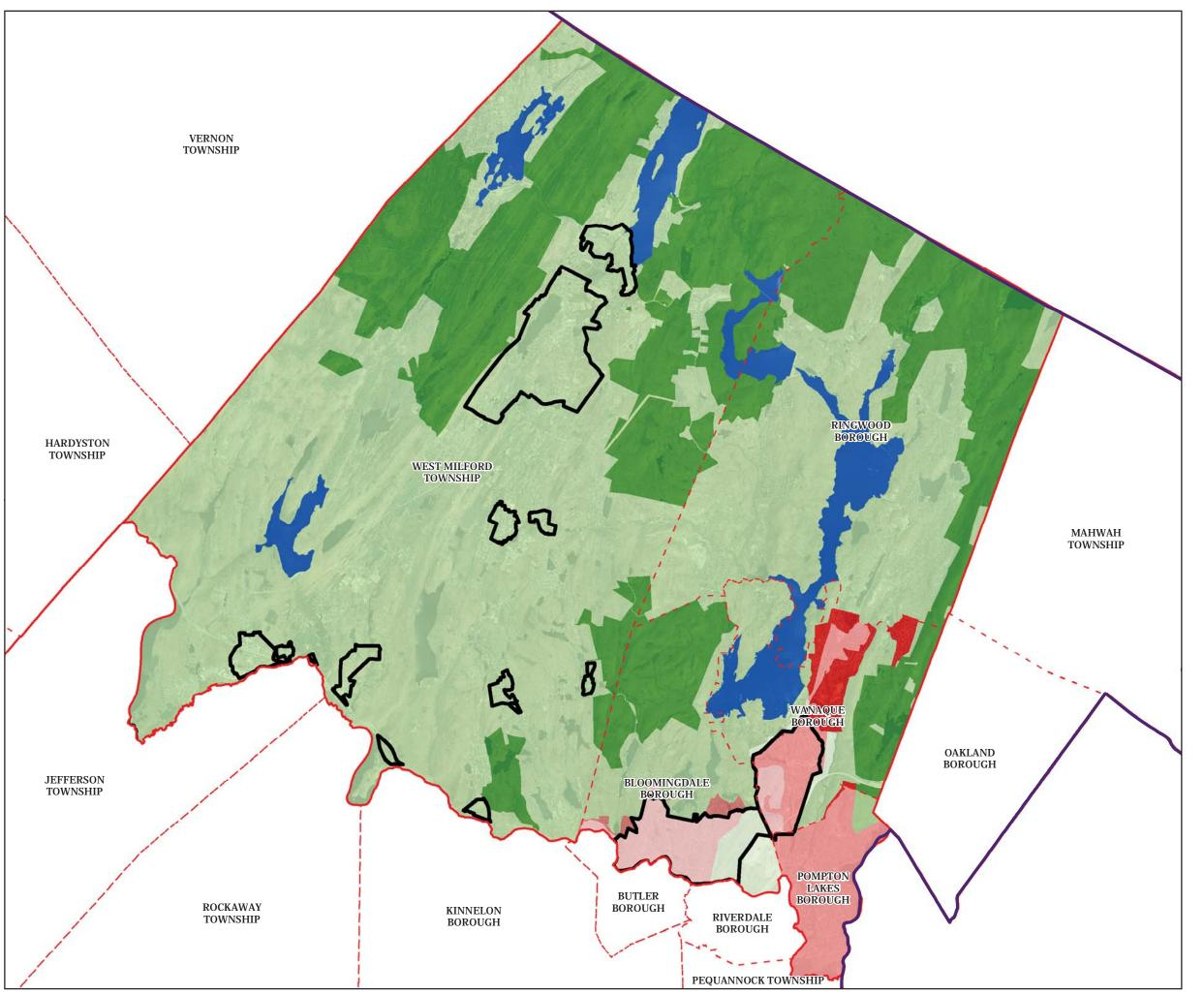
Passaic County Master Plan Highlands Element Exhibit HH

Highlands Transit Network




The County of Passaic has not petitioned for Plan Conformance for the Planning Area, and therefore any Planning Area information provided in this document is provided for informational purposes only.





Passaic County Master Plan Highlands Element Exhibit II

SDRP Planning Areas & Designated Centers



The County of Passaic has not petitioned for Plan Conformance for the Planning Area, and therefore any Planning Area information provided in this document is provided for informational purposes only.

