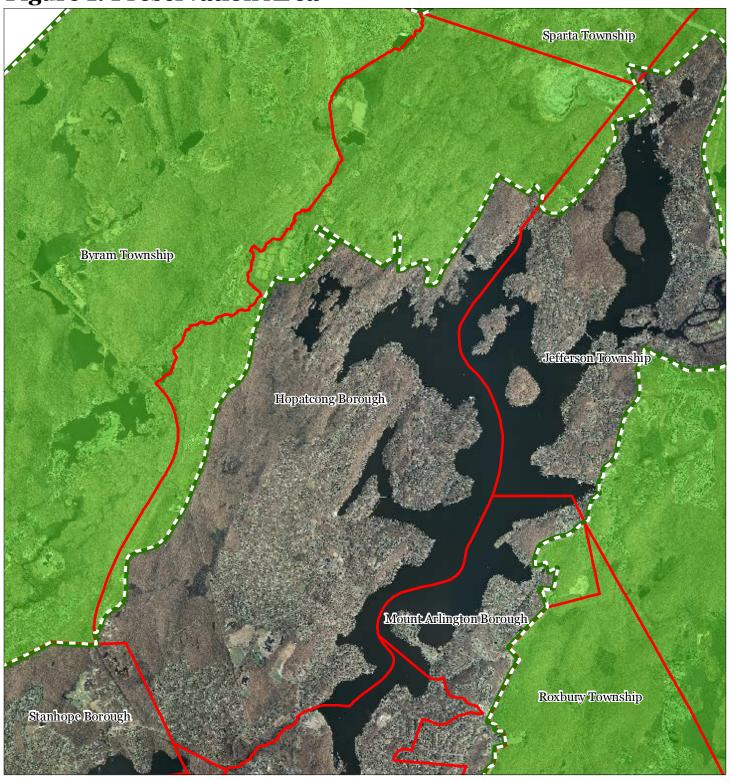
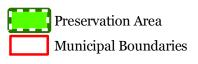
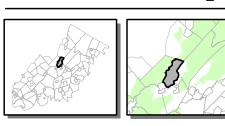
Figure 1: Preservation Area

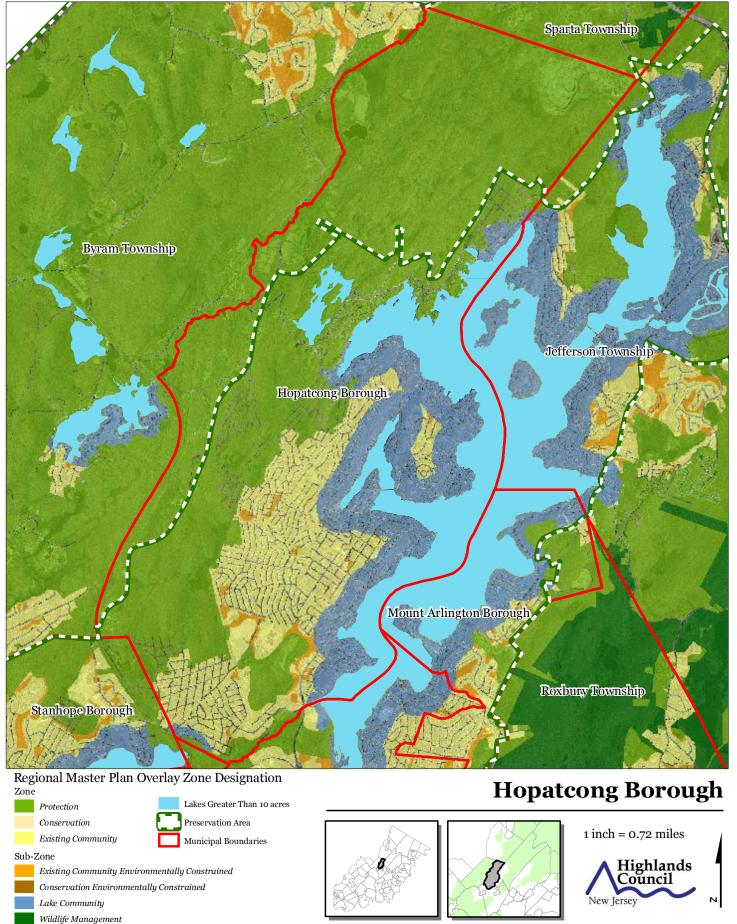




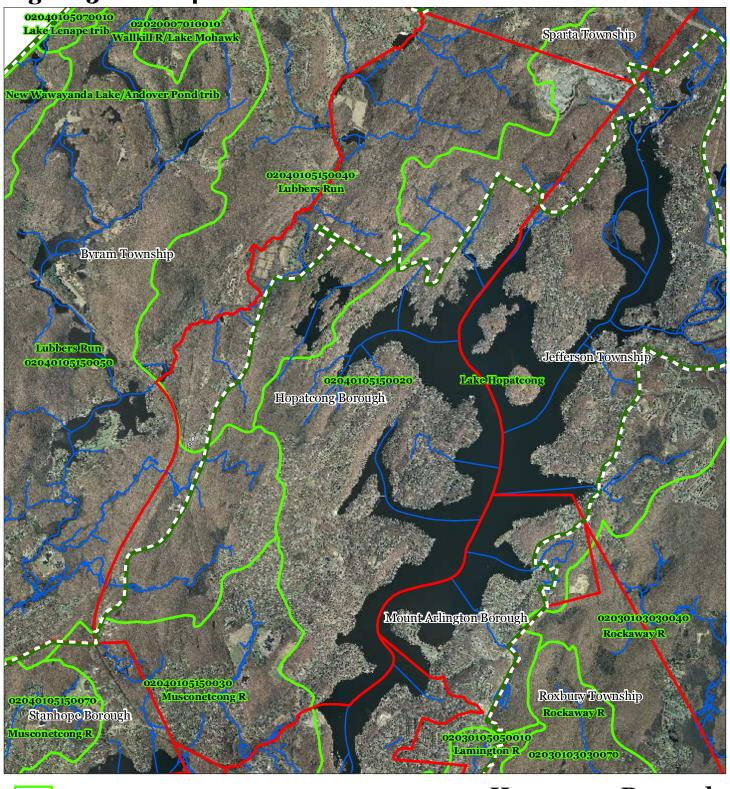


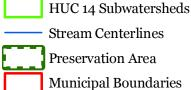






# Figure 3: HUC 14 Boundaries

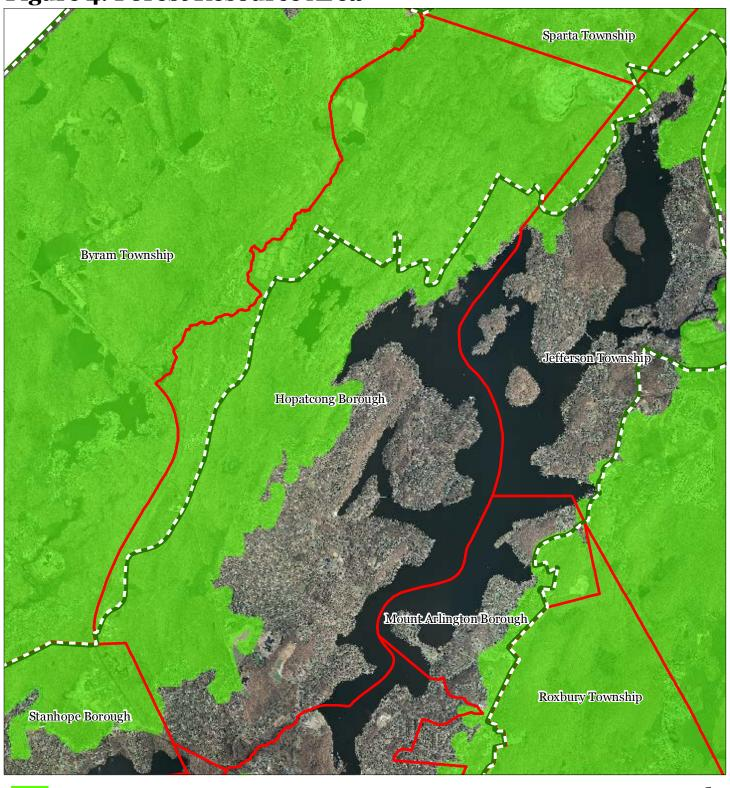




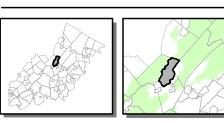




**Figure 4: Forest Resource Area** 

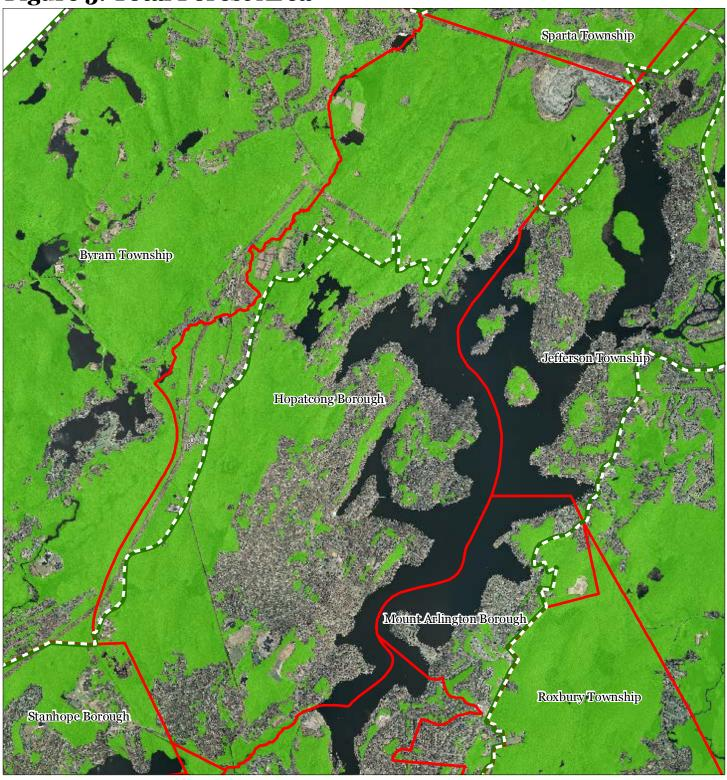




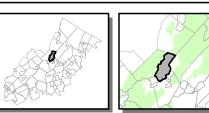




**Figure 5: Total Forest Area** 







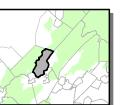
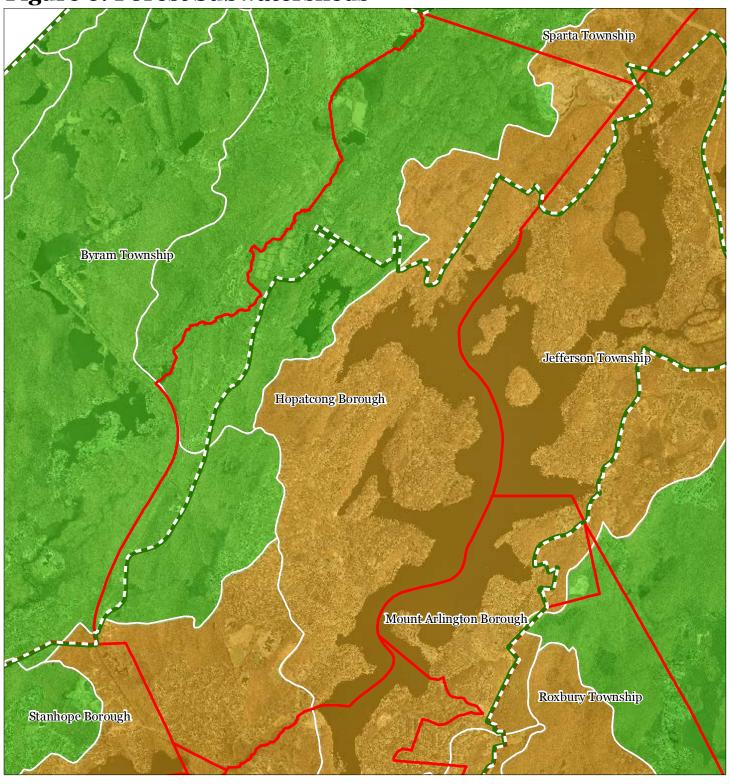




Figure 6: Forest Subwatersheds



# Low Moderate

Forest Integrity by HUC14 Subwatershed



Preservation Area

Municipal Boundaries



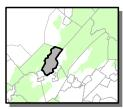




Figure 7: Highlands Open Waters

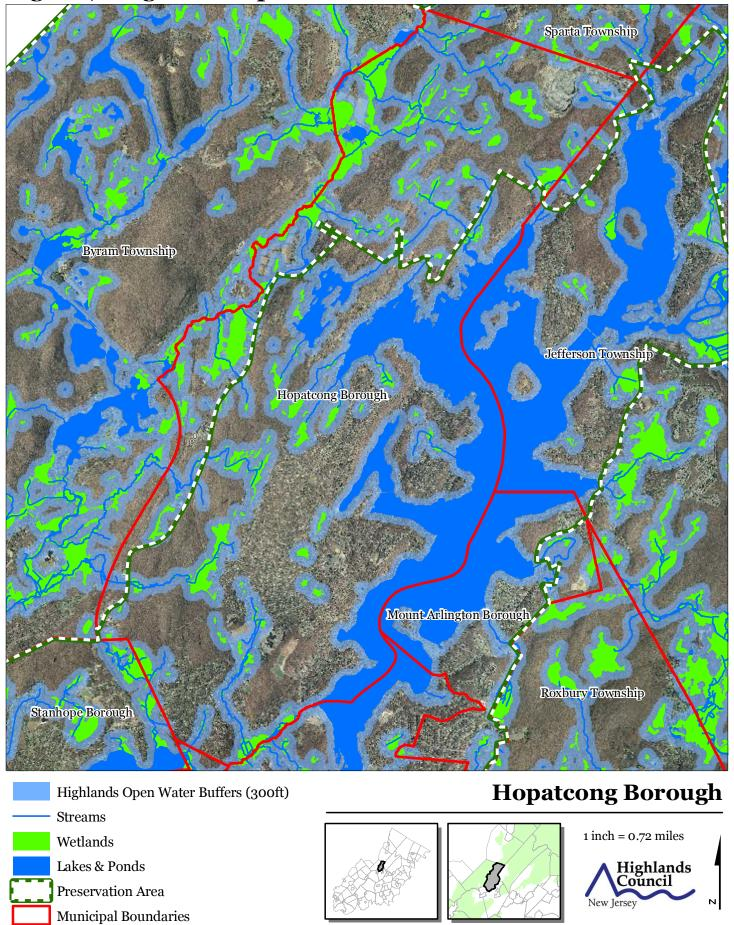


Figure 8: Highlands Riparian Areas

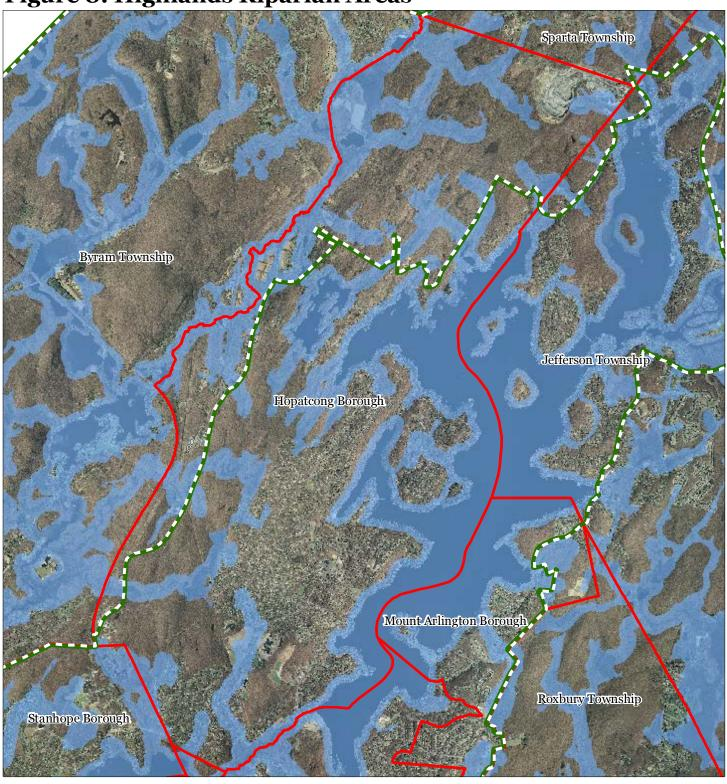
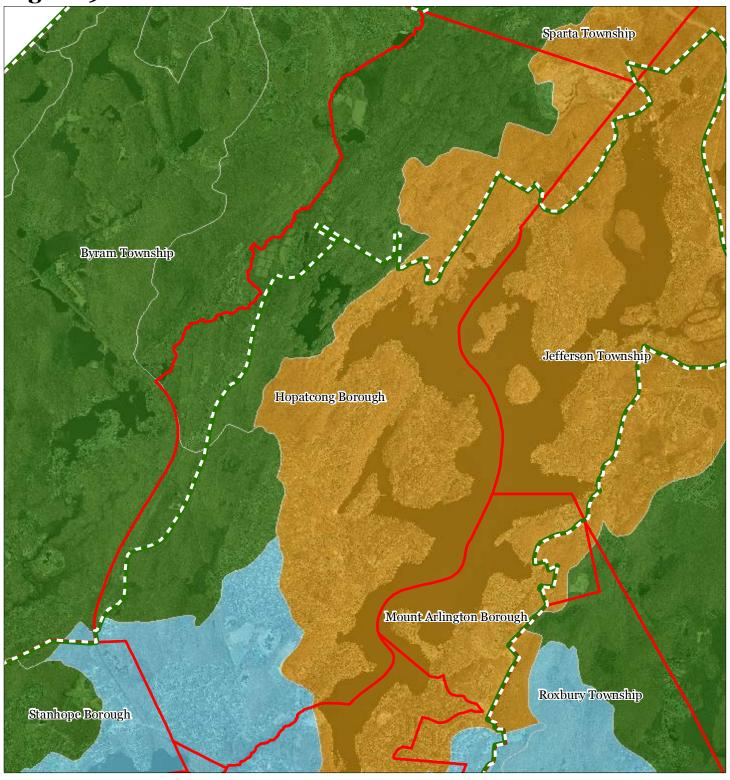




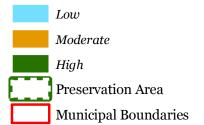




Figure 9: Watershed Values



#### Watershed Values by HUC14 Subwatershed



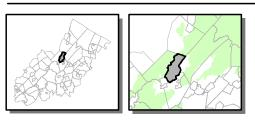
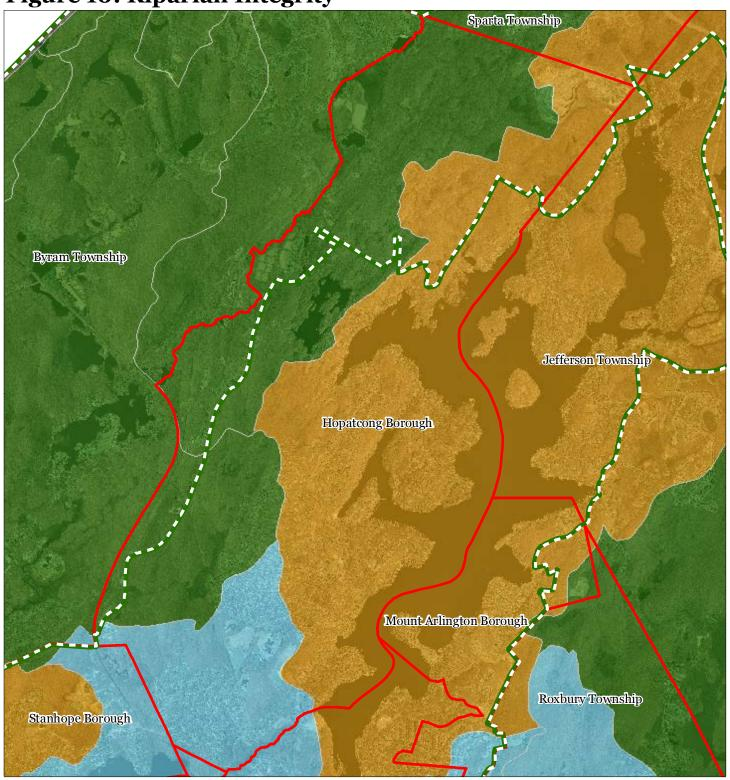




Figure 10: Riparian Integrity



Riparian Integrity by HUC14 Subwatershed







**Figure 11: Steep Slope Protection Areas** 

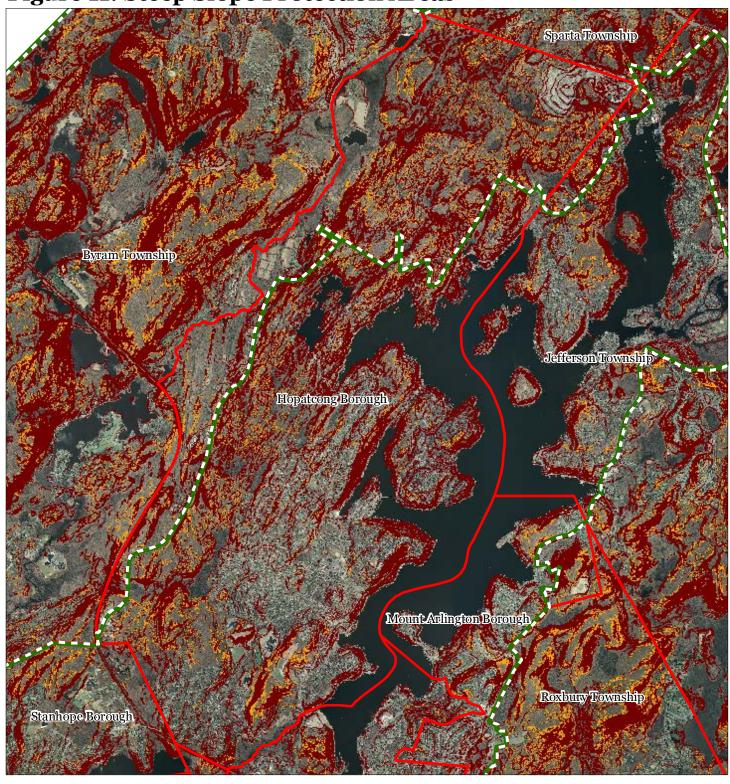
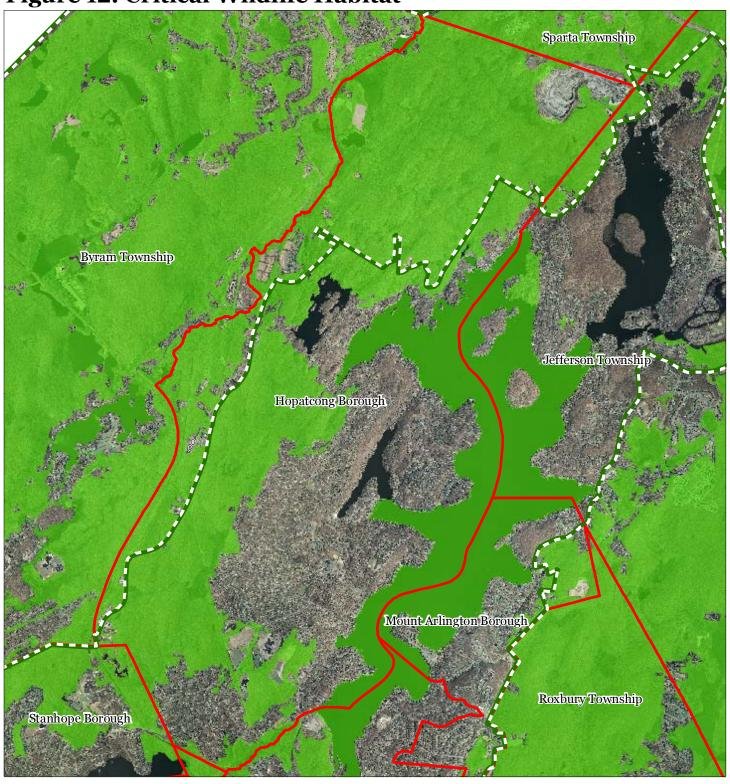








Figure 12: Critical Wildlife Habitat





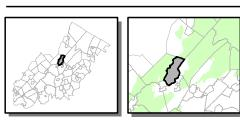
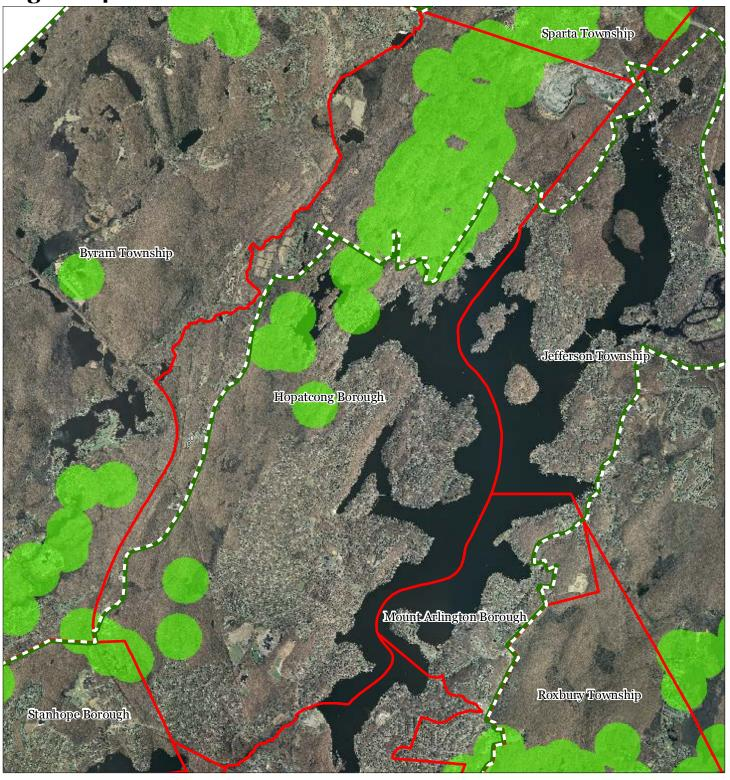




Figure 14: Vernal Pools



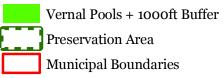






Figure 15: Preserved Lands

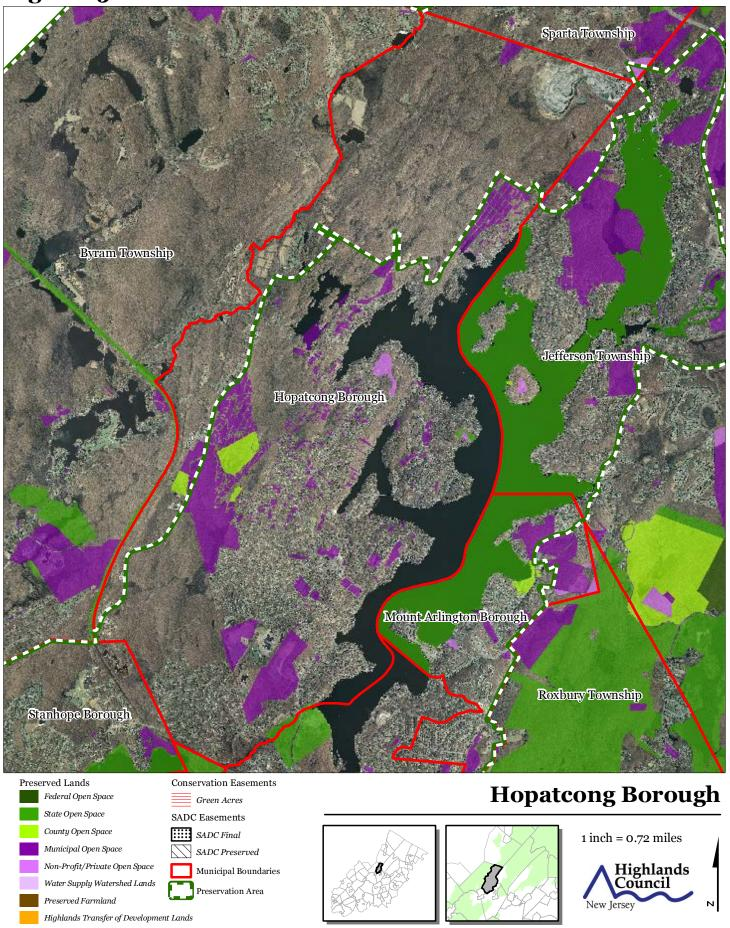
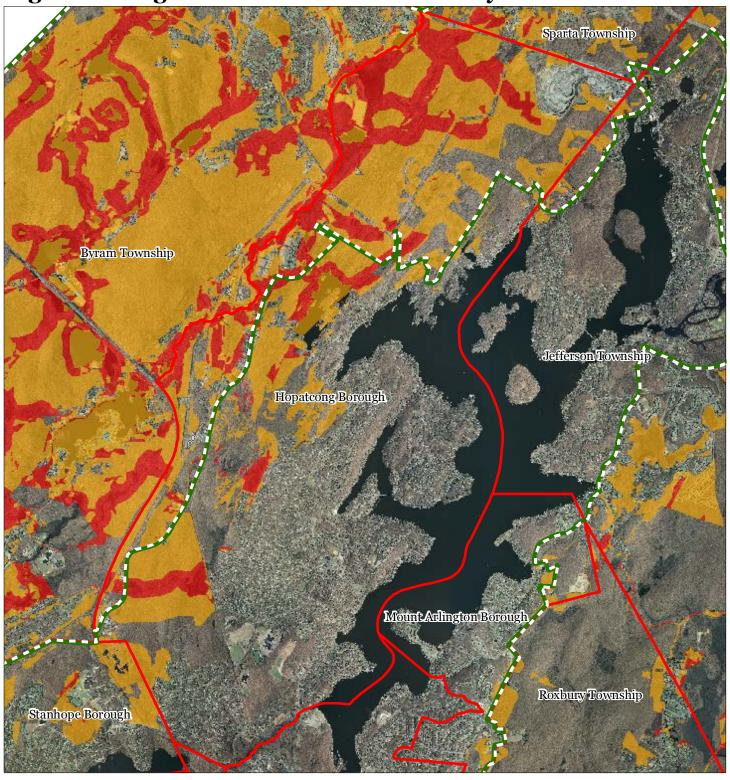
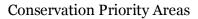


Figure 16: Highlands Conservation Priority Areas



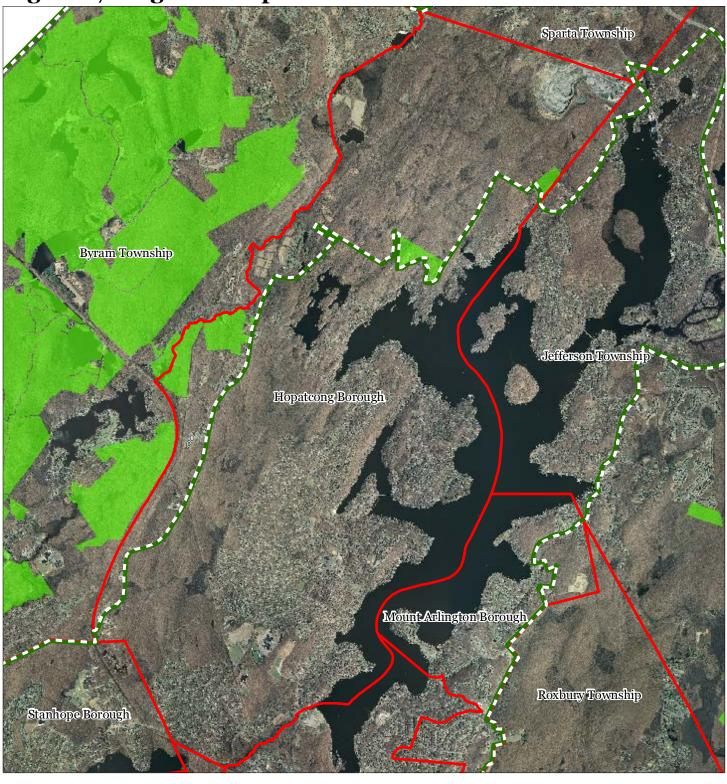


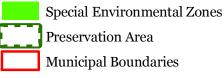






# Figure 17: Highlands Special Environmental Zone





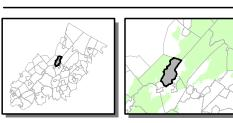
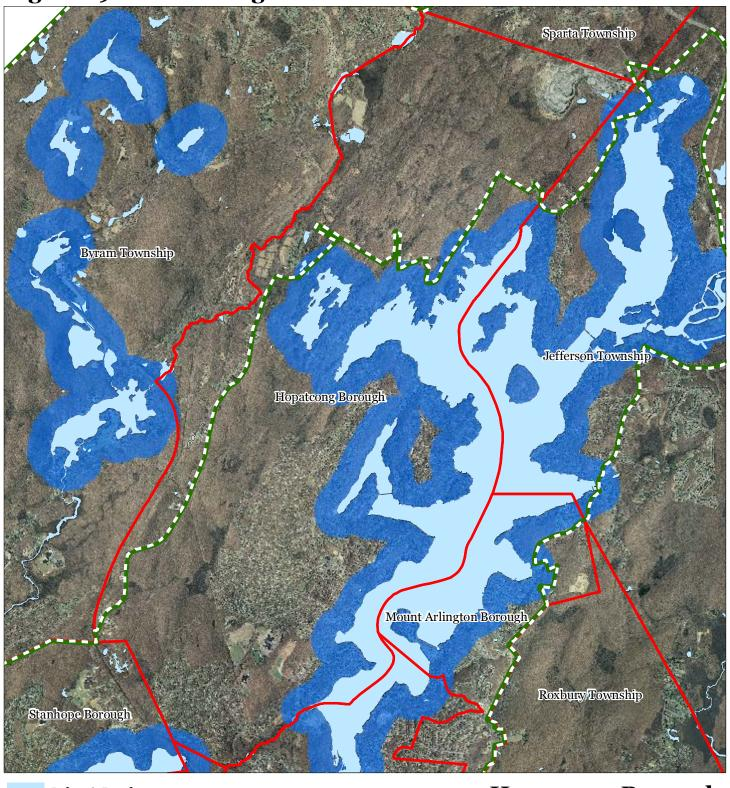




Figure 19: Lake Management Area



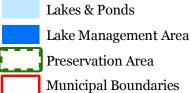






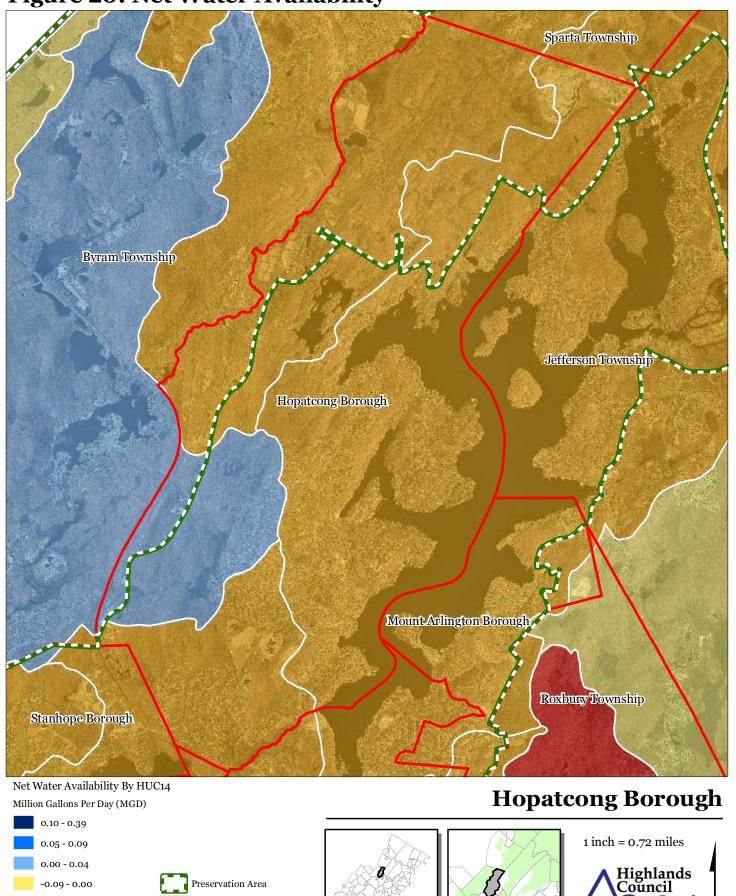
Figure 20: Net Water Availability

Preservation Area

Municipal Boundaries

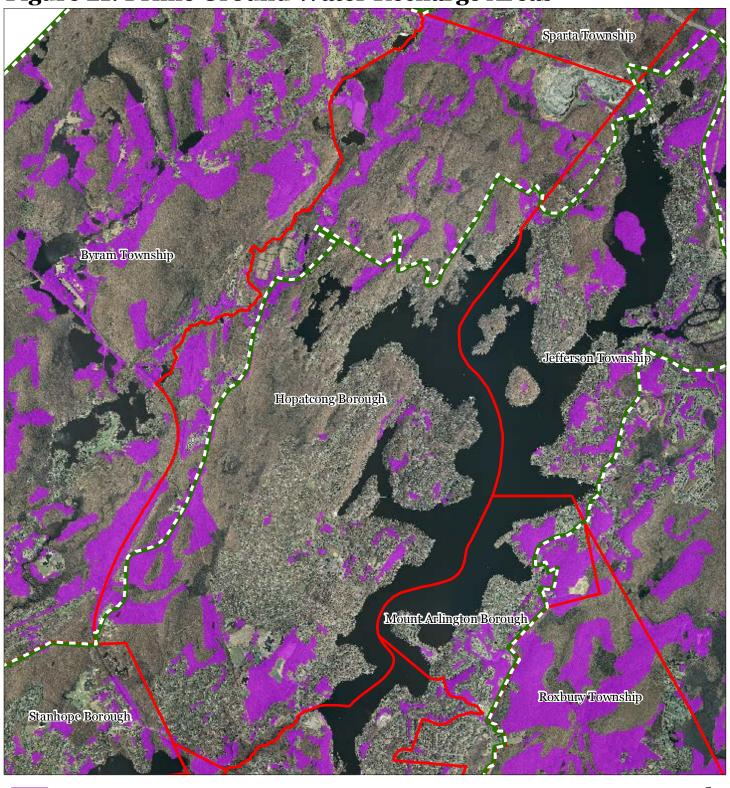
-0.09 - 0.00 -0.99 - -0.10

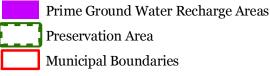
-7.10 - -1.00

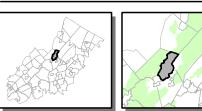


New Jersey

Figure 21: Prime Ground Water Recharge Areas







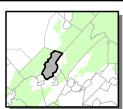
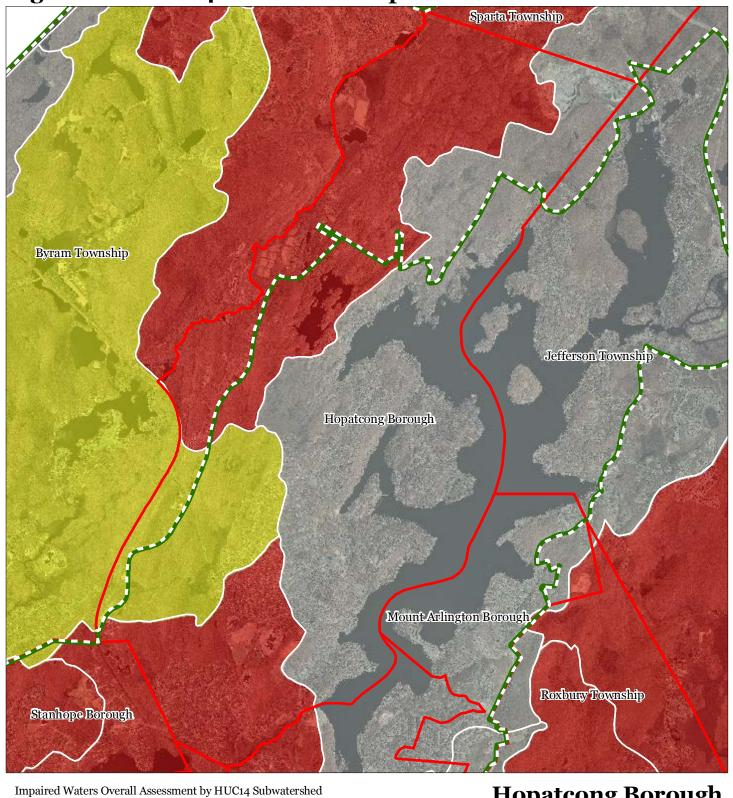




Figure 22: HUC 14s on NJDEP Impaired Waters List





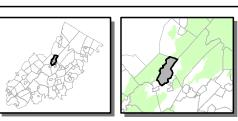
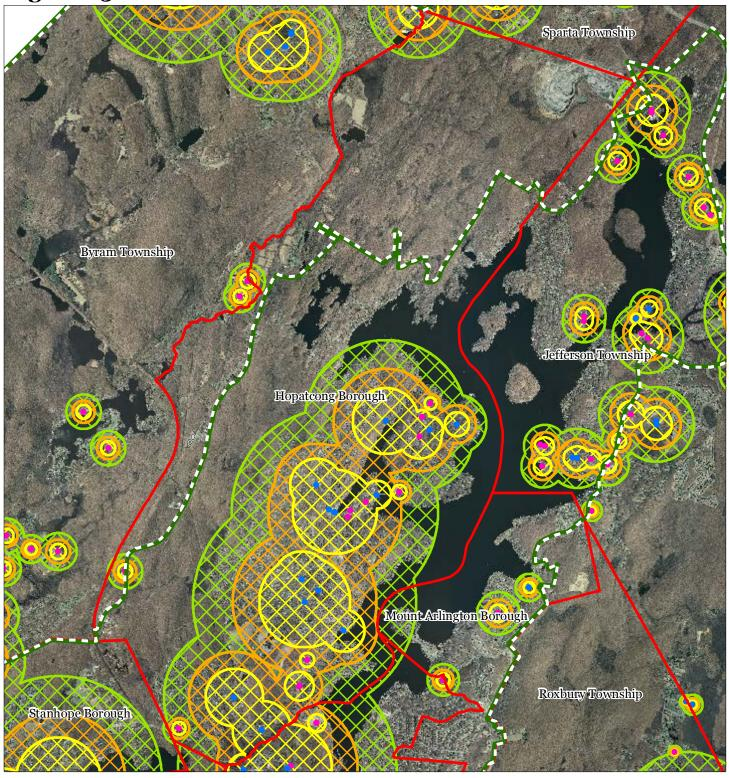


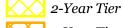


Figure 23: Wellhead Protection Areas



- Public Community Wells
- Public Non-Community Wells

#### Wellhead Protection Areas



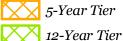
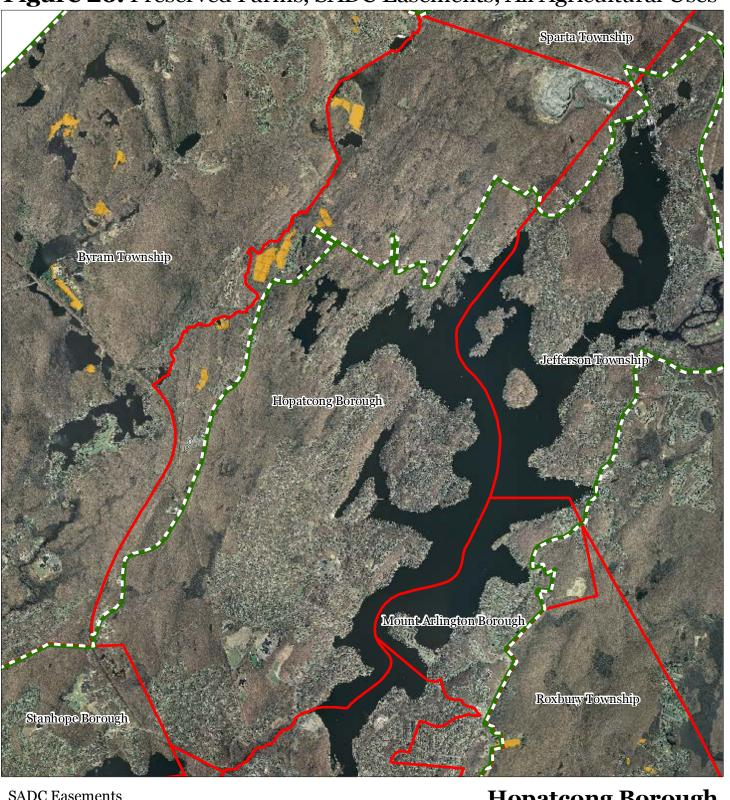








Figure 26: Preserved Farms, SADC Easements, All Agricultural Uses



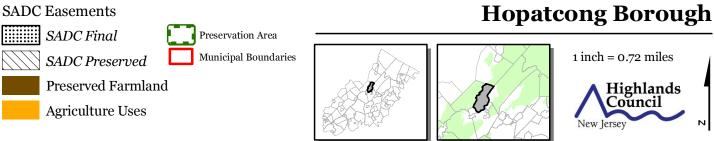
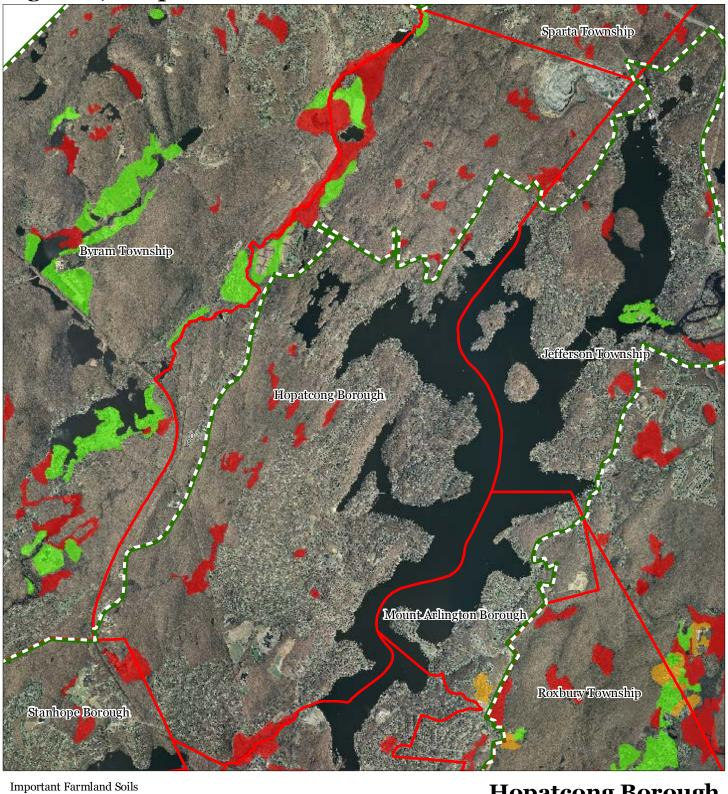


Figure 27: Important Farmland Soils



#### Prime Farmland Farmland of Local Importance $Farmland\ of\ Statewide\ Importance$ Farmland of Unique Importance Preservation Area Municipal Boundaries



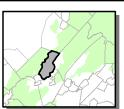




Figure 28: Historic, Cultural, and Archaeological Resources Inventory

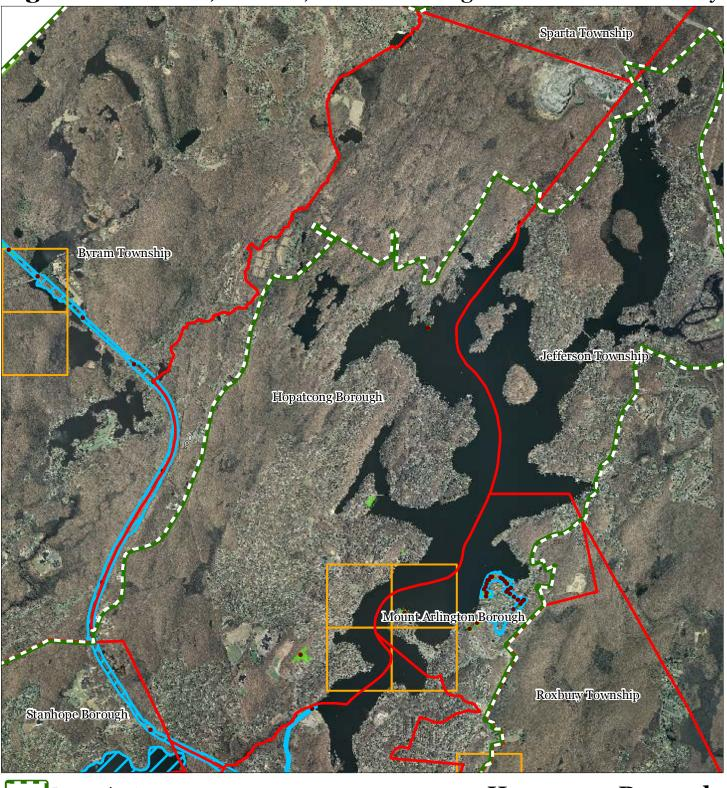
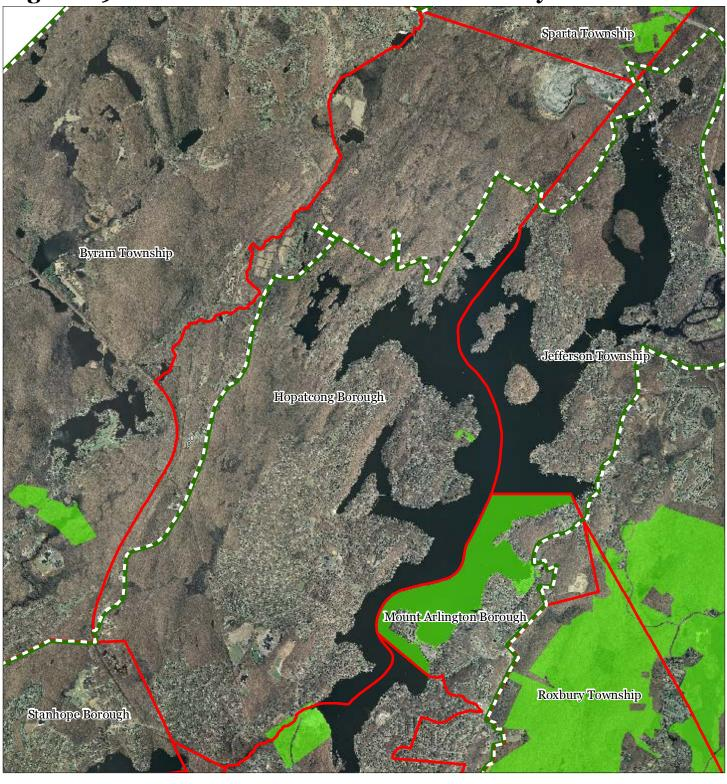








Figure 29: Baseline Scenic Resources Inventory



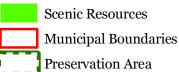
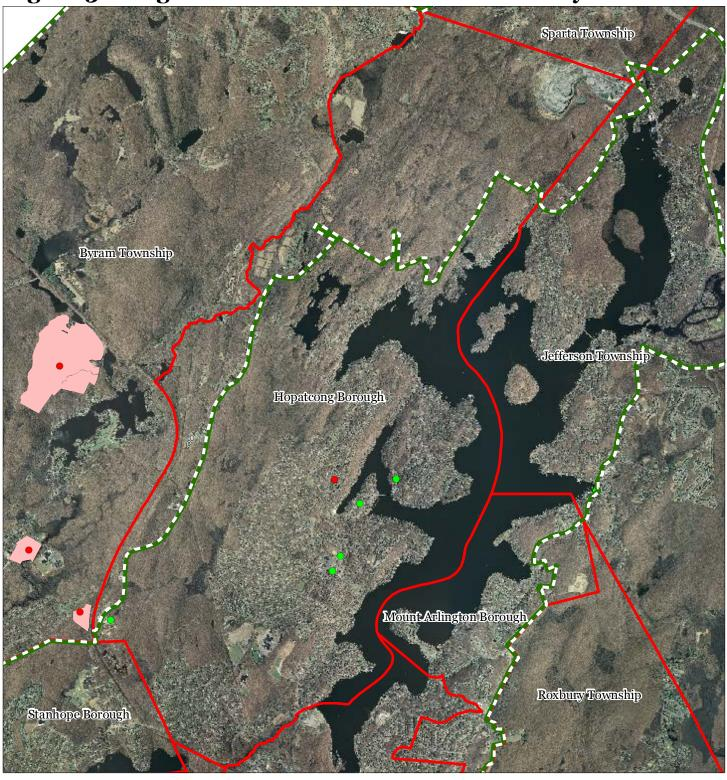




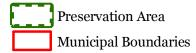


Figure 30: Highlands Contaminated Site Inventory

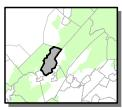


Highlands Contaminated Site Inventory

- Tier 1 Sites
- Tier 1 Sites (Polygons)
- Tier 2 Sites

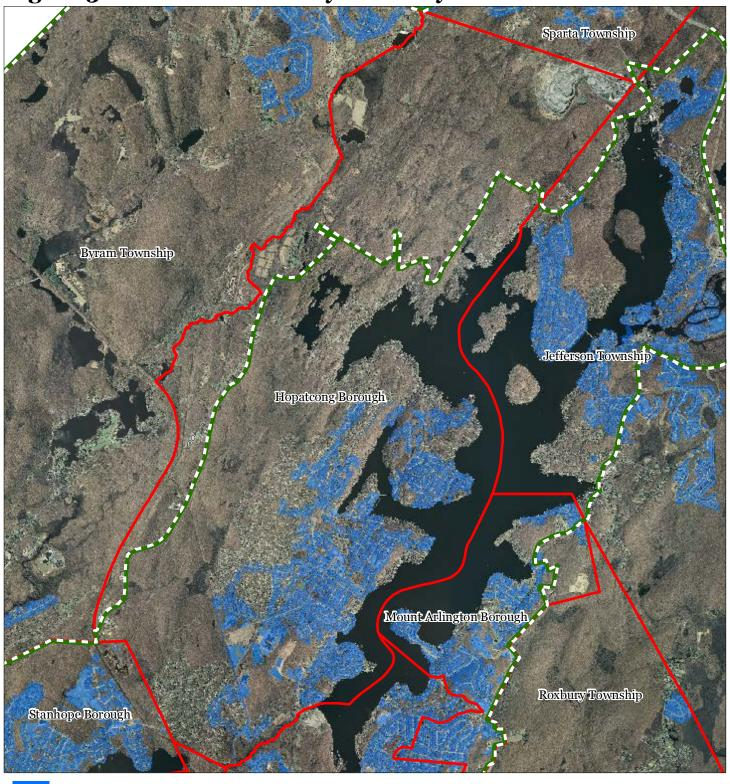


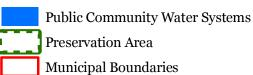


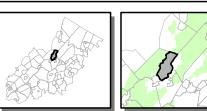




**Figure 31: Public Community Water Systems** 







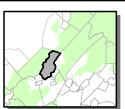
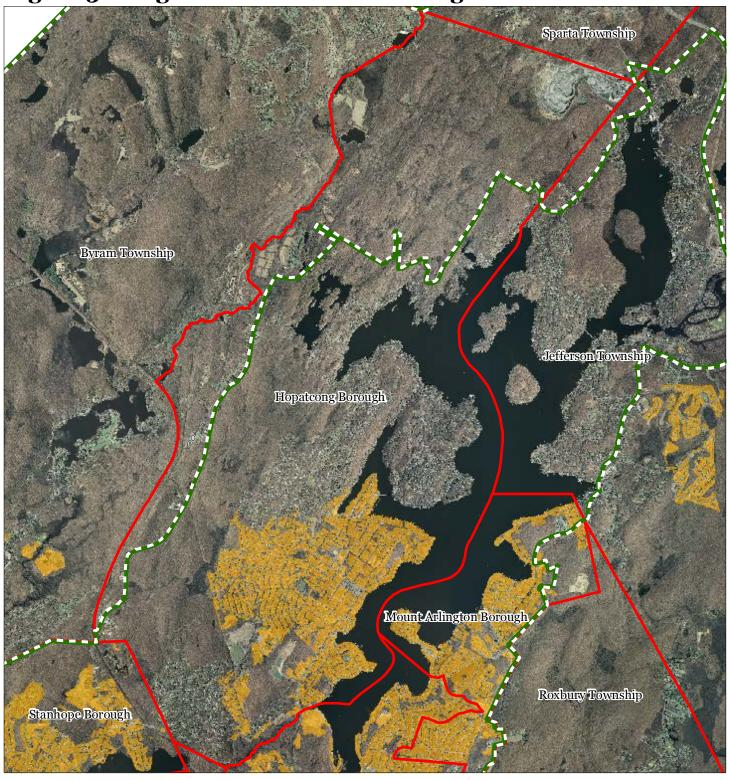




Figure 32: Highlands Domestic Sewerage Facilities



Highlands Domestic Sewerage Facilities

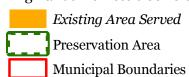
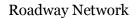




Figure 33: Highlands Roadway Network





Interstate Highways

— U.S. Routes

— State Routes

— County Routes

Local Routes








Figure 34: Highlands Transit Network

