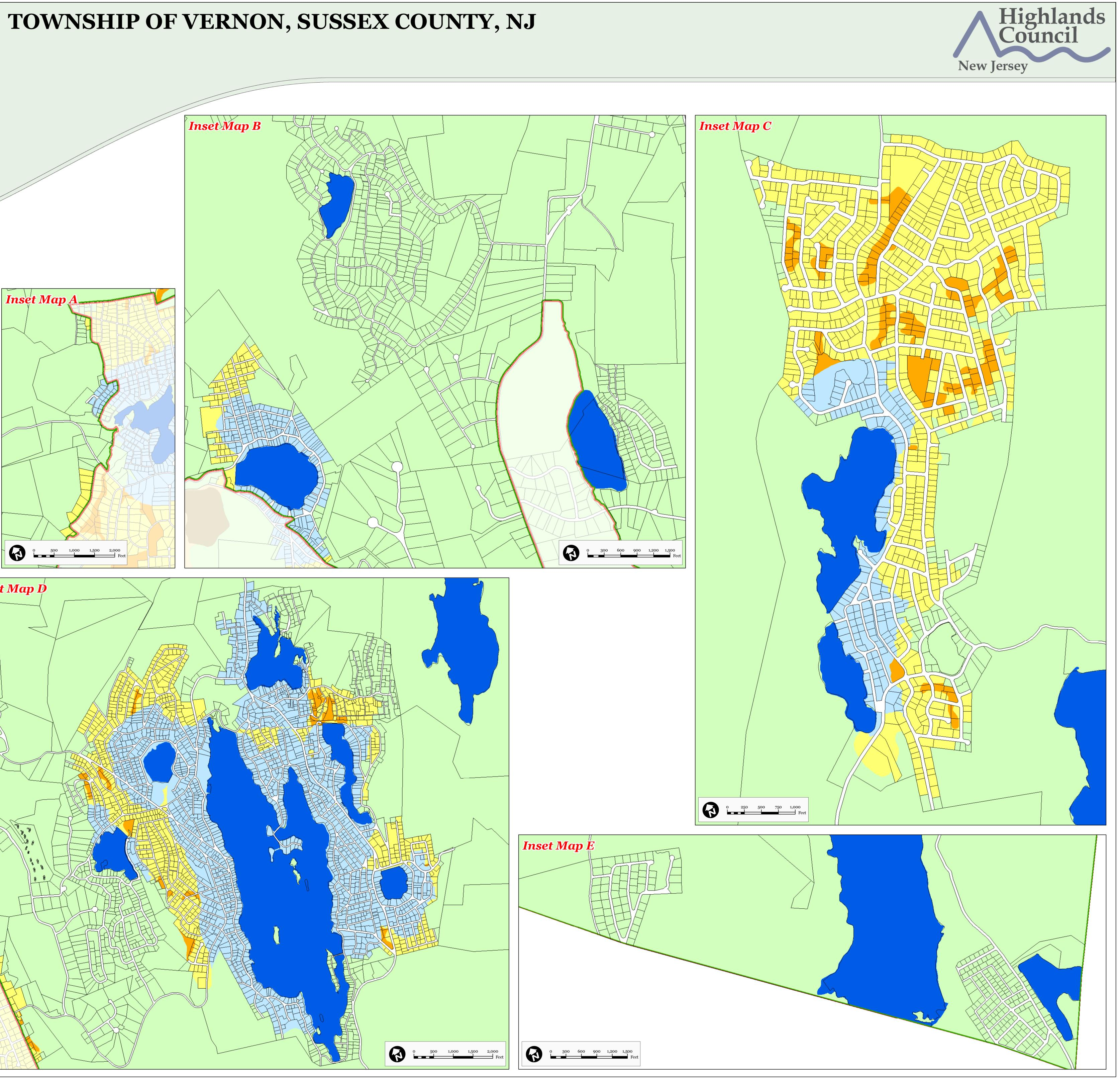


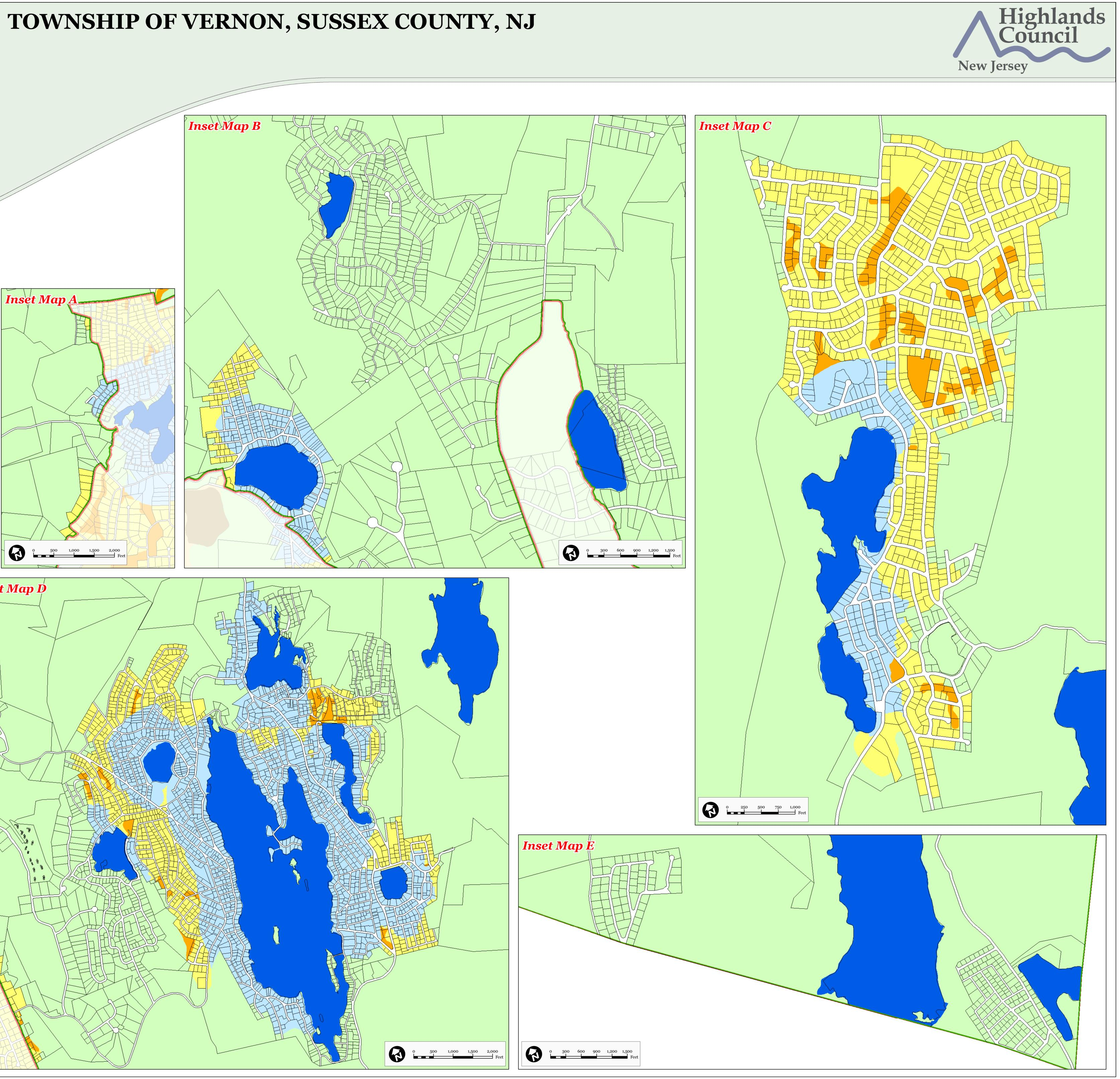


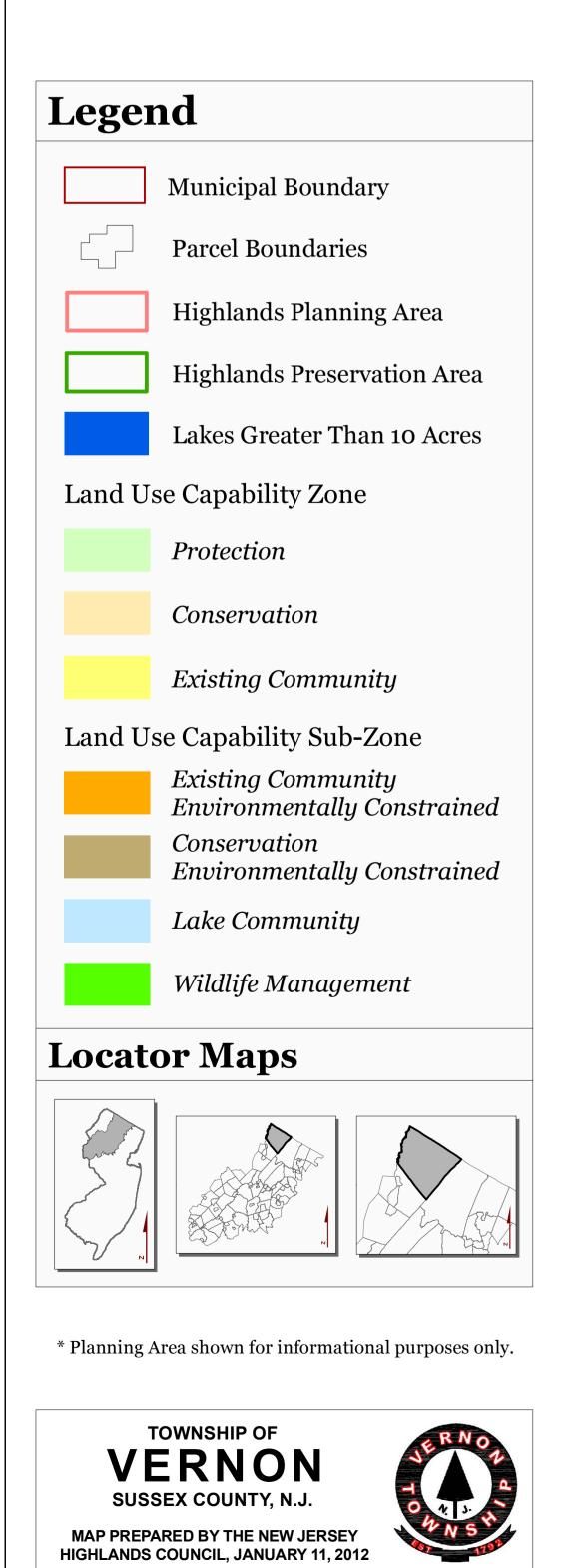
Exhibit 1: (Insets)

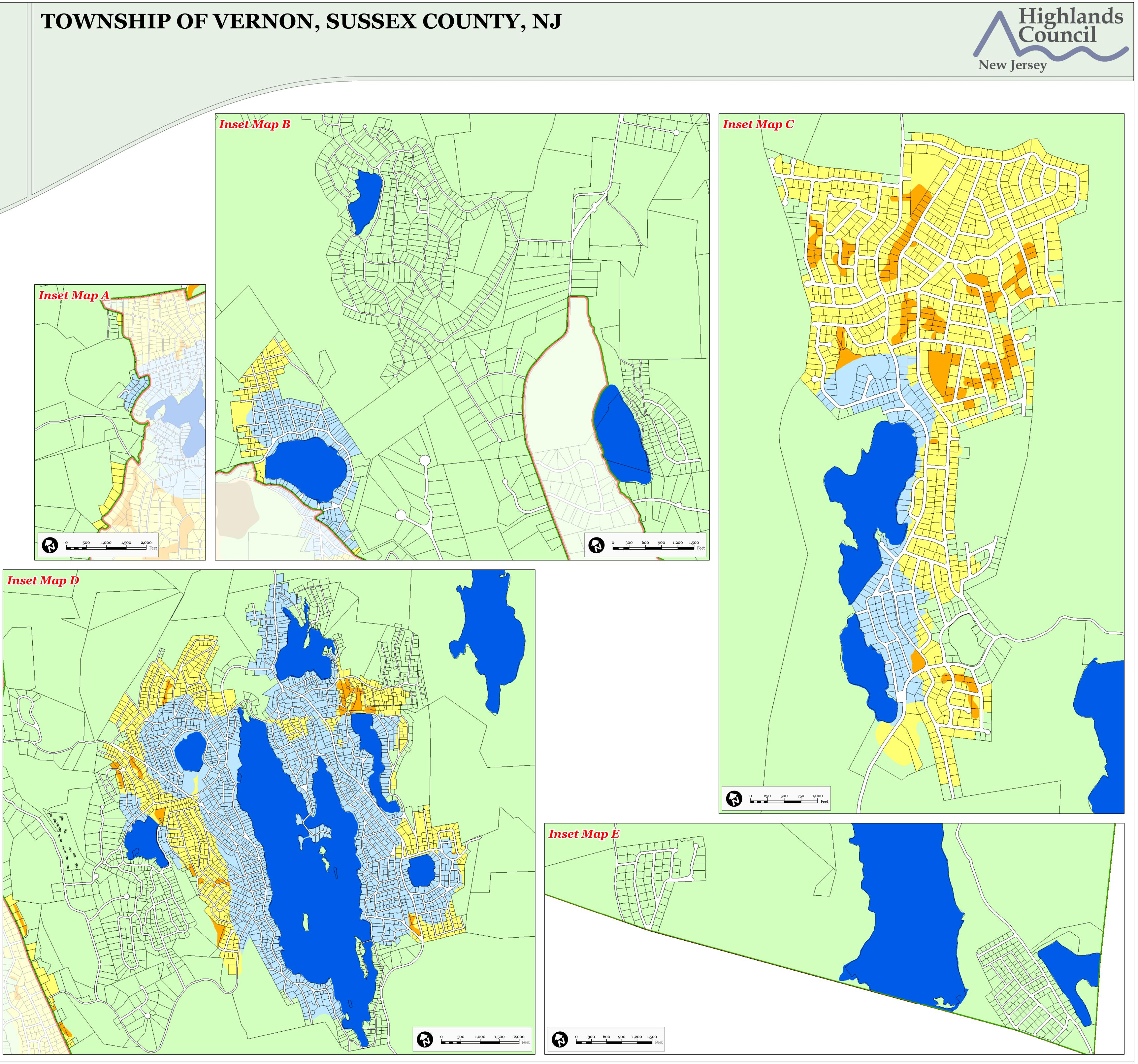
Township of Vernon Highlands Preservation Area*

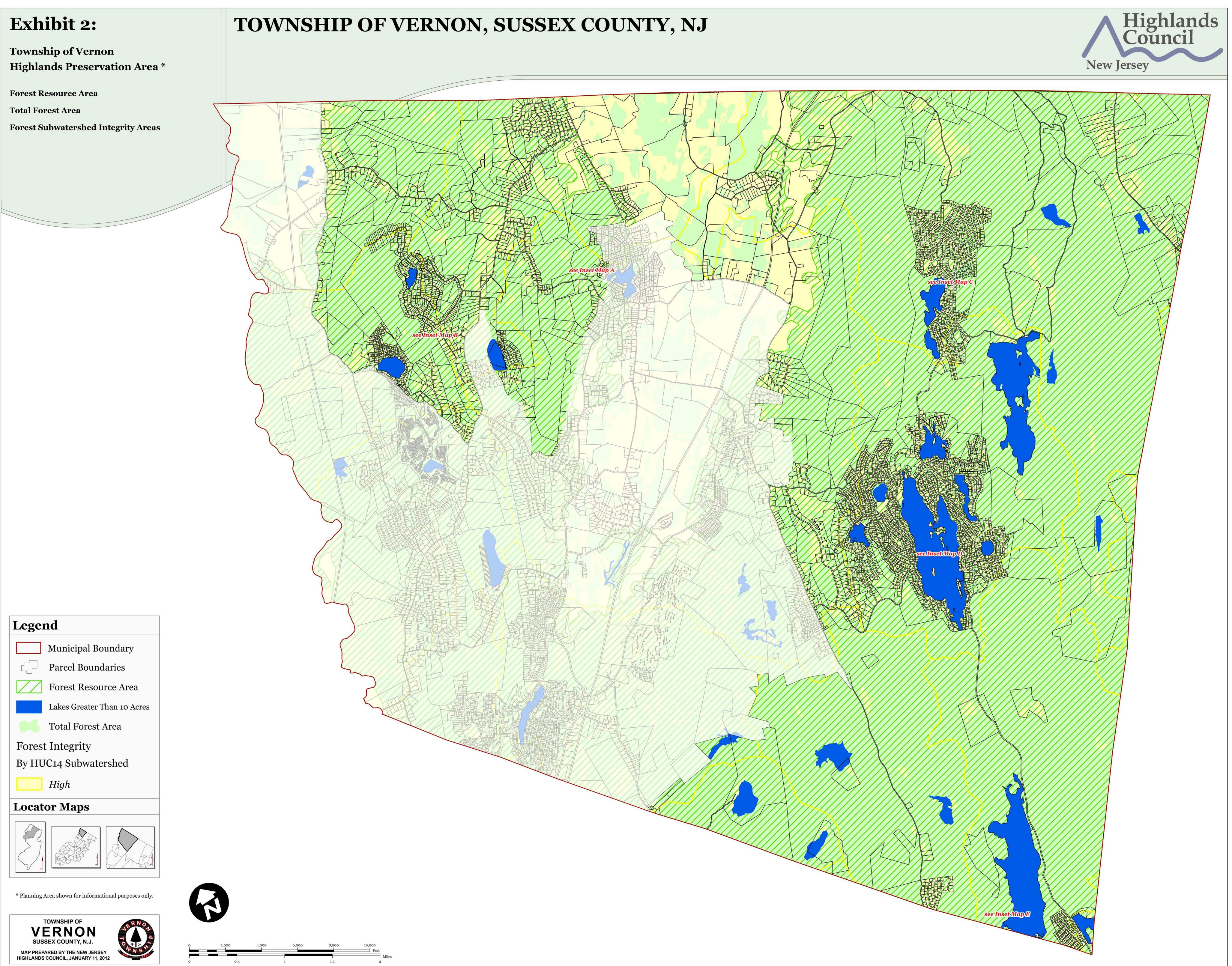
Highlands Zones and Sub-Zones

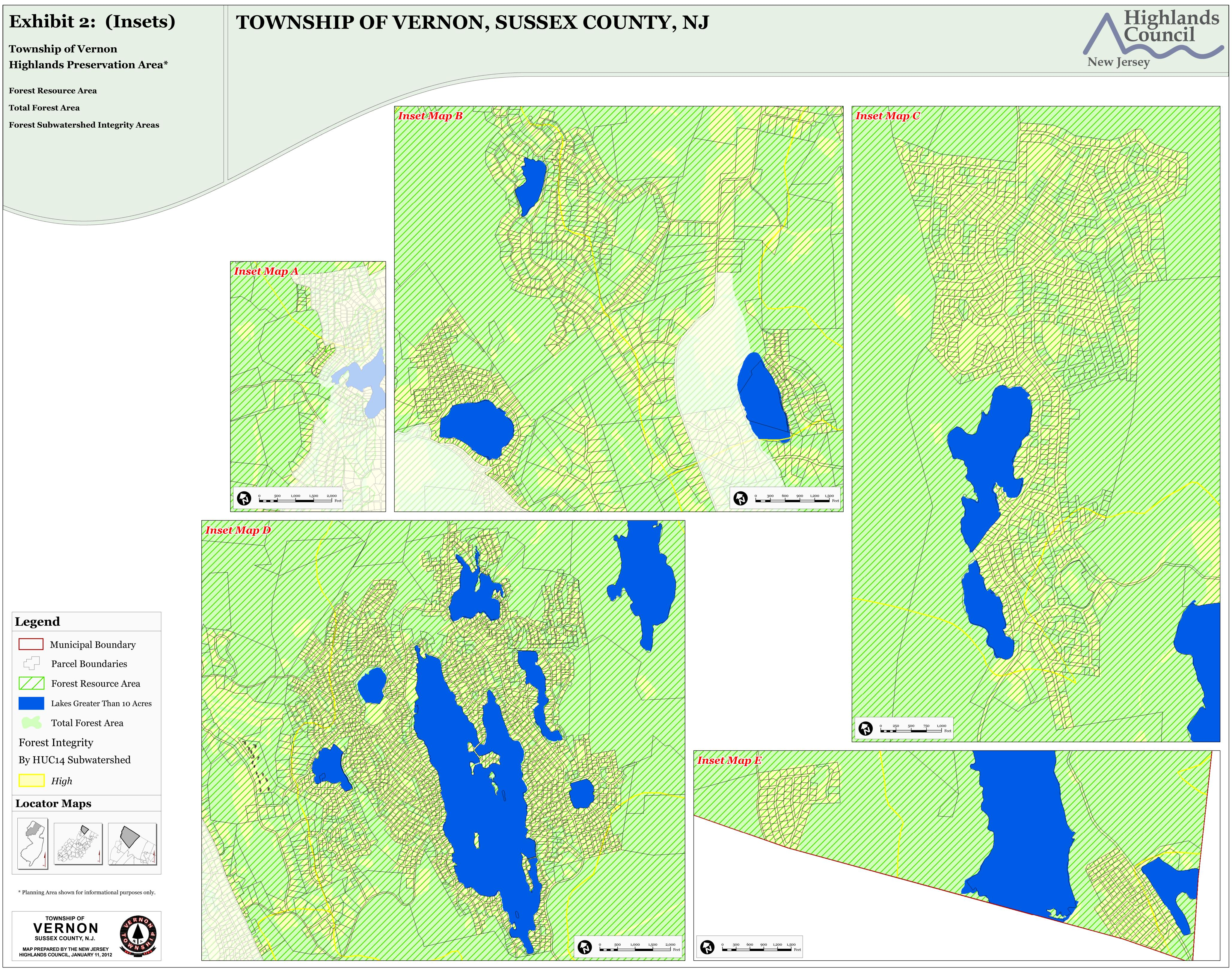


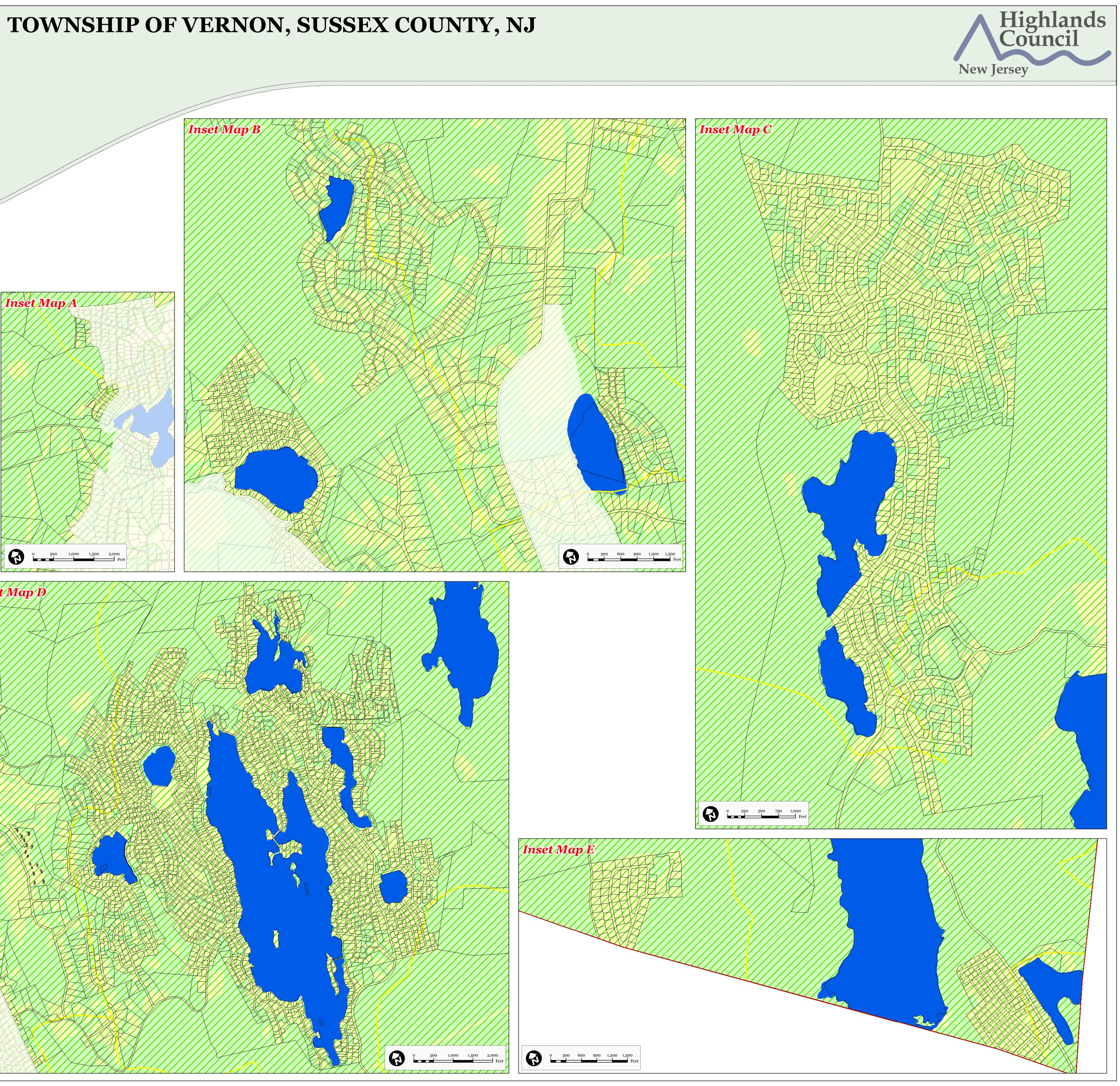












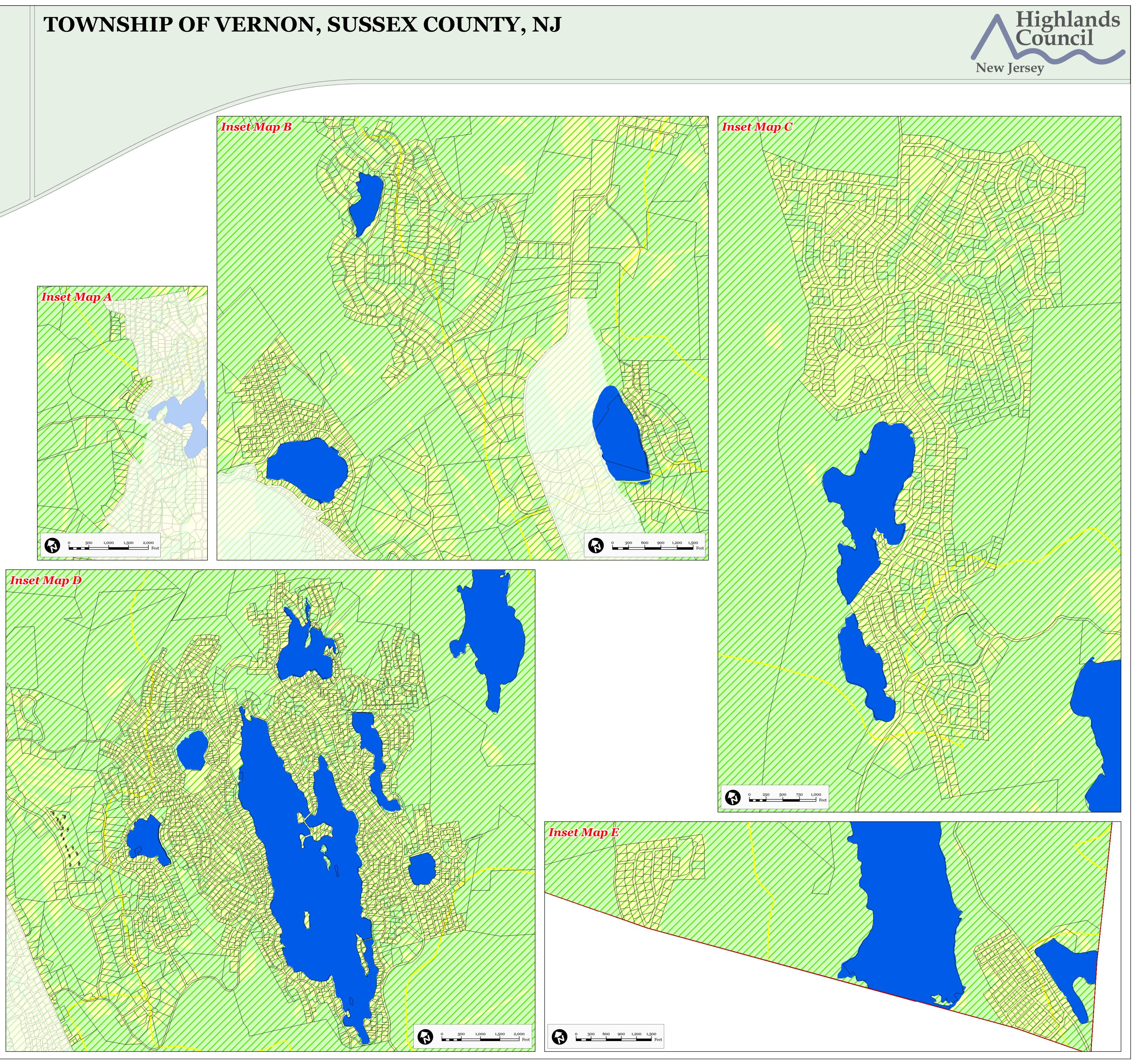


Exhibit 3:

Township of Vernon Highlands Preservation Area *

Highlands Open Waters Watershed Resource Value Areas Lake Management Areas

Legend Municipal Boundary Parcel Boundaries Lake Management Areas **S** Lakes & Ponds ----- Streams Wetlands Highlands Open Water Buffers (300ft) Watershed Values by HUC14 Subwatershed High Locator Maps





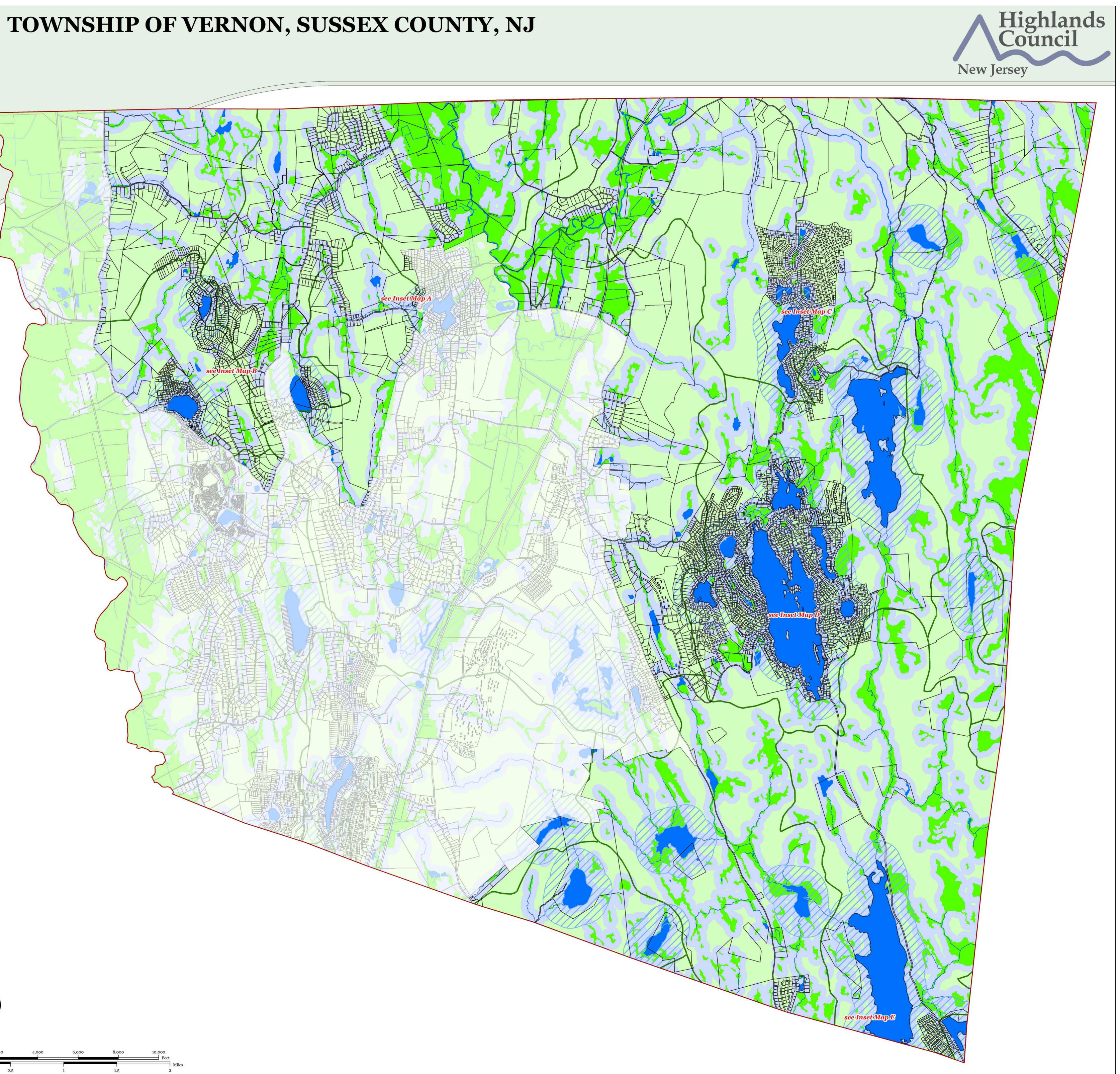
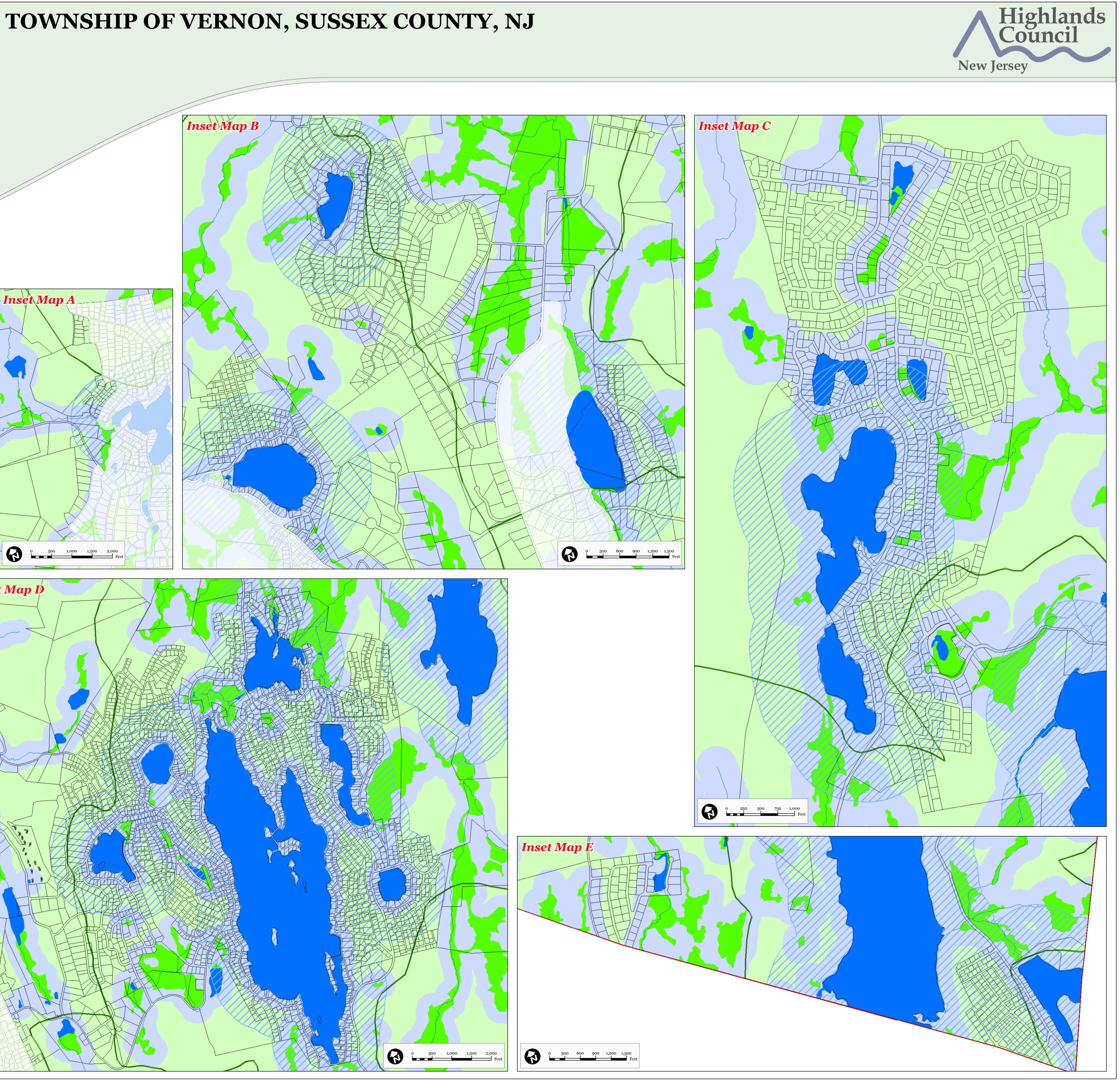


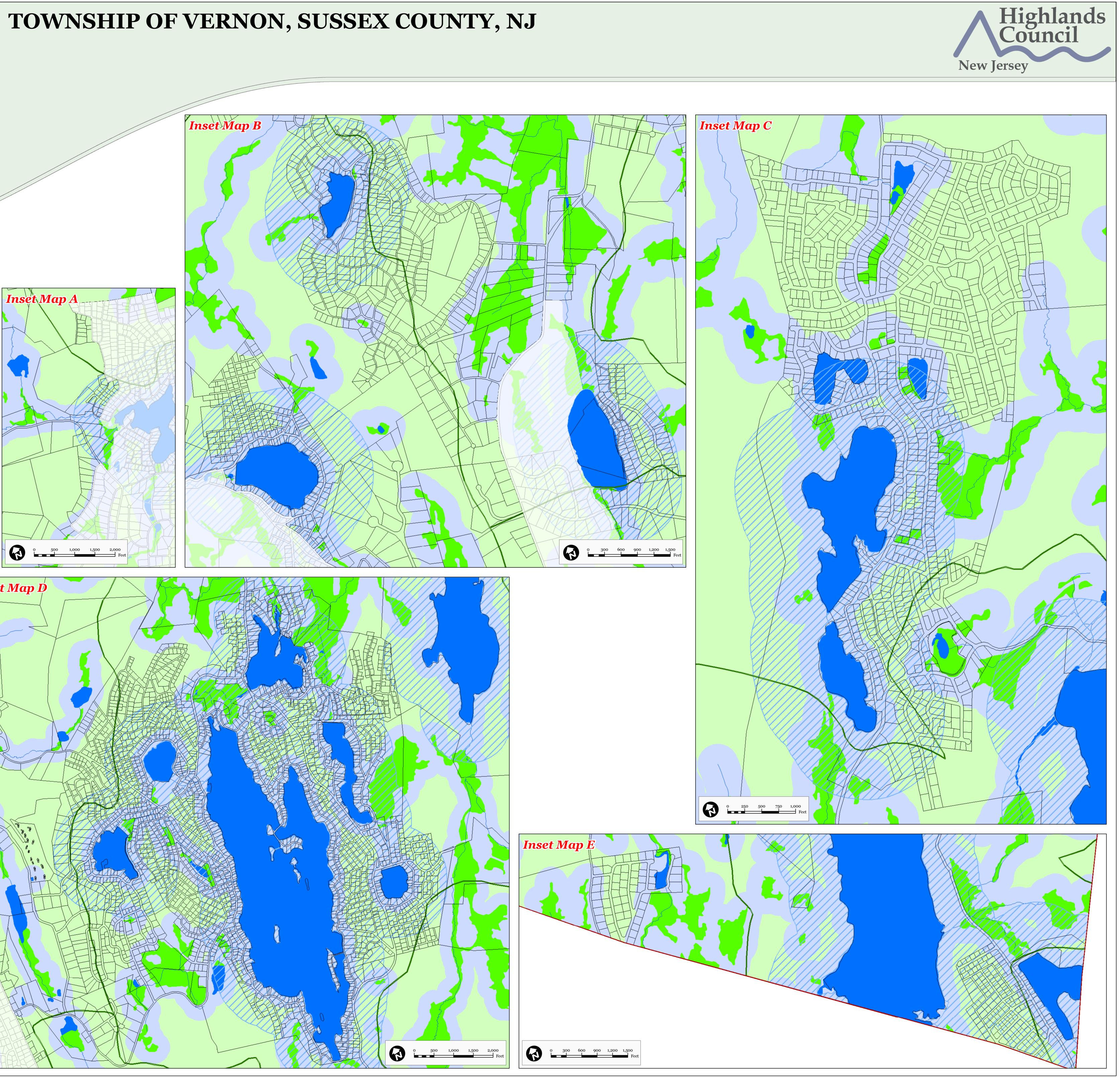


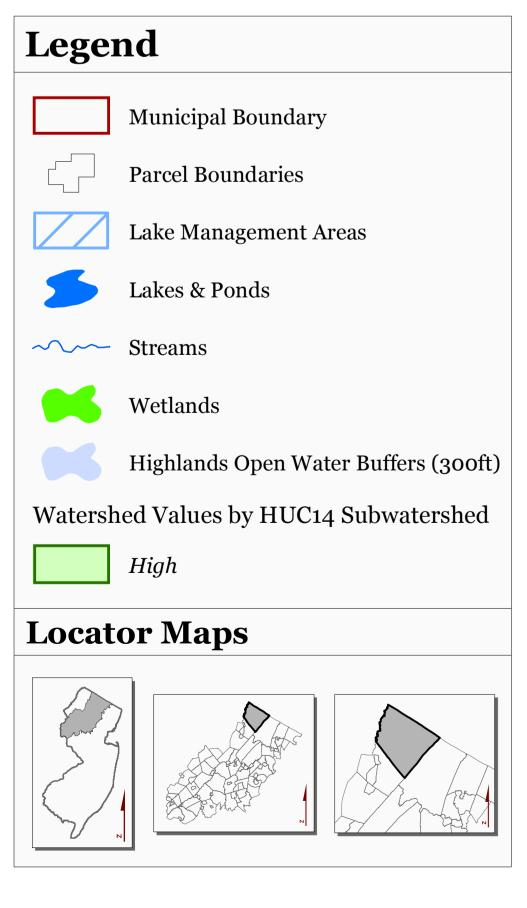
Exhibit 3: (Insets)

Township of Vernon Highlands Preservation Area*

Highlands Open Waters Watershed Resource Value Areas Lake Management Areas









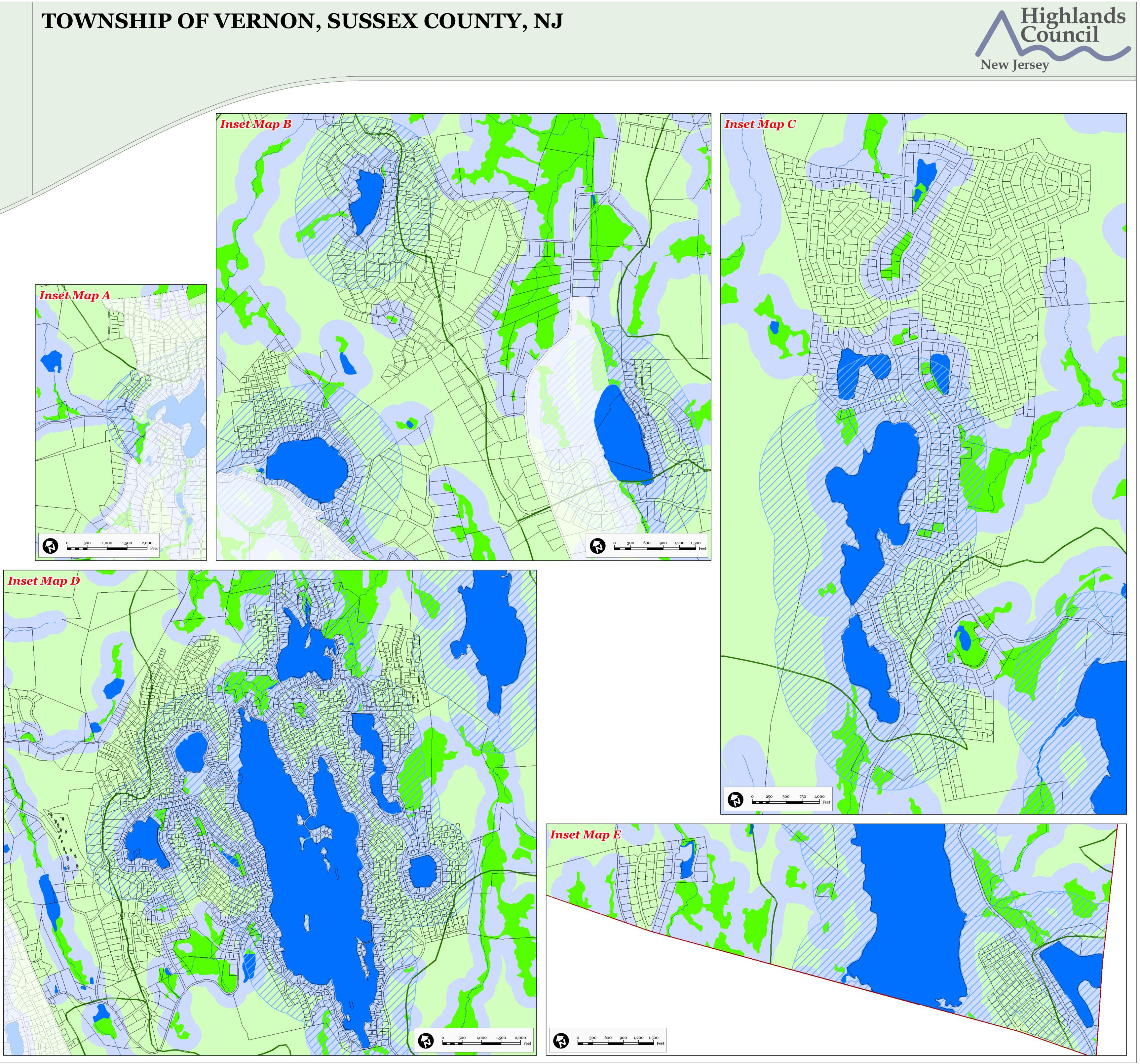
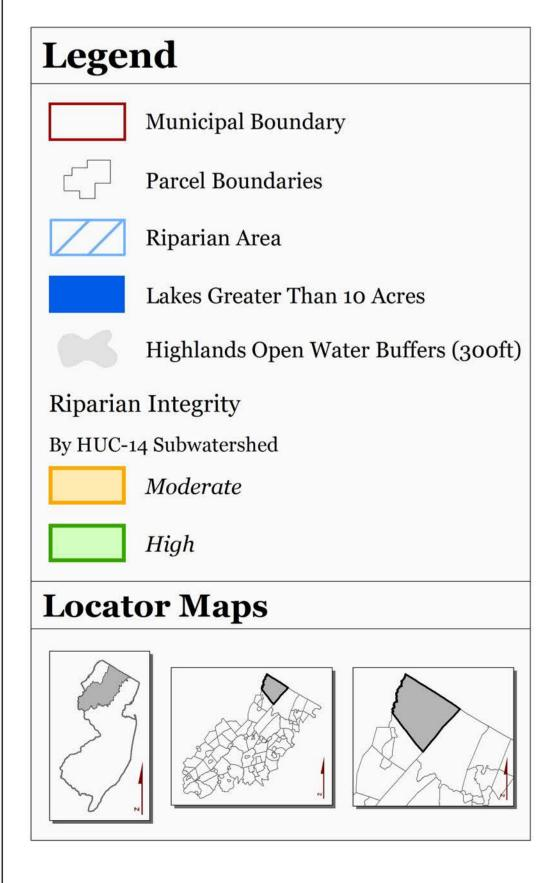



Exhibit 4:

Township of Vernon Highlands Preservation Area *

Riparian Area Riparian Subwatershed Integrity Areas







0 L	2,000	4,000	6,000	8,000
D	0.5		1	1.5

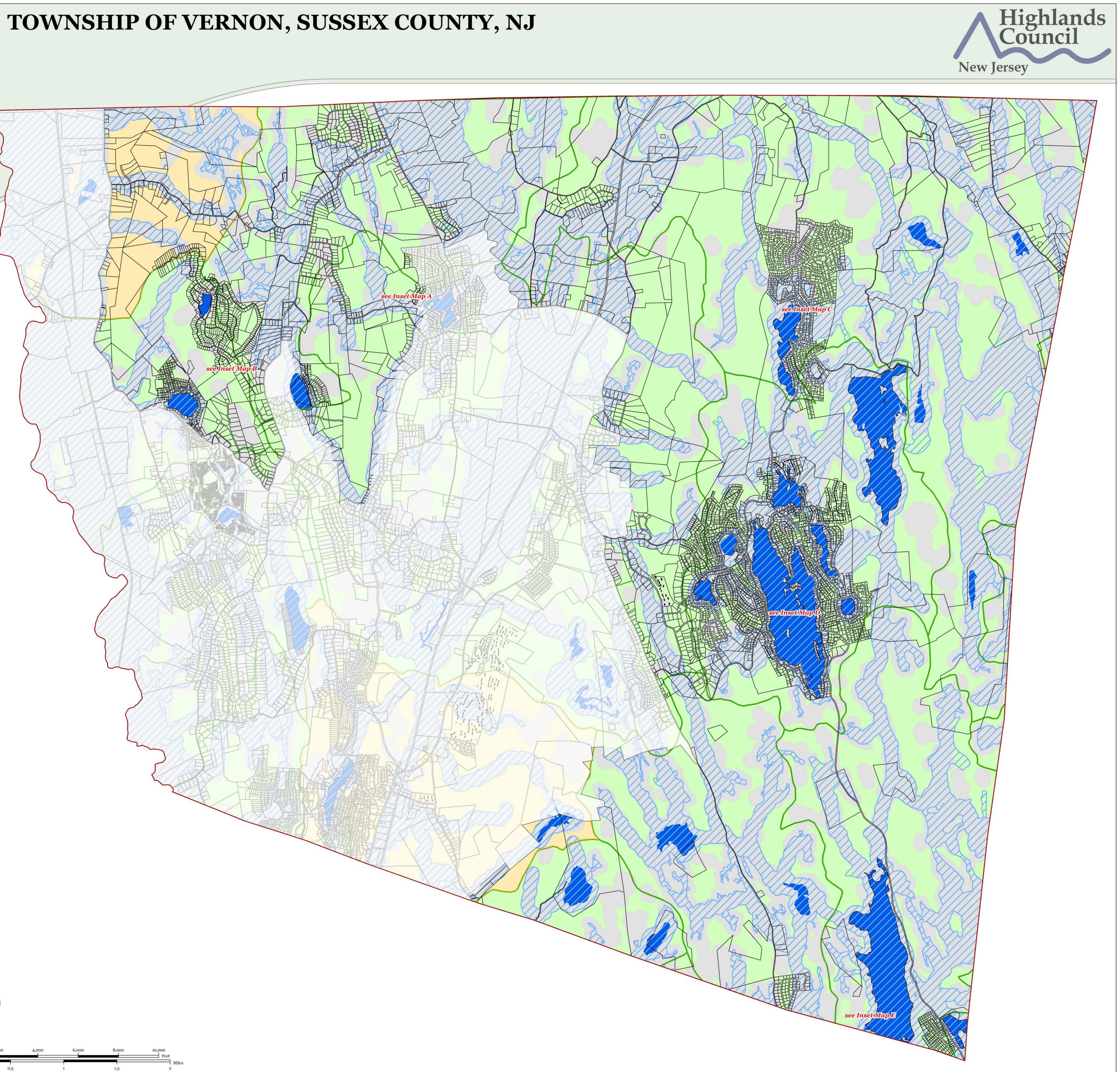
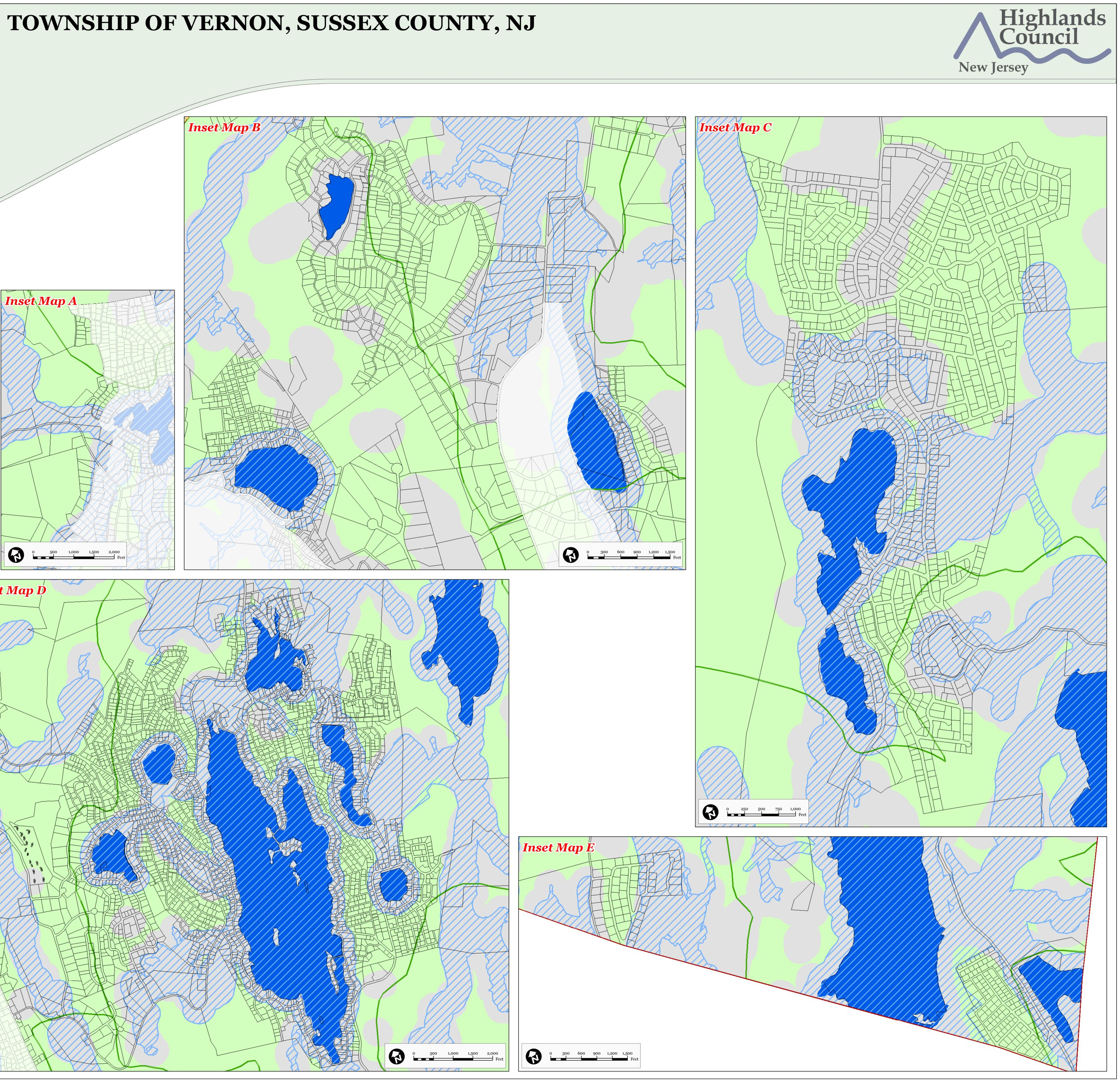


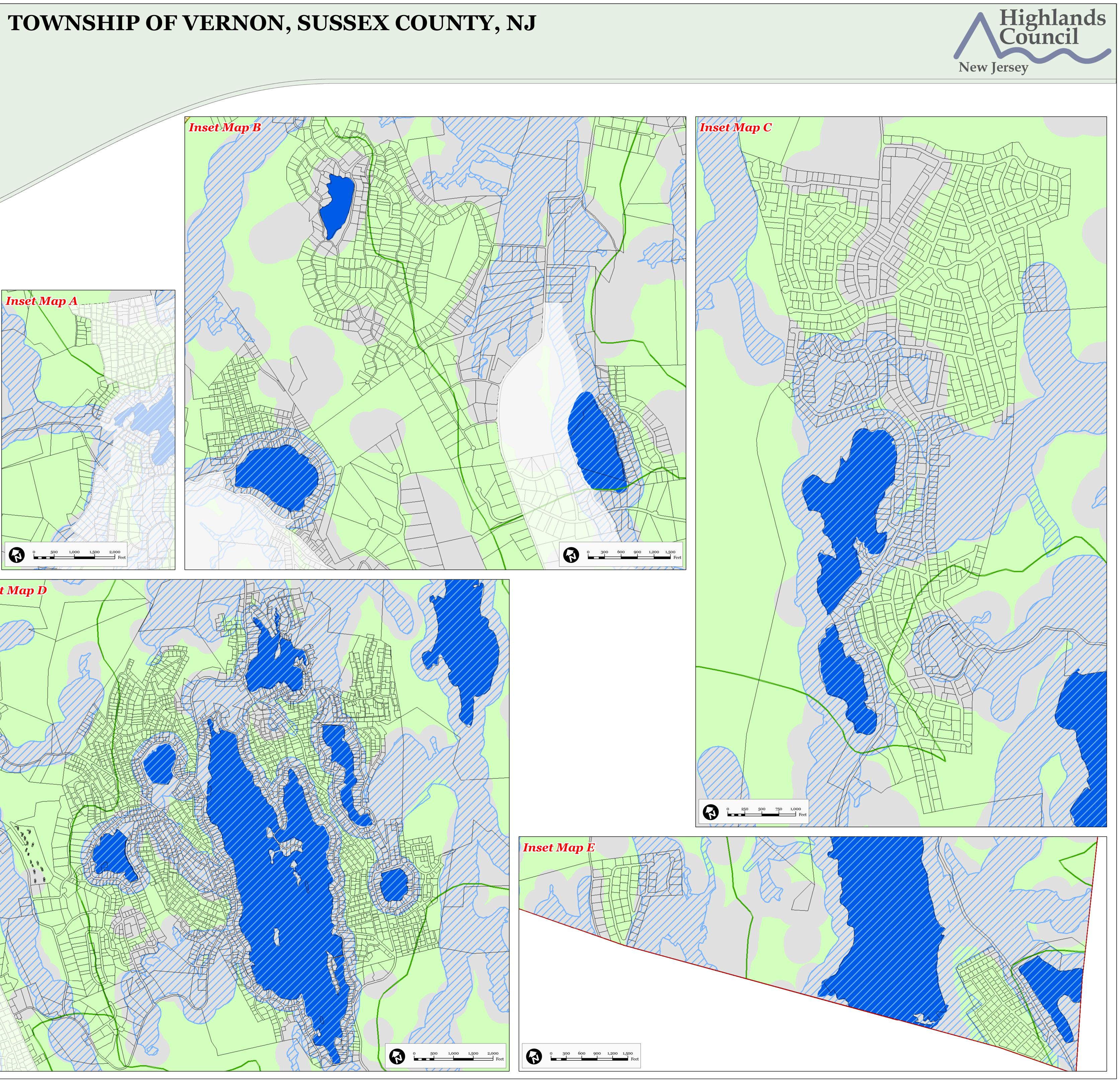


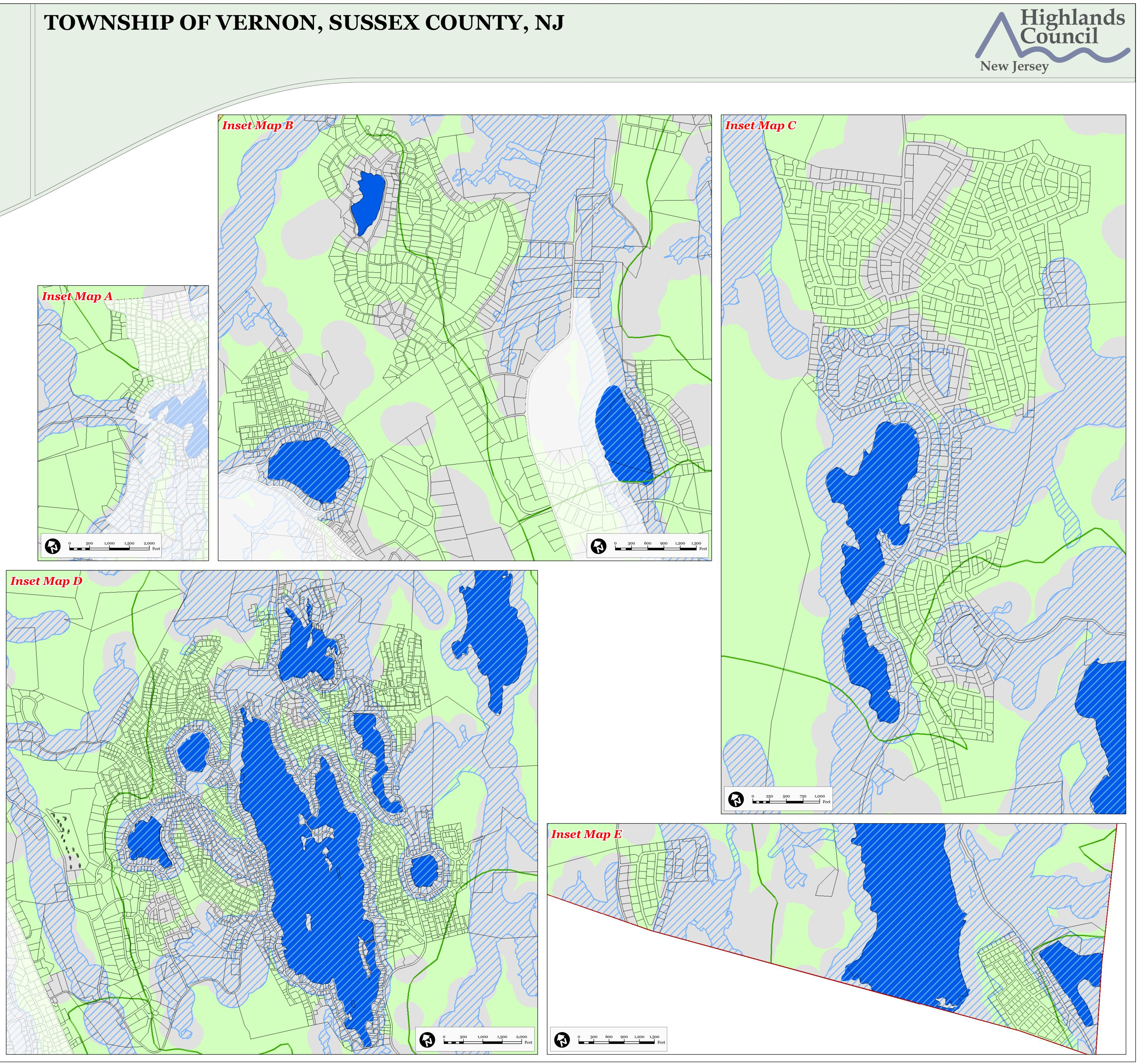
Exhibit 4: (Insets)

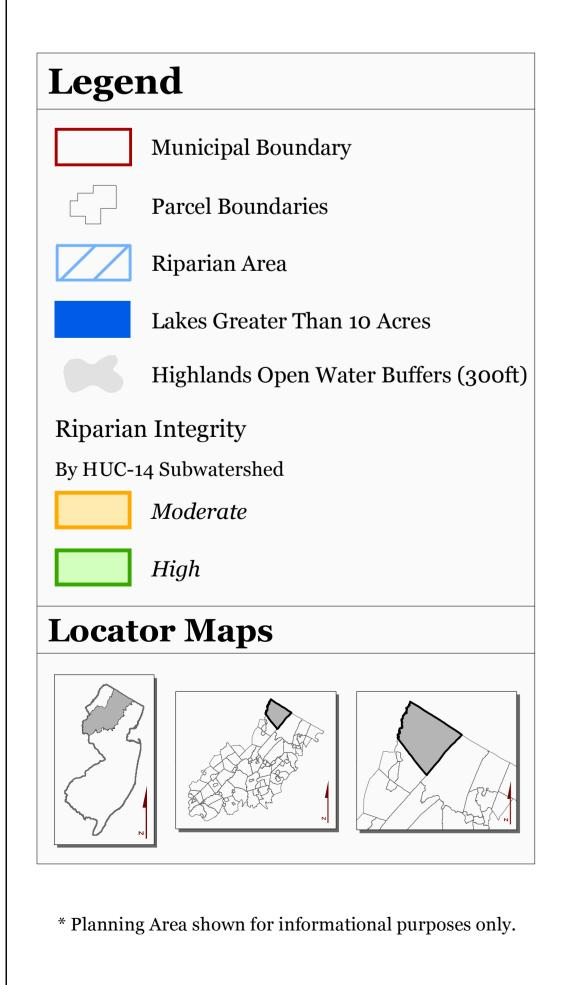
Township of Vernon Highlands Preservation Area*

Riparian Area **Riparian Subwatershed Integrity Areas**













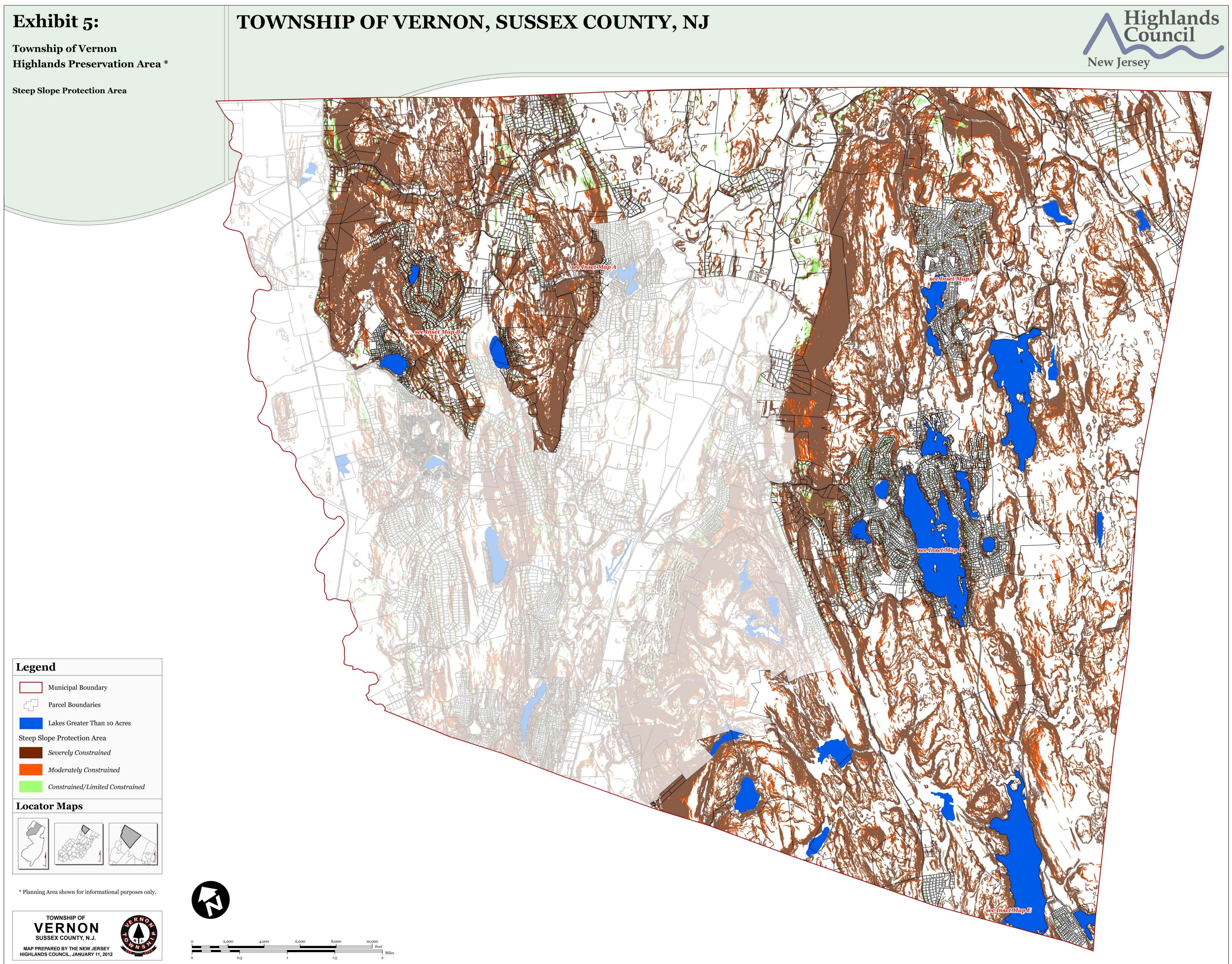
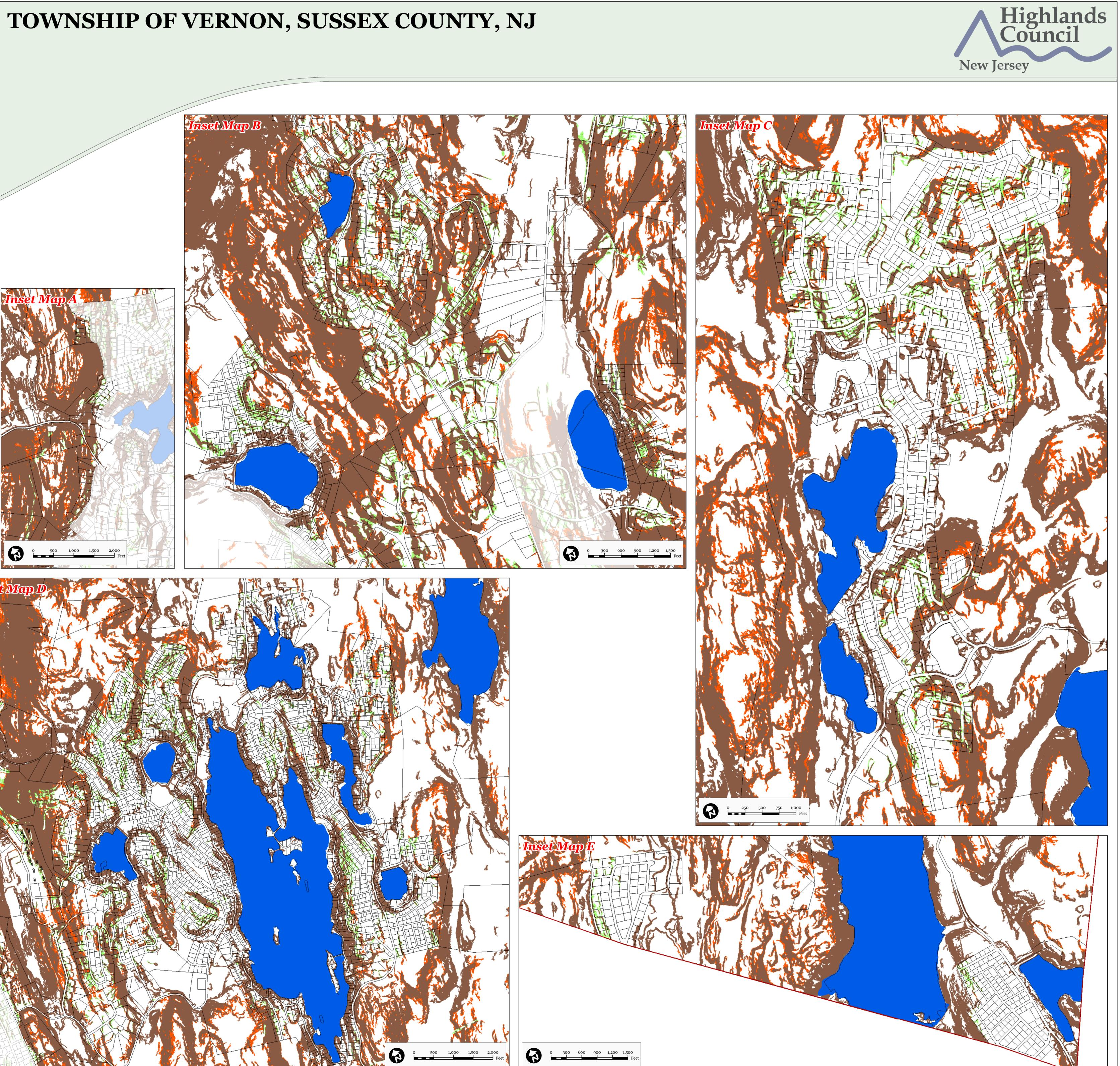


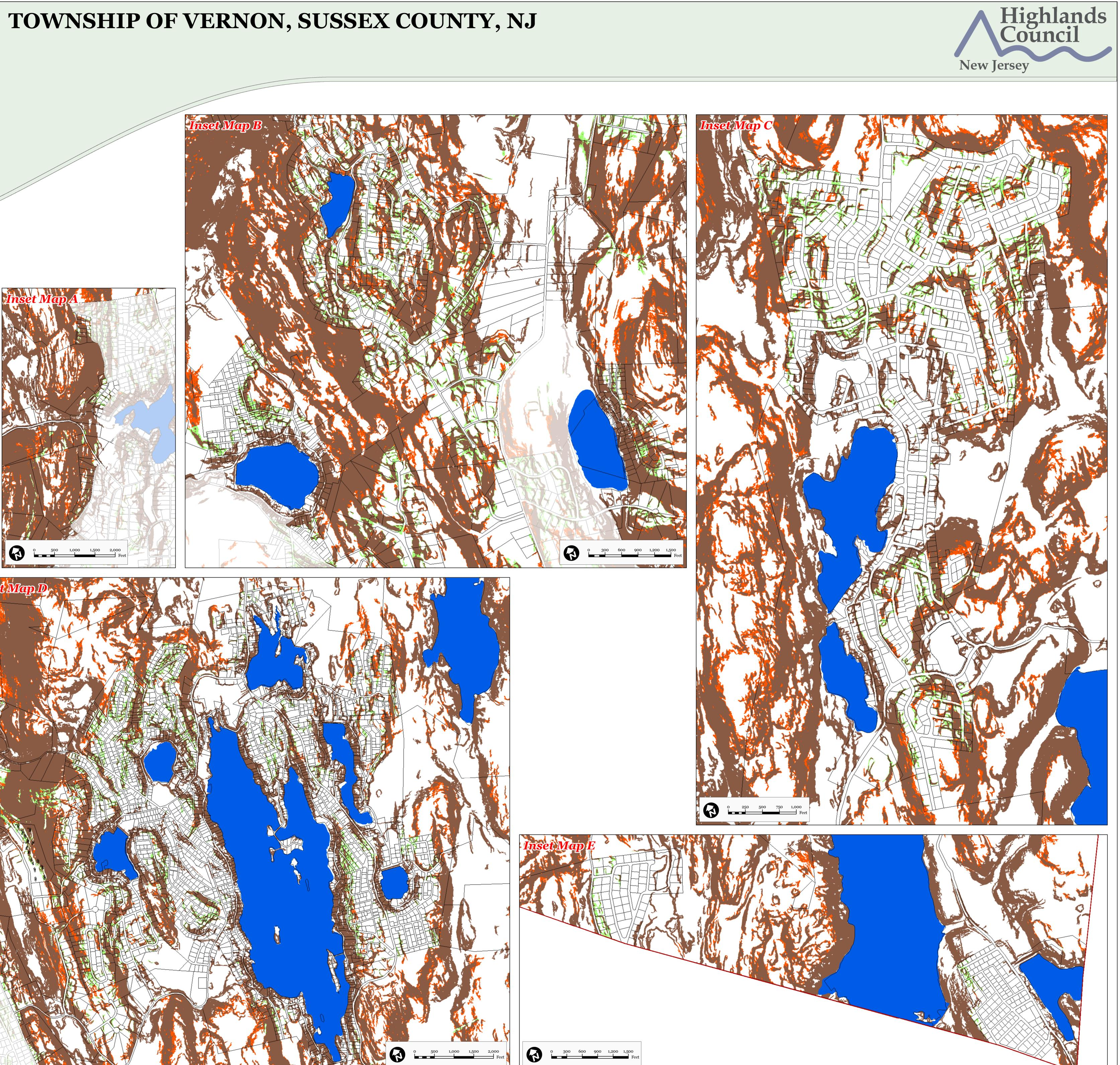


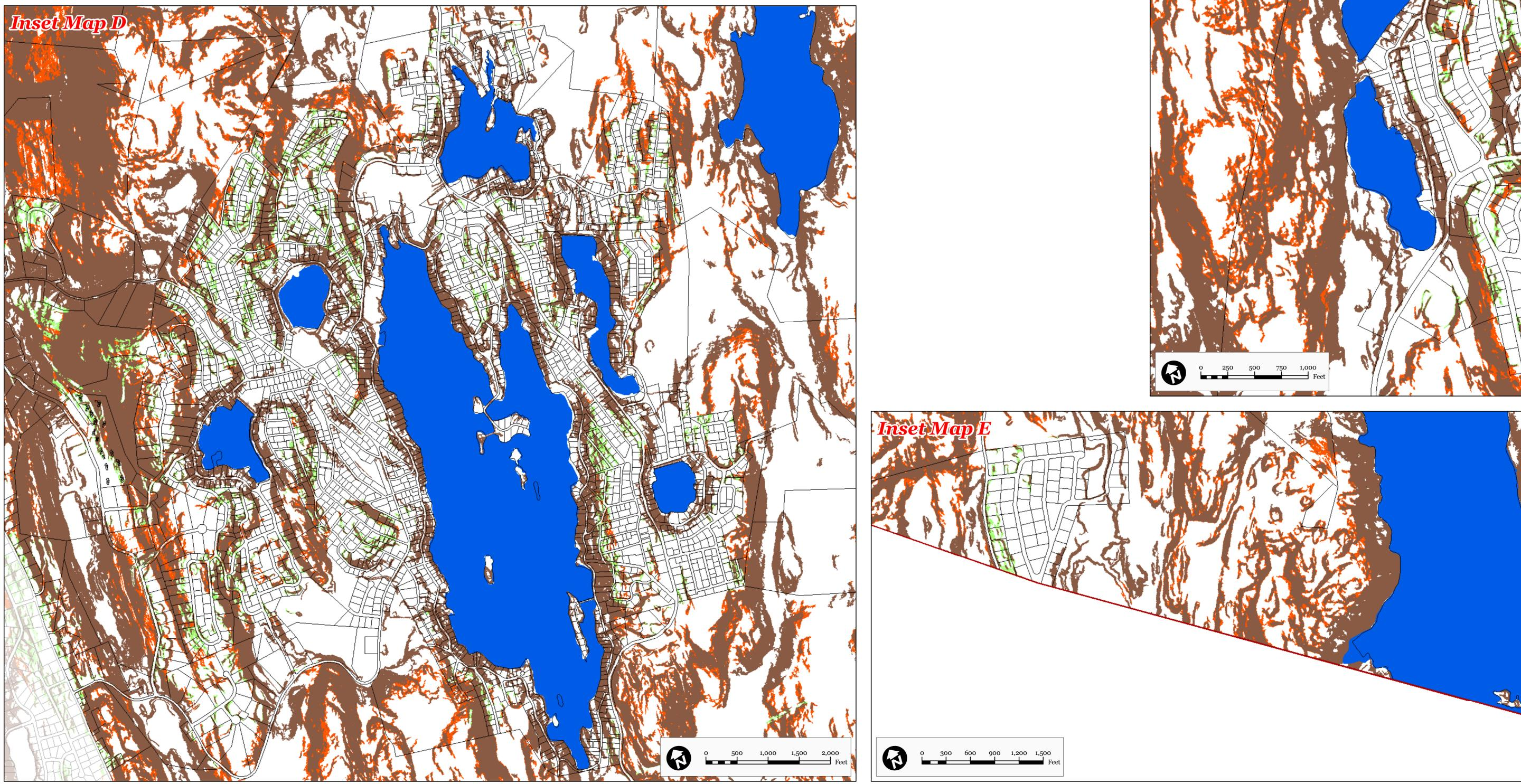
Exhibit 5: (Insets)

Township of Vernon Highlands Preservation Area*

Steep Slope Protection Area

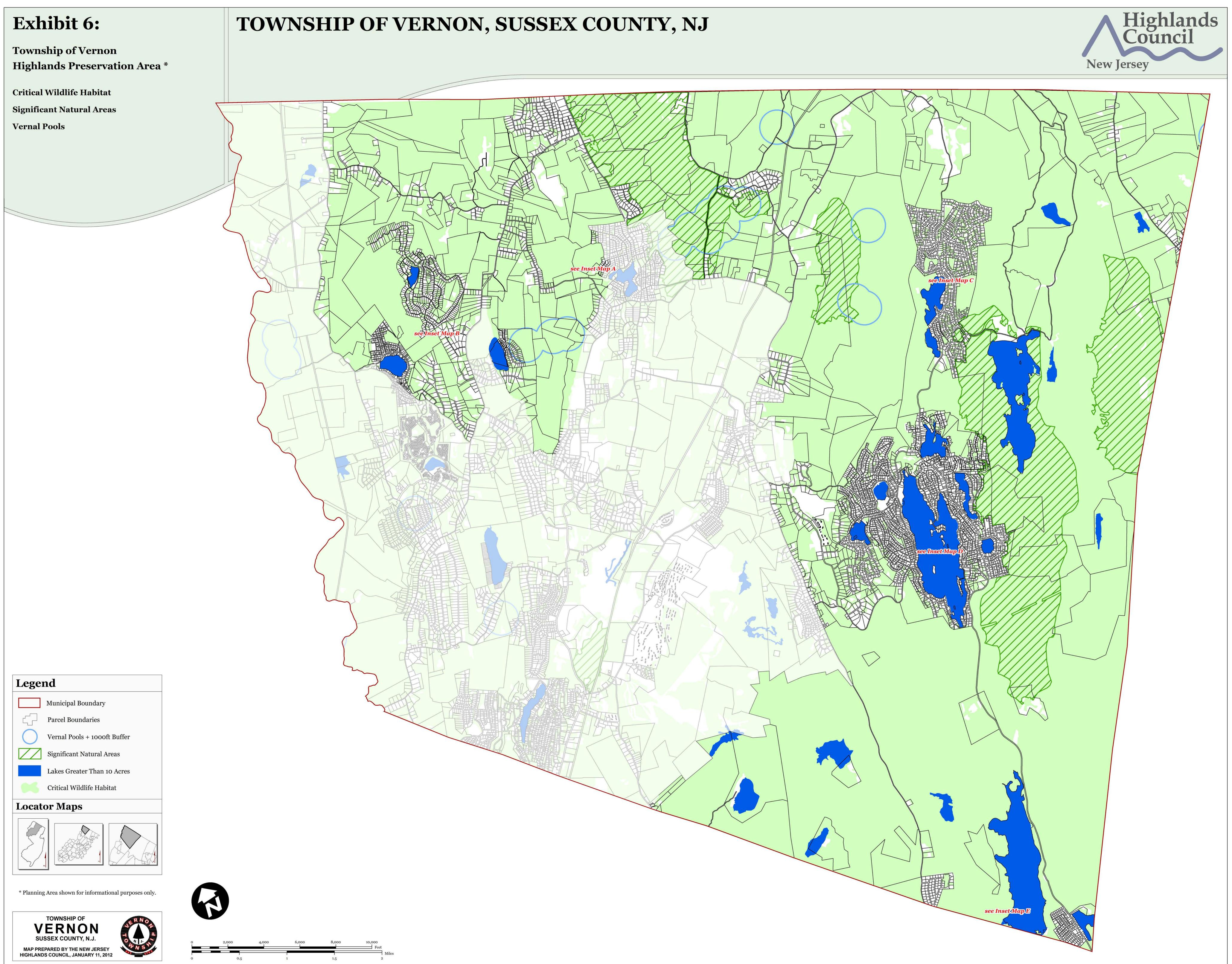




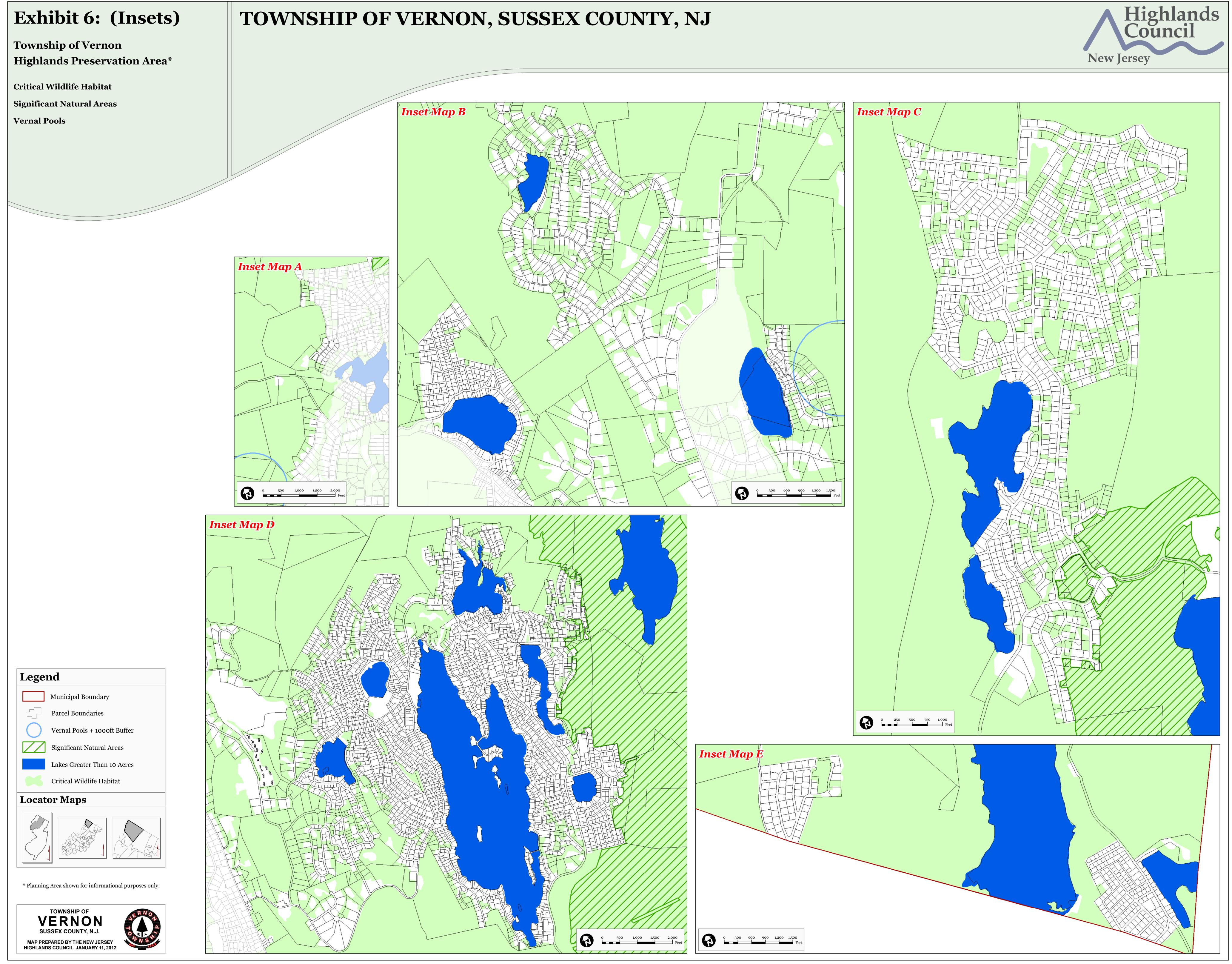


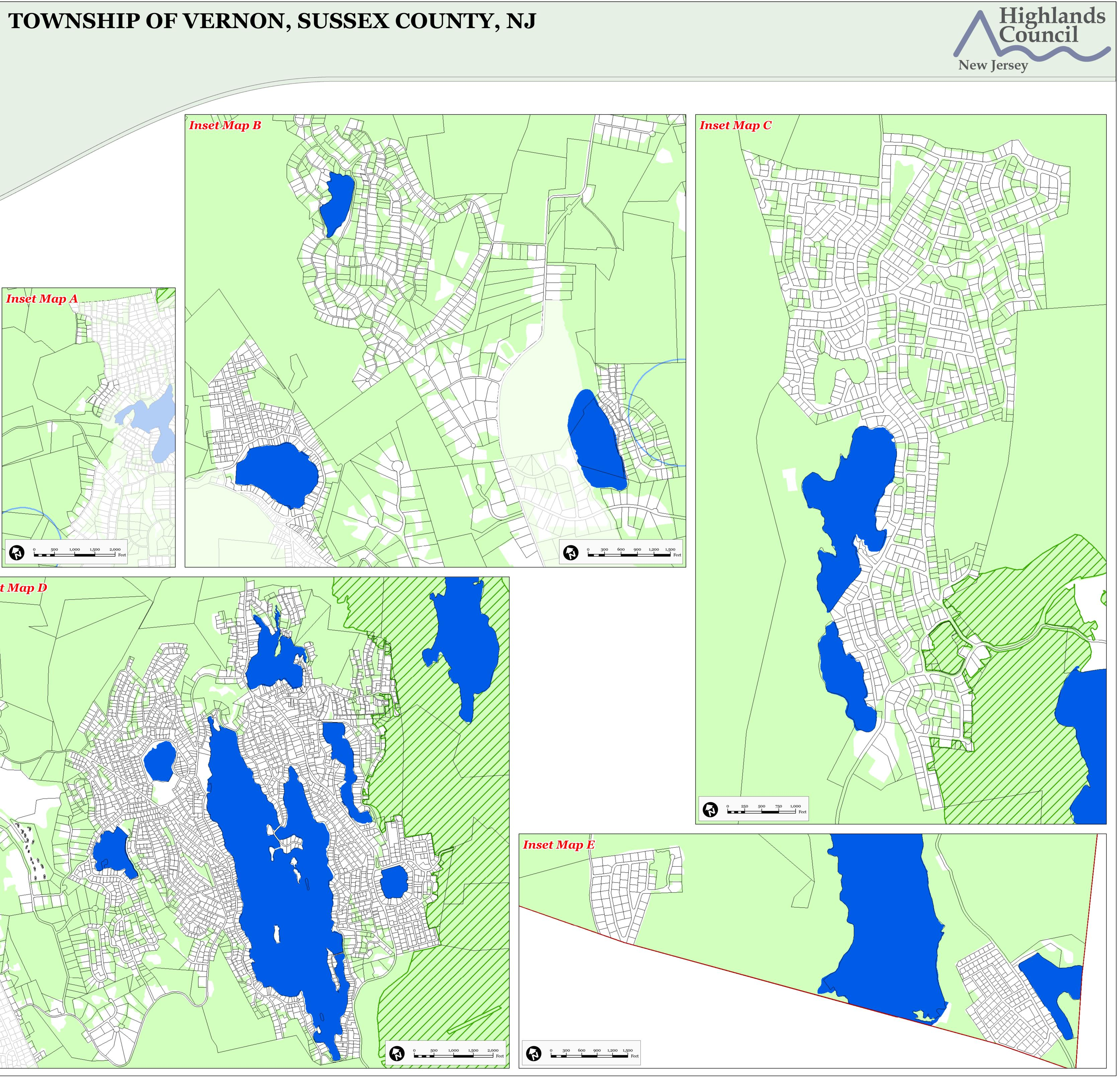
Legend Municipal Boundary Parcel Boundaries Lakes Greater Than 10 Acres Steep Slope Protection Area Severely Constrained Moderately Constrained Constrained/Limited Constrained Locator Maps











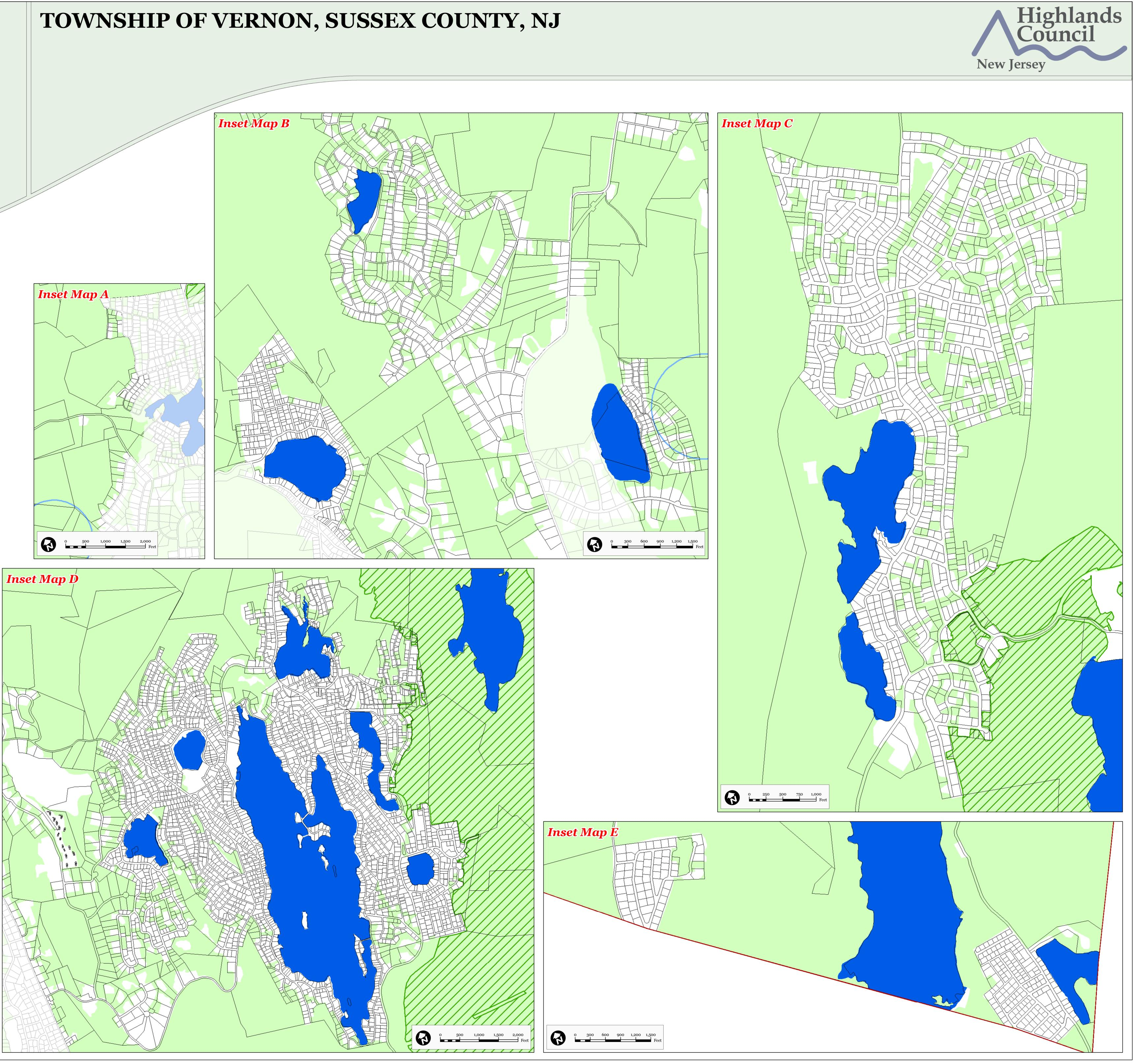








Exhibit 7:

Township of Vernon Highlands Preservation Area *

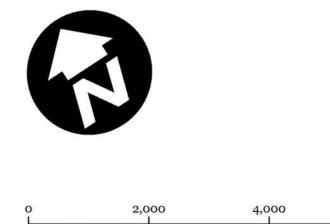
Carbonate Rock Area Prime Ground Water Recharge Area **Wellhead Protection Areas**

Legend			
	Municipal Boundary		
	Parcel Boundaries		
	Lakes Greater Than 10 Acres		
\square	Carbonate Rock Areas		
	Prime Ground Water Recharge Areas		
Wellhead Protection Areas			
	(Tier 1) 2-Year		
	(Tier 2) 5-Year		
	(Tier 3) 12-Year		
Locator Maps			

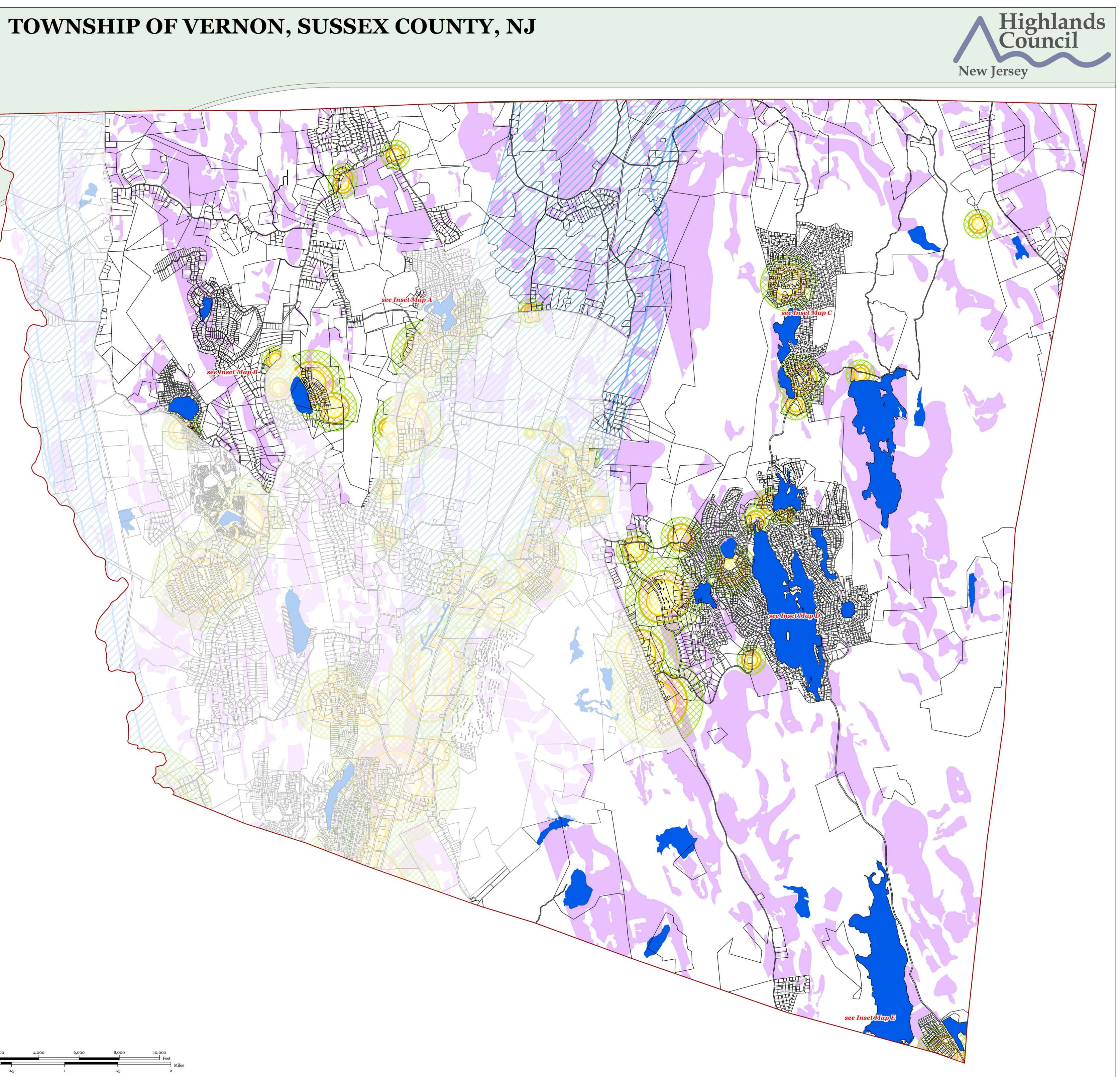
* Planning Area shown for informational purposes only.



SCH XX



0.5

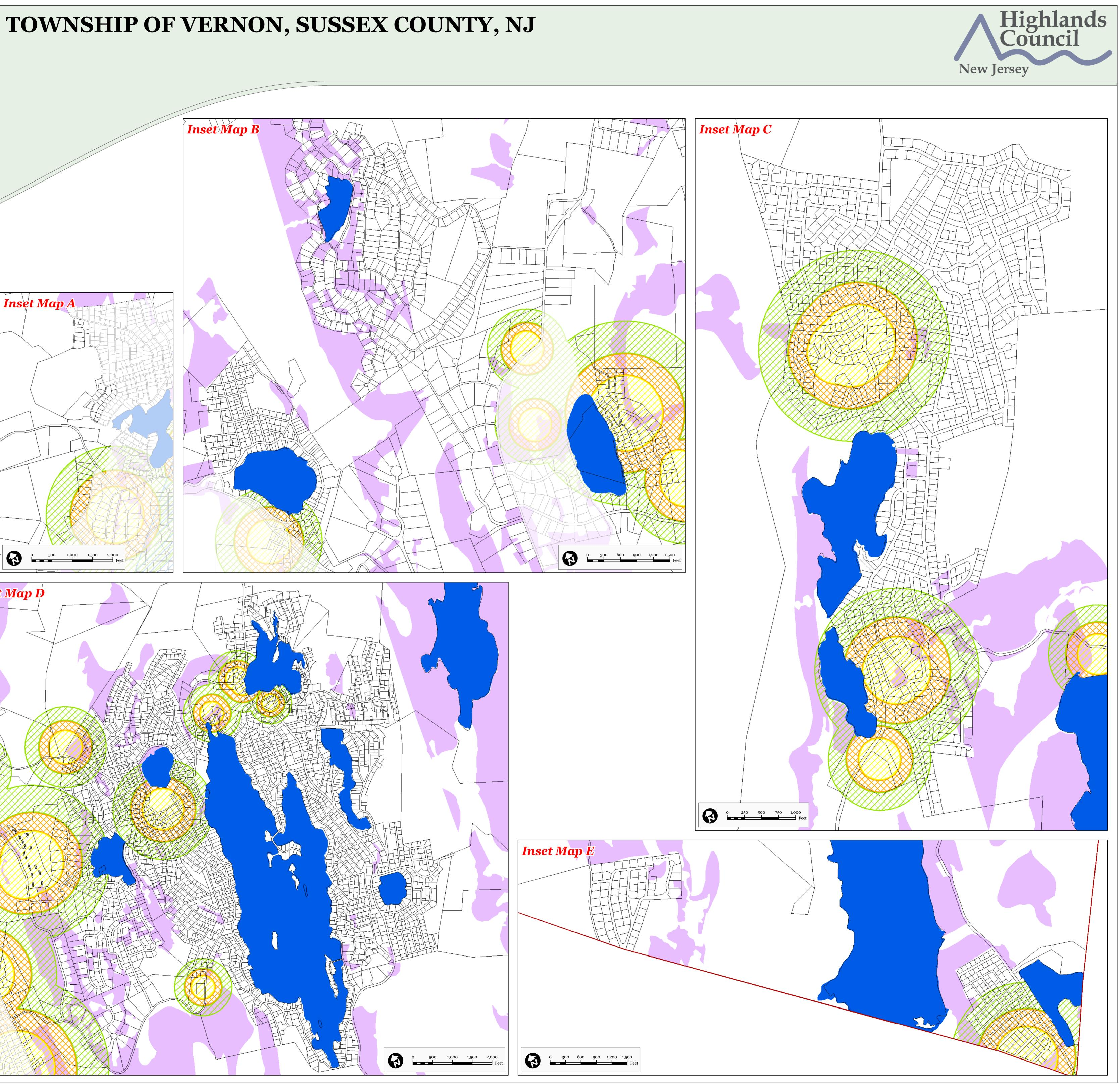


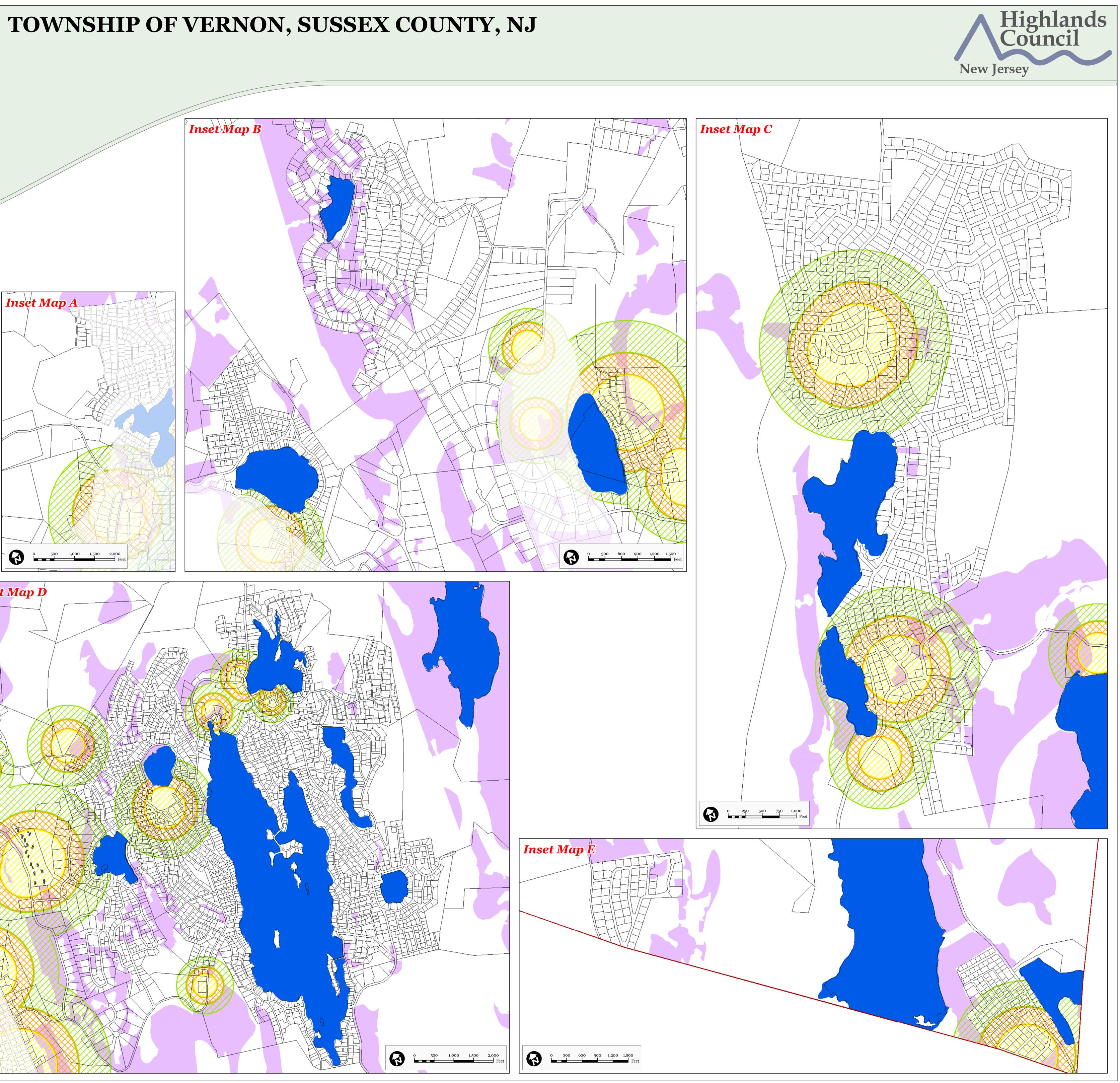
1

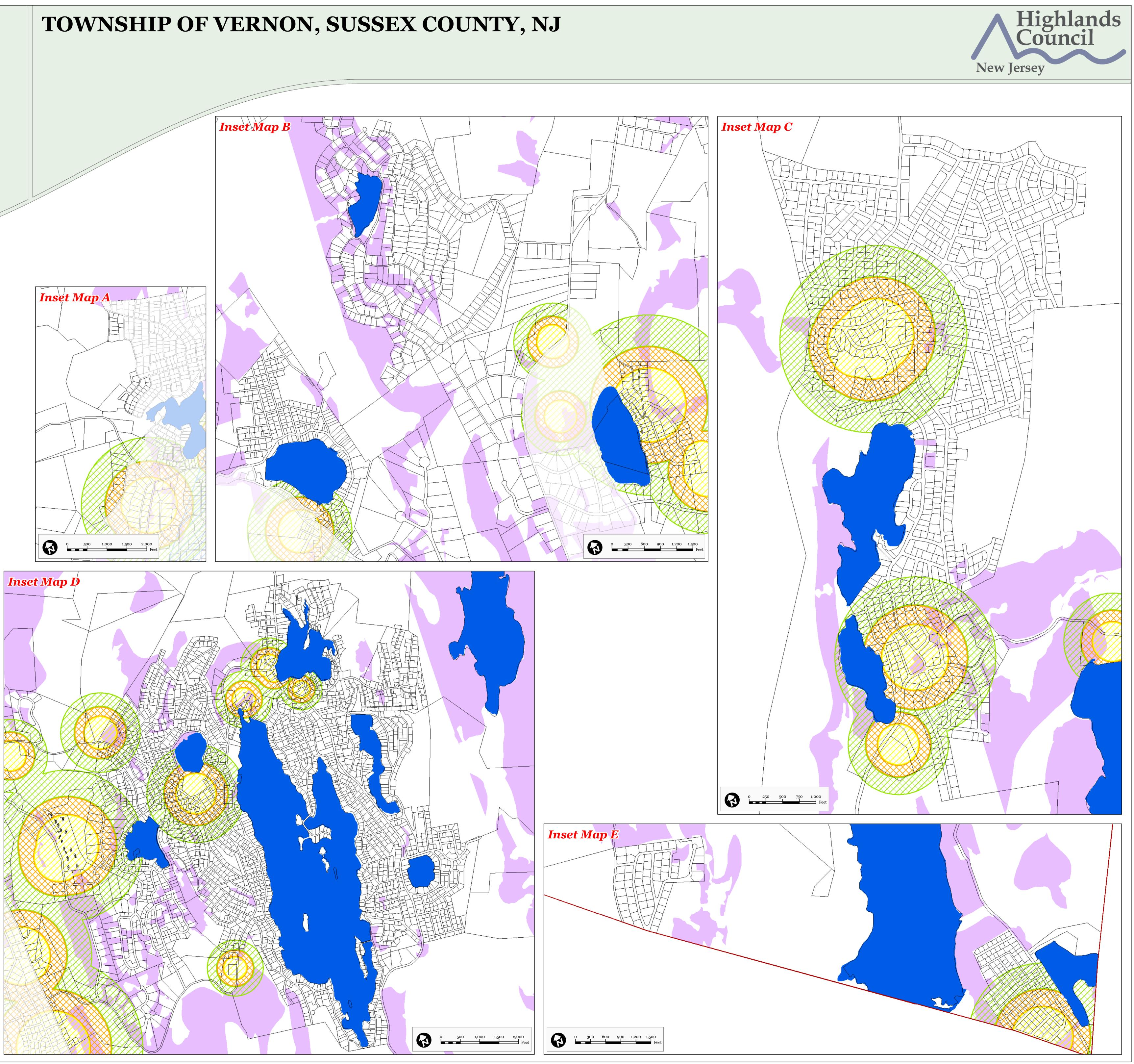
Exhibit 7: (Insets)

Township of Vernon Highlands Preservation Area*

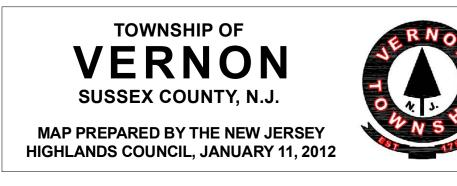
Carbonate Rock Area Prime Ground Water Recharge Area **Wellhead Protection Areas**



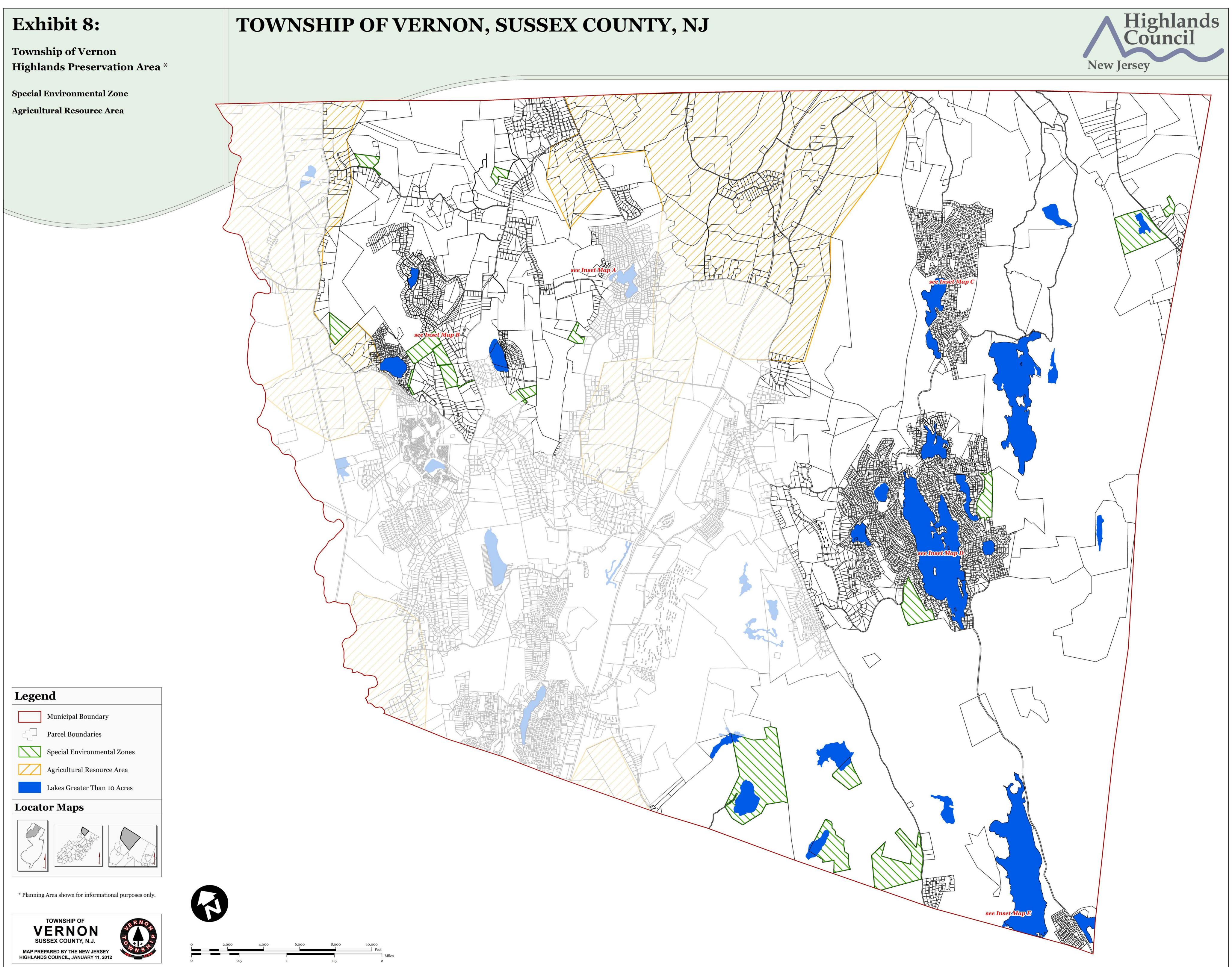




Legend			
Municipal Boundary			
Parcel Boundaries			
Lakes Greater Than 10 Acres			
Carbonate Rock Areas			
Prime Ground Water Recharge Areas			
Wellhead Protection Areas			
(Tier 1) 2-Year			
(Tier 2) 5-Year			
(Tier 3) 12-Year			
Locator Maps			









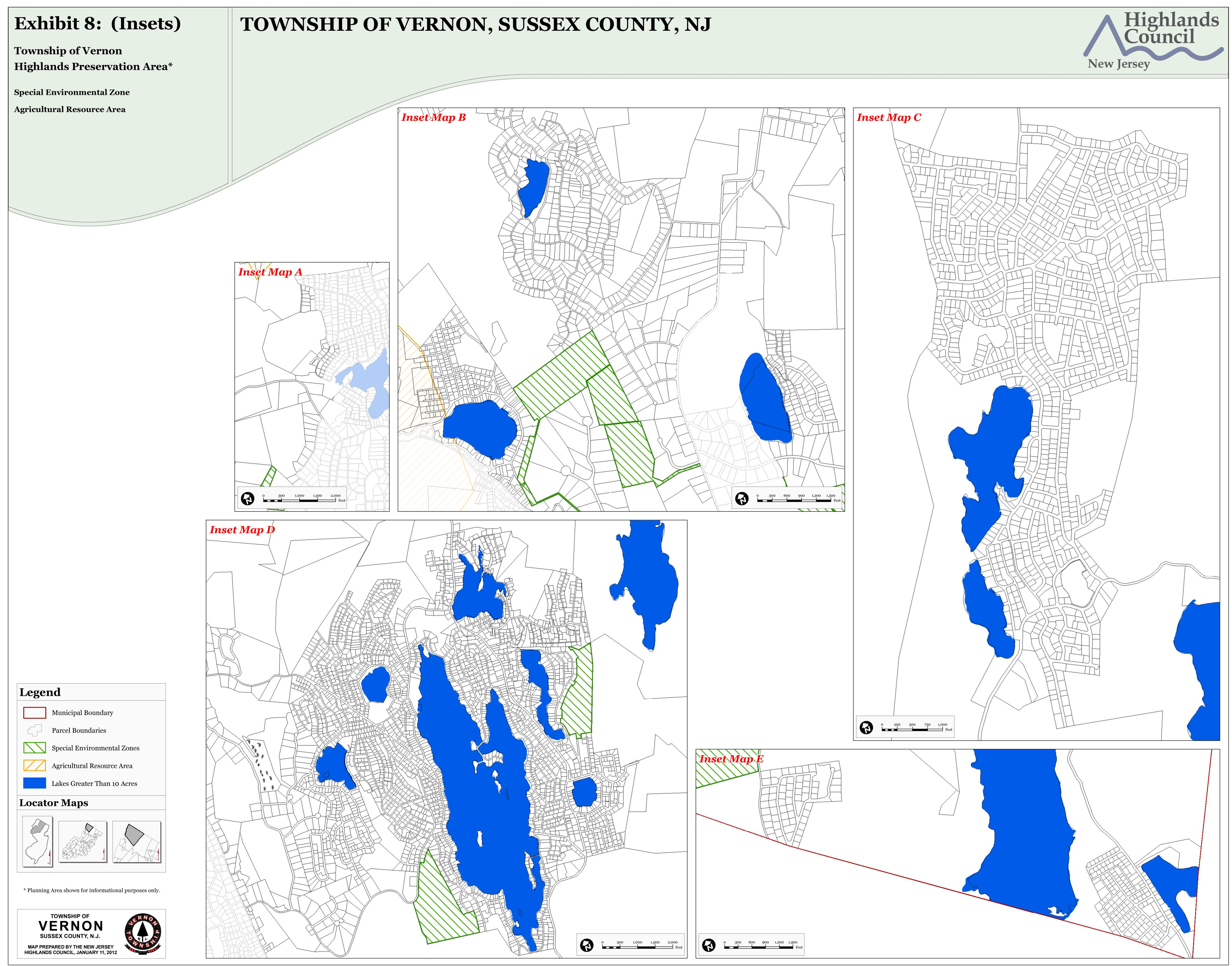




Exhibit 9:


Township of Vernon Highlands Preservation Area *

Highlands Historic, Cultural and Archaeological Resources **Highlands Scenic Resources**

Legend Municipal Boundary Parcel Boundaries Scenic Resources Historic Properties NJ Historic Districts Archaeological Grids (1 sqmi) Lakes Greater Than 10 Acres Locator Maps

* Planning Area shown for informational purposes only.





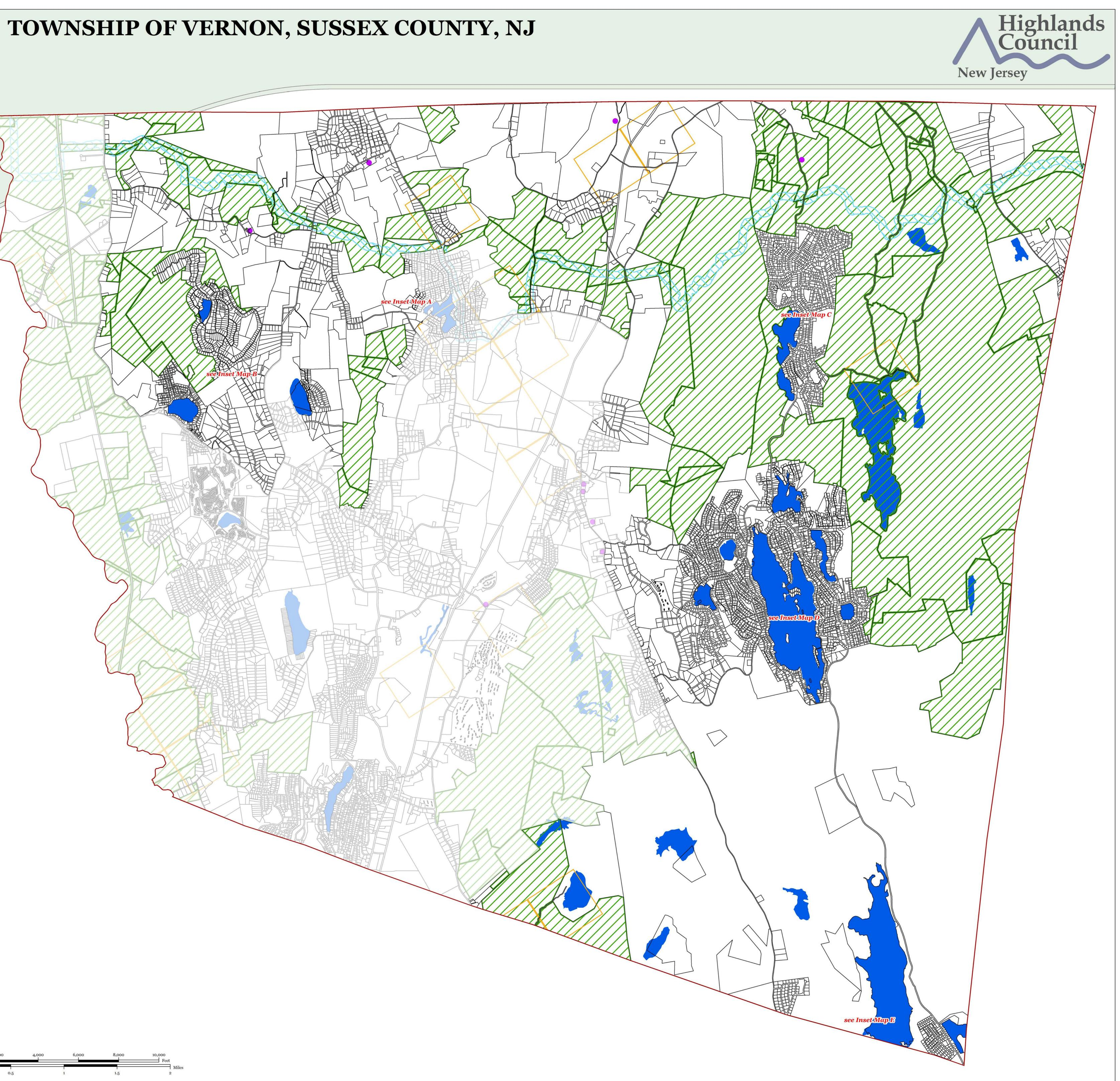
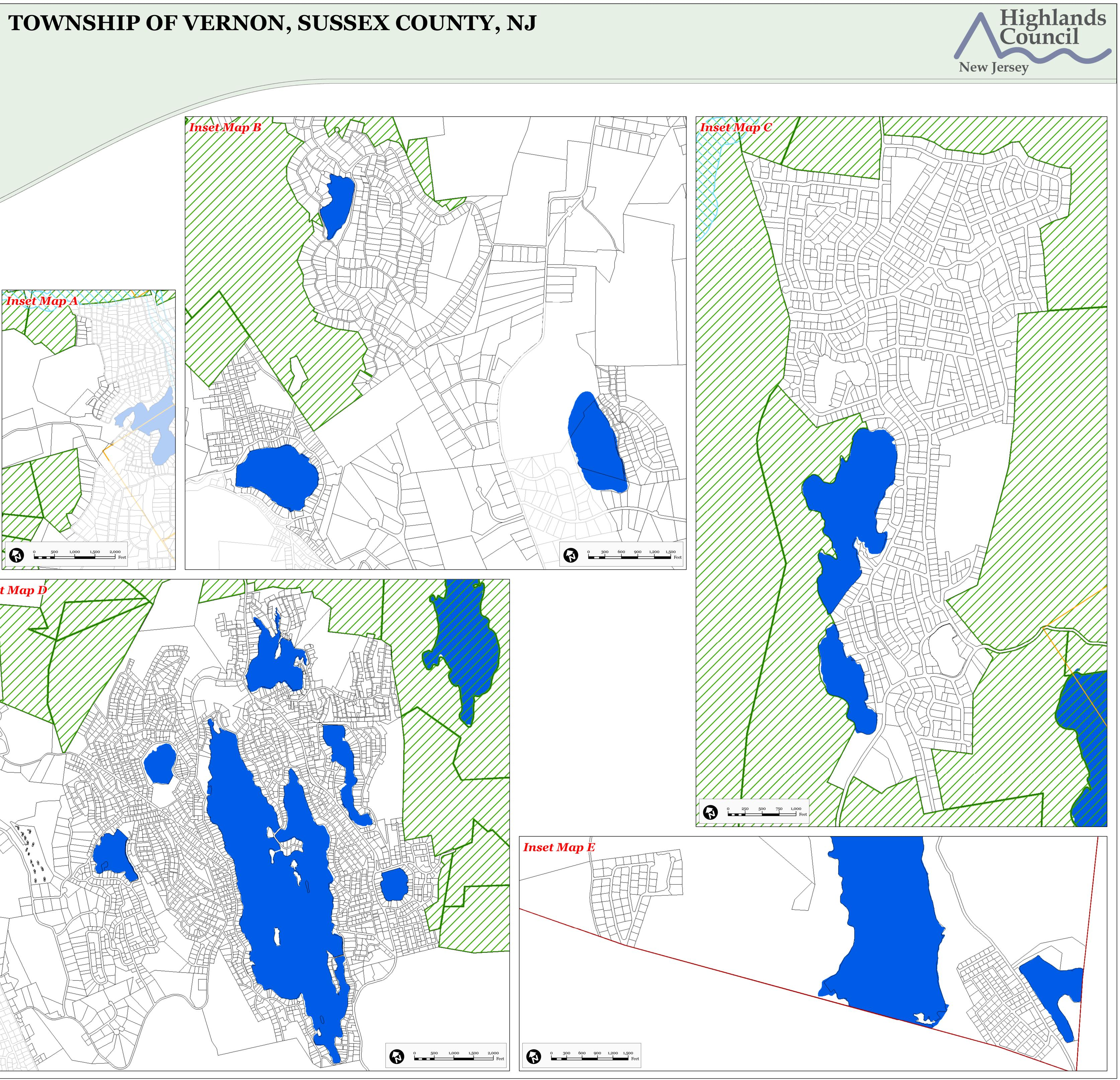
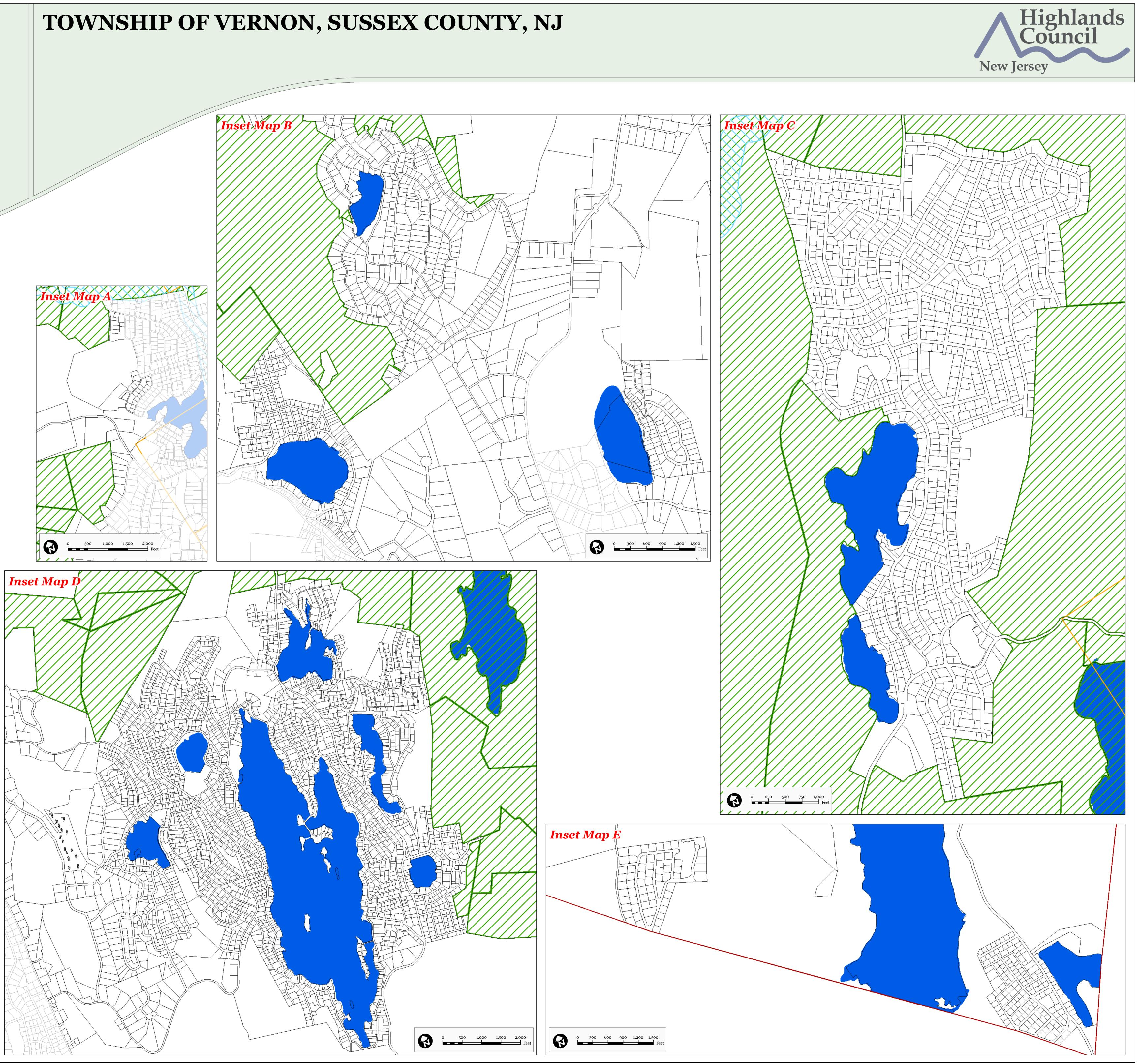


Exhibit 9: (Insets)

Township of Vernon Highlands Preservation Area*

Highlands Historic, Cultural and Archaeological Resources **Highlands Scenic Resources**





Leger	Legend			
	Municipal Boundary			
	Parcel Boundaries			
	Scenic Resources			
•	Historic Properties			
	NJ Historic Districts			
	Archaeological Grids (1 sqmi)			
	Lakes Greater Than 10 Acres			
Locator Maps				





Exhibit 10:

Township of Vernon Highlands Preservation Area *

Net Water Availability by HUC-14 Subwatershed **Highlands Domestic Sewerage Facilities Public Community Water Systems**

Legend				
	Municipal Boundary			
	Parcel Boundaries			
	Lakes Greater Than 10 Acres			
Existing	Existing Area Served for:			
	Public Community Water Systems			
	Highlands Domestic Sewerage Facilities			
	Highlands Domestic Sewerage Facilities and Public Community Water Systems			
Net Water	Net Water Availability By HUC14 Subwatershed			
Million Gal	Million Gallons Per Day (MGD)			
	0.00 - 0.04			
	-0.090.01			
	-0.990.10			
Locator Maps				

* Planning Area shown for informational purposes only.





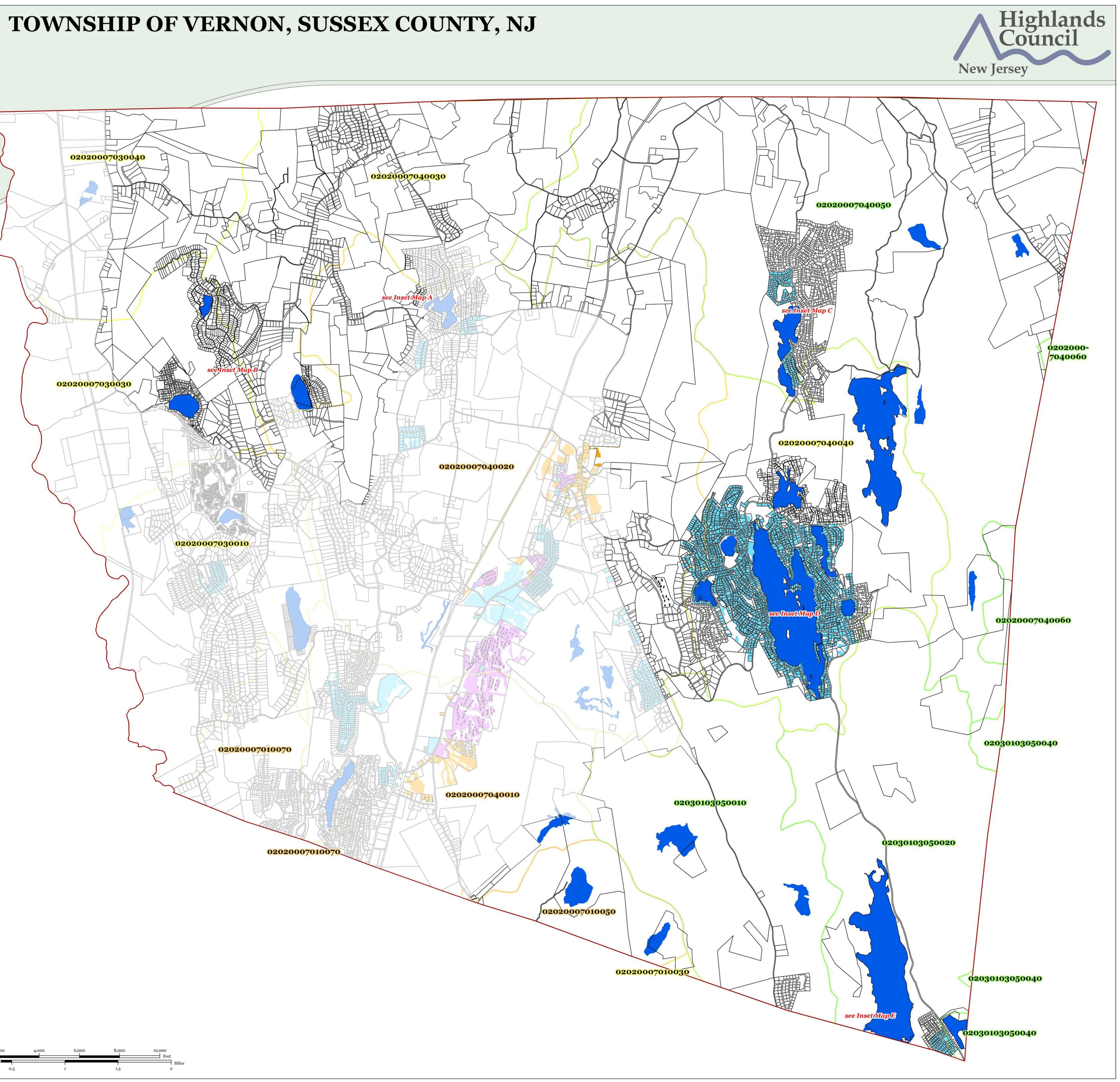


Exhibit 10: (Insets)

Township of Vernon Highlands Preservation Area*

Legend

Municipal Boundary

Parcel Boundaries

Existing Area Served for:

Million Gallons Per Day (MGD)

0.00 - 0.04

-0.09 - -0.01

-0.99 - -0.10

TOWNSHIP OF

VERNON

SUSSEX COUNTY, N.J.

MAP PREPARED BY THE NEW JERSEY HIGHLANDS COUNCIL, JANUARY 11, 2012

Locator Maps

Lakes Greater Than 10 Acres

Net Water Availability By HUC14 Subwatershed

* Planning Area shown for informational purposes only.

HO ALL HA

Public Community Water Systems

Highlands Domestic Sewerage Facilities

Highlands Domestic Sewerage Facilities and Public Community Water Systems

Net Water Availability by HUC-14 Subwatershed **Highlands Domestic Sewerage Facilities Public Community Water Systems**

