

June 7, 2010

Mr. Sean Thompson (via overnight mail)
Acting Executive Director
New Jersey Council on Affordable Housing
101 South Broad Street
PO Box 803
Trenton, NJ 08628

Re:

Petition for Substantive Certification

Borough of Alpha - Warren County, NJ

Dear Mr. Thompson:

Pursuant to COAH's Substantive Rules and the requirements of the Highlands Council, attached you will find the Borough of Alpha's Housing Element and Fair Share Plan and petition for substantive certification.

Should you require additional information or have any questions, please feel free to contact me.

Sincerely,

D. K.

James T. Kyle, PP/AICP Principal

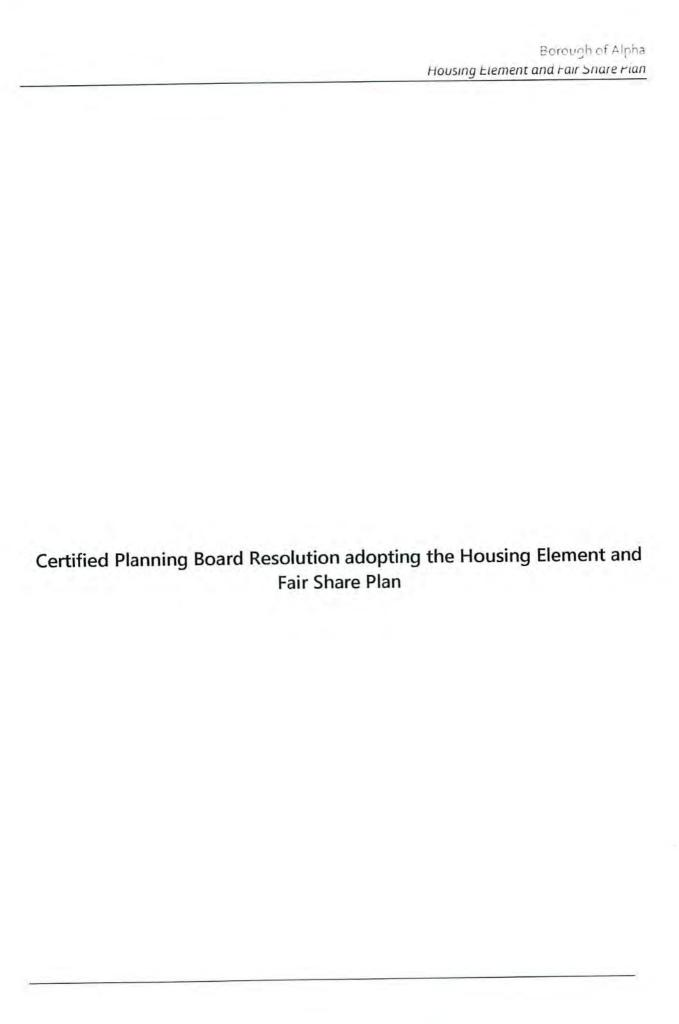
Cc:

NJ Highlands Council (via overnight mail) Dolores Hanisak, Planning Board Secretary

David Maski, Van Cleef Engineering Associates

Warren County Planning Board

JUN 0 8 2010



ALPHA BOROUGH PLANNING BOARD RESOLUTION MEMORIALIZING THE APPROVAL AND ADOPTION FOR INCLUSION INTO THE SUBSISTING MASTER PLAN FOR THE DEVELOPMENT OF THE BOROUGH OF ALPHA OF A HOUSING PLAN ELEMENT AND FAIR SHARE PLAN DATED APRIL 6, 2010

WHEREAS, the Borough of Alpha, pursuant to its obligation to do so as imposed by the Municipal Land Use Law, particularly N.J.S.A. 40:55D-28, has previously adopted a Master Plan for the development of the Borough of Alpha; and,

WHEREAS, it is required by the Municipal Land Use Law, particularly N.J.S.A. 40:55D-89, that:

The governing body shall, at least every six years, provide for a general reexamination of its master plan and development regulations by the planning board which shall prepare and adopt by resolution a report of the findings of such reexamination, a copy of which report and resolution shall be sent to the county planning board and the municipal clerk of each adjoining municipality. The first such reexamination shall have been completed by August 1, 1982. The next re-examination shall be completed by August 1, 1988. Thereafter, reexamination shall be completed at least once every six years from the previous reexamination.

WHEREAS, Carolyn B. Neighbor, P.P. of Schoor DePalma, Inc., the professional planning consultant responsible to the governing body and Planning Board for planning services, pursuant to an authorization and direction in that regard has conducted a reexamination of the subsisting Master Plan of the Borough of Alpha and, as a result thereof, has prepared a report thereon, said report entitled: Borough of Alpha, Master Plan Reexamination Report 2005 Prepared by the Borough of Alpha Planning Board in Consultation with Carolyn B. Neighbor, P.P., Schoor DePalma, Inc., Alpha, New Jersey; and,

WHEREAS, the Alpha Borough Planning Board, at its regular meeting convened on November 30, 2005, reviewed the reexamination report identified hereinabove in the presence of Carolyn B. Neighbor, P.P. and has determined that said reexamination report accurately reflects the goals and objectives of the Borough of Alpha and incorporates the recommendations and a redevelopment plan endorsed by the Borough of Alpha, acting through its Planning Board; and,

WHEREAS, the said reexamination report contains the following elements:

- The major problems and objectives relating to land development.
- The extent to which such problems and objectives have changed.
- Significant changes and assumptions, policies and objectives.
- Recommendations.
- Redevelopment plan.

WHEREAS, at the regular meeting of the Board convened on October 18, 2006, the Board determined, by unanimous vote of the members then in attendance and participating, a quorum being present, to approve and adopt the *Borough of Alpha Master Plan Re-Examination Report 2005* as revised as of May 2006 as prepared by Carolyn B. Neighbor, P.P., of Schoor DePalma, Inc. and did further authorize and direct that same be incorporated into the subsisting Master Plan for the Development of the Borough of Alpha; and,

WHEREAS, the Borough of Alpha, acting through its Planning Board, having engaged the services of James T. Kyle, P.P., A.I.C.P. of CMX Engineering to prepare a Housing Element and Fair Share Plan for the Borough of Alpha for inclusion as a revised/updated plan and element of the subsisting Master Plan of the Borough of Alpha, said Housing Element and Fair Share Plan being fully entitled as follows: Borough of Alpha, Warren County, New Jersey Housing Plan Element and Fair Share Plan Prepared for: Mayor and Council, the Borough of Alpha Planning Board and the New Jersey Highlands Council Prepared by: CMX Dated February 4, 2010, signed, sealed and certified by James T. Kyle, P.P., A.I.C.P. of CMX Engineering, said housing element and fair share plan being a document consisting of 37 pages, exclusive of attachments thereto, and being subdivided into the following sections:

- Introduction
- · Borough Profile
- Fair Share Obligation
- · Fair Share Plan
- Appendix

WHEREAS, a public hearing was held upon notice in accordance with the provisions of the Municipal Land Use Law, particularly N.J.S.A. 40:55D-13, at the regular meeting of the Alpha Borough Planning Board convened on March 17, 2010, at which James T. Kyle, P.P., A.I.C.P. of CMX Engineering, the preparer of the Housing Element and Fair Share Plan, presented same to the Planning Board, the Mayor of the Borough of Alpha and Councilperson Tarsi of the Borough, no members of the public attending.

NOW, THEREFORE, BE IT RESOLVED, by the Planning Board of the Borough of Alpha that, pursuant to the provisions of the Municipal Land Use Law, the requirements of the New Jersey Supreme Court in the Mt. Laurel cases and further pursuant to the requirements of the Highlands Water Protection and Planning Act (2004), the Board does herewith APPROVE and ADOPT the HOUSING ELEMENT AND FAIR SHARE PLAN dated April 6, 2010 and prepared by James T. Kyle, P.P., A.I.C.P. of CMX Engineering and does herewith AUTHORIZE and DIRECT that same be incorporated into the subsisting Master Plan for the development of the Borough of Alpha.

BE IT FURTHER RESOLVED that the Planning Board of the Borough of Alpha does herewith recommend that Borough Council approve and adopt the Fair Share Plan component of the Housing Element and Fair Share Plan.

Page 2 of 3

Alpha Borough Approval and Adoption of Housing Element & Fair Share Plan

ALPHA BOROUGH PLANNING BOARD

THOMAS SEISS, CHAIRMAN

DOLORES HANISAK, SECRETARY

I herewith certify the foregoing Resolution to be a true and complete memorialization of the Official Action taken by the Alpha Borough Planning Board at its meeting held on March 17, 2010 by a motion and vote as follows:

MOTION TO APPROVE AND ADOPT THE HOUSING ELEMENT AND FAIR SHARE PLAN OF THE BOROUGH OF ALPHA AS PREPARED BY JAMES T. KYLE, P.P., A.I.C.P. OF CMX ENGINEERING AND DATED APRIL 6, 2010:

IN FAVOR:

FEY, HANICS, LEE, MIHURSKY, RIFIND THRSI, SEISS.

WAMBOLD BEVISS

OPPOSED:

None.

ABSTAIN:

NOTE BARTON

ATTEST:

DOLORES HANISAK, SECRETARY

Dated: April 21, 2010

ABPB: Approval&Adoption HousingElementFairSharePlan.Reso.

Page 3 of 3

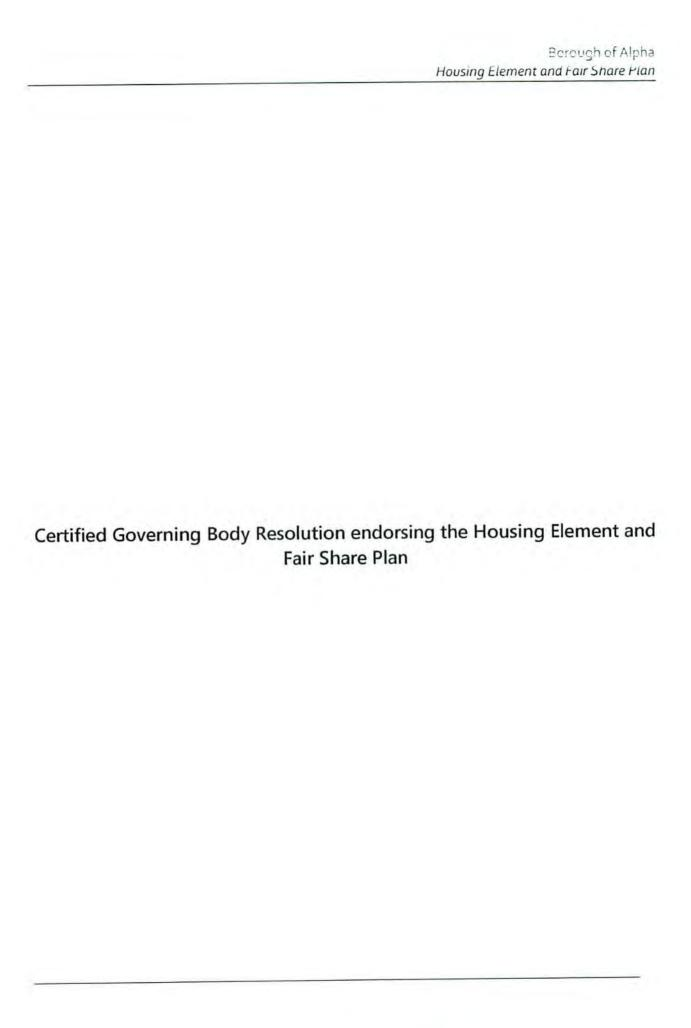
Alpha Borough Approval and Adoption of Housing Element & Fair Share Plan

34

CERTIFICATION

I, Dolores P. Hanisak, Planning Board Secretary of the Borough of Alpha, County of Warren, State of New Jersey, do hereby certify the foregoing to be a true and correct copy of a Resolution adopted as to form by the Borough of Alpha Planning Board at a meeting held on April 21, 2010.

Dolores P. Hanisak, Planning Board Secretary



RESOLUTION 2010-45 AMENDING THE HOUSING ELEMENT AND FAIR SHARE PLAN THAT WAS ENDORSED BY THE BOROUGH OF ALPHA PLANNING BOARD

WHEREAS, the Planning Board of the Borough of Alpha State of New Jersey, adopted the Housing Element of the Master Plan on April 21st, 2010 and

WHEREAS, a true copy of the resolution of the Planning Board adopting the Housing Element is attached pursuant to N.J.A.C. 5:96-2.2(a)2; and

WHEREAS, the Planning Board adopted the Fair Share Plan on April 21st, 2010; and

WHEREAS, a true copy of the resolution of the Planning Board adopting the Fair Share Plan is attached pursuant to N.J.A.C. 5:96-2.2(a)2.

NOW THEREFORE BE IT RESOLVED that the Governing Body of the Borough of Alpha, Warren County, State of New Jersey, hereby endorses the Housing Element and Fair Share Plan as adopted by the Borough of Alpha Planning Board; and

BE IT FURTHER RESOLVED that the Governing Body of the Borough of Alpha, pursuant to the provisions of N.J.S.A. 52:27D-301 et seq. and N.J.A.C. 5:96-3.2(a), submits this petition for substantive certification of the Housing Element and Fair Share Plan to the Council on Affordable Housing for review and certification; and

BE IT FURTHER RESOLVED that a list of names and addresses for all owners of sites in the Housing Element and Fair Share Plan has been included with the petition; and

BE IT FURTHER RESOLVED that notice of this petition for substantive certification shall be published in a newspaper of countywide circulation pursuant to N.J.A.C. 5:96-3.5 within seven days of issuance of the notification letter from the Council on Affordable Housing's Executive Director indicating that the submission is complete and that a copy of this resolution, the adopted Housing Element and Fair Share Plan and all supporting documentation shall be made available for public inspection at the Borough of Alpha municipal clerk's office located at 1001 East Boulevard, Alpha, NJ 08865 during normal business hours on Monday through Friday for a period of 45 days following the date of publication of the legal notice pursuant to N.J.A.C. 5:96-3.5.

CERTIFICATION

I. Laurie A. Barton, Clerk of the Borough of Alpha, County of Warren, State of New Jersey, do hereby certify the foregoing to be a true and correct copy of a Resolution adopted by the Common Council at a meeting of said Common Council on May 11, 2010 and that said Resolution was adopted by not less than the legal vote needed of the members of the Council.

Witness my hand and seal of the Borough of Alpha

This 11th day of May 2010.



June 7, 2010

Mr. Sean Thompson (via overnight mail)
Acting Executive Director
New Jersey Council on Affordable Housing
101 South Broad Street
PO Box 803
Trenton, NJ 08628

Re Petition for Substantive Certification

Borough of Alpha - Warren County, NJ

Dear Mr. Thompson:

Pursuant to COAH's Substantive Rules and the requirements of the Highlands Council, attached you will find the Borough of Alpha's Housing Element and Fair Share Plan and petition for substantive certification

Should you require additional information or have any questions, please feel free to contact me

Sincerely,

D. S.

James T. Kyle, PP/AICP Principal

Ce: NJ Highlands Council (via overnight mail)

Dolores Hanisak, Planning Board Secretary David Maski, Van Cleef Engineering Associates

Warren County Planning Board

PO Box 236
Hopewell, NJ 08525
Ph: 609.529 8692
Fx: 609.751.9022
jkyte@kvleptanning.com
www.kyteplanning.com



STATE OF NEW JERSEY DEPARTMENT OF COMMUNITY AFFAIRS COUNCIL ON AFFORDABLE HOUSING PETITION APPLICATION



-- Bootson I

This application is a guideline for creating a Housing Element and Fair Share Plan. A completed version of this application must be submitted as part of your petition for substantive certification to COAH. This application will be used by COAH staff to expedite review of your petition. This application can serve as your municipality's Fair Share Plan. A brief narrative component of the Fair Share Plan should be included with this application and can serve primarily to supplement the information included in the application form. Additionally, the narrative section of the Fair Share plan would include a description of any waivers being requested.

This form reflects COAH's newly adopted procedural and substantive rules and the amendments to those rules adopted on September 22, 2008. Footnotes and links to some helpful data sources may be found at the end of each section. To the total of the country and the end of each section.

MUNICIPALITY COAH REGION SPECIAL RESOURCE AREA	Alpha Borogh 2 4(8)	COUNTY PLANNING AREA(S)	 -
PREPARER NAME = 5k EMAIL 5k ADDRESS Po &gx 2	Janes T. Kyle Yle@ Kyleplaning com 136, Hopenell, NTC852	TITLE PHONE NO. FAX NO.	Consultant 609-151-9022
	Lauric Beton Phacleto Lotuail co Blud, Alpha, No 0886 ranged Substantive Cerutication o		
of Compliance (JOC) on the Ho History of Approvals First Round Second Round Extended Second Round	ousing Element and Fair Share Pla CO - - -	*AH JOC	N/A M L
Does the Petition include any realify Yes, Please note rule section section.	omests for a waiver from COAH From which waiver is sought and o	Rules? XYes describe further in	□No n a narrative

FILING/PETITION DOCUMENTS (N.J.A.C. 5:96-2,2/3,2 & N.J.A.C. 5:97-2.3/3.2)

All of the following documents must be submitted in order for your petition to be considered complete. Some documents may be on file with COAH. Please denote by marking the appropriate box if a document is attached to the Housing Element and Fair Share Plan or if you are using a document on file with COAH from your previous third round submittal to support this petition. Shaded areas signify items that must be submitted anew.

Included	On File	Required Documentation/Information			
Ø		Certified Planning Board Resolution adopting or amending the Housing Element & Fair Share Plan			
X		Certified Governing Body Resolution endorsing an adopted Housing Element & Fair Share Plan and either (check appropriate box)			
154		Petitioning Filing Re-petitioning Cortified Plan Service List (in the new format required by COAH)			
		Scryice List (in the new formal required by COAss)			
Ø		Adopted Housing Element & Fair Share Plan narrative (including draft and/or adopted ordinances necessary to implement the Plan)			
		If applicable, Implementation Schedule(s) with detailed timetable			
N/A		for the creation of units and for the submittal of all information and documentation required by N.J.A.C. 5.97-3 2(a)4			
$\bigcup_{N/A}$	×	If applicable, Litigation Docket No., OAL Docket No., Settlement Agreement and Judgment of Compliance or Court Master's Report			
	X	Municipal Master Plan (most recently adopted; if less than three years old, the immediately preceding, adopted Master Plan)			
	X	Municipal Zoning Ordinance (most recently adopted) Date of Last Amendment			
		Date of Submission to COAH			
		Municipal Tax Maps (most up-to-date, electronic if available)			
	,	Date of Last Revision			
		Date of Submission to COAH:			
- 1 - √		Other documentation pertaining to the review of the adopted			
ĺΣΥ		Housing Element & Fair Share Plan(list):			
	<u> </u>	FOR OFFICE USE ONLY			
Date Received	i	Affidavit of Public Notice Date Deemed			
1	Complete/Incomplete Reviewer's Initials				
·	-				

Pursuant to N J.S.A. N.J S.A. 52.27D-307, as amended by PL 2008 c 46, any residential development resulting from a zoning change made to a previously non-residentially-zoned property, where the change in zoning precedes or follows the application for residential development by no more than 24 months, shall require that a percentage be reserved for occupancy by low or moderate meome horseholds.

HOUSING ELEMENT

(N.J.A.C. 5.97-2 & N.J.S.A. 40.55D-1 et seq.)

The following issues and items must be addressed in the Housing Element for completeness review. Where applicable, provide the page number(s) on which each issue and/or item is addressed within the narrative Housing Element.

ļ	The plan includes an inventory of the municipality's housing stock by
	Age, Condition; Purchase or rental value, Occupancy characteristics; and Housing type, including the number of units affordable to low and moderate income households and substandard housing capable of being rehabilitated Yes, Page Number 13 No (incomplete)
	Tex rage ramper To (mean prote)
2	The plan provides an analysis of the municipality's demographic characteristics, including, but not necessarily limited to ^{2,}
	Population trends Household size and type Age characteristics Income level Employment status of residents
	Yes, Page Number: 7 No (incomplete)
	ALIES, Page Namoer 300 (meomplete)
3	The plan provides an analysis of existing and future employment characteristics of the municipality, including but not limited to ³
	Most recently available in-place employment by industry sectors and number of persons employed, Most recently available employment trends, and Employment outlook
	[X] Yes, Page Number 19 No (incomplete)
4,	The plan includes a determination of the municipality's present and prospective fair share for low and moderate income housing and an analysis of how existing or proposed changes in zoning will provide adequate capacity to accommodate residential and non-residential growth projections AND

	The analysis covers the following
	The availability of existing and planned infrastructure; The anticipated demand for the types of uses permitted by zoning based on present and anticipated future demographic characteristics of the municipality, Anticipated land use patterns: Municipal economic development policies, Constraints on development including State and Federal regulations, land ownership patterns, presence of incompatible land uses or sites needing remediation and environmental constraints, and Existing or planned measures to address these constraints
	Yes, Page Number 30 No (incomplete)
5.	The plan includes a consideration of lands that are most appropriate for construction of low and moderate income housing and of the existing structures most appropriate for conversion to, or rehabilitation for, low and moderate income housing, including a consideration of lands of developers who have expressed a commitment to provide low and moderate income housing.
	Yes, Page Number 30 No (incomplete)
6	The plan relies on household and employment projections for the municipality as provided in Appendix F of COAII's rules (if yes check the yes box below and check no in lines 6a-8).
	Yes, Page Number No (go to 6a)
	6a The Plan relies on higher household and employment projections for the municipality as permitted under N.J.A.C. 5 97-2 3(d) (optional - see Fair Share Plan section starting on page 7 of this application).
	Yes (go to 7 and 8)
	6b The Plan relies on a request for a downward adjustment to household and employment projections for the municipality as provided in N.J.A.C. 5 97-5 6 (optional - see Fair Share Plan section starting on page 7 of this application).
	Yes, Page Number No
7.	If the municipality anticipates higher household projections than provided by COAH in Appendix F, the plan projects the municipality's probable future construction of housing for fifteen years covering the period January 1, 2004 through December 31, 2018 using the following minimum information for residential development:
	A confication 1

Number of units for which certificates of occupancy were issued since January 1, 2004,
Pending, approved and anticipated applications for development,
Historical trends, of at least the past 10 years, which includes certificates of occupancy issued; and The worksheet for determining a higher residential growth projection provided by COAH (Worksheets are available at www.nj.gov/dca/affiltutes/coat//resources/gsworksheets.html)
Yes, Page Number: 25 -28
No (incomplete)
Not applicable (municipality accepts COAH's projections)
8 If the municipality anticipates higher employment projections than provided by COAH in Appendix F, the plan projects the probable future jobs based on the use groups outlined in Appendix D for fifteen years covering the period January 1, 2004 through December 31, 2018 for the municipality using the following minimum information for non-residential development.
Square footage of new or expanded non-residential development authorized by certificates of occupancy issued since January 1, 2004,
Square footage of pending, approved and anticipated applications for development;
Historical trends, of at least the past 10 years, which shall include square footage authorized by certificates of occupancy issued,
Demolition permits issued and projected for previously occupied non-residential space, and
The worksheet for determining a higher non residential growth projection provided by COAH.
Yes, Page Number 28 No (incomplete)
Not applicable (municipality accepts COAII's projections)
o man a sala sala sala sala sala sala sala
9 The plan addresses the municipality's
Rehabilitation share (from Appendix B),
Prior round obligation (from Appendix C), and
Projected growth share in accordance with the procedures in N J A.C. 5:97-2,4,

	X Yes, Page Number: 3	2	No (incomplete	e)	
10. If a	pplicable, the plan includes State Planning Commission	status of th	e municipality's a	application for plan	endorsement from
	Yes, Page Number	[No (incomplete	e) 🔀 Not Applica	able
	Petition date			•	
http://fac Inform Inform	ation available through the U.S. (atfinder consus gov/servict/ACSS) ation available through the U.S. (ation available through the New Java, winjur, net/OneStopCarcerCe	<u>AFFHousing?</u> Pensus Burcau Jersey Departu	_ <u>sse=on&_submenul</u> at http <u>://factfinder_c</u> e ent of labor at	asus gov/home/saff/m	a <u>un. btml</u>

FAIR SHARE PLAN (N.J.A.C. 5 97-3)

Please provide a summary of the Fair Share Plan by filling out all requested information. Enter N/A where the information requested does not apply to the municipality. A fully completed application may serve as the actual Fair Share Plan. A brief narrative should be attached to supplement the information included in the application form. Additionally, the narrative section of the Fair Share plan would fully describe, under a separate heading, any waivers that are being requested.

Determining the 1987-2018 Fair Share Obligation

The following tables will assist you in determining your overall 1987-2018 fair share obligation. For each cycle of the affordable housing need and rehabilitation share, please use the "need" column to enter the number of units addressed in the municipal petition. Where the municipality has received and/or is proposing any adjustments to its rehabilitation share, prior round and/or growth share obligation, use the footnotes providing rule references and follow the procedures for determining the municipal need and/or for calculating any adjustments applicable to the municipality. Enter the affordable housing need as provided by COAH or that results from the adjustment under the "Need" column.

Line		Need
1	ORchabilitation Share (From N.J.A.C. 5:97 Appendix 13) OR	2_
2	Optional Municipally Determined Rehabilitation Share (If a municipally determined rehabilitation share is being used, attach the survey results as an exhibit to this application and indicate that it is attached as Exhibit)	
		Need
3	OPrior Round (1987-1999) Affordable Housing Obligation (From N J A C 5:97 Appendix C)	<u> 13</u>
	OPrior Round Adjustments.	
	O20% Cap Adjustment	
	○1000 Unit Cap Adjustment	
4	Total Prior Round Adjustments	
_ 5	Adjusted Prior Round Obligation: (Number in Appendix C minus Total Prior Round Adjustment(s))	13
6	OPrior Round Vacant Land Adjustment (Unmet Need) Realistic Development Potential(RDP) ¹	

application 1

¹ RDP = Adjusted Prior Round Obligation immus Vacant Land Adjustment

Determining the Growth Share Obligation

All municipalities must complete the "COAH projections" table below. Only municipalities that auticipate higher projections or that are seeking a growth projection adjustment based on a demonstration that insufficient land capacity exists to accommodate COAH projections need complete the corresponding additional table. COAH has published three workbooks in Excel format to assist with preparing this analysis. All municipalities must complete Workbook A. Workbook B. must be used when the municipality anticipates that its growth through 2018 is likely to exceed the growth through 2018 that has been projected by COAH and the municipality wants to planaccordingly. Workbook C must be used by municipalities seeking a downward adjustment to the COAH-generated growth projections based on an analysis of municipal land capacity. Workbooks may be found at the following web location.

www nj gov/dca/affiliates/coah/resources/gsworksheets html The applicable workbook has been completed and is attach to this application as Exhibit Line Required 2004-2018 COAH Projections and Resulting Projected Growth Share Employment Growth Household Growth (From Appendix F) (From Appendix F) Household Growth After Employment Growth After Exclusions (From Workbook A) Exclusions (From Workbook A) Residential Obligation Non-Residential Obligation (From Workbook A) (From Workbook A) Total 2004-2018 Growth Share Obligation 7 Optional 2004-2018 Municipal Projections Resulting in Higher Projected Growth Shure Employment Growth After Household Growth After Exclusions (From Workbook B) Exclusions (From Workbook B) Residential Obligation Non-Residential Obligation (From Workbook B) (From Workbook B) 14-Total 2004-2018 Projected Growth Share Obligation 8 Optional Municipal Adjustment to 2004-2018 Projections and Resulting Lower Projected Growth Share Employment Growth After Household Growth After Exclusions (From Workbook C) Exclusions (From Workbook C) Residential Obligation Non-Residential Obligation (From Workbook C) (From Workbook C) Total 2004-2018 Growth Share Obligation 10 Total Fair Share Obligation (Line 1 or 2 + Line 5 or 6 + Line 7, 8 or 9)

Summary of Plan for Total 1987-2018 Fair Share Obligation
(For each mechanism, provide a description in the Fair Share Plan narrative. In the table below, specify the number of completed or proposed units associated with each mechanism.)

,	Completed	Proposed	<u>Total</u>
Rehabilitation Share Less: Rehabilitation Credits Rehab Program(s) Remaining Rehabilitation Share	2		<u>2</u>
Prior Round (1987-1999 New Construct Less: Vacant Land Adjustment (If Applicable) (Enter unmet need as the adjustment amount. Unmet need obligation numus RDP): Unmet Need			<u>15</u>
Mechanisms addressing Prior Round Prior Cycle Credits (1980 to 1986) Credits without Controls Inclusionary Development/Redevelopment 100% Affordable Units Accessory Apartments Market-to-Affordable Supportive & Special Needs Assisted Living RCA Units previously approved Other Prior Round Bonuses Remaining Prior Round Obligation			
Third Round Projected Growth Share Less: Mechanisms addressing Growth Share Inclusionary Zoning Redevelopment 100% Affordable Development Accessory Apartments Market-to-Affordable Units Supportive & Special Need Units Assisted Living: post-1986 Units Other Credits Compliance Bonuses Smart Growth Bonuses Redevelopment Bonuses Rental Bonuses Growth Share Total	7		14
Remaining (Obligation) or Surplus			<u>+3</u>

amediantian 1

PARAMETERS1

Prior Round 1987-1999				
RCA Maximum		RCAs Included	4_	
Age-Restricted Maximum		Age-Restricted Units Included	16	
Rental Minimum	3_	Rental Units Included	7	

	Growth Sh.	are 1999-2018	
Age-Restricted Maximum	_4_	Age-Restricted Units Included	/
Rental Minimum	4_	Rental Units Included	7
Family Minimum	7_	Family Units Included	7
Very Low-Income Minimum ²	_2	Very Low-Income Units Included	2_

_____ ·

<sup>Pursuant to the procedures in N.J.A.C. 5:97-3 10-3.12
Pursuant to N.J.S.A. 52:27D-329 1, adopted on July 17, 2008, at least 13 percent of the housing units made available for occupancy by low-income and moderate income households must be reserved for occupancy by very low income households.</sup>

Summary of Built and Proposed Affordable Housing

Provide the information requested regarding the proposed program(s), project(s) and/or unit(s) in the Fair Share Plan. Use a separate line to specify any bonus associated with any program, project and/or unit in the Plan. As part of completeness review, all monitoring forms must be up-to-date (i.e. 2007 monitoring must have been submitted previously or included with this application) and all proposed options for addressing the affordable housing obligation must be accompanied by the applicable checklist(s) (found as appendices to this application). Enter whether a project is proposed or completed and attach the appropriate form or checklist for each mechanism as appendices to the plan. Please note that bonuses requested for the prior round must have been occupied after December 15, 1986 and after June 6, 1999 for the third round.

Please make sure that a corresponding mechanism checklist is submitted for each mechanism being employed to achieve compliance. Separate checklists for each mechanism are available on the COAII website at www.nj.gov/dca/affiliates/coah/resources/checklists.html.

Table 1. Projects and/or units addressing the Rehabilitation Share

Project/Program Name	Proposed (use Checklists) or Completed(use <u>Rehabilitation Unit</u> <u>Survey Form</u>)	Rental, Owner Occupied or Both	Checklist or Form Appendix Location ¹
2 Worn Court Pul	ab. Sury	Own	Approx

if all completed units have already been reported to COAH as part of 2007 monitoring or subsequent CTM updates, there is no need to re-submit Rehabilitation Unit Survey Forms. If additional units have been completed subsequent to 2007 monitoring, the municipality may submit updated forms. If the plan rehes only on completed units previously reported via 2007monitoring, enter "on file" in this column.

annhartia- 1

;; Ξ Alpha Grang Home Project/Program Name Supporting Theirpa Bonus Type Mechanism Program
Information Forms)
Coincide Fed
Propried Completed (use Proposed (use checklists) or Project/Unit bedrougs apply Obligation (Note with "BR" where Special Needs Addressing Units Number Addressing Obligation) Rental Subject to Age-Restricted Cap Number Porm Appendix A Boldin Location' Checklist

Table 2. Programs, Projects and/or units addressing the Prior Round.

Please add additional sheets as necessary.

Total bonuses

Total very-low

Total age-restricted

10 C 10 C 10

Total rental

Subtotal from any additional pages used

Total units (proposed and completed)

If all completed units have already been reported to COAH as part of 2007 monitoring or subsequent CTM updates, there is no need to re-subtoit thorstoring forms previously reported via 2007 monitoring enter "on file" in this column If additional units have been completed subsequent to 2007 monitoring, the immicipality may submit updated forms. If the plan ratios only on completed units

						·	٠,	. • .	1 (; !	: :) (s) () (s)	3 1 3	? !-	2 (-) ,	•
Please add additional sheets as necessary.	Total Special Needs bedrooms	Total Supportive/Special Needs units	Total age-restricted units	Total family units	Subtotal from any additional pages used												Ape of Warren Co Alteratives Hopes 2005
																_	Mechanism or Bonus Type Supportice Supportice Supportice
	ن	7	ta.	\odersign{center}													Proposed (use checklist(s)) or Completed (use Project/Unit Program Information Form)
	_ Total bonuses	_ Total very-low units	_ Total fa	_ Total re	Total units (proposed and completed)					İ							Units Addressing Obligation (Note with "BR" where Special Needs bedrooms apply 4 (8 a) 3 (8 a)
			Total family rental units	Total rental units	roposed and								[Units Addressing Rental Obligation
			nits		completed)					}		 - -					Units Addressing Family Obligation
	þa	בן	e	ļ. <u>.</u>	3												Units Subject to Age- restricted Cap
									}		į		-	Ì		ļ	Checklist or Form Appendix Location

If all completed units have already been reported to COAH as part of 2007 monitoring or subsequent CTM updates, there is no fixed to re-submit monitoring forms. If additional units have been completed subsequent to 2007 monitoring, the municipality may submit updated forms. If the plan relies only on completed units previously reported via 2007 monitoring, enter "on file" in this column.

1-aousoilegis

2

Please answer the following questions necessary for completeness review regarding the municipality's draft and/or adopted implementing ordinances.

1	Does the municipality have an affordable housing trust fund account? (Note: Pursuant to P.I., 2008 c.46, municipalities that do not submit a fully executed escrow agreement will forfeit the ability to retain development fees.) Yes, Bank Name						
	(Choose account type)						
	State of New Jersey cash management fund						
	No (Skip to the Affordable Housing Ordinance section)						
2	Has an escrow agreement been executed? Yes No (If no, petition is incomplete. Submit an executed escrow agreement.)						
3.	Is all trust fund monitoring up-to-date as of December 31, 2007? Yes No (If no, petition is incomplete. Submit an updated trust fund monitoring report.)						
1	Does the Fair Share Plan include a proposed or adopted development fee ordinance? (Note: Pursuant to P.L. 2008 c.46, municipalities that do not submit a development fee ordinance will forfeit the ability to retain non-residential development fees) Yes,						
	Adopted OR Proposed						
	No Skip to the next category; Payments-in-Lieu						
2.	If adopted, specify date of COAH/Court approval here:						
	Have there been any amendments to the ordinance since COAH or the Court approved the ordinance?						
	☐☐Yes. Ordinance Number Adopted on¹						
	No (Skip to the next category; Payments-in-Lieu)						
	If yes, is the amended ordinance included with your petition?						
	Yes						
	[] No. (Petition is incomplete. Submit ordinance with governing body resolution requesting COAH approval of amended ordinance)						

annlianting 1

ì	Does the ordinance follow the ordinance model updated September 2008 and available at www nj.gov/dca/affiliates/coah/resources/plantesources.html? If yes, skip to question 5.
	☐ Yes ☐ No
4	If the answer to 3 above is no, indicate that the necessary items below are addressed before submitting the Development Fee ordinance to COAH
	Information and Documentation
	The ordinance imposes a residential development fee of% and a Non-residential fee of 2.5 %
	A description of the types of developments that will be subject to fees per NJA.C 5.97-8 3(c) and (d);
	☐ A description of the types of developments that are exempted per N.J.A.C. 5-97-8.3(e)
	A description of the amount and nature of the fees imposed per N.J.A.C. 5.97-8.3(c) and (d)
	☐ A description of collection procedures per N.J.A.C. 5.97-8.3(f)
	A description of development fee appeals per NJAC 5 97-8.3(g)
	A provision authorizing COAH to direct trust funds in case of non-compliance per N.J.A C. 5:97-8.3(h)
	If part of a court settlement, submit court ordered judgment of compliance, implementation ordinances, information regarding period of time encompassed by the judgment of compliance and a request for review by the court
5	Does the ordinance include an affordability assistance provision per NJAC. 5:97-8 8 (Note: must be at least 30 percent of all development fees plus interest)?
	Yes (Specify actual or anticipated amount) \$
	No Submit an amended ordinance with provisions for affordability assistance along with a governing body resolution requesting COAH approval of the amended ordinance.)
	If yes, what kind of assistance is offered?
	Has an affordability assistance program manual been submitted? Yes No
wi	thy amendment to a previously approved and adopted development fee ordinance must be submitted to COAH along the arcsolution requesting COAH's review and approval of the amendment prior to the adoption of said amendment by amunicipality.
	15 combination 1

l	Does the Pair Share Plan include an inclusionary zoning ordinance that provides for payments-in-lieu as an option to the on-site construction of affordable housing?
	Yes No (Skip to the next category: Barrier Free Escrow)
2.	Does the plan identify an alternate site and/or project for the payment-in-lieu funds 9 (Optional)
	Yes (attach applicable checklist) No (identify possible mechanisms on which payment in lieu will be expended in narrative section of plan.)
3	Does the ordinance include minimum criteria to be met before the payments-in-lieu becomes an available option for developers? (Optional)
	Yes (indicate ordinance section) No
l	Has the municipality collected or does it anticipate collecting fees to adapt affordable unit
	entrances to be accessible in accordance with the Barrier Free Subcode, NJAC. 5:23-7? Yes No
2	Does the municipality anticipate collecting any other funds for affordable housing activities?
	Yes (specify funding source and amount)
ΙX	, No
,	
	to the state of th

Does the petition include a Spending Plan? (Note: Pursuant to P.L. 2008 c.46, municipalities that do not submit a Spending Plan will forfeit the ability to retain development fees.)
☐ Yes 💆 No
 Does the Spending Plan follow the Spending Plan model updated October 2008 and available at www.nj.gov/dca/affiliates/coah/resources/planesources.html? If yes, skip to next section - Affordable Hoosing Ordinance Yes No
 If the answer to 1 above is no, indicate that the necessary items below are addressed before submitting the spending plan to COAH
Information and Documentation
☐ A projection of revenues anticipated from imposing fees on development, based on actual proposed and approved developments and historical development activity;
A projection of revenues anticipated from other sources (specify source(s) and amount(s)),
 A description of the administrative mechanism that the municipality will use to collect and distribute revenues;
A description of the anticipated use of all affordable housing trust funds pursuant to NJAC 5.97-8 7.
A schedule for the expenditure of all affordable housing trust funds,
A schedule for the creation or rehabilitation of housing units;
If the municipality envisions being responsible for public sector or non-profit construction of housing, a detailed pro-forma statement of the anticipated costs and revenues associated with the development, consistent with standards required by HMFA or the DCA Division of Housing in its review of funding applications;
If the municipality maintains an existing affordable housing trust fund, a plan to spend the remaining balance as of the date of its third round petition within four years of the date of petition;
☐ The manner through which the municipality will address any expected or unexpected shortfall if the anticipated revenues from development fees are not sufficient to implement the plan;
A description of the anticipated use of excess affordable housing trust funds, in the event more funds than anticipated are collected, or projected funds exceed the amount necessary for satisfying the municipal affordable housing obligation, and
☐ If not part of the petition, a resolution of the governing body requesting COAH review and approval of spending plan or an amendment to an approved spending plan.
17 contract— 1

CERTIFICATION						
I, James T. Keffer, DP/AicP prepared this petition behalf of Alpha Bo-org submitted in this petition is complete, true and accurate that knowingly falsifying the information contained here of the granicipality's substantive certification.	to the best of my knowledge. I understand					
of the municipality's substantive certification. Signature of Preparer (affix seal if applicable)	_ 6 /2 / 10					
Planning constat						
N.J.S.A. 2C:21-3, which applies to the certifications, docknowingly make a false statement or give false information						
10	ameliant on 1					

		Narra	tive Section			
Ser	a-Hacled	Housing	Elent	and	Fair	Shere
Plan	· <u>, </u>	 		<u> </u>		
		<u> </u>				

Borough of Alpha Warren County, New Jersey

Housing Element and Fair Share Plan

Prepared for:

Mayor and Council The Borough of Alpha Planning Board And The New Jersey Highlands Council

Adopted April 25, 2010 Endorsed by Borough Council on May 11, 2010

Prepared by:

The original of this document was signed and sealed in accordance with NulS.A. 45:14A-12.

License Nymeer **05**67

Acknowledgements

The Planning Board wishes to acknowledge the work of those individuals that contributed to the preparation and adoption of the Borough of Alpha Housing Element and Fair Share Plan.

BOROUGH OF ALPHA PLANNING BOARD

Thomas Seiss, Chairman
Eric Lee, Vice Chairman
Thomas J. Fey
Timothy Mihursky
Louis Pettinelli
Klara Tarsi
Laurie Barton
Michael Rifino
Michael P. Wambold, Alternate 1
Jeremy Beviss, Alternate 2
Dolores Hanisak, Secretary
Lyn Paul Aaroe, Attorney
Stanley Schrek, Engineer

BOROUGH OF ALPHA MAYOR

Honorable Edward Hanics, Jr.

BOROUGH OF ALPHA COUNCIL MEMBERS

Robert Gara John Hajdu Michael Savary Klara Tarsi Alex Zikas Harry Zikas, Jr.

BOROUGH OF ALPHA STAFF

Kevin Duddy, Construction/Zoning Official Laurie Barton, RMC, Clerk Christy Vishensky, Deputy Clerk

<u>CONSULTANTS</u> James T. Kyle, PP/AICP

Anne Tyska, PIT Stanley Schrek, PE, Van Cleef Engineering Associates, Borough Engineer David Maski, PP/AICP, Van Cleef Engineering Associates Shelley McGregor, Van Cleef Engineering Associates

TABLE OF CONTENTS

I. Introduction	3
Relationship to the Highlands Regional Master Plan	
Goals and Objectives	.,,,,,,,,,,,,,,,,,,,,,,,,,,,,,,,,,,,,,,
Plan Requirements	
II. Borough Profile	7
Demographics,	
Population Trends	7
Household Size	
Age	
Income Level	
Employment Status of Residents	
Housing Stock,	
Employment	
Employment	
Employment by Industry	
Employment Projections	
Job Location	21
III. Fair Share Obligation.	23
Regional Income Limits and Pricing	
COAH Requirements	
Rehabilitation Share	25
Prior Round Obligation	25
Growth Share Obligation	
Actual Growth Share: Residential	
Projected Growth Share: Residential	
Actual Growth Share: Non-Residential	28
Affordable Housing Requirements	
Capacity for Fair Share	30
IV. Fair Share Plan	31
Rehabilitation Share	
Prior Round Obligation	33
Growth Share Obligation	
Analysis of Sites Addressing the Prior Round Obligation	35
Implementation Schedule	

V. APPENDIX.......30

Illustrative Pricing

Workbook B

Rehabilitation Program Information From The Warren County Housing Program Supportive and Special Needs Housing Surveys

Affordable Housing Unit Rental Rate Calculations

Certified Planning Board Resolution adopting the Housing Element and Fair Share Plan Certified Governing Body Resolution endorsing the Housing Element and Fair Share Plan Service List

I. INTRODUCTION

The initial framework of affordable housing regulation in New Jersey was established over 30 years ago with the New Jersey Supreme Court's ruling in Southern Burlington County N.A.A.C.P. v. Township of Mount Laurel (Mt. Laurel I - 1975). In its initial ruling, the Court stated simply that any zoning ordinance that contravenes the general welfare by not providing a realistic opportunity for affordable housing is unconstitutional. Ten years later, Mt. Laurel II (Southern Burlington County N.A.A.C.P. v. Township of Mount Laurel) clarified many of the gray areas that arose through implementation of the Mt. Laurel doctrine. This second Mt. Laurel case also resulted in the Fair Housing Act of 1985, which subsequently spawned the Council on Affordable Housing (COAH).

COAH is responsible for creating regulations and a process to implement the provision of affordable housing throughout the State of New Jersey. The "process" is fairly simple and begins with the preparation of a Housing Plan element. Part of the municipal Master Plan, the Housing Plan is required to include information about a municipality's population, employment, income and housing characteristics as well as information on the nature of the affordable housing obligation as set forth by COAH. To accompany the Housing Plan element, a municipality must prepare a Fair Share Plan, which details how the affordable housing obligation will be met. Current affordable housing obligations are comprised of the rehabilitation share, the prior round obligation (Second Round) and the growth share obligation (Third Round). While Second Round obligations were assigned by COAH and subsequently amended under the most recent version of COAH's Third Round rules, Third Round obligations are based on a growth share model; for every 4 market rate units constructed, 1 affordable unit must be provided and for every 16 jobs created, 1 affordable unit must be provided

The Highlands Water Protection and Planning Act, signed into law in 2004, represented an acknowledgement that broader land use policy had to be implemented to protect drinking water supplies for a large portion of the state's population. The Act created the Highlands Council, which was charged with the preparation and implementation of a Regional Master Plan (RMP). Throughout its planning process for the RMP, the Council repeatedly heard concerns about meeting future housing needs, particularly affordable housing needs and more importantly, affordable housing requirements as mandated by COAH.

In November of 2008, COAH granted a waiver from the December 31, 2008 statewide deadline for submission of affordable housing plans for those municipalities that submitted a Notice of Intent to participate in Plan Conformance and a resolution stating its intent to file a petition for substantive certification no later than December 8, 2009. The extra year was intended to allow the Highlands Council sufficient time to complete build-out assessments and issue revised growth and employment projections based on the policies of the RMP. These projections can form the basis of determining a municipality's growth share obligation.

On September 5th, 2008, Governor Corzine issued Executive Order 114, related to implementation of the RMP and coordination with COAH. On October 29th and 30th, COAH and the Highlands Council approved a Memorandum of Understanding (MOU) addressing the Governor's Order. In short, the MOU outlined the ways COAH and the Highlands Council would coordinate data sharing and implementation of both affordable housing requirements and the requirements of the RMP. While COALI and its consultants had prepared data relative to the availability of developable land and the

capacity for affordable housing statewide, it was determined that the Highlands Council was the best agency to undertake this endeavor for municipalities under its jurisdiction. This would ensure that capacity for future growth was based on the land use policies of the RMP. That being said, the Highlands Council build-out projection does have limitations and after careful consideration, won't permit the Borough to properly plan for affordable housing needs. As such, Alpha will rely on its own growth projections to ensure that COAH requirements are met for the Third Round period.

Once adopted by the Planning Board and endorsed by Borough Council, the Housing Element and Fair Share Plan are submitted to COAH along with a petition requesting substantive certification. Once substantive certification is granted by COAH, a municipality is given protection from builder's remedy lawsuits, which could be brought by developers to compel a municipality to meet its affordable housing needs.

RELATIONSHIP TO THE HIGHLANDS REGIONAL MASTER PLAN

The Housing Element is part of the municipal Master Plan and is prepared in accordance with the requirements of the New Jersey Municipal Land Use Law, the Fair Housing Act of 1985 and COAH's Substantive Rules. All of these laws and regulations are designed to assist municipalities in providing housing affordable to the State's low and moderate income families per the Mt. Laurel doctring.

The Highlands Regional Master Plan (RMP) sets forth a number of goals and policies to provide for appropriate opportunities to meet the region's affordable housing needs. While preserving existing affordable housing stock is a goal, the RMP acknowledges that new affordable housing will be needed, the intent being to provide it within the context of the Land Use Capability Map.

For municipalities intending to conform to the RMP, the Housing Element is a vehicle to assess the impact of growth that has occurred since January 1, 2004 as well as to assess future growth opportunities. While the Highlands Build-out Reports offer an excellent assessment of future growth under the assumptions of the RMP, there are limitations to the information, particularly for projects that have been approved and not yet constructed. The Housing Element is an appropriate document to assess and discuss the differences between local growth projections, the Highlands Council's build out projections and those prepared by COAH in conjunction with the Third Round rules.

GOALS AND OBJECTIVES

The Borough sets forth the following goals and objectives related to housing policy in Alpha:

- To the extent feasible, the zone plan will guide anticipated new residential development into compact, center-based projects.
- To provide a realistic opportunity for the provision of the municipal share of the region's
 present and prospective needs for low and moderate income families.
- 3. To the maximum extent feasible, and in a manner consistent with any existing or future laws of the State of New Jersey, to incorporate affordable housing units into any new residential construction that occurs within the Highlands Area including any mixed use, redevelopment, and/or adaptive reuse projects.
- 4 To preserve and monitor existing stocks of allurdable housing.

- 5. To reduce long term housing costs through:
 - a. The implementation of green building and energy efficient technology in the rehabilitation, redevelopment and development of housing, to the extent permitted by law. Recent innovations in building practices and development regulations reflect significant energy efficiency measures, and therefore cost reductions, through building materials, energy efficient appliances, water conservation measures, innovative and alternative technologies that support conservation practices, and common sense practices such as recycling and re-use
 - b. The promotion of the use of sustainable site design, efficient water management, energy efficient technologies, green building materials and equipment, and retrofitting for efficiencies.
 - Maximizing the efficient use of existing infrastructure, through such means as redevelopment, infill and adaptive reuse.
- 6. To use a smart growth approach to achieving housing needs, including:
 - Using land more efficiently to engender economically vibrant communities, complete with jobs, housing, shopping, recreation, entertainment and multiple modes of transportation.
 - Supporting a diverse mix of housing that offers a wide range of choice in terms of value, type and location. In addition, seeking quality housing design that provides adequate light, air, and open space.
 - c. Targeting new housing to areas with existing higher densities and without environmental constraints, within walking distance of schools, employment, services, transit and community facilities with sufficient capacity to support them.

PLAN REQUIREMENTS

Pursuant to Section to of P.L. 1985, C. 222 (C.52.27D-310) a Housing Element must contain at least the following:

- An inventory of the municipality's housing stock by age, condition, purchase or rental value, occupancy characteristics, and type, including the number of units affordable to low and moderate income households and substandard housing capable of being rehabilitated;
- A projection of the municipality's housing stock, including the probable future construction of low and moderate income housing, for the next ten (10) years, taking into account, but not necessarily limited to, construction permits issued, approvals of applications for development, and probable residential development of lands;
- c. An analysis of the municipality's demographic characteristics, including, but not necessarily limited to, household size, income level, and age;
- d. An analysis of the existing and probable future employment characteristics of the municipality;
- e. A determination of the municipality's present and prospective fair share of low and moderate income housing and its capacity to accommodate its present and prospective housing needs, including its fair share of low and moderate income housing;
- f. A consideration of the lands most appropriate for construction of low and moderate income housing and of the existing structures most appropriate for conversion to, or rehabilitation for, low and moderate income housing, including a consideration of lands of developers who have expressed a commitment to provide low and moderate income housing;

In addition to the requirements of the Municipal I and Use I aw and Section 10 of P.L. 1985, C. 222 (C:52:27D-310), N.J.A.C. 5:97-2.3 requires that the Housing Element include the following:

- 1. The household projection for the municipality as provided in Appendix F;
- 2. The employment projection for the municipality as provided in Appendix F;
- 3 The municipality's prior round obligation (from Appendix C);
- 4. The municipality's rehabilitation share (from Appendix B);
- 5. The projected growth share in accordance with the procedures in N.J.A.C. 5:97-2.4; and
- An inventory of all non-residential space by use group that was fully vacant as of the date of petition, to the extent feasible.

Supporting information to be submitted to COAH shall include:

- 1. A copy of the most recently adopted municipal zoning ordinance, and
- 2. A copy of the most up-to-date tax maps of the municipality, electronic if available, with legible dimensions.

II. BOROUGH PROFILE

The following chapter describes the demographics characteristics, housing stock, employment characteristics, and housing conditions in Alpha. Topics such as population, age, value of housing, housing types, resident employment and occupation are comparatively discussed using the 1990 and 2000 decennial census data. Where appropriate, characteristics of the Borough are compared to those of Warren County and the state to offer context to the figures presented

DEMOGRAPHICS

Population Trends

The 2000 Census recorded a total population of 2,482 persons in Alpha. This reflects a decrease of 48 persons since the 1990 Census, continuing a trend of decreasing population that started in 1970 (see Figure II-1). For July 1, 2008, the U.S. Census Bureau reported an estimated population of 2,386, representing a decrease of 3.7% since 2000. Looking at the future, the North Jersey Transportation Authority (NJTPA) has projected a total population of 2,800 persons in the Borough by the year 2010. They predict this growth trend will continue into 2030, when the Borough is expected to have a population of 3,210.

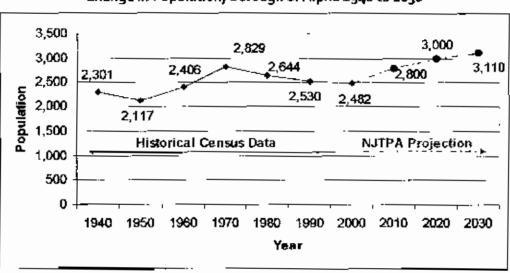


Figure II-1 Change in Population, Borough of Alpha 1940 to 2030

Source: US Census, Summary Tape File 1 (STF1), NJTPA Final Forecasts (2005).

Of note is that the NJTPA expects a 12.5% growth in population in less than 2 years, using the Census Bureau's 2008 estimate as a benchmark. With new development totaling 108 units approved but not yet constructed as of the date of this plan, it is possible that the NJTPA projection of 2,800 persons will be reached, but not by 2010. A more likely scenario would stretch that growth over a period of the next 4 to 5 years, particularly given current conditions in the real estate market. As for additional future growth, it should be noted that there is little land remaining that is zoned exclusively for residential

development, a fact that is likely to limit growth and leave a total population of 3,110 residents out of reach for the Borough.

Household Size

As illustrated in Table II-1, Alpha's average household size in 2000 was 2.5 persons, less than both the County and state average household sizes for the same year. While average household size decreased for all household types, renter occupied units saw a significant decrease, dropping from 2.51 persons per unit in 1990 to 2.2 persons per unit in 2000. Owner-occupied dwellings remained stable between 1990 and 2000, decreasing by only 0.04 persons per unit.

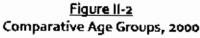
<u>Table II-1</u>
Comparative Average Household Size, 1990 & 2000

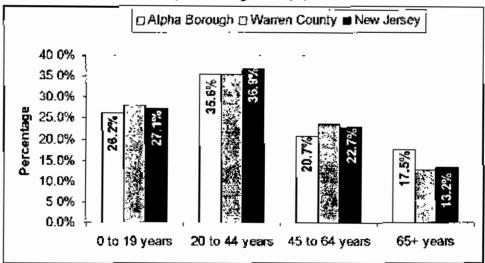
e Alpha		Alpha		County	NJ
1990	2000	2000	2000		
2.62	2.5	2.61	2.68		
2.66	2.62	2.77	2.81		
2.51	2.2	2.19	2.43		
_	2.62	2.62 2.5 2.66 2.62	1990 2000 2000 2.52 2.5 2.61 2.66 2.62 2.77		

Source: US Census 2990 & 2000, Summary Tape File 1 (STF1)

Ag∙

In 2000, Alpha had a lower percentage of residents under age 20 and between 45 and 64 years old than both the County and State, had a higher percentage of residents over 65 years old than both the County and State and had about the same percentage of residents between 20 and 44 years old as the County and State (see Figure II-2). Alpha's age distribution (see Figure II-4) indicates fewer school age children than at the county and state levels, with a larger number of retirees in the Borough.

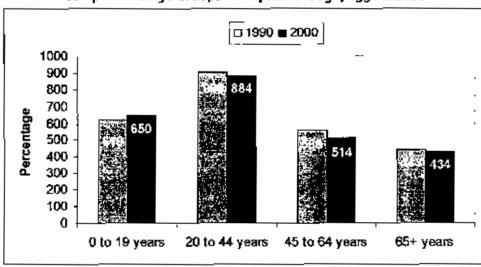




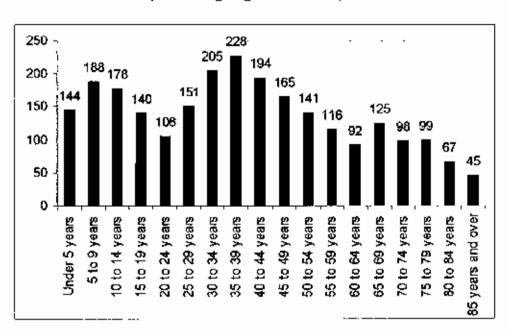
Source: US Census 2000, Summary Tape File 2 (STF1)

From 1990 to 2000, there was a slight increase (31 people or 5%) in the 0-19 year cohort and a decrease in all remaining cohorts (see Figure II-3). Despite the increase in the school-aged cohort, 5 to 19 years old, this portion of the population still represents a smaller percentage of total population than in the County and State, as indicated in Figure II-2 above. The cohorts that lost population from 1990 to 2000 showed a decrease of 79 people combined, illustrating the Borough's continuing population decline.

Figure II-3 Comparative Age Groups for Alpha Borough, 1990 & 2000



Source: US Census 1990 & 2000, Summary Tape File 1 (STF1)



<u>Figure 11-4</u> Alpha Borough Age Distribution, 2000

Source: US Census 2000, Summary Tape File 1 (STF1)

Income Level

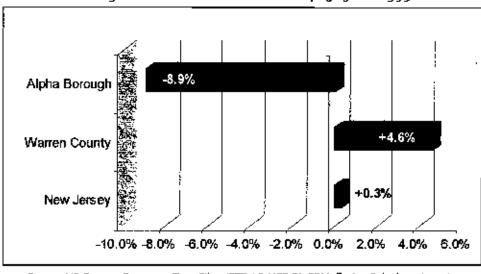
Alpha Borough, Warren County and New Jersey all saw significant increases in median household income from 1989 to 1999, according to the Census. In absolute terms, Alpha increased 22.3%, while the County and State saw even greater increases of 40.5% and 34.7% respectively. When accounting for inflation, however, Alpha actually saw a net decrease in median household income of almost 9%, while the County and State saw increases of 4.7% and 0.3% respectively.

<u>Table fl-2</u> Change in Median Household Income Absolute vs. Equalized Value

Location	Percent Change (absolute)	Percent Change Accounting for Inflation (in 1999 USD value)
Alpha Borough	+22.4%	-8.9%
Warren County	+40.5%	+4.6%
New Jersey	+34.7%	+0.3%

Source: US Census, Summary Tape File 3 (STF3) & USDOL CPI Inflation Calculator (1999)

Alpha Borough's 1999 median income of \$42,209 was \$4,329 less than the inflation adjusted 1989 value, resulting in the 8.9% decrease in median household income shown in Figure II-5 below.



<u>Figure II-5</u>
Change in Median Household Income, 1989 and 1999

Source: US Census, Summary Tape File 3 (STF3) & USDOL CPI Inflation Calculator (1999)

As shown on Table II-3, the income level representing the largest number of households was the \$50,000 to \$59,999 bracket. Approximately one third (33.7%) of the households in Alpha Borough earned between \$50,000 and \$99,999, with only 5.8% making more than that amount and 59.3% making less than that amount.

<u>Table II-3</u> Median Household Income Range Alpha Borough, 1999

	Hous	eholds
Median Household Income	Number	Percent
Less than \$10,000	64	6.5%
\$10,000 to \$14,999	44	4.5%
\$15,000 to \$19,999	71	7.296
\$20,000 to \$24,999	73	7.4%
\$25,000 to \$29,999	84	8.5%
\$30,000 to \$34,999	67	6.8%
\$35,000 to \$39,999	51	5 296
\$40,000 to \$44,999	83	8.4%
\$45,000 to \$49,999	47	4.8%
\$50,000 to \$59,999	119	12.1%
\$60,000 to \$74,999	110	11.296
\$75,000 to \$99,999	103	10.5%
\$100,000 to \$124,999	21	2.1%
\$125,000 to \$149,999	29	2.9%
\$150,000 to \$199,999	6	0.6%
\$200,000 or more	12	1.2%
Total Households	984	100%

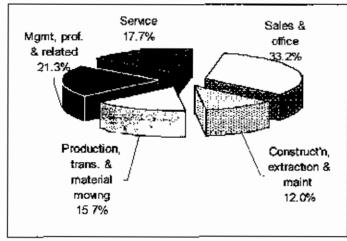
Source: US Census, Summary Tape File 3 (STF3)

Employment Status of Residents

In 2000, the majority of Alpha Borough residents worked in sales and office jobs, accounting for approximately one third (33.2%) of the population. Other occupations, in order of declining popularity include management, professional and related occupations (21.3%), service occupations (17.7%), production, transportation, and material moving (15.7%), and construction, extraction, and maintenance (12%). Farming, fishing, and forestry was the only group of occupations not held by a single resident in Alpha Borough (See Figure II-6 on the following page)

In 2000, Management, Professional and Related Occupations were at the top of occupations countywide and statewide, with 34.8% and 38% respectively. Sales and Office occupations ranked as the second highest occupation in County and the State with 13.8% and 13.6%, respectively (See Table II 4 on the following page). This is the opposite of Alpha Borough, where Sales and Office occupations were the most popular and Management, Professional and Related Occupations were the second most popular. Examples of management, professional and related occupations include financial and computer professions, architects and engineers, legal occupations, and healthcare practitioners Examples of sales and office occupations include consulting, and administrative support occupations.

<u>Figure II-6</u> Employed Labor Force by Occupation, Alpha Borough, 2000



Source. US Census, Summary Tape File 3 (STF3)

<u>Table II-4</u> Resident Occupation, 2000

(Expressed as % of Employed Civilian Population 16+)

	Management & Professional	Service	Sales & office	Farming & Fishing	Construction, extraction & maintenance	Production & transportation
Alpha Borough	21.3%	1/./%	33.2%	0.0%	12.0%	15./%
Warren County	34.8%	13.8%	27,1%	0.4%	10.9%	13.1%
New Jersey	38.0%	13.6%	28.5%	0.2%	7.8%	12.0%

Source-US Census, Summary Tupe File 3 (STF3)

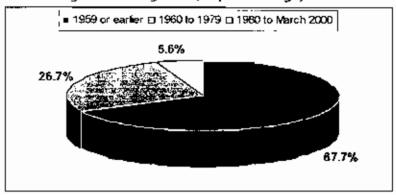
HOUSING STOCK

The following section provides a detailed summary of the housing stock in Alpha Borough, including year built, housing quality indicators, occupancy status, tenure, vacancy, type, value, and rents.

Age of Housing

As illustrated in Figure II-7 on the following page, just over two-thirds of the housing stock in Alpha Borough was constructed in 1959 or earlier and approximately 94% was constructed prior to 1980, a pattern typical of post war suburbs in the United States. A limited amount (1.5%) of housing was built between 1990 and March of 2000. Table II-5 details the age composition of housing in Alpha Borough, where the median year of construction is 1950.

<u>Figure II-7</u> Age of Housing Stock, Alpha Borough, 2000



Source: US Census, Summary Tope File 3 (STF3)

<u>Table II-s</u> Year Structure Built, Aipha Borough, 2000

rear Structure Built, Aipha Borough, 2000					
	Housing Units	Percent			
1999 to March 2000	6	0.6%			
1995 to 1998	4	0.4%			
1990 to 1994	5	0.5%			
1980 to 1989	_ 43	4.2%			
1970 to 1979	105	10.2%			
1960 to 1969	171	16.5%			
1950 to 1959	186	18.0%			
1940 to 1949	B 2	7.9%			
1939 or earlier	432	41.8%			
Total	1,034	100			

Source: US Census, Summary Tape File 3 (STF3)

Number of Housing Units and Occupancy Rates

Between 1990 and 2000, Alpha Borough's inventory of occupied housing units grew by 31 dwellings, reflecting a drop in rental vacancy rates and a gain in homeowner vacancy rates. Units that were vacant were primarily for rent in 1990, however the majority of units vacant in 2000 were for sale only, accounting for 37.8% of vacancies. (See Table II-6 on the following page).

<u>Table II-6</u> Housing Occupancy, Alpha Borough, 1990 & 2000

Alpha Borough Housing	1990	2000	Difference
Total housing units	1,003	1,034_	+31
Occupied housing units	967	989	+22
Vacant housing units	36	45	+9
For rent	15	12	-3
For sale only	8	17.	+9_
Rented or sold, not occupied	_5	3	-2
For seasonal, recreational, or occasional use	1	2	+1
For migrant workers	О	0	0
Other vacant	7	11	+4
Homeowner vacancy rate	1,2%	2.496	+1_2%
Rental vacancy rate	5.0%	4.0%	-1.0%

Source: US Census, Summary Tape File 1 (5 (F1)

Number of Units in Structure

In 2000, there were a total of 1,034 housing units in Alpha. Of those total housing units, 68 percent were owner-occupied, 27 percent were renter occupied, and the remaining 5 percent were vacant. The majority of the Borough's housing units were single family detached (60.5%), with single family attached and 2 units in structure comprising the majority of the remaining units. Table II-7 below details the number of units in structure by tenure (owner or renter occupied).

<u>Table II-7</u>
Housing Units by Number of Units in Structure and Tenure, Alpha Borough, 2000

	Owner	Renter			Total
Units in Structure	Occupied Units	Occupied Units	Vacant Units	Total Units	Percent
ı, detached	569	46	21	626	60.5%
ı, attached	106	29	O	135	13.1%
2	27	62	18	10/	10.3%
3 OF 4	4	54	12	70	6.8%
5 to 9	0	30	44_	_34	3.3%
10 to 19	0	27	O	27	2.696
20 to 49	0	8	D	8_	0.896
50 or more	0	27	o_	27	2.6%
Mobile home	0	0		0	0.0%
Total Units	706	283	45	1,074	100%

Source: US Curves, Summary Lape Life 3 (STF3)

Housing Value

In 2000, the median housing value in Alpha Borough was \$117,200 versus \$111,000 in 1990. While median housing calues have increased slightly since 1990, the largest percentage of specified owner-occupied units by housing value was in the \$100,000 to \$149,999 range, (353 units), which accounted for over half of the total number of units, at 54.5% (See Table II-8).

<u>Table II-8</u> Housing Value, Alpha Borough, 2000

Value	Owner Specified Units	Percent
o,ooo و Less than	4	0.696
\$50,000 to \$99,999	1/8	2/.5%
\$100,000 to \$149,999	353	54.5%
\$150,000 to \$199,999	96	14.8%
\$200,000 to \$299,999	17	2 6%
\$300,000 ore more	0	0.0%
Total Owner-spec Units	548	100 0%
Median Value : \$	117,200	

Source: US Census, Summary Tape File 3 (STF3)

NOTE: The US Census defines "specified owner-occupied units" as the total number of owner occupied housing units described as either a one family home detached from any other house or a one family house attached to one or more houses on less than 20 acres with no business on the property

Contract Rents

In 2000, the majority of rental units were renting between \$500 and \$749, with 70 percent of renters paying this amount. According to the Census, all rental units in Alpha Borough were less than \$1,000 a month. The median contract rent for was \$631. Just over 20 percent of renters paid less than \$500 a month for rent (See Table II-9).

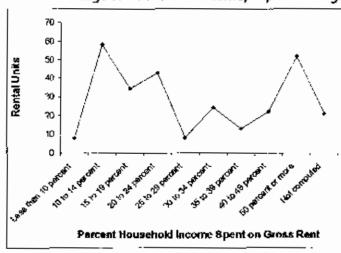
<u>Table II-9</u> Contract Rents, Alpha Borough, 2000

Amount	Rental Units	Percent
Less than \$250	14	4.9%
\$250 to \$499	22	7.8%
\$500 to \$749	198	70.0%
5750 to 5999	36	127%
\$1,000 or more	۵	0.0%
No Cash Rent	13	4.6%
Total	283	100%
Median Contract Re	nt \$631	

Source US Census, Summary Tape File 3 (STF3).

In 2000, renter-occupied housing units paid varying percentages of household income on gross rent. As seen in Figure II 8 on the following page, roughly the same number of households paid between no and 14 percent (58 units) of their household income on gross rent as households that paid 50 percent or more (52 units).

<u>Figure II-8</u>
Gross Rent as Percentage of Household Income, Alpha Borough, 2000



Source: US Census, Summary Tape File 3 (STF3)

Quality Indicators

Housing quality is generally evaluated by several indicators, as follows:

- Age Units built in 1949 or earlier are considered to have a significant age factor.
- Overcrowding. Units containing more than 1.0 persons per room are considered to be overcrowded.
- Plumbing facilities Units lacking complete plumbing for exclusive use are considered deficient.
- Kitchen facilities. Units lacking a sink with piped water, a stove and a refrigerator are considered deficient.
- Heating facilities. Units lacking central heat are considered deficient.

In 2000, 37.5% of housing units exhibited one selected condition relating to physical housing quality and financial affordability, as shown in Table II-10 on the following page. Selected conditions are defined as having at least one of the following conditions: (1) lacking complete plumbing facilities, (2) lacking complete kitchen facilities, (3) with 1.01 or more occupants per room, (4) selected monthly owner costs as a percentage of household income in 1999 greater than 30 percent, and (5) gross rent as a percentage of household income in 1999 greater than 30 percent.

<u>Table II-10</u>
Physical and Financial Conditions, Alpha Borough, 2000

Number of Selected Conditions	Owner-Occupied Housing Units	Renter-Occupied Housing Units	Total Units
With one selected condition	261	110	371
With two or more selected conditions	0	0	ó
No selected conditions	445	173	618
Total	706	283	989

Source: US Census, Summary Tape File 3 (STF3)

Year Structure Built

COAH's new methodology made one significant change in calculating the rehabilitation share, overcrowded housing units built prior to 1949 are now "flagged" as opposed to those built prior to 1939. Almost half of the housing stock in Alpha Borough, or 515 housing units (49.7%) were built in 1949 or earlier. Of those, zero was considered overcrowded.

Plymbing Facilities

According to the 2000 Census, there were no housing units in the Borough that lacked complete plumbing facilities. In order to be considered as having "complete plumbing facilities", housing units must have: (1) hot and cold piped water, (2) a flush toilet, and (3) a bathtub or shower. While all three facilities must be within the housing unit, they don't necessarily have to be in the same room.

Kitchen Facilities

According to the 2000 Census, there were no housing units in the Borough that lacked complete kitchen facilities. In order to be considered "complete kitchen facilities", housing units must have: (1) a sink with piped water; (2) a range, or cook top and oven, and (3) a refrigerator. It should be noted that a housing unit with only portable equipment (microwave, hot plate or camp stove) should not be considered as having complete kitchen facilities. While all three facilities must be within the housing unit, they don't necessarily have to be in the same room.

Heating Fuel

According to the 2000 Census, one percent of housing units in Alpha Borough used wood as their primary heating fuel (10 units). Units that use wood or no fuel can be considered deficient.

In determining the rehabilitation share, COAH summarizes overcrowded units built prior to 1949 (o), units lacking complete plumbing facilities (o) and units lacking complete kitchen facilities (o) for a total of o units. The result is then multiplied by the percentage of dilapidated units that are likely occupied by low and moderate income families in Region 2, which is #. This determines the overall rehabilitation share for Alpha Borough, which is 0 units.

EMPLOYMENT

The following section discusses the labor force of Alpha Borough.

Employment

According to the NJ Department of Labor's 2008 work force estimates and the US Census Bureau's 2008 labor estimates, 1,421 people, or about 59.5% of Alpha Borough's population was in the labor force. The average unemployment rate for Alpha was 7.8% in 2008, representing a 4.4% increase in unemployment over the 1996 unemployment rate of 3.4%. In Warren County, the unemployment rate also increased between 1998 and 2008, increasing from 4% to 5%. Increases in unemployment can be attributed to the overall condition of the economy. See Table II-11 below.

Table II-11 Annual Average Labor Force Estimates, 1996 & 2006

	Alpha Borough		Warren County		New Jersey	
	1998	2008	1998	2008	1998	2008
Labor Force	1363	1,421	51,317	59,177	4,224,432	4,496,725
Employment	1305	1,310	49,245	56,230	4,029,445	4,251,194
Unemployment	58	110	2,067	2,947	194,987	245,531
Unemployment Rate	4.3%	7.8%	4.096	5.0%	4.6%	5.5%

Source: New Jersey Department of Labor

Employment by Industry

The industry groups discussed here represent the places Alpha Borough residents work, regardless of location, which may or may not be located in Alpha Borough, the County or the State. In the year 2000, the top four industry groups were: Educational, health and social service industries; Manufacturing; Retail trade; and Professional, scientific, management, administration, and waste management industries (see Table II-22 on the following page). Similarly, residents in the surrounding region were also largely employed by the educational, health and social service industries.

Table II-12 Employment By Industry Group (Expressed as % of all resident workers)

Industry Group	Alpha Borough	Warren County
Agriculture, forestry, fishing and hunting, and mining	1.0%	1.2%
Construction	8.4%	8.0%
Manufacturing	14.5%	15.4%
Wholesale trade	4 4%	3 5%
Retail trade	11.596	12.8%
Transportation, warehousing, utilities	5.7%	5.49%
Information	3.8%	4.496
Finance, insurance, real estate, and rental and leasing	5.9%	6.2%
Professional, scientific, management, administration, waste		
management	21.3%	9.9%
Educational, health and social services	18.9%	18.7%
Arts, entertainment, recreation, accommodation, food services	5.2%	5.7%
Other services (except public administration)	2.8%	4.296
Public administration	6.496	4.7%
TOTAL	100%	100%

Source: US Census, Summary Tape File 3 (STF3)

Figure II-7 presents a comparison between the types of businesses that were located in Alpha Borough in 2000, and the industry groups that the Borough's labor force was employed in - an approximate match of the labor pool to the types of jobs found within the Borough

Employment Projections

The North Jersey Transportation Planning Authority (NJTPA) forecasts continued job increases for the Borough, in line with Warren County's projected employment growth to the year 2030. According to a 2005 report, between 2000 and 2015 NJTPA forecasts a growth rate of 1.1% for the Borough and 7.8% for the County. Job growth between the years 2015 and 2030 is projected to increase at even greater rates, 8.9% for the Borough by and 17.9% for the County by (See Table II-13 and Figure II-9).

Table II-13 Employment Projections

	2000	2005	2010	2015	Δ 00-15	2020	2025	2030	Δ 15-30
Alpha	890	890	900	900	+1.1%	940	980	980	+8.9%
Warren								_ '	
County	35,700	37,900	1 8, 000	38,500	+/8%ii	445101	45,500	45,400 <u>i</u>	+17 996

Source: Final NITPA Municipal Projections (March, 2005)

890 4


Figure II-9 NJTPA Employment Projections, Alpha Borough

Source: Final NITPA (March 18, 2005)

Job Location

In 2000, the largest group of workers within Alpha Borough traveled outside of Warren to their place of work, with almost half (47.1%) of Borough residents in this category. The next most common job location was within Warren County in a municipality other than Alpha Borough (29%). Only 11.3% of Alpha Borough residents actually worked within the municipality in which they resided (see Figure II-10), which is approximately the same percent of workers that commuted to a job outside of the State.

Figure II-10



Source: US Census2000 Summury Topy File y (STFy)

From 1990 to 2000, the percentage of residents that worked in Alpha declined by 5%, which was matched by an increase of 6% in residents that worked elsewhere in New Jersey. The number of residents working outside of NJ declined by one percent between 1990 and 2000 (See Figure II-11)

50.0% | 45.0% | 40.0% | 35.0% | 30.0% | 25.0% | 25.0% | 20.0% | 20.0% | 15.0% | 10.0% | 5.0% | 10.0% | 10.0% | 10.0% | 10.0% | 10.0% | 10.0% | 10.0% | 10.0% | 10.0% | 10.0% | 10.0% | 10.0% | 10.0% | 10.0% | 10.0% | 10.0% | 10.0% | 10.0% | 10.0% | 10.0% | 10.0% | 10.0% | 10.0% | 10.0% | 10.0% | 10.0% | 10.0% | 10.0% | 10.0% | 10.0% | 10.0% | 10.0% | 10.0% | 10.0% | 10.0% | 10.0% | 10.0% | 10.0% | 10.0% | 10.0% | 10.0% | 10.0% | 10.0% | 10.0% | 10.0% | 10.0% | 10.0% | 10.0% | 10.0% | 10.0% | 10.0% | 10.0% | 10.0% | 10.0% | 10.0% | 10.0% | 10.0% | 10.0% | 10.0% | 10.0% | 10.0% | 10.0% | 10.0% | 10.0% | 10.0% | 10.0% | 10.0% | 10.0% | 10.0% | 10.0% | 10.0% | 10.0% | 10.0% | 10.0% | 10.0% | 10.0% | 10.0% | 10.0% | 10.0% | 10.0% | 10.0% | 10.0% | 10.0% | 10.0% | 10.0% | 10.0% | 10.0% | 10.0% | 10.0% | 10.0% | 10.0% | 10.0% | 10.0% | 10.0% | 10.0% | 10.0% | 10.0% | 10.0% | 10.0% | 10.0% | 10.0% | 10.0% | 10.0% | 10.0% | 10.0% | 10.0% | 10.0% | 10.0% | 10.0% | 10.0% | 10.0% | 10.0% | 10.0% | 10.0% | 10.0% | 10.0% | 10.0% | 10.0% | 10.0% | 10.0% | 10.0% | 10.0% | 10.0% | 10.0% | 10.0% | 10.0% | 10.0% | 10.0% | 10.0% | 10.0% | 10.0% | 10.0% | 10.0% | 10.0% | 10.0% | 10.0% | 10.0% | 10.0% | 10.0% | 10.0% | 10.0% | 10.0% | 10.0% | 10.0% | 10.0% | 10.0% | 10.0% | 10.0% | 10.0% | 10.0% | 10.0% | 10.0% | 10.0% | 10.0% | 10.0% | 10.0% | 10.0% | 10.0% | 10.0% | 10.0% | 10.0% | 10.0% | 10.0% | 10.0% | 10.0% | 10.0% | 10.0% | 10.0% | 10.0% | 10.0% | 10.0% | 10.0% | 10.0% | 10.0% | 10.0% | 10.0% | 10.0% | 10.0% | 10.0% | 10.0% | 10.0% | 10.0% | 10.0% | 10.0% | 10.0% | 10.0% | 10.0% | 10.0% | 10.0% | 10.0% | 10.0% | 10.0% | 10.0% | 10.0% | 10.0% | 10.0% | 10.0% | 10.0% | 10.0% | 10.0% | 10.0% | 10.0% | 10.0% | 10.0% | 10.0% | 10.0% | 10.0% | 10.0% | 10.0% | 10.0% | 10.0% | 10.0% | 10.0% | 10.0% | 10.0% | 10.0% | 10.0% | 10.0% | 10.0% | 10.0% | 10.0% | 10.0% | 10.0% | 10.0% | 10.0% | 10.0% | 10.0% | 10.0% | 10.0% | 10.0% | 10.0% | 10.0% | 10.0% | 10.0% | 10.0% | 10.0% | 10.0% | 10.0% | 10.0% | 10.0% | 10.0% | 10.0% | 10.0% | 10.0% |

Warren

County

County

Figure II-11 Job Location 1990 and 2000

Source: US Census2000 Summary Tape File 3 (STF3)

Borough

III. FAIR SHARE OBLIGATION

REGIONAL INCOME LIMITS AND PRICING

Regional income limits provide an initial basis for determining housing affordability. The 200g income limits for Region 2 are provided on the following page. In addition to income, certain monthly costs must also be factored into units that are offered for sale; tenants in rental units are offered a utility allowance. For owner occupied units, the initial purchase price is calculated so that the monthly carrying costs do not exceed 28 percent of the eligible monthly income for a household of a certain size. Included in carrying costs are principal and interest, real estate taxes, homeowners and private mortgage insurance and condominium or homeowners association fees. For rental units, monthly costs cannot exceed 30 percent of income for a household of a certain size. In addition, the Department of Housing and Urban Development (HUD) sets forth allowances for tenant furnished utilities.

Generally speaking both for-sale units and rental units fall within the range of being affordable to both low and moderate income households in the region. Based on COAH's illustrative pricing for Region 2, units currently available for-sale would be affordable to moderate income households. Similarly, there are rental units offered within garden apartment developments in the Borough that would be affordable to low income households. COAH's illustrative pricing is provided in the Appendix.

COAH REQUIREMENTS

COAH's Substantive Rules and the Uniform Housing Affordability Controls (UHAC) set forth specific requirements for the provision of affordable housing units. At least 50 percent of the restricted units provided in an affordable housing development within each bedroom distribution must be available to low income persons, with the remainder available to moderate income persons. In addition, the following bedroom distribution is required for non age-restricted affordable housing developments:

- No more than 20 percent of the total number of affordable units shall be efficiency and 1 bedroom units
- At least 30 percent of the total number of affordable units shall be 2 bedroom units
- At least 20 percent of the total number of affordable units shall be 3 bedroom units
- The remainder shall be allocated at the developer's discretion

The following section details the Borough's affordable housing obligation in accordance with COAH methodology for the following three categories: rehabilitation share, prior round obligation, and growth share obligation. Note that while the Highlands Council build-out projection would certainly result in a more favorable Third Round obligation, the Borough has chosen to utilize its own growth projections to ensure that affordable housing needs are met

REHABILITATION SHARE

The rehabilitation share is the number of existing housing units in a municipality as of April 1, 2000 that are both deficient and occupied by households of low or moderate income. As indicated in N.J.A.C. 5:97-1 et seq., based upon amendments effective October 20, 2008, the Borough's rehabilitation share is two (2) units.

PRIOR ROUND OBLIGATION

Based upon amendments effective October 20, 2008, the Borough's Prior Round Obligation is thirteen (13) units.

GROWTH SHARE OBLIGATION

Actual Growth Share: Residential

Since the Third Round encompasses the period from January 1, 2004 to December 31, 2018, the Borough is required to provide an assessment of growth based upon permanent market-rate residential Certificates of Occupancy (CO's) issued for this period of time. Table III-1 below indicates residential CO's issued from January 1, 2004 through December 31, 2008.

<u>Table III-1</u>
Actual Residential Growth January 1, 2004-Present

Year	CO's Issued
2004	1
2005	1
2006	1
2007	2
2008	2
2009	7
Total	8

Source: NJ Canstruction Reporter (2004-2008), corrected by the Construction Official

Based on the issuance of eight (8) CO's, the Borough's actual residential growth share for the period of January 1, 2004 to present is two (2) units as illustrated in Table III-2 on the following page

<u>Table III-2</u> Actual Residential Growth Share Obligation for Alpha Borough

Residential Growth	Residential Growth Share
8	2

NOTE: Actual Residential Growth Share is calculated by dividing actual growth by 4

Projected Growth Share: Residential

The growth share obligation is initially calculated based on projections. The projections are based on the Municipal Build-Out Report for Highlands Regional Master Plan Conformance issued by the New Jersey Highlands Council in July of 2009. The projections of household and employment growth are converted into projected growth share affordable housing obligations by applying a ratio of one (1) affordable unit among five (5) residential units projected, plus one (1) affordable unit for every sixteen (16) newly created jobs projected. Based on the household and employment projections for Alpha indicated in Table 4 – "Municipal Build-out Results with Resource and Utility Constraints" of Figure 5 – "Municipal Build-out Report Final Build-out Results", the Borough's projected growth share obligation is 8 affordable units (see Table III-3 below).

<u>Table III-3</u>

NJ Highlands Council

2009-2018 Residential Projections and Growth Share Obligation for Alpha Borough

2009-2018 Projections	Ratio	Growth Share Obligation (in affordable units)
	a affordable unit among	
38 units	5 residential units	7.6

Source: Municipal Build-Out Report for Alpha Borough, July 2009, New Jersey Highlands Council

As an alternative to projections provided by the Highlands Council, the Borough may choose to utilize COAH projections or prepare its own forecasts, provided the resulting growth share is higher than what would result from use of COAH projections. Table III-4, below, identifies COAH's growth projection for Alpha, as detailed in the document titled "Rehabilitation Share, Prior Round Obligation & Growth Projections", effective October 20. 2008.

<u>Table III-4</u>

NJ Council on Affordable Housing
2004-2018 Residential Projections and Growth Share Obligation for Alpha Borough

2004-2018 Projections	Ratio	Growth Share Obligation (in affordable units)	
101 units	1 affordable unit among 5 residential units	20.2	

Source: COAH

Accessed at http://www.state.oj.us/dca/affiliates/coah/regulations/Uninhoundregs/obligations.pdf on November 4, 2009.

Based on the limitations of the Highlands Council build-out projection and the likelihood of exceeding COAH's projection identified in Table III-4, the Borough will utilize its own growth projection, which is detailed in Table III-5. The projection is based on approved but not yet constructed projects as well as knowledge of projects that will likely be submitted for approval and ultimately constructed and occupied prior to December 31, 2018.

<u>Table III-5</u> 2004-2018 Residential Projections and Growth Share Obligation for Alpha Borough

2004-2018 Projections	Ratio	Growth Share Obligation (in affordable units)	
	1 affordable unit among		
114 units	5 residential units	22.8	

Source: Borough of Alpha and CMX

COAH's Substantive Rules, 5:97-2.4(a)1i, allow for subtraction from the Growth Share Obligation affordable housing units which have been or are projected to be constructed after January 1, 2004 and received credit in a certified first or second round plan. 5:97-2.4(a)1ii allows for the subtraction from the Growth Share Obligation market rate housing units in an inclusionary development where the affordable units received credit in a first or second round certified plan or a court judgment of compliance or are eligible for credit toward a municipality's Prior Round Obligation and will be constructed after January 1, 2004. In calculating exclusions, however, COAH's rules only allow exclusion of all market rate units if a 20% set aside is provided or if the affordable units are all rentals.

The Borough of Alpha was involved in litigation that resulted in the creation of an inclusionary development ordinance and the approval of a development designed to address their Prior Round Obligation. This occurred well in advance of COAH adopting its second version of the Third Round Rules in 2007. At the time the ordinance was written, inclusionary development with an affordable housing component representing 15% of the total number of units was permitted under COAH's rules. It was not until the adoption of the Third Round Rules in 2007 that the policy of excepting a number of market rate units for inclusionary development that would occur in the Third Round period based on a minimum set aside was implemented. For the Grande @ Parkview Estates project, which has a 15% set. aside, only 64 of the 92 market rate units would be eligible for exclusion under [5:97-2.4(a)1ii. The Borough feels strongly that since it relied on the regulations in place at the time the agreement was made, a hardship is presented in requiring them to now address the growth share associated with the market rate units not eligible for exclusion under COAH's current rules. The Borough formally requests that COAH grant a waiver from 5:97-2.4(a)aii and allow for the exclusion of 92 market rate units from the calculation of its Growth Share Obligation. Table III-6, on the following page, identifies the number of units that will be excluded from the calculation of Growth Share based on the grant of a waiver by COAH.

<u>Table (II-6</u> Units Projected to be Issued CO's after January 1, 2004 Addressing the Prior Round Obligation

	Affordable	
Project	Units	Market Units
The Grande @ Parkview Estates	1 6	92
Total		108

Source: Borough of Alpha

In addition to the Grande at Parkview, the Borough is permitted to exclude one (1) residential CO issued for the Alternatives, Inc. project located at 1507 West Boulevard. This affordable housing unit was issued a in March of 2008 and is therefore eligible to be excluded from the calculation of growth share Table III-7, on the following page, outlines the Borough's projected residential Growth Share Obligation after permitted exclusions and waivers.

<u>Table III-7</u>

Projected Residential Growth Share Obligation for Alpha

Projected Growth (CO's)	Minus	Exclusions	Total	Resulting Growth Share
114	-	109	5	1.0

Actual Growth Share: Non-Residential

The Borough's actual non-residential growth share is measured based upon the square footage of non-residential development issued CO's between January 1, 2004 and December 31, 2009, converted to jobs based on the use group ratios provided in N J.A.C. 5:97-1 et seq. Appendix D. Table III-8, below, details an estimate of the number of jobs created during that time period.

<u>Table III-8</u>
Actual Non-Residential Growth in Square Feet 2004-2009 for Alpha Borough

2004-2009 for Alpha Borough					
Year	Office	Industrial	Retail	Storage	
2004	200	o		2,200	
2005	<u> </u>	_ 0	٥	٥	
2006	19,43/	44,810	o	57,580	
2007	0	0	0	D	
>008	n	n	5,992	٥	
2009	0	0	0	o	
Totals	19,637	44,810	5,992	59,780	
jobs /1,000 s.f.	2.8	1.2	1.7	1.0	
Tutal jobs	55.0	53.8	10.2	598	

Source-NT Construction Reporter (2004-2008), corrected by the Construction Official

Table III-9, below, indicates the actual non-residential Growth Share Obligation for the Borough covering the period of January 1, 2004, to December 31, 2008.

<u>Table III-q</u>
Actual Non-Residential Growth Share Obligation for Alpha Borough

Actual Non- Residential Growth				
(jobs)	Minus	Exclusions	Total	Resulting Growth Share
179	-	0	179	11.19

As shown in Table III-10, below, the Borough's total Growth Share Obligation for the Third Round (2004-2018) is 14 units. This includes 1 unit resulting from future growth and 13 units for actual growth that occurred from January 1, 2004 to December 31, 2008.

<u>Table III-10</u>

Total Growth Share Obligation for Alpha Borough

Actual Residential Growth Share	Actual Nonresidential Growth Share	Projected Residential Growth Share	Projected Nonresidential Growth Share	Total Growth Share for 2004 - 2018
2	11.2	1.0	n/a	14,

See Workbook B in the Appendix for the required Growth Share calculator.

Affordable Housing Requirements

COAH's Substantive Rules include a number of minimum and maximum requirements that must be considered in planning to meet the Borough's Fair Share obligation. These include the following:

- Prior Round Obligation = 23 units
- Prior Round Rental Obligation = 25% (Prior Round Obligation Prior Cycle Credits Impact of 20% cap Impact of 1,000 unit limitation) or 0.25 (13 -0 0 0) = 3 Units
- Growth Share Obligation = <u>14 units</u>
- Growth Share Rental Obligation = 25% (Growth Share Obligation) or 0.25 (14) = 3.5 or 4
 Units
- Growth Share Family Rental Obligation = 50% (Growth Share Rental Obligation) or 0.5 (4) = 2 Units
- Very Low Income Units Required = 13% (Growth Share Obligation) or 0.13 (14) = 1.8 or 2
 Units
- Family Housing Units Required = 50% (Growth Share Obligation) or 0.5(14) = 7.0 its
- Age-Restricted Maximum = 25% (Growth Share Obligation) or 0.25 (14) = 3.5 or 4 units.

Capacity for Fair Share

The Borough of Alpha intends to meet its required fair share by way of credits associated with projects that are already constructed or are approved and will be constructed within the Third Round period. As such, no in-depth analysis of capacity for fair share is warranted, as any limitations that may exist will not affect those projects. Water and sewer capacity for the Grande (a) Parkview Estates was assured through litigation.

IV. FAIR SHARE PLAN

In accordance with N.J.A.C. 5:97-3.2, a municipal Fair Share Plan shall include at least the following:

- 1. Descriptions of any credits intended to address any portion of the fair share obligation, which shall include all information and documentation required by N.J.A.C. 5:97-4 for each type of credit;
- 2. Descriptions of any adjustments to any portion of the fair share obligation, which shall include all information and documentation required by N.J.A.C. 5:97-5 for each adjustment sought;
- 3. Descriptions of any mechanisms intended to address the prior round obligation, the rehabilitation share, and the growth share obligation,
- 4. An implementation schedule that sets forth a detailed timetable that demonstrates a "realistic opportunity" as defined under N.J.A.C. 5:97-2 4 and a timetable for the submittal of all information and documentation required by N.J.A.C. 5:97-6, based on the following:
 - i. Documentation for mechanisms to address the prior round obligation, the rehabilitation share, and the growth share obligation up to the first plan review pursuant to N.J.A.C. 5:96-10 shall be submitted at the time of petition;
 - ii. Documentation for zoning for inclusionary development, an accessory apartment program, or a market to affordable program shall be submitted at the time of petition and implemented within 45 days of substantive certification;
 - iii. Documentation for the extension of expiring controls shall be submitted at the time of petition and implemented in accordance with an implementation schedule pursuant to (a) 4iv below; and
 - iv. Documentation for all mechanisms not included in (a)4i through iii above shall be submitted according to an implementation schedule, but no later than two years prior to scheduled implementation of the mechanism, and shall consider the economic viability of the mechanisms and the actual growth share obligation that has or will occur as calculated pursuant to N.J.A.C. 5:97-2.5. Pursuant to N.J.A.C. 5:97-2.5(d), the municipality shall comply with the plan evaluation requirements and shall be subject to the enforcement remedies of N.J.A.C. 5:96-10.4.
- 5. Notwithstanding (a) 4iv above, a municipality with insufficient vacant land that 19 has been granted or is seeking a vacant land adjustment pursuant to N.J.A.C. 5:97-5.1 or a household and employment growth projection adjustment pursuant to N.J.A.C. 5:97-5.6 shall submit all information and documentation required by N.J.A.C. 5:97-6 at the time of petition, unless it meets the requirements of (a) 5i and ii below, in which case it shall submit the required information and documentation in accordance with an implementation schedule, but no later than two years prior to scheduled implementation of the mechanism, and shall consider the economic viability of the mechanisms and the actual growth share obligation that has or will occur as calculated pursuant to N.J.A.C. 5:97-2.5.

Pursuant to N.J.A.C. 5:97-2.5(d), the municipality shall comply with the plan evaluation requirements and shall be subject to the enforcement remedies of N J A.C ς :96-10.4.

- i. The municipality demonstrates that the mechanism(s) does not rely upon the availability of vacant land (that is, redevelopment), or
- ii. The municipality takes appropriate measures to reserve scarce resources that may be essential to implement the mechanisms that rely on the availability of vacant land to address the growth share obligation.
- 6. Draft and/or adopted ordinances necessary for the implementation of the mechanisms designed to satisfy the fair share obligation,
- 7. A demonstration that existing zoning or planned changes in zoning provide adequate capacity to accommodate any proposed inclusionary developments pursuant to N.J.A.C. 5:97-6.4,
- 8. A demonstration of existing or planned water and sewer capacity sufficient to accommodate all proposed mechanisms; and
- 9. A spending plan pursuant to N.J.A.C. 5:97-8.10, if the municipality maintains or intends to establish an affordable housing trust fund pursuant to N.J.A.C. 5:97-8.
- (b) The Fair Share Plan shall also include any other documentation pertaining to the review of the municipal Fair Share Plan as required by this chapter and N.J.A.C. 5:96 or requested by the Council

A municipality's Fair Share Plan must address its (1) rehabilitation share, (2) prior round obligation, and (3) growth share obligation. COAH's regulations provide the means for a municipality to determine and address its new affordable housing obligation. Based on the previous chapter, the Borough's Third Round Obligation can be summarized as follows:

<u>Table IV-1</u>
Third Round Affordable Housing Obligation for Alpha Borough

	Number of Units	
		(See Appendix B at N.J.A.C. 5:97. et
Rehabilitation Share	2	seg.)
		(See Appendix C at N.J.A.C. 5:97. et
Prior Round Obligation	13	seg.)
Projected Growth Share	1	Source: Alpha Borough and CMX
Actual Growth Share	13	See Chapter III I air Share Obligation

REHABILITATION SHARE

As outlined in amendments to ς 97 effective October 20, 2008, the Borough's rehabilitation share is two (2) units. These 2 units represent the sum of substandard housing that is occupied by low and moderate income families in the Borough.

Documentation provided by the Warren County Housing Program administrator shows that two (2) units were rehabilitated and issued final inspection after April 1, 2000. Both units meet the requirements of 5:97-4.5(b) as they were funded and administered by the Warren County Housing Program. A signed monitoring form issued by the County is included in the Appendix.

PRIOR ROUND OBLIGATION

As outlined in amendments to 5:97 effective October 20, 2008, the Borough's Prior Round Obligation is thirteen (13) units. This includes a Prior Round Rental Obligation of three (3) units. See Table IV-2 along with the description on the following page for corresponding credits fulfilling the Prior Round Obligation.

GROWTH SHARE OBLIGATION

Alpha's Growth Share Obligation is fourteen (14) units. Within this number the Borough is required to provide seven (7) family units, seven (7) low income units, two (2) of which must be affordable to very low income families and four (4) rental units, two (2) of which must be family rentals. See Table IV-2 along with the description on the following page for corresponding credits fulfilling the Growth Share Obligation.

Table IV-2 Satisfaction of Fair Share Obligation, Borough of Alpha

Project Name	Completion Date	Afford. Units	Family	Rental	Low/ Mod.	Very Low	Bonus	Total
	Prior Rour	id Obligat	ion (13 Un	its - 3 Ren	tal Units R	equired)		
Alpha Group Home	5/15/86	2	0	2	2/0	2	o	2
Alpha Group Home	5/15/86	5	o	5	5/0	5	0	5
The Grande (a) Parkview Inclusionary Development	2014 (estimated)	6	6	o	0/6	0	0	6
Required		13	0	2	7/6	0	n/a	13
Provided		13	6	7	7/6	7	0	13
The ARC of	Growth Sha	re Obliga	tion (14 Ur	nits – 4 Re	ntal Units F	Required)		
Warren County	2006	4	o	4	4/0	4	0	4
Alternatives Homes 2005 - Alpha	2008	3	0	3	3/0	3	٥	3
The Grande @ Parkview Inclusionary Development	2014 (estimated)	10	10	٥	0/10	0	D	10
Required		14	Z .	4	7/7	2	n/a	14
Provided		17	10	7	7/10	7	0.5	17

The Borough is proposing to meet its Prior Round and Growth Share Obligations with credits associated with a total of four (4) projects, including three (3) supportive and special needs housing facilities and one (1) inclusionary development project. They are as follows:

- Alpha Group Home ARC of Warren County. Located at 429 Pohatcong Street, the Alpha Group Home contains 7 bedrooms that are occupied by permanent residents with special needs. The facility is licensed by the New Jersey Department of Human Services Division of Developmental Disabilities and is deed restricted until February of 2026.
- Alternatives Homes 2005 Alpha Alternatives Homes 2005, Inc.: Located at 1507 West Boulevard, this Alternatives facility includes 3 bedrooms of permanent supportive housing for individuals with special needs. It is deed restricted until February of 2049
- ARC of Warren County: Located at 909 West Boulevard, this ARC of Warren County facility contains 4 bedrooms that are occupied by residents with special needs.

 The Grande @ Parkview Estates – D.R. Horton, Inc.: This inclusionary development is located along Route 519 in the southern part of the Borough. 16 for-sale units will be provided.

See the Appendix for Supportive and Special Needs Housing Surveys for the Alpha Group Home, the ARC of Warren County facility and Alternatives Homes 2005- Alpha

One element of the Growth Share Obligation not addressed in Table IV-2 is the family rental requirement. The Borough must provide two (2) family rental units per COAH's Substantive Rules. While a total of fourteen (14) rental units are provided by way of the three group homes that currently exist within the Borough, these rental units do not qualify as family rentals, as they are not available to the general population. The Borough is formally requesting a waiver from 5:97-3.4(b), as constructing or otherwise funding the creation of two (2) family rental units would be an unnecessary financial and practical hardship for the Borough.

The Borough feels strongly that it meets the intent, if not the letter, of the Council's rules regarding family rental housing. It should be noted that much of the family rental housing offered within Alpha is available at rents affordable even to low income families. A brief analysis undertaken using COAH's rent calculator shows that units offered at Evergreen Village Apartments are affordable to those making less than 50% of the region's median income. (See Appendix). The fact of the matter is that the prevailing rates of the rental market in this part of Warren County have and will continue to be in line with maximum rents permitted by COAH.

ANALYSIS OF SITES ADDRESSING THE PRIOR ROUND OBLIGATION

The Borough's Fair Share Plan includes one inclusionary development site aimed at addressing the Prior Round Obligation that has not yet been constructed. The project is known as the Grande @ Parkview Estates and is proposed for construction on Block 96, Lot 5. As the project does not require water and sewer capacity beyond what was already guaranteed through the approval process, a Highlands Consistency Review Report is not required.

It should be noted that the Grande ⓐ Parkview Estates has obtained all local approvals required for construction as well as all required outside agency approvals. The site has access to public water and public sewer infrastructure and is located in Planning Area 1, one of the preferred locations for affordable housing. D R Horton, the developer, has already filed the final subdivision map and the lots legally exist as of the date of this plan.

IMPLEMENTATION SCHEDULE

With the exception of the Grande @ Parkview Estates inclusionary project, all other mechanisms utilized as credits towards the Borough's Fair Share Obligation have been constructed and are occupied. As to the Grande @ Parkview Estates, it is unclear when the developer will commence construction. The project has received all local and outside agency approvals necessary and the final subdivision maps have been filed with the Warren County Clerk. The building lots legally exist as of the date of this plan. Without confirmation from the developer, DR Horton, the estimated completion date is 2014.

V. APPENDIX

	Forenen of Akma Housing Element and Fair Share Plan
Illustrative Pricing	
	~

มีในรถสถึงชา 2009

Low and Moderate Income Rents for New Construction and/or Reconstruction

Region 2 Essex - Morris - Union - Warren

Median Income 1.5 person\$65,636Median Income 3 person\$78,763Median Income 4.5 person\$91,015

Low Income (30% Median)

Size	Gross Rent	Utility Allowance*	Net Rents
1 bedroom	\$492	\$100	\$392
2 bedroom	\$591	\$ 125	\$466
3 bedroom	\$683	\$1 5 1	\$532

Low Income (35% Median)

Size	Gross Rent	Utility Allowance*	Net Rents
1 bedroom	\$574	\$100	\$474
2 bedroom	\$689	\$ 125	\$564
3 bedroom	\$796	\$ 15 1	\$645

Low Income (46% Median)

Size	Gross Rent	Litility Allowance*	Net Rents
1 bedroom	\$755	\$100	\$ 655
2 bedroom	\$906	\$12 5	\$781
3 bedroom	\$1,047	\$ 15 1	\$896

Moderate Income (60% Median)

Size	Gross Rent	Utility Allowance*	Net Rents
1 bedroom	\$985	\$100	\$885
2 bedroom	\$1,181	\$125	\$1,056
3 bedroom	\$1,365	\$151	\$1,214

At least one rent shall be set for low-income units by bedroom size and at least one rent shall be set for moderate-income units by bedroom size. However, the rents mist average no more than 52 percent of median income. At least 10 percent of all low- and moderate-income units shall be affordable to households earning no more than 35 percent of median income.

NOTE: One bedroom housing is affordable to a 1.5 person household. Two bedroom housing is affordable to a 3 person household.

Three bedroom housing is affordable to a 4.5 person household

"illustrative Only - Use the HUD Utility Allowances for the appropriate unit type

Illustrative* 2009

Low and Moderate Income Sales Prices for New Construction

Region 2 Essex - Morris - Union - Warren

Median Income 1.5 person Median Income 3 person Median Income 4.5 person

\$65,636 \$78,763 \$91,015

Size	Very Low Income (30%)	Low Income (40%)	Max. Low (50%)	Average (55%)	Max. Moderate (70%)
1 bedroom	\$44,304	\$59,072	\$73 ₁ 840	\$81,224	\$103,376
2 bedroom	\$53,165	\$70,886	\$88,608	\$97,469	\$124,051
3 bedroom	\$61,435	\$81,913	\$102,391	\$112,631	\$143,348

NOTE: One bedroom housing is affordable to a 1.5 person household

Two bedroom housing is affordable to a 3 person household. Three bedroom housing is affordable to a 4,5 person household.

^{&#}x27;Illustrative Only: The prices will vary depending upon municipal tax rate, county equalization ratio, permanent interest rate and condominium association fee, if applicable.

		Peronon et Alpha Element and Fair Share Plan
 	Housing	Element and Fair Share Plan
144 - J.J.	L D	
Workb	ook B	

Workbook B: Summary of Growth Share Determination Using Municipal Projections

Municipality Name: Alpha Borough

(Note: Municipalities seeking a lower growth projection based on the lack of available land may not use Workbook B. Rather, these municipalities must use Workbook C.)

CLICK HERE to go to Workbook C

This workbook contains two separate worksheets to be used for determining the projected Municipal Growth Share Obligation. Worksheet A must be completed by all municipalities. Worksheet A is the tool that allows the user to enter COAH-generated Growth Projections included in Appendix F(2) of the revised Third Round Rules to determine the Growth Share Obligation after applying exclusions permitted by N.J.A.C. 5,97-2.4 Municipalities that accept the COAH-generated Growth projections need only use Worksheet A

Circk Here to complete Worksheet A

Municipalities anticipating that growth through 2018 is likely to exceed the growth through 2018 that has been projected by COAH should complete Worksheet A and Worksheet B. Worksheet A establishes a projected Growth Share Obligation based on COAH-generated growth projections against which the municipality determined Growth Share Obligation will be compared. Municipal alternative growth projections that exceed COAH projections would be used if the municipality anticipates growth higher than what COAH has projected and seeks to plan accordingly.

Click Here to complete Worksheet B

Summary Of Worksheet Comparison

COAH Projected Growth Share	COAH Projected Growth Share (From Worksheet A)	Municipally Projected Growth Share (From Worksheet B)
Residential Growth	101	122
Residential Exclusions	108	108
Net Residential Growth	-/	14
Residential Growth Share	በ ባብ	2 86
Non Residential Growth	205	179
Non-Residential Exclusions	0	0
Net Non- Residential Growth	205	179
Non-Residential Growth Share	12.81	1 1.1 7
Total Growth Share	13	14

The Municipal growth share projection exceeds the COAH projection. Please file Workbook B and use a Residential Growth share of 2.86 units plus a Non-residential growth share of 11.17 units for a total growth share obligation of 14 affordable units.

Worksheet B Growth Share Determination Using Municipal Projections Municipality Name: Alpha Borough

Actual Growth 01/01/04 to Present

Residential COs Issued 8

Qualified Residential Demolitions 0 Get Certification Form

Note To quality as an offsetting residential demolition, the unit must be the primary residence of the household for which the demolition permit has been issued, it had to be occupied by that owner for at least one year prior to the issuance of the demolition permit demolition, it has to continue to be occupied by that household after the re-build and there can be no change in use associated with the property. (See N.J.A.C. 5:97-2.5(a)1 v.) A Cortification Form must be completed and submitted for each qualifying demolition.

Non-residential CO's by Use Group	Square Feet Square Fe - Added Demolition (COs Permits Issued) Issued)	
В	19,637	2.8 54.98
M	5,992	1.7 10.19
} -	44,810	1.2 53,77
S	ジメリス語歌→ 59,780°	10 5978
н	The state of the s	1.6 0.00
A1		16 000
A2	(* * * * * * * * * * * * * * * * * * *	32 000
V3		16 000
Λ4	The Control of the Co	3 4 0 00
A5		26 000
E	Process of the second of the s	0.00
i	The second of th	26 000
R1	Company of the second	1.7 0 00
Total	ోస్స్ట్ ్ట్లా 130,219	0 178.72

Projected Growth through 12/31/18 not included in actual above

Pending Residential Approvals

Known Residential Development Applications

Additional Projected Residential Growth through 2018

6

Pending, Known and Anticipated Non-Residential Growth by Use Group	Proje	are Feet - Square Feet ected to - Projected to be built - Demolished	Jobs/1,000 SF	Total Jobs
В		0 0	28	0.00
M	a a superior		17	0.00
F	The second secon		12	0.00
S	Top Topped (1)	Ő.	1.0	0.00
Ħ	A CONTRACTOR OF THE PROPERTY O		1.6	0.00
ΔI	 1、19 mm y 1 (資金)(2000年度)(2000年 2011 000 000 000 000 000 000 000 000 00		1.6	0.00
A2	e mark Stanfard SSF (1) and the contract of		3.2	0.00
A3	Grante Land		16	0.00
E		1	nσ	0.00

Residential	Non- Residential
122	179
A. Please click here to	<u>do so before</u>
16	7. 7.47
1	
0	
o	The second secon
0	-
0	
91	
7	<u> </u>
0	o
	122 If you have not yet comp A. Please click here to continuing with Worksheet 16 1 0 0 0 91

26

1.7

0

1/9

11.17

Affordable

Units

00.0

0.00

0

1

R1

Total

Net Growth Projection

Jobs by 16

Projected Growth Share

Divide Residential Growth by 5 and

Total Projected Growth Share Obligation 14.03 Affordable Units

14

2.86

Affordable

Units

Click Here to return to Workbook 8 Summary sheet

Worksheet A: Growth Share Determination Using Published Data

(From Appendix F(2), Allocating Growth To Municipalities)

COAH Growth Projections Must be used in all submissions

Municipality Name:

Alpha Borough

Enter the COAH generated growth projections form Appendix F(2) found at the back of N.J.A.C. 5 97-1 et seq. on Line 1 of this worksheet. Use the Tah at the bottom of this page or the links within the page to taggle to the exclusions portion of this worksheet. After entering all relevant exclusions, taggle back to this page to view the growth share obligation that has been calculated based on COAH's growth projections.

		Residential	Non- Residential
1	Enter Growth Projections From Appendix F(2)*	10 1	205
2	Subtract the following Residential Exclusions pursuant to 5:97-2.4(a) from "Exclusions" tab	Click Here to enter Prior R	<u>ณุภศ Exclusions</u>
	COs (or prior round affordable units built or projected to be built post 1/1/(1/4 inclusionary Development	16	
		' '	·
	Supportive/Special Needs Accessory Apartments	i	•
	Monicipally Sponsined	Ŭ	
	or 100% Affordable	0	
	Assisted Living	0	<u> </u>
	Other	o	
	Market Units in Prior Round Inclusionary development built post 1/1/04	91 	
	Subtract the following Non-Residential	T-5:	-)
	Exclusions Pursuant to 5.97-2 4(b)		
	Affordable units Associated Jobs	0	0
3	Net Growth Projection	-7	205
4	Projected Growth Share (Conversion to Affordable Units Divide HH by 5 and Jobs by 16)	e.oo Affordable Units	12.81 Affordable Units

Total Projected Growth Share Obligation

5

13 Affordable Unds

Click Here to return to Workbook B Summery

^{*} Use Appendix F(2), Figure A.1, Housing Units by Municipality for Residential growth and Appendix F(2), Figure A.2, Employment by Municipality for Non-residential growth.

Affordable and Market-Rate Units Excluded from Growth

Alpha Borough Municipality Name: Prior Round Affordable Units NOT included in Inclusionary Developments Built post 1/1/04

Issued and/or Projected

Development Type

Number of COs

Accessory Apartments Municipally Sponsored and 100% Affordable Supportive/Special Needs Housing

Total Assisted Living Other

Market and Affordable Units in Prior Round Inclusionary Development

Built post 1/1/94
N.J.A.C. 5;97-2.4(a)
(Enter Y for res in Rental column if rental units resulted from N.J.A.C. 5:93-5,15(c)5 Incentives)

Constant or and Manual	Rental?	Total	Market	Affordable	Market Affordable Market Units	
and building of a control of a	N:X	Units	Units	Units	Excluded	
Grande@Parkview	>	108	92	18	91	
	-	0			0	
		0			0	
	,	0			0	
		0			0	
-	Total	108	35	16	91	

Jobs and Affordable Units Built as a result of post 1/1/04 Non-Residential Development N.J.A.C. 5:97-2.4(b)

When finished, click here to return to Worksheet A

WARREN

IV HOUSING PROGRAMS

Report Period:

Chro

13	creditworthy	(y/a)												
	стеф	_				 		_						Ц
12	affordability control removed	(y/n)	Z	Z	Ϋ́									
11	length of affordability controls	(years)	66	66	66									
10	effective date of affordability controls	(mm/dd/yy)	09/20:99	08/03/00	09/07/00									
6	was unit below code and raised to code?	(v/n)	Y	Y	٨							 		
œ	major system(s) repaired	(use code)	1-4-B	1.2-3-4-6	2-3-4-8									
7	funds recaptured	(S)			\$19,635.00									
9	development fees expended	(Y)												
S	funds expended on hard posts	3	\$16,291.00	\$32,000.00	00'883'618									
44	final inspection date	(mm detyy)	08/12/99	03/04/01	11/26/03									

STION PROGRAM
Report Period: 91/01/96 through 12/31/06

			_							_					_	_
13	areditworthy	(y/n)														
12	affordability control rectioned	(y'n)			<u> </u>											
11	length of affordsbury centrols	(vears)														
21	effective cate of affordab.hty controls	(mm/dd/yy)		•												
6	was unit below code and raised to code?	(y/n)							•							
90	major systent(s) repared	(ase code)														
7	Funds recaptured	(۶)										-				
ij.	des elopatiens feas expended	(S)														
5	funds development band costs	(3)									_	 				
4	final Inspection date	mm'dd'yy)														

Forough of Aibin Housing Element and Fair Share Plan
Supportive and Special Needs Housing Surveys

Section 10; Af	firmative Marketing Strategy (check all that apply):	
☐ Affire	DMHS/DHSS waiting list native Marketing Plan approved by the Council's tive Director	
CERTIFICAT	TIONS	
I certify that th	e information provided is true and correct to the best of my know	tedge and helicf.
Certified by:	JEAN D. PALMER Project Administrator	<u>5/14/2010</u> Date
Certified by:	Municipal Housing Liaison	Date

Council on Affordable Housing (COAH) Supportive and Special Needs Housing Survey

Municipality Alpha Borough County, Warren

Sponsor Alternatives, Inc.

Developer Alternatives Homes 2005, Inc.

Block: 1 Lot 1 Street Address 1507 West Boulevard

Pacifity Name: Alternatives Homes 2005 - Alpha

COAH Feventer 2008

Section I. Type of Facility	Section 2 Sources and amount of funding committed
Licensed Group Home	to the project :
☐ Transitional facility for the homeless (not eligible	11 Capital Application Funding Unit S
for COAH credit after June 2, 2008)	11 HMFA Special Needs Housing Trust Fund 5
 Residential health care tacility (licensed by NJ 	If Balanced Housing – Amount S_ EBFUD — Amount S458,288.08 Program Section 811
Dept. of Community Affairs or DUSS)	(1 Federal Home Lean Bank Amount 5
Permanent supportive housing	☐ Parmers Home Administration - Amount \$
 Supportive shared housing 	☐ Development fees Amougt \$ ☐ Back financing - Amougt 5
□ Other - Please Specify	
	2 For proposed projects, please submit a pro forma
)	fi Municipal resolution to commit funding, if
	applicable
	O Award letter/financing commitment (proposed new construction projects only)
Section 3: For all facilities other than permanent supportive	Section 4: For permanent supportive housing
housing:	
Total # of bodrooms reserved for	Total # of tunts 3, including.
Very low-income charts/households	a of very low-income units
Low-income clients/households	# of low-income units 2
Maderate-income chents/households Market-income chents/households	# of market-income units # of market-income units
Market meanic chans anniames	WO HORSE LINES
Section 5:	Section 6
Langth of Controls <u>40</u> years	☑ CO Deze: 03/28/08
Effective Date of Centrols: 06/19/2008	For beensed facilities, indicate beensing agency
Expiration Date of Controls 02/19/2049	Tidoo Commis Lidees □doa Sixo-
Average Leagth of Stay; months (transitional facilities only)	□ couser
A-Colors Conf.)	Initial License Date/_/
	Current License Date/_ /
Section 7:	
Has the project received project-based cental assistance?	Yes No; Longth of commitment 5 years
Other operating subsidy sources	
Is the rubaidy amenyable? X Yes No	
Section 8: The following verification is attached	
☐ Copy of deed restriction or mortgage and/or mortgage FHA, FHLR, UNAC dood restriction, etc.) ☐ Copy of Capital Application Funding Unit (CAFU) deed restriction required)	o onto with deed restriction (30-year minimum, HUD), or DHS Capital Application Letter (20 year minimum, 1927)
Section 9:	
Residents 18 yrs or older? 🗵 YesNo	Age-resincted?Yes ⊠No
Population Served (describe): Low-income individuals with	
a developmental disability	Accessible (in accordance with NI Barrier Prec Subcode)? Yes No

O A	DD/DMIS/DIJSS waiting list diffirmative Marketing Plan approved by the Council's executive Director	
CERTIFI	CATIONS	
I certafy th	at the information provided is true and correct to the	ic best of my knowledge and belief
Certified b	y. Project Administrator	<u>04/19/2010</u> Date
Certified b	Municipal Housing Lauson	Date

Section 10: Affirmative Marketing Strategy (check all that apply):

COAH December 2008

	BUILDING DEPARTMENT E OF CONTINUED OCCUPANCY
	- 01 OSTITUTED OCCUPANCE
1697-08	DATE ISSUED
CCO NUMBER	DATE ISSUED
	+ -
THIS WILL CERTIFY	THAT: AlterNATIONS INC.
	<u>.</u>
AT: 600 First AVENUE	E KARITAN K.) OPPEG
Address	, 0
ADDRESS OF PROPERTY RE	QUIRING CERTIFICATE:
1507 WEST 1	31vd apt. no
BLOCK	CLOT
HAS COMPLIED WITH THE	"ALPHA CODE", CHAPTER 124 ARTICLE V
	HEREBY AWARDED A CERTIFICATE OF
CONTINUED OCCUPANCY.	
FOR APARTMENT NUMBER	FLOOR
THIS CERTIFICATE IS FOR	NEW OWNER ON
\mathbf{C}^{-1}	renant of Owner Name
FOR USE AS Jibgle	tamily Have ON
~	Ani R N. Id.
CERTIFICATION OF	ALPHA HOUSING INSPECTOR
SMOKE DETECTOR & CARBON N	MONOXIDE ()
ALARM COMPLIANCE P N.J.A.C. 5:70-4.19	EK V
4 Fire Esting vishing	NOTE
Cantification	
	HANGE AFTER DATE LISTED ON THIS
	ILL, REQUIRE A NEW CERTIFICATE AND ALL
REQUIRED FEES AND INSPI DEPARTMENT.	FCTIONS FROM THE ALPHA BUILDING
DEPARTMENT.	Prid 75" #=
	11. U - 74.

ロアロレ しんしんしょく

Capital Advance Program Instructions for the Preparation of Mortgage, Deed of Trust,

U.S. Department of Housing and Urban Development Office of Housing Federal Housing Commissioner

OMB Approval No 2502-0470 (exp. 11/30/2006)

Alternativos Homes 2005 Project No.: 031-HD147

or Security Deed & ASSIGNMENT OF RENTS

Under Section 202 of the Housing Act of 1959 or Section 811 of the National Affordable Housing Act

Public reporting burden for this collection of information is estimated to average 6 hours per response, including the time for reviewing instructions, searching existing data sources, gathering and maintaining the data needed, and completing and reviewing the collection of information. Send comments regarding this burden estimate or any other aspect of this collection of information, including suggestions for reducing this burden, to the Reports Management Officer, Paperwork Reduction Project (2502-0470), Office of Information Technology, U.S. Dapartment of Housing and Urban Development, Washington, D.C. 20410-3600. This agency may not collect this information, and you are not required to complete this form, unless it displays a currently valid OMB control number. Do not send this form to the above address.

This information collection is necessary to ensure that viable projects are developed. It is important to obtain information from applicants to assist HUD in determining If nonprofit organizations initially funded combinue to have the financial and administrative capacity needed to develop a project and that the project design meets the needs of the residents. The Department will use this information to determine if the projects meet statutory requirements, ensuring the continued marketability of the projects. This information is required in order to obtain benefits. This information is considered non-sensitive and no assurance of confidentiality is provided

Use the current FHA corporate mortgage, dead of knet, or security deed form applicable to the jurisdiction in which the mortgage premises are located to prepare the Section 202 or Section 811 mortgage, deed of trust or security deed.

Appropriate modifications will be needed to show that the Secretary of Housing and Urban Development is making a capital advance rather than insuring a loan and to delete all references to mortgage insurance. A sample form is shown below and on the following pages showing these changes and others (note especially paragraphs 10, 19 and 20) pertinent to the special features of the Section 202 or Section 511 program.

Sample Mortgage Form:					
This indenture, made this	19th	day of June	, 20 08 , betwee	en Alternatives E	iomea
2005, Inc., 600 First					
organized and existing under the	laws of <u>the</u> Sta	ate of New Jerse	y		4 corporation
and the United States of America	acting by and thro	ugh the Secretary of Ho	using and Urban Develop	ment, hereinafter referred	i to as Morigagee.
Witnesseth: That whereas the Eight Emdred Eighty Nine I	SCUSANA Three Bu	ndred and 00/10 Dolla	ars (\$ 889,300.00), evidenced by its	s note of even date
herewith, said principal being pay secured hereby by a certificate the and all extensions thereof, however	ercon. Said note an				
Now, Therefore, the said Mortgag and agreements herein contained following-described real estate si	, does by these pr	resents Couvey, Mortg	age, and Warrant unto	the Mortgagee, successor	es or assigns, the
293 Grove Street, Bric	igewater, New	Jarsey 08807 a	nd Borough of Alp	the commonly know	T. B.A
1507 West Boulevard, A	_				•
, in the County of Samerset	and Warran	, and the State of 1	New Jermay	, to wit.	
as many fully describe	od in Schodul	le & attached he	teto and made a r	hart havens	

Together with all and singular the tenements, hereditaments and appurtenances thereunto belonging, and the rents, issues, and profits thereof; and all apparatus and fixtures of every kind in, or that may be placed in, any building now or hereafter standing on said land, and also all the estate, right, title, and interest of the said Mortgagor in and to said premises; including but not limited to all gas and electric fixtures; all radiators, heaters, furnaces, heating equipment, steam and hot-water boilers, stoves and ranges; all elevators and motors; all bathtubs, sinks, water closets, basins, pipes, faucats, and other plumbing fixtures; all mantels and cabinets; all refrigerating plants and refrigerators, whether mechanical or otherwise; all cooking apparatus; all furniture, shades, awnings, blinds, and other furnishings, all of which apparatus, fixtures, and equipment, whether affixed to the realty or not, shall be considered real estate for the purposes bereof, and including all formshings now or hereafter attached to or used in and about the building or buildings now erected or hereafter to be erected on the lands herein described which are necessary to the complete and comfortable use and occupancy of such building or buildings for the purposes for which they were or are to be erected, and all renewals or replacements thereof or articles in substitution therefor; together with all building materials and complicat now or hereafter delivered to said premises and intended to be installed sherein;

To Bave And To Hold the above-described premises, with the appurtenances and fixtures, unto the said Mortgagee, successors and assigns, forever, for the purposes and uses herein set forth.

And Said Mortgager covenants and agrees:

- 1. That it will pay the Mortgage Note at the times and in the manner provided therein;
- That it will not permit or suffer the use of any of the property for any purpose other than the use for which the same was intended at the time this Mortgage was executed;
- That the Regulatory Agreement, executed by the Mortgagor and the Secretary of Housing and Urban Development, which is being recorded simultaneously herewith, is incorporated to and made a part of this Mortgage. Upon default under the Regulatory Agreement, the Mortgagee, at his/her option, may declare the whole indebtedness secured to be due and payable;
- 4. That all rents, profits and income from the property covered by this Mortgage are hereby assigned to the Mortgagee for the purpose of

Previous varcions obsolete



Page 1 ol 4

form HUD-90165-CA (01/2003) of Handbooks 4571,4 & 4571.5

- discharging the debt hereby secured. Fermission is hereby given to Mortgagor so long as no default exists hereunder, to collect such routs, profits and income for use in accordance with the provisions of the Regulatory Agreement;
- That upon default hereunder Mortgagee shell be entitled to the
 appointment of a receiver by any court having jurisdiction, without
 notice, to take possession and protect the property described herein
 and operate same and collect the rents, profits and income therefrom;
- 6. That at the option of the Mongagor the principal balance secured hereby may be adjusted on terms acceptable to the Mortgages if partial prepayment results from an award in condemnation in accordance with provisions of paragraph 8 herein, or from an insurance payment made in accordance with provisions of paragraph 7 herein, where there is a resulting loss of project income;
- 7 That the Mortgagor will keep the improvements now existing or hereafter erected on the mortgaged property insured against loss by fire and such other hazards, casualties, and contingencies, as may be stepulated by the Mortgagee, and all such insurance shall be evidenced by standard Fire and Extended Coverage Insurance policy or policies, in amounts not less than necessary to comply with the applicable Coinsurance Clause percentage, but in no event shall the amounts of coverage be less than eighty per centrum (80%) of the insurable values or not less than the principal sum of the Mortgage, whichever is the lesser, and in default thereof the Mortgagee shall have the right to effect insurance. Such policies shall be endorted with standard Mortgagee Clause with loss psyable to the Mortgagee, as interest may appear, and shall be deposited with the Mortgagee;

That if the premises covered hereby, or any part thereof shall be damaged by fire or other hazard against which insurance is held as hereinabove provided, the amounts paid by any insurance company, to the extent of the principal sum remaining, shall be paid to the Mortgagee, and, at his/her option, may be applied to the debt or released for the repairing or rebuilding of the premises;

- 8. That all awards of damages in connection with any condemnation for public use or injury to any of said property are hereby assigned and shall be paid to Mortgages, and Mortgages is hereby authorized, in the name of Mortgagor, to execute and deliver valid acquittance thereof and to appeal from any such award.
- 9 That it is lawfully seized and pussessed of said real estate in fee simple and has good right to convey same;
- To keep said premises in good repair, and not to do, or pennut to be done, upon said premises, anything that may impair the value thereof, or of the accuraty intended to be effected by virtue of this instrument; that it will not make any structural alterations to the building without the written consent of the Mortgagee; to pay to the Mortgagee, or deposit in an escrow account acceptable to the Mortgagee, as hereinafter provided, until the final meturity date, a sum sufficient to pay all taxes and special assessments that heretofore or hereafter may be lawfully levied, assessed or imposed by any taxing body upon the said land, or upon the Mortgager or Mortgagee on account of the ownership thereof to the extent that provision has not been made by the Mortgagor for the payment of such taxes and special assessments as hereinafter provided in subparagraph 17.
- 11. In case of the refusal or neglect of the Mortgagor to make such payments, or to satisfy any prior hen or encumbrances, or to keep said premises in good repair, the Mortgagee may pay such taxes, assessments, and insurance premiums, when due, and may make such repairs to the properly herein mortgaged as in the Mortgagee's discretion he/she may deem nevessary for the proper preservation thereof, and any moneys so paid or expended shall become so much

- additional indebtedness, secured by this Mortgage, to be paid out of the proceeds of the sale of the mortgaged premises, if not otherwise paid by the Mortgagor, and shall bear interest at the rate to be specified by the Mortgagee from the date of advance until paid, and shall be due and payable on demand:
- 12. It is expressly provided, however (all other provisions of this Merigage to the contrary notwithstanding), that the Mortgagee shall not be required nor shall he/she have the right to pay, discharge, or remove any tax, assessment, or tax lien upon or against the premises described herein or any part thereof or the improvements situated thereon, so long as the Mortgagor shall, in good (aith, contest the same or the validity thereof by appropriate legal proceedings brought in a court of competent jurisdiction, which shall operate to prevent the collection of the tax, assessments, or lien so contested and the sake or forfeiture of the said premises or any part thereof to satisfy the same, but in the event of a tax contest, the Mortgagor shall deposit with the Mortgagee an amount estimated by the Mortgagee sufficient to satisfy all taxes, penalties, interest, and costs which may reasonably accrue during such contest;
- 13. That it will not voluntarily create or permit to be created against the property subject to this Mortgage any lien or liens inferior or superior to the tien of this Mortgage and further that it will keep and maintain the same free from the claim of all persons supplying labor or materials which will enter into the construction of any all buildings now being created or to be effected on said premises;
- 4 That the improvements about to be made upon the premises above described and all plans and specifications comply with all municipal ordinances and regulations made or promulgated by lawful authority, and that the same will upon completion comply with all such municipal ordinances and regulations and with the flues of applicable fire rating or inspection organization, bureau, association, or office, in the event the Mortgagor shall at any time fail to comply with such rules, regulations, and ordinances which are now or may hereafter become applicable to the premises above described, after due notice and demand by the Mortgagee, thereupon the principal sum and all arrears of interest and other charges provided for herein, shall at the option of the Mortgagee become due and payable;
- 15. The Mortgagor covenants and agrees that so long as this Mortgage and the said note secured hereby are outstanding, it will not execute or file for record any instrument which imposes a restriction upon the sale or occupancy of the martgaged property on the basis of race, color, national origin, ten, familial status, handicap, age, or creed, unless permitted by the Housing Act of 1959 or the National Affordable Housing Act and the HUD regulations promulgated thereunder.
- 16 That the funds to be advanced herein are to be used in the construction of certain improvements on the lands herein desembed, in accombance with a Capital Advance Agreement between the Mortgagor and

Mortgages dated March 16 , 20 08 which Capital Advance Agreement (except such part or parts thereof as may be inconsistent therewith) is incorporated herein by reference to the same extent and effect as if fully set forth and made a part of this Mortgage; and if the construction of the improvements to be made pursuant to said Capital Advance Agreement shall not be carried on with reasonable diligence, or shall be discontinued at any time for any reason other than strikes or lock-outs, the Mortgages, after due notice to the Mortgager or any subsequent owner, is hereby invested with full and complete matherity to enter upon send premises, employ watchmen to protect

- such improvements from depredation or injury and to preserve and protect the personal property therein, and to continue any and all outstanding contracts for the crection and completion of said buildings, to make and enter into any contracts and obligations wherever necessary, either in his/her own name or in the name of the Mortgagor, and to pay and discharge all debts, obligations, and liabilities incurred thereby. All such sums so advanced by the Mortgagee (exclusive of portions of the principa) of the indebtedness secured thereby) shall be additionally secured by this Mortgage and shall be due and payable on domand with interest at the rate to be specified by the Mortgagee. The principal sum and other charges provided for herem shall, at the option of the Mortgages or holder of this Mortgage and the note securing the same, become due and payable on the failure of the Morigagor to keep and perform any of the covenants, conditions, and agreements of said Capital Advance Agreement. This covenant shall be terminated upon completion of the improvements to the satisfaction of the Mortgagee and the making of the final payment as provided in said Capital Advance Agreement
- 17. The Mortgagor, will pay to the Mortgagee as required, until the final maturity date, a sum equal to the ground rents, if any, and the taxes and special assessments next due on the premises covered by the Mortgage, plus the premiums that will next become due and payable on policies of fire and other property insurance covering the premises covered hereby, plus water rates, taxes, and assessments next due on the premises covered hereby (all as estimated by the Mortgagee) less all sums already paid therefor divided by the number of months to clapse before one (1) month prior to the date when such ground rents, premiums, water rates, texes and special assessments shall become due
- 18. Any excess funds accumulated under the preceding paragraph remaining after payment of the items therein mentioned shall be credited to subsequent payments of the same nature required thereunder; but if any such item shall exceed the estimate therefor the Mortgagor shall without demand forthwith make good the deficiency. Pailure to do so before the due date of such item shall be a default hereunder. If the property is sold under foreclosure or is otherwise acquired by the Mortgagee after default, any remaining balance of the accumulations under the preceding paragraph shall be credited to the principal of the Mortgage as of the date of commencement of foreclosure proceedings or as of the date the property is otherwise acquired; and
- That the Mortgagee shall have the right to inspect the mortgaged premises at any reasonable time.
- 20. That so long as the Mortgage and Note secured hereby are obtaineding, it will not (e) rent dwelling accommodations in the mostgaged premises in excess of the rates approved by the Mortgages or for periods of less than one month; (b) rent the premises as an entirery, (c) rent the premises or any part thereof to any persons for the purpose of subleasing; (d) rent the premises or permit its use for hotel or transient purposes; (e) require of any tenant as a condition of occupancy life-lesse contracts, feer or other payments over and above those for rents, utilities, and collateral services.
- 21 In The Event of default in making any payment provided for herein or in the note secured hereby for a period of thirty (30) days after the due date thereof, or in case of a breach of any other covenant herein stipulated, then the whole of said principal sum shall, at the election of the Mortgagee, without notice, become immediately due and payable, in which event the Mortgagee shall have the right immediately to forcelose this Mortgage.

- 22 And In Case Of Foreclosure of this Mortgage by said Mortgagee in any court of law or equity, a reasonable sum shall be allowed for the solicitor's fees of the complainant, not to exceed in any case five percentum (5%) of the amount of the principal indebtedness found to be due, and the stenographer's fees of the complainant in such proceeding, and costs of minutes of foreclosure, master's fees, and all other costs of suit, and also for all outlays of documentary evidence and the cost of a complete abstract of title for the purpose of such foreclosure; and in case of any other suit, or legal proceeding, instituted by the Mortgagee to enforce the provisions of this Mortgage or in case of any suit or legal proceeding wherein the Mortgagee shall be made a party thereto by reason of this Mortgage, its costs and expenses, and the reasonable fees and charges of the attorneys or solicitors of the Mortgagee, so made parties, for services in such suit or proceedings, shall be further lien and charge upon said premises under this Mortgage, and all such expenses shall become so much additional indebtedness secured hereby and be allowed in any decree foreclosing this Mortgage;
- 23. And There Shall Be Included in any decree foreclosing this Mortgage and be paid out of the proceeds of any sale made in pursuance of any such decree: (1) All the costs of such suit or suits, advertising, sale, and conveyance, including attorney's, solicitors', and stenographers' fees, outlays for documentary evidence and cost of said abstract and examination of title; (2) All the moneys advanced by the Mortgagee, if any, for any purpose authorized in the mortgage, with interest on such advances at the rate specified by the Mortgagee, from the time such advances are made; (3) All the accrued interest remaining unpaid on the indebtedness hereby secured; (4) All the said principal sum. The over-plus of the proceeds of sale, if any, shall then be paid as the court may direct;
- 24. A Reconveyance of said premises shall be made by the Mortgager to the Mortgagor on full payment of the indebtedness aforesaid, the performance of the covenants and agreements herein made the Mortgagor, and the payment of the sums owed under the terms of the said note.
- 25 It is Expressly Agreed that no extension of the time for payment of the debt hereby secured given by the Mortgagee to any successor in interest of the Mortgagor shall operate to release, in any manaer, the original liability of the Mortgagor;
- 26. The Mortgagor hereby waives any and all rights of redemption from sale under any order or decree of foreclosure of this Mortgage on its own behalf and on behalf of each and every person except decree or judgment creditors of the Mortgagor acquiring any interest in or title to the premises subsequent to the date of this Mortgage;
- 27. The Covenants Herein Contained shall bind, and the benefits and advantages shall inure to, the successors and assigns of the respective parties hereto. Wherever used, the singular number shall be plural, the plural the singular, and the use of any gender shall be applicable to all genders.

Project No.: D31-M0147

LEGAL DESCRIPTION

Site I (Lot No. 4, Block 201, Township of Bridgewater, County of Somerset):

ALL that certain tract, lot and parcel of land lying and being in the Township of Bridgewater, County of Somerset and State of New Jersey, being more particularly described as follows:

BEGINNING at a point on the Westerly line of Grove Street (66' wide) said point being described along 2 courses from the intersection of the Westerly line of Grove Street (40' ± wide) and the Northerly line of Young Street (50' wide)

- thence (A) Northerly along the Westerly line of Grove Street, two hundred seventy three and forty three hundredths (273 43') feet to a point on the municipal boundary of the Borough of Somerville and the Township of Bridgewater;
- thence (B) Westerly along the municipal boundary twelve and forty five hundredths (12.45') feet to the point of BEGINNING;
- thence (1) North seventy five degrees fifty five minutes eighteen seconds West (N 75° 55' 18" W) a distance of one hundred fifty and eighteen hundredths (150.18') feet to a point;
- thence (2) North twenty one degrees forty six minutes thirty seconds East (N 21" 46' 30" E) a distance of lifty and forty eight hundredths (50.48') feet to a monument;
- thence (3) South seventy five degrees fifty five minutes eighteen seconds East (S 75° 55' 18" E) a distance of forty and ninety five hundredths (40.95') feet to a point;
- thence (4) North fourteen degrees four minutes forty two seconds East (N 14" 04' 42" E) a distance of twenty five (25.0") feet to a point;
- thence (5) South seventy five degrees fifty five minutes eighteen seconds East (\$ 75° 55′ 18″ E) a distance of one hundred ten (110.0′) feet to a point on the Westerly line of Grove Street;
- thence (6) Southerly along the Westerly line of Grove Street along a curve to the right having a radius of two hundred five and nine hundredths (205,09') feet an arc distance of five and fifty eight hundredths (5.58') feet to a point;
- thence (7) Continuing along the Westerly line of Grove Street South twenty one degrees fourteen minutes West (S 21° 14' W) a distance of seventy and twelve hundredths (70.12') feet to the place of BEGINNING.

The above description was prepared in accordance with a survey performed on February 15, 2008, and prepared and dated February 27, 2008, by Decker & Coriell Inc., Professional Land Surveyors and Planners.

Note for Information Only:

Also known as Lot No. 4 in Block 201 on the Tax Map of the Township of Bridgewater; being commonly known as 293 Grave Street, Bridgewater, New Jersey 08607.

SCHEDULE A

LEGAL DESCRIPTION Continued

Site II (Lot No. 1, Block 1, Borough of Alpha, County of Warren);

ALL that certain tract, lot and parcel of land lying and being in the Borough of Alpha, County of Warren and State of New Jersey.

BEING known and designated as Lots 661, 662 and part of 663 as shown on a certain map entitled "Alpha Side, Borough of Alpha N.J.", said map being duly filed in the Warren County Clerk's Office on May 26, 1964 as Filed Map No. 57.

BEING more particularly described as follows:

BEGINNING at the intersection of the Westerly line of Boulevard West (60' wide) and the Southerly line of Hobson Street (40' wide);

thence (1) Along the Southerly line of Hobson Street, South eight degrees five minutes West (S 88° 05 W) a distance of one hundred twenty six and ninety hundredths (126.90') feet to a point on the municipal boundary line of the Borough of Alpha and the Township of Pohatcong;

thence (2) Along sald municipal boundary line, South two degrees twenty five minutes East (S 2° 25 E) a distance of one hundred (100.0') feet to a point;

thence (3) North eighty eight degrees five minutes East (N 88" 05 E) a distance of one hundred twenty six and three hundredths (126.03') feet to a point on the westerly line of Boulevard West;

thence (4) Along the Westerly line of Boulevard West, North one degree fifty five minutes West (N 1° 55' W) a distance of one hundred (100.0') feet to the place of BEGINNING.

The above description was prepared in accordance with a survey performed on February 15, 2008, and prepared and dated February 27, 2008, by Decker & Coriell Inc., Professional Land Surveyors and Planners.

Note for information Only:

Also known as Lot No. 1 in Block 1 on the Tax Map of the Borough of Alpha; being commonly known as 1507 West Boulevard, Alpha, New Jersey 08865.

day and year first above written, pursuant to authority given by resolu	by us Secretary, Amerilis Duarte on the
of said corporation.	and only passed by the same services
[Corporate Seat]	
ву Л	Aftest c /a -t
Carolochus	Mess amarilis auarte
Carolyn Davis, Président	Amarilis Duarte, Secretary
Sinte of New Jersey	}
County of Basex)
4001)
)
	, a Notary Public, in and for said County, in the State aforesaid, do
	and Amarilie Duarte , personally known to me to
	as President and Secretary of Alternatives Homes
2005, Inc, subser	ibed to the foregoing instrument, appeared before me in person and severally
	aled with corporate seal, and delivered the said instrument as the free and
roluntary act of said corporation and as their own free and voluntary	
iven under my hand and notarial seed, this	day of ^{Jume} , 20 ⁰⁹
	, day of
Seal)	My commission expires
Scal)	
Robert J. Romano, Jr.	My commission expires
Scal)	My commission expires
Robert J. Romano, Jr. An Attorney at Law of the State of New Jers	My commission expires
Robert J. Romano, Jr. An Attorney at Law of the State of New Jers and A ROMANO 15 ESSEX RD	My commission expires
Robert J. Romano, Jr. An Attorney at Law of the State of New Jers	My commission expires
Robert J. Romano, Jr. An Attorney at Law of the State of New Jers ANDORA 4 ROMANO 15 ESSEX RD 575 466	My commission expires
Robert J. Romano, Jr. An Attorney at Law of the State of New Jers and A ROMANO 15 ESSEX RD 575 466	My commission expires
Robert J. Romano, Jr. An Attorney at Law of the State of New Jers ANDORA & ROMANO 15 ESSEX RD 575 466	My commission expires
Robert J. Romano, Jr. An Attorney at Law of the State of New Jers and A ROMANO 15 ESSEX RD 575 466	My commission expires
Robert J. Romano, Jr. An Attorney at Law of the State of New Jers and A ROMANO 15 ESSEX RD 575 466	My commission expires
Robert J. Romano, Jr. An Attorney at Law of the State of New Jers ANDORA & ROMANO 15 ESSEX RD 575 466	My commission expires
Robert J. Romano, Jr. An Attorney at Law of the State of New Jers ANDORA & ROMANO 15 ESSEX RD 575 466	My commission expires
Robert J. Romano, Jr. An Attorney at Law of the State of New Jers ANDORA & ROMANO 15 ESSEX RD 575 466	My commission expires
Robert J. Romano, Jr. An Attorney at Law of the State of New Jers and A ROMANO 15 ESSEX RD 575 466	My commission expires
Notary Public- Robert J. Romano, Jr. An Attorney at Law of the State of New Jers and a Romano 15 ESSEX RD 575 466 pagamus MJ 87582	My commission expires

an Development (RUD) is non 811 of the National A ton 202 of the Housing A use Contract is to provide path and other Items; Co a Date of Contract SEG ear. The ending date of colline Fiscal Year for the pid beginning with the effective date. If I (c) will be adjusted by the Annual Contract Cor	PRAC Contract No N139-Q051-003 Contract) is entered into between the and Alternatives Homes 2005, Inc. affordable Housing Act of 1990 of act of 1959. project rental assistance payments on tents and Scope of Contract EFFECTIVE DATE FOR EACH ach Inseal Year shall be September roject shall be the 12-month period cuive date of the Contract and endithe first Fiscal Year exceeds 12 mothe addition of the pro rata amount the addition of the pro rata amount	HUD Project No 031-HD147 The United States of America acting through the Department of the Cowner) pursuant to STAGE ON PG 3 21-30 (Insert March 31, June 30, September 30, or December 31, as in discipling on this date. However, the first Fiscal Year for the pling on the last day of the Fiscal Year which is not less than 12 contribs, the maximum total annual project rental assistance pay it applicable to the period of operation in excess of 12 months amount of the commitment for project rental assistance payments.
ing for Persons with Disabration habilitation al Assistance Contract (Con Development (RUD) in 811 of the National Aton 202 of the Housing Aton 202 of the Fiscal Year for the pid beginning with the effective date. If I (c) will be adjusted by the Annual Contract Coris Contract (see section 2.3)	PRAC Contract No N139-Q051-003 Contract) is entered into between the and Alternatives Homes 2005, Inc. affordable Housing Act of 1990 of act of 1959. project rental assistance payments and Scope of Contract EFFECTIVE DATE FOR EACH ach Inscal Year shall be September roject shall be the 12-month period ctive date of the Contract and endithe first Fiscal Year exceeds 12 methe addition of the pro rata amount monitonent. The maximum annual	HUD Project No 031-HD147 The United States of America acting through the Department of the (Owner) pursuant to con behalf of fitigible hamilies leasing decent, safe and sanitar to the safe of the partment of the condition of the safe and sanitar to the safe of the partment of the safe and sanitar to the safe of the partment of the safe and sanitar to the safe of the partment of the safe and sanitar to the safe of the partment of the partment of the project rental assistance paymand of the commitment for project rental assistance paymand.
habilitation al Assistance Contract (Contract (Contract (RUD))) and Bill of the National Attended to 202 of the Housing Attended to provide pate and other Items; Contract SEE eat. The ending date of contract SEE degraming with the effective date. If I (c) will be adjusted by the Annual Contract Cons Contract (see Section 2).	PRAC Contract No N139-Q051-003 Contract) is entered into between the and Alternatives Homes 2005, Inc. affordable Housing Act of 1990 of act of 1959. project rental assistance payments and Expression of 1959. project shall assistance payments and Expression of 1959. project shall be the 12-month period curve date of the Contract and endithe first Fiscal Year exceeds 12 month edition of the pro rata amount monitonent. The maximum annual	per United States of America acting through the Department of the United States of America acting through the Department of the (Owner) pursuant to the on behalf of fitigible Families leasing decent, safe and sanitaring the safe of fitigible Families leasing decent, safe and sanitaring the safe of the safe of the first Fiscal Year for the pling on the last day of the Fiscal Year which is not less than 12 months, the maximum total annual project rental assistance pay it applicable to the period of operation in excess of 12 months amount of the commitment for project rental assistance payming the safe of the period of operation in excess of the payment of the commitment for project rental assistance payments.
habilitation al Assistance Contract (Con Development (RUD) in 811 of the National Atton 202 of the Housing Atton 202 of the Flower Contract SEE eat. The ending date of contract The ending date of contract The Escal Year for the pid beginning with the effective date. If I (c) will be adjusted by the Annual Contract Cores Contract (see section 2.5)	Contract) is entered into between the and Alternatives Homes 2005, Inc. affordable Housing Act of 1990 of act of 1959. project rental assistance payments intents and Scope of Contract EFFECTIVE DATE FOR EACH ach Inseal Year shall be September roject shall be the 12-month period cuive date of the Contract and endithe first Fiscal Year exceeds 12 methe addition of the pro rata amount monitonient. The maximum annual	per United States of America acting through the Department of the United States of America acting through the Department of the (Owner) pursuant to the on behalf of fitigible Families leasing decent, safe and sanitaring the safe of fitigible Families leasing decent, safe and sanitaring the safe of the safe of the first Fiscal Year for the pling on the last day of the Fiscal Year which is not less than 12 months, the maximum total annual project rental assistance pay it applicable to the period of operation in excess of 12 months amount of the commitment for project rental assistance payming the safe of the period of operation in excess of the payment of the commitment for project rental assistance payments.
al Assistance Contract (Contract (Contract (RUD)) and Bill of the National Atton 202 of the Housing Atton and other Items; Contract SEE ear. The ending date of contract SEE the Fiscal Year for the pid beginning with the effective date. If I (c) will be adjusted by the Annual Contract Corts Contract (see section 2.)	Contract) is entered into between the and Alternatives Homes 2005, Inc. affordable Housing Act of 1990 of act of 1959. project rental assistance payments intents and Scope of Contract EFFECTIVE DATE FOR EACH ach Inseal Year shall be September roject shall be the 12-month period cuive date of the Contract and endithe first Fiscal Year exceeds 12 methe addition of the pro rata amount monitonient. The maximum annual	the United States of America acting through the Department of the United States of America acting through the Department of the Cowner) pursuant to the control of the English Paralless leasing decent, safe and sanitary the English of Etigable Families leasing decent, safe and sanitary that the English of
an Development (RUD): son 811 of the National A ton 202 of the Housing A us Contract is to provide p eath and other Items; Co a Date of Contract SES eat. The ending date of ce The Fiscal Year for the pi d beginning with the effective date. If i I(c) will be adjusted by the m Annual Contract Cor is Contract (see section 2.)	and Alternatives Homes 2005, Inc. affordable Housing Act of 1990 of act of 1959. The project rental assistance payments on tents and Scope of Contract AFFECTIVE DATE FOR EACH ach Inscal Year shall be September roject shall be the 12-month period ctive date of the Contract and endithe first Fiscal Year exceeds 12 mother addition of the pro rata amount romitment. The maximum annual	c. (Owner) pursuant to con behalf of fitigible Families leasing decent, safe and sanitar STAGE ON PG 3 conduction on this date. However, the first Fiscal Year for the pling on the last day of the Fiscal Year which is not less than 12 conths, the maximum total annual project rental assistance pay it applicable to the period of operation in excess of 12 months largount of the commitment for project rental assistance paym
rate and other Items; Co Pate of Contract SEE est. The ending date of co The Fiscal Year for the pi d beginning with the effective date. If i I(c) will be adjusted by the Em Annual Contract Cor is Contract (see section 2)	intents and Scope of Contract <u>EFFECTIVE DATH</u> FOR EACH, ach Inscal Year shall be <u>September</u> roject shall be the 12-month period cuve date of the Contract and endithe first Fiscal Year exceeds 12 mother addition of the pro rata amount momitment. The maximum annual	STAGE ON PG 3 et 30 (insert March 31, June 30, September 30, or December 31, as in discipling on this date. However, the first Fiscal Year for the plang on the last day of the Fiscal Year which is not less than 12 ionths, the maximum total annual project rental assistance pay it applicable to the period of operation in excess of 12 months amount of the commitment for project rental assistance payments.
Pate of Contract SEE ear. The ending date of calling the Fiscal Year for the production of the Fiscal Year for the production of the effective date. If the effective date is the effective date is the Annual Contract Cores Contract (see section 2).	EFFECTIVE DATE FOR EACH ach Piscal Year shall be September roject shall be the 12-month period cuve date of the Contract and endithe first Fiscal Year exceeds 12 mother addition of the pro rata amount monitonient. The maximum annual	et 30 (meet March 31, June 30, September 30, or December 31, as not deading on this date. However, the first Fiscal Year for the pling on the last day of the Fiscal Year which is not less than 12 tonths, the maximum total annual project rental assistance pay it applicable to the period of operation in excess of 12 months amount of the commitment for project rental assistance paym
ear. The ending date of colline Fiscal Year for the pid beginning with the effective date. If it is will be adjusted by the Annual Contract Cores Contract (see section 2.)	ach Inseal Year shall be September roject shall be the 12-month period curve date of the Contract and end the first Fiscal Year exceeds 12 mother addition of the pro rata amount monitonent. The maximum annual	et 30 (meet March 31, June 30, September 30, or December 31, as not deading on this date. However, the first Fiscal Year for the pling on the last day of the Fiscal Year which is not less than 12 tonths, the maximum total annual project rental assistance pay it applicable to the period of operation in excess of 12 months amount of the commitment for project rental assistance paym
The Fiscal Year for the pid beginning with the effective date. If if it is will be adjusted by the Annual Contract Cores Contract (see section 2.)	roject shall be the 12-month period ctive date of the Contract and end- the first Fiscal Year exceeds 12 mo the addition of the pro rata amount monitment. The maximum annual	d ending on this date. However, the first Fiscal Year for the ping on the last day of the Fiscal Year which is not less than 12 touths, the maximum total annual project rental assistance pay it applicable to the period of operation in excess of 12 months amount of the commitment for project rental assistance paym
i(c) will be adjusted by t an Annual Contract Cor is Contract (see section 2.)	the addition of the pro rata smoonl comitment. The maximum annual	it applicable to the period of operation in excess of 12 months amount of the commitment for project rental assistance paym
m Annual Contract Cor s Contract (see section 2)	mmitment. The maximum annual	amount of the commitment for project rental assistance paym
	 is the amount of contract author 	fity identified in Exhibit 2
Description		
-	harateta es la estada	
	noce and Utilities Provided by the	iz Owner
ces and Maintenance. Ierai Services and Mainter	Hance	
ting	101100	
ment		
ge Refragoration Microwa	me, Carpet, Laundry Facilities (in-	common area), Drapes, and Air Conditioning
ies		
	oking, Ab Conditioning and Light	its, etc. in the Units & Common Areas
for Heating - 293 Grov	e Stroot, Bridgewater, NJ	
	g - 2007 West Boulevard, Alpha N	vi)
łei		
c		
	he number of units by size and, in	the following exhibits: the case of group homes, residential spaces, (Contract Units)
The schedule showing it applicable operating expe	antroot and builton inthornty	
	of Contract This Contr The schedule showing t applicable operating exp	of Contract. This Constant consists of Part 1. Part I) and t

	Additional exhibits: (Specify additional exhibits, if any, such as Special Conditions for Acceptance NONE
(g)	Scope of Contract. This Contract including the exhibits, whether attached or incorporated by reference, comprises the entire
	agreement between the Owner and HUD with respect to the matters contained in it. Neither party is bound by any
	representations or agreements of any kind except as contained in this Contract, any applicable regulations, and agreements
	entered into in writing by the parties which are not inconsistent with this Contract

1.2 Term of Contract: Obligation to Operate Project for Full Term.

- (a) Term of Contract. The initial term of this Contract for any unit shall be 5 years, beginning with the effective date of this Contract for such unit, commitments to extend expiring contracts during the year prior to the date of expiration. If the project is completed in stages, the term shall be separately related to the units in each stage. However, the total Contract form for all the stages, beginning with the effective date of the Contract for the first stage, shall not exceed 7 years.
- (b) Obligation to Operate Project for Full Term. The Owner agrees to continue operation of the project in accordance with this Contract for the full term specified in paragraph (a).
- 3.3 HUD Assurance. The execution of this Contract by HUD is an assurance by HUD to the Owner that
 - (a) The faith of the United States is solemnly pledged to the payment of project rental assistance payments pursuant to this Contract, and
 - (b) HUD has obligated funds for these payments

Warning HUD will prosecute laber claims and statements. Conviction may result in United States of America.	o criminal andler revit penalties, (116 U.S.C. 1901, 1010, 1012, 31 U.S.C. 3728, 3807)
Secretary of Housing and Urban Development	Owner: Alternatives Homes 2005, Inc
Signature	Signature
SIGNATURES FOR EAC STAGE ON PG#	SIGNATURES FOR EAC STAGE ON PG #
Bv.	Ву
Walter E Kreher	
Name	Name
Director, Newark Multifamily Program Center	
Official Title	Official Title
Π _{alle}	llate
If the project is to be completed and accepted in stages, execution of the contract of	with respect to the several stages appears on the following page of this contract,

Page 2 of 1

form HU0-90173-A-CA

erag	e l	Execution of Contract with Respect to Contract. This Contract is hereby executed with respect to Effective Date. The effective date of this Contract is October 8, 2008.	n the thirts	described in Exhibit 2
		of America		
		ousing and Urban Development	Own	er: Alternatives Homes 2005, Inc
	Signature			Signature.
В١	Name	Waller E Krehor	Ву	Carolyn Dovis
	14511115			
	Official (<u>Director Newark Muliformly Program Center</u> ille		Official Title
				October 8, 2008
	_ Oale			Date
Stage	2	Execution of Contract with Respect to Contract Is hereby executed with respect to Effective Date. The effective date of this Contract Is	o the units	described in Exhibit 1 b
		of America ousing and Urban Development	Owne	Signature William Homes 2005, Inc.
Ву	Manne	LALTTE KPEHER	Ву-	Name DAVIS
	D	HE PROJEAN CETTURE		Official Title
	Date			- <u>APEHU 1,2009. ———————————————————————————————————</u>
			_	
Stage	3	Execution of Contract with Respect to Contract Is hereby executed with respect Effective Date. The effective date of this Contist	to the unit	s described in Exhibit le
	States of any <u>of Ho</u> Signature	using and Urban Development	Owne	Signature:
<u> 18</u>	Name		Ву	Name
	ठाकिः। क	·· —		Official filte
	Date			Date:

Page 3 of 3

form HUD-90173-A-CA

Exhibit 2 This Exhibit shows the initial and subsequent amount number NESP-Q051-003	ols of contract and budget authority oblig	gated for project	· -
		Centract Authority	Budget Authoray
As of the Effective Date of Agreement		\$ 34,100.00	\$ 170,500.00
Effective Date of Agreement Amendment	Show Increase or Decrease	<u>\$</u>	<u>\$</u>
	Revised Total		<u>\$</u>
effective Date of Agreement Amendment	Show Increase or Decrease	<u> </u>	<u> </u>
	Revised Total	<u>s</u>	_ <u>\$</u>
is of the Effective Date of Contract		§ 3 4,10 0.00	\$ 170,500.00
iffective Date of Contract Amendment	Show increase or Decrease	\$	<u>\$</u>
	Revised Total	_5	\$
ffertive Date of Contract Amendment	Show Increase or Decrease	<u> </u>	_5
	Revised Lotal	_5	<u>s</u>

Y 2005 Projects

Pursuant to 31 U.S.C. Section 1551, any Project Rental Assistance Contract funds not disbursed by September 30, 2013 will be recaptured.

Exhibit 3. Affirmative Fair Housing Marketing Plan. This exhibit is, the Affirmative Fair Housing Marketing Plan provided by the Newark FHEO Center.

Council on Affordable Housing (COAH) Supportive and Special Needs Housing Survey

Municipality: Alpha Borough	County: Warren
Sponsor, ARC of Warren County Develo	per: ARC of Warren County
Block: 19 Lot: 1 Street Address 909 West Boul	
Facility Name: 1)e.57 Blvd. Group	Home
Section 1: Type of Facility: Licensed Group Home Transitional facility for the homeless (not eligible for COAH credit after June 2, 2008) Residential health care facility (licensed by NJ Dept. of Community Affairs or DHSS) Permanent supportive housing Supportive shared housing Other – Please Specify:	Section 2: Sources and amount of funding committed to the project. 13 Capital Application Funding Unit \$
	U Municipal resolution to commit funding, if applicable (1 Award letter/financing commitment (proposed new construction projects only)
Section 3: For all facilities other than permanent supportive housing:	, , ,
Total # of bedrooms reserved for. Very low-income chents/households Low-income clients/households Moderate-income clients/households Market-income clients/households	# of very low-income units # of low-income units # of moderate-income units # of market-income units
Section 5	Section 6:
Length of Controls:	For licensed facilities, indicate beensing agency
Effective Date of Controls/_/ Expiration Date of Controls:/_/	WOOD DOMES DOMES
Average Length of Stay: months (transmonal facilities only) Permanent Residents	Other Doca Other
	L ·

COAH December 2008

Yes / No; Length of commitment:
; Length of commitment;
gage note with deed restriction (30-year minimum, HUD, U) or DHS Capital Application Letter (20 year minimum, no

Age-restricted? _ Yes <u></u> ✓No
Accessible (in accordance with NJ Barrier Free Subcode)? Ves _ No
t apply):
appry).
ncil's
ct to the best of my knowledge and belief.
Date
Date Date

COAH December 2008

DEED

This Deed is made on June 19, 2006

BETWEEN COMMUNITY OPTIONS, INC.

whose post office address is 16 Farber Road, Princeton, NJ 08540 referred to as the Grantor,

AND

The ARC, Warren County Chapter, Inc.

whose post office address is soon to be P. O. Box 389, Washington, NJ 07882 referred to as the Grantee.

The words "Grantor" and Grantee" shall mean all Grantors and all Grantees listed above.

The Grantor acknowledges receipt of this money.

Tax Map Reference, (N.J.S.A. 46:15-2.1) Municipality of BOROUGH OF ALPHA

Lot(s): 1 Block(s) 19

Property. The property consists of the land and all the buildings and structures on the land in the BOROUGH of ALPHA County of WARREN and STATE OF NEW JERSEY. The property is described as follows:

See attached legal description.

PREPARED BY: __\times_\time

Consideration: 1.88 Exempt Code:

Coupts State N.P.N.R.F Yotal

.00 .00 .00 .00

Public Extra...
.00 .00 Pate: Jan 26:2806

"SCHEDULE A" CONTINUED

BEGINNING at a stake, said stake being the intersection of the southerly right-of-way line of Boulevard North and the westerly right-of-way line of Boulevard West; thence

- (1) Along the southerly right-of-way line of Boulevard North South 88 degrees 05 minutes West 120.0 feet to a stake in the easterly right-of-way line of an alley; thence
- (2) Along said easterly line of said alley South 2 degrees 25 minutes East 120.0 feet to a stake; thence
- (3) Along the northerty side of Lot No. 626 North 88 degrees 05 minutes East 119.1 feet to a stake in the westerly right-of-way line of Boulevard West; thence
- (4) Along said right-of-way line North 1 degree 55 minutes West 120.0 feet to place of BEGINNING.



State of New Jerney SELLER'S RESIDENCY CONTINUATION/EXEMPTION (0.55, P.L. 2004)

(Please Print or Type)

SELLE	R(S) INFORMATION (If Multiple Sellers,	Each Seller Must Com	plete a Certificatio	n),
Name(:				
	Community Options,	Inc.		
Current	t Resident Address;			
Street:				
City, To	own, Post Office		State	Zip Code
	Princeton NJ		NJ	08540
Home !	Phone		Business Phor	ne
	09) 951-9900		1609	951-9900
	RTY INFORMATION (Brief Property Des			
Block(s)	Lot(s)		Oualifier
Street A	Addrage:			
G	09 West Bovlevant		<i>j</i>	
City, To	wn, Post Office		/ State	Zip Code
	Alpha		U J	08865
Seller's	Percentage of Ownership	Consideration	·	Closing Date
AE: 1 =	100 %	≠ , B ()		
SELLE	R ASSURANCES (Check the Appropriate			
1.	I am a resident taxpayer of the State of New income tax return and pay any applicable tax			
2 🗆	The real property being sold or transferred is of the federal Internal Revenue Code of 1986		nuipal residence with	in the meaning of section 121
3. 🗆	I am a mortgagor conveying the mortgaged p no additional consideration.	property to a mortgagee in f	oreclosure or in a trai	nsfer in lieu of foreclosure with
4. □	Seller, transferor or transferee is an agency of of New Jersey, the Federal National Mortgag National Mortgage Association, or a private m	e Association, the Federal I	Home Luan Mortgage	
5 🗖	Seller is not individual, estate or trust and as et seq.	such not required to make	an estimated paymer	nt pursuant to N.J.S.A.54A;1-1
6.) <	The total consideration for the property is \$1,0 payment pursuant to N.J.S.A. 54A:5-1-1 et se		e setter is not require	d to make an estimated
SELLER	R(S) DECLARATION			
false state	rsigned understands that this declaration and its con- ement contained herein could be punished by fine, in st of my knowledge and belief, it is true, correct and o	nprisonment, or both. I further		
	6/19/06			2
	Date	م سرين (Sedler) Please I رامان ان	Signature Indicate it lower of Atternoy	or Abomoy in Fact Perg. Chinal
		(of P. Kitanka	ing Ite
	Date		Signature	
		(Seller) Please i	nulicate if Power of Alternay	or Attomey in Fact

(Charten 49, P.1, 1773) as amounted the qualification to, F.L. 2004). The test of the property of the Communication to the Section of the Communication to the Section of t BEFORE COMPLETING THIS AFFIDAVIT, PLEASE READ THE INSTRUCTIONS ON THE REVERSE SIDE OF THIS FORM, STATE OF NEW JERSEY FOR RECORDER'S USE ONLY Consideration \$_ R1F paid by seller \$ Dale 1 <u>0-210-1110</u> By COUNTY OF Merces "Use symbol " to indicate that fee is exclusively for county use (1) PARTY OR LEGAL REPRESENTATIVE (See Instructions # 3,4 on reverse side)
Deponent, Robort P. Stock being duly swom according to law upon higher path deposes and says that (hg/she is the Property of the Congression (Cranton, Granton, Legal Representative Corp. Officer of Title Co., Lending Institution city) To we 19 72006 transferring real property identified as Block No. West Bulewal Warran , located at (Street address) County and annexed hereto. (See Instruction #1 and #5 on reverse side) (2)CONSIDERATION \$ ___ (3)FULL EXEMPTION FROM FEE (See Instruction 6 on reverse side) Deponent states that this deed transaction is fully exempt from the Realty Transfer Fee imposed by c. 49, P.L. 1968, as emended through Chapter 66, P.L. 2004, for the following reason(s): Mere reference to exemption symbol is not sufficient Explain in detail Consideration is less than # 100.00 (4) PARTIAL EXEMPTION FROM FEE (See Instruction #7 on reverse side) PARTIAL EXEMPTION FROM FEE EXEMPTION FROM FEE (See Instruction #7 on reverse side) NOTE: All boxes below apply to grantor(s) only. ALL BOXES IN APPROPRIATECATEGORY MUST BE CHECKED. Hallure to do so will void claim for partial exemption) Deponent claims that this deed innotaction is exempt from the portions of the Basic For, Supplemental Fee, and for the following reason(s): SENIOR CITIZEN Grantor(s) | 82 years of uge or over (See Instruction #7 on reverse side for A or B)
DIND Grantor(s) | Legally bland
DISABLED PERSON Render(s) | parmanently and lotally revoluted | Receiving disability payments | Not gainfully employed В., Senior citizens, blind or disabled persons must also meet ALL of the following criteria Resident of the State of New Jersey Owned and occupied by granter(s) 님 Ħ One or two-family residential premises Owners as joint tenams must all qualify 'IN THE CASE OF HUSBAND AND WIFE, ONLY ONE GRANTOR NEEDS TO QUALIFY IF OWNED AS TENANTS BY THE ENTIRETY. C. LOW AND MODERATE INCOME HOUSING (See Instructions #7 on reverse side) Affordable according to H.U.D. standards. Meets income requirements of region. Reserved for occupancy. R Subject to resale controts D. NEW CONSTRUCTION (See instruction #8 and #10 on reverse side) Not previously occupied.
"NEW CONSTRUCTION" printed clearly at the top Entiroly new improvement. Not praviously used for any purpose. of the first page of the deed. Deponent injukes this Affident to induce the County Client or Register of Fleeds to record the doed and accept the fee submitted herewith in accompanies mountly options Inc. Robert P. Steeck, Provident utto the provisions of Chapter 49, P.L.1968, as amended through Chapter 66, P.L. 2004.

NOTABLY PUBLIC

STATEOF RIVER AND STATEOF STATEOF RIVER AND STATEOF RIVER AND STATEOF RIVER AND STATEOF RIVER AND STATEOF RIVER OF T. \$200

Name/Company of Seltlement Officer

Deponent Addr

Signature of Deponent

approval of the Director.

MUXUS/70 gd and Swom to before me

day of <u>1444, 2(1)</u>6

FOR OFFICIAL USE ONLY IMPUMENT Number 28 00 00 00 000000 uterro Book 2089 Page 14 Dead Number **€-14-0**€

Name of Grantor

rincodon, WJ 08540

Grantor Address at Time of Sale

BEING COMMONLY KNOWN AND DESIGNATED AS NO. 909 WEST BOULEVARD, ALPHA, NEW JERSEY 08865.

BEING the same premises conveyed to Grantor herein by Decd from Dean K. Mosher and Sandra A. Mosher, H/W dated 07/26/2002 and recorded 07/31/2002 in Deed Book 1821 Page 206 records for Warren County, New Jersey.

SUBJECT to such facts as an accurate survey and physical inspection of the premises may reveal; easements and restrictions of record, if any, unpaid municipal liens, if any, and zoning ordinances of the Borough of Alpha.

Promises by Grantor. The Grantor promises that the Grantor has done no act to encumber the property. The promise is called a "covenant as to grantor's acts" (N.J.S.A. 46:4-6). This promise means that the Grantor has not allowed anyone else to obtain any legal rights which affect the property (such as by making a mortgage or allowing a

Wilnessed	by:	

judgment to be entered against the Grantor).
Signatures. The Grantor signs this Deed as of the date at the top of the first page.
Witnessed by:
COMMUNITY OPTIONS, INC.
COREY HRUBAR, ASSISTANT ROBERT P. STACK, PRESHDENT
COREY HRUBAR, ASSISTANT ROBERT P. STACK, PRESIDENT SECRETARY
STATE OF NEW JERSEY, COUNTY OF MERCER SS:
I certify that on June 19, 2006, Corey Hribar personally came before me and this person acknowledged under oath, to my satisfaction that:
 a) this person is the Assistant Secretary of Community Options, Inc.; b) this person is the attesting witness to the signing of this document by the
proper corporate officer who is the President of the corporation; c) this document was signed and delivered by the corporation as its voluntary act duly authorized by a proper resolution of its Board of Directors; and
 d) this person signed this proof to attest to the truth of these facts.
Signed and swom to before me on
June 19, 2006. Notary Public
WITHOU Many to

STATE OF NEW JERSEY, COUNTY OF SS:
I certify that on June14, 2006, Robert P. Stack personally came before me and this person acknowledged under oath, to my satisfaction that:
 a) this person signed and delivered the attached document as President of Community Options, Inc. the corporation named in this document;
b) this document was signed and made by the corporation as its voluntary act and deed by virtue of authority from its Board of Directors.
Signed and sworn to before me on June! 9, 2006. Washing Public Notary Public Not
NOTABLY PURKE STATE OF NEW LEGGY DEFON B. EXCHARGED MT COMMESSION EXPERS OCT. 9, 2010
Recorded
Jun 26,2008 01:56:23P
TERRANCE D LEE WARREN COUNTY CLERK BELVIDERE, NJ

Terrance D Lee County Clerk

Book: 2089

Page: 147

Document Number: 2006-00281662

Document Type: Deed

Recorded Date: 06/26/2006

Parties: COMMUNITY OPTIONS INC

ARC WARREN COUNTY CHAPTER INC.

Pages Charged: 6 Pages Scanned: 7

Comment:

Recorded By: CHRISTOPHER M TROXELL

*±	Examined	and	Charged	as f	Pollows	**
----	----------	-----	---------	------	---------	----

Deed	35.00
Coversheet	0.00
Preservation	35.00
Recording Fees Difference	20.00

Recording Fee:

90.00

	<u>Town</u>	<u>Serial</u> #	Consideration	Tax Code
Transfer Tax	0.00 ALPHA		1.00	E
County Treasurer	0.00			
State Treasurer	0.00			
NPNRF	0.00			
Extraordinary Aid	0.00			
Public Health	0.00			
General Fund	0.00			
Tax Fee:	0.00			

** DO NOT REMOVE **

** This Page is Part of the Document **

t hereby certify that the within and foregoing was recorded in the Clerk's Office for

File Information

Document Number: 2006- 00281662

Recorded Date: 06/26/2006 01:56 P

Receipt Number: 77033

Mail Back

CHRISTOPHER M TROXELL

235 FROST AVE

PHILLIPSBURG NJ 08865-



** DO NOT REMOVE **

This Page is Part of the Document

		Hausing Floo	Polis Och of Alpha
 		11003tilg Elen	nent and Fuir Share Plan
Affordable Hou	using Unit Rent	al Rate Calculat	ions

Re	nter-occupied housing unit	ts				283	100.0
 detached 			_			46	16.3
1, attached						29	10.2
2					•	62	21.9
3 or 4	_					54	19.1
5 ta 9						30	10.6
10 to 19	-					27	9.5
20 to 49						8	28
50 or more						27	9.5
Mobile home						0	0.0
Boat, RV, van	, etc			-		0	0.0

Rental Pricing

COAH Permitted Maximums

2BR Low (35% of median income) - \$689 2BR Low (50% of median income) - \$985 2BR Moderate (55% of median income) - \$1,083

3BR Low (35% of median income) - \$796 3BR Low (50% of median income) - \$1,138 3BR Moderate (55% of median income) - \$1,251

Evergreen Village Apartments – current advertised rents 2BR 1BA for \$870/month 3BR 1BA for \$955/month

NEW JERSEY DEPARTMENT OF COMMUNITY AFFAIRS COUNCIL ON AFFORDABLE HOUSING (COAH) AFFORDABLE HOUSING CALCULATOR

2009 GENERAL / FAMILY AFFORDABLE HOUSING UNIT RENTAL RATE CALCULATIONS

PROJECT: Alpha Family Rentals DATE: November 2009

MUNICIPALITY: Alpha Borough PREPARED BY: James Kyle, PP/AICP

MEDIAN INCOME SOURCE: 2009 COAH Regional Limits

COAH REGION: 2 FILE NAME:

Essex, Morris, Union, Warren

PROJECT DATA

SETASIDE = 100.00%								
12	12							
TOTAL UNITS	AFFORDABLE UNITS							

UNIT TYPE: 3' 1=Single Family, 2=Duplex, 3=Garden Apt

PROPOSED REQUIRED

•	6 MINIMUM (50%)	6 MAXIMUM (50%
	9	9
	NUMBER OF LOW	NUMBER OF MOD

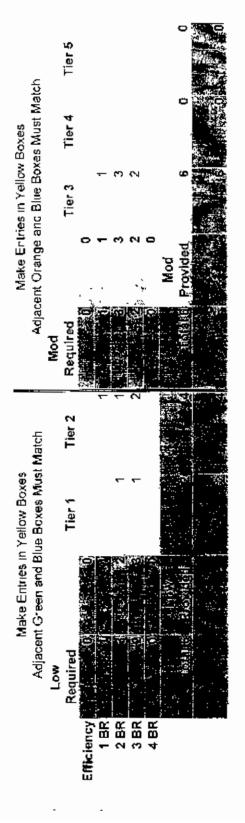
0	(COMS) 2 MAXIMUM (20%)	800MS 6 4 MINIMUM (30%)	ROOMS 4 COMBINED	ROOMS 0 MINIMUM (20%)	TOTAL 12 12
No. OF EPPICIENCIES	No. OF 1 BEDROOMS	No. OF 2 BEDROOMS	No. OF 3 BEDROOMS	No. OF 4 BEDROOMS	ĺΣ

Page 1

Family Rent Calculator

PRICING AND BEDROOM DISTRIBUTION DETAIL FOR AFFORDABLE UNITS

Completing this matrix will also complete the analysis of Gross Rental Income that follows.



7ier 5 80 80 80 80 80 80
--

Family Rent Calculator

5 ege 3

													Family Rent Calculator
		-RASH	S S	% ର ଜ		TRASH	98	05 80 80 80 80		TRASH	85 85	0, 0, 0, 0, 0, 0, 0, 0, 0, 0, 0, 0, 0, 0, 0, 0, 0, 0, 0, 0	
		SEWER.	ତି ତି	\$3 \$3 \$0		SEWER	X X	888		SEWER	88	888	
		WATER	0 \$	0 0 0 0		WATER	GS \$	Q Q Q		WATER	Ċ\$ \$	80 S	
BREAKDOWN OF TOTAL HOUSING EXPENSE BY BEDROOM SIZE AND PRICE TIER)USEHOLD}	HOT WATER	88	0\$ \$0\$	IOUSEHOLD)	HOT WATER	\$0 \$0	S S S	опѕеногр)	HOT WATER	90 80	00 € €	
OWN OF TOTAL HOUSING EXPENS BEDROOM SIZE AND PRICE TIER	EFFICIENCY UNITS (1 PERSON HOUSEHOLD)	ELECTR.C	\$2 \$2	8 8 8 0 0 0	1 1 BEDROOM UNITS (1.5 PERSON HOUSEHOLD)	ELECTRIC	\$0	888	2 BEDROOM UNITS (3 PERSON HOUSEHOLD)	ELECTRIC	\$0	ର <mark>ଚି</mark>	Paje 4
OWN OF TO	ENCY UNITS	COOKING	8 8	- 05 8 8 9 8	OOM UNITS (COOKING	\$0 \$0 \$0 \$0	\$\$ \$\$ \$\$	ROOM UNITS	COOKING	88	09 09	
BREAKDC BY	EFFICI	неат	0 0 9 0 9 0 9 0	. 0\$	1 8EDR	HEAT	G	G G G	2 BEDE	HEAT	° 93 93 37 93 93 37 93 93 93 93 93 93 93 93 93 93 93 93 93	. 08 80 80	
		MAX GROSS RENT	\$536 \$766	\$542 \$0 \$0		MAX GROSS RENT	\$574 \$820	\$905 \$0 \$0		MAX GROSS RENT	\$689 \$985	\$1,083 \$0 \$0	
		PR CE TIER	35.0% 50.0%	55.0% 0.6% 0.0%		PRICE TIER	35.0%	55.0% 0.0% 0.0%		PRICE TIER	35.0% . 60.0%	55.0% 0.0% 0.0%	

RENT

35.0% 30.0%

%0'≘≘

%0 : %0:

3 BEDROOM UNITS (4.5 PERSON HOUSEHOLD)

RENT

PRICE TIER

36.5% 30.0%

888

Tile startible calculation crovides maximums. The indicated breakdown is not to be interpreted as mandatory. These figures are produced only as an aid in configuring a price structure that compiles with the Council on Affordable Housing requirements at NIAC 594.7.2 and NIAC 550.26.1

% USED

CA-EGORY

MOCERATE

VERY LOW

Family Rent Carculator

ALPHA BOROUGH PLANNING BOARD RESOLUTION MEMORIALIZING THE APPROVAL AND ADOPTION FOR INCLUSION INTO THE SUBSISTING MASTER PLAN FOR THE DEVELOPMENT OF THE BOROUGH OF ALPHA OF A HOUSING PLAN ELEMENT AND FAIR SHARE PLAN DATED APRIL 6, 2010

WHEREAS, the Borough of Alpha, pursuant to its obligation to do so as imposed by the Municipal Land Use Law, particularly N.J.S.A. 40:55D-28, has previously adopted a Master Plan for the development of the Borough of Alpha; and,

WHEREAS, it is required by the Municipal Land Use Law, particularly N.J.S.A. 40:55D-89, that:

The governing body shall, at least every six years, provide for a general reexamination of its master plan and development regulations by the planning board which shall prepare and adopt by resolution a report of the findings of such reexamination, a copy of which report and resolution shall be sent to the county planning board and the municipal clerk of each adjoining municipality. The first such reexamination shall have been completed by August 1, 1982. The next re-examination shall be completed by August 1, 1988. Thereafter, reexamination shall be completed at least once every six years from the previous reexamination.

WHEREAS, Carolyn B. Neighbor, P.P. of Schoor DePalma, Inc., the professional planning consultant responsible to the governing body and Planning Board for planning services, pursuant to an authorization and direction in that regard has conducted a reexamination of the subsisting Master Plan of the Borough of Alpha and, as a result thereof, has prepared a report thereon, said report entitled: Borough of Alpha, Master Plan Reexamination Report 2005 Prepared by the Borough of Alpha Planning Board in Consultation with Carolyn B. Neighbor, P.P., Schoor DePalma, Inc., Alpha, New Jersey, and,

WHEREAS, the Alpha Borough Planning Board, at its regular meeting convened on November 30, 2005, reviewed the reexamination report identified hereinabove in the presence of Carolyn B. Neighbor, P.P. and has determined that said reexamination report accurately reflects the goals and objectives of the Borough of Alpha and incorporates the recommendations and a redevelopment plan endorsed by the Borough of Alpha, acting through its Planning Board; and,

WHEREAS, the said reexamination report contains the following elements:

- The major problems and objectives relating to land development.
- The extent to which such problems and objectives have changed.
- Significant changes and assumptions, policies and objectives.
- Recommendations.
- Redevelopment plan.

WHEREAS, at the regular meeting of the Board convened on October 18, 2006, the Board determined, by unanimous vote of the members then in attendance and participating, a quorum being present, to approve and adopt the Borough of Alpha Master Plan Re-Examination Report 2005 as revised as of May 2006 as prepared by Carolyn B. Neighbor, P.P., of Schoor DePalma, Inc. and did further authorize and direct that same be incorporated into the subsisting Master Plan for the Development of the Borough of Alpha; and,

WHEREAS, the Borough of Alpha, acting through its Planning Board, having engaged the services of James T. Kyle, P.P., A.I.C.P. of CMX Engineering to prepare a Housing Element and Fair Share Plan for the Borough of Alpha for inclusion as a revised/updated plan and element of the subsisting Master Plan of the Borough of Alpha, said Housing Element and Fair Share Plan being fully entitled as follows: Borough of Alpha, Warren County, New Jersey Housing Plan Element and Fair Share Plan Prepared for: Mayor and Council, the Borough of Alpha Planning Board and the New Jersey Highlands Council Prepared by: CMX Dated February 4, 2010, signed, sealed and certified by James T. Kyle, P.P., A.I.C.P. of CMX Engineering, said housing element and fair share plan being a document consisting of 37 pages, exclusive of attachments thereto, and being subdivided into the following sections:

- Introduction
- Borough Profile
- Fair Share Obligation
- Fair Share Plan
- Appendix

WHEREAS, a public hearing was held upon notice in accordance with the provisions of the Municipal Land Use Law, particularly N.J.S.A. 40:55D-13, at the regular meeting of the Alpha Borough Planning Board convened on March 17, 2010, at which James T Kyle, P.P., A.I.C.P. of CMX Engineering, the preparer of the Housing Element and Fair Share Plan, presented same to the Planning Board, the Mayor of the Borough of Alpha and Councilperson Tarsi of the Borough, no members of the public attending.

NOW, THEREFORE, BE IT RESOLVED, by the Planning Board of the Borough of Alpha that, pursuant to the provisions of the Municipal Land Use Law, the requirements of the New Jersey Supreme Court in the Mt. Laurel cases and further pursuant to the requirements of the Highlands Water Protection and Planning Act (2004), the Board does herewith APPROVE and ADOPT the HOUSING ELEMENT AND FAIR SHARE PLAN dated April 6, 2010 and prepared by James T. Kyle, P.P., A.I.C.P. of CMX Engineering and does herewith AUTHORIZE and DIRECT that same be incorporated into the subsisting Master Plan for the development of the Borough of Alpha.

BE IT FURTHER RESOLVED that the Planning Board of the Borough of Alpha does herewith recommend that Borough Council approve and adopt the Fair Share Plan component of the Housing Element and Fair Share Plan.

Page 2 of 3

Alpha Borough Approval and Adoption of Housing Element & Fair Share Plan

Prepared by: Lyn Paul Aurou, Esq. Attorney, Alpha Borough Planning Board

ALPHA BOROUGH PLANNING BOARD
- 19xem
THOMAS SEISS, CHAIRMAN
$f \cap f = f \cdot f$
DOLORES HANISAK, SECRETARY
DOLORES HANISAK, SECRETARY

I herewith certify the foregoing Resolution to be a true and complete memorialization of the Official Action taken by the Alpha Borough Planning Board at its meeting held on March 17, 2010 by a motion and vote as follows:

MOTION TO APPROVE AND ADOPT THE HOUSING ELEMENT AND FAIR SHARE PLAN OF THE BOROUGH OF ALPHA AS PREPARED BY JAMES T. KYLE, P.P., A.I.C.P. OF CMX ENGINEERING AND DATED APRIL 6, 2010:

IN FAVOR:

FEY, HANICS, LEE, MIHURSKY, RIFIND, THREI, SEISS,

WAMBOLD BEVISS

OPPOSED:

None.

ABSTAIN:

BARTON

ATTEST:

DOLORES HANISAK, SECRETARY

Dated: April 21, 2010

ABPB: Approval&Adoption Housing Element Fair Share Plan, Reso.

Page 3 of 3

Alpha Borough Approval and Adoption of Housing Element & Fäir Share Plan

Prepared by. Lyn Paul Auroe, Esq Attorney, Alpha Borough Planning Board

CERTIFICATION

I, Dolores P. Hanisak, Planning Board Secretary of the Borough of Alpha, County of Warren. State of New Jersey, do hereby certify the foregoing to be a true and correct copy of a Resolution adopted as to form by the Borough of Alpha Planning Board at a meeting held on April 21, 2010.

(Valous P. Manusals)
Dolores P. Hanisak, Planning Board Secretary

	Percugh of Alpha
	Housing Element and Fair Snare Plan
Continue Commission Parks Description and anim	- the Hausine Flamest and
Certified Governing Body Resolution endorsing	g the Housing Element and
Fair Share Plan	
-	

RESOLUTION 2010-45 AMENDING THE HOUSING ELEMENT AND FAIR SHARE PLAN THAT WAS ENDORSED BY THE BOROUGH OF ALPHA PLANNING BOARD

WHEREAS, the Planning Board of the Borough of Alpha State of New Jersey, adopted the Housing Element of the Master Plan on April 21st, 2010 and

WHEREAS, a true copy of the resolution of the Planning Board adopting the Housing Element is attached pursuant to N.J.A.C. 5:96-2.2(a)2; and

WHEREAS, the Planning Board adopted the Fair Share Plan on April 21st, 2010; and

WHEREAS, a true copy of the resolution of the Planning Board adopting the Fair Share Plen is attached pursuant to N.J.A.C. 5:96-2.2(a)2.

NOW THEREFORE BE IT RESOLVED that the Governing Body of the Borough of Alpha, Warren County, State of New Jersey, hereby endorses the Housing Element and Fair Share Plan as adopted by the Borough of Alpha Planning Board; and

BE IT FURTHER RESOLVED that the Governing Body of the Borough of Alpha, pursuant to the provisions of N.J.S.A. 52:27D-301 et seq. and N.J.A.C. 5:96-3.2(a), submits this petition for substantive certification of the Housing Element and Fair Share Plan to the Council on Affordable Housing for review and certification; and

BE IT FURTHER RESOLVED that a list of names and addresses for all owners of sites in the Housing Element and Fair Share Plan has been included with the petition; and

BE IT FURTHER RESOLVED that notice of this petition for substantive certification shall be published in a newspaper of countywide circulation pursuant to N.J.A.C. 5:96-3.5 within seven days of issuance of the notification letter from the Council on Affordable Housing's Executive Director indicating that the submission is complete and that a copy of this resolution, the adopted Housing Element and Fair Share Plan and all supporting documentation shall be made available for public inspection at the Borough of Alpha municipal clerk's office located at 1001 East Boulevard, Alpha, NJ 08865 during normal business hours on Monday through Friday for a period of 45 days following the date of publication of the legal notice pursuant to N.J.A.C. 5:96-3.5.

CERTIFICATION

I. Laurie A. Barion, Clerk of the Borough of Alpha, County of Warren, State of New Jersey, do hereby certify the foregoing to be a tree and I. Laurie A. Barion, Clerk of the Borough of Alpha, County of Warren, State of New Jersey, do hereby certify the foregoing to be a tree and Revolution. correct copy of a Resolution adopted by the Common Council at a meeting of sold Common Council on May 11, 2018 and that said Resolution

was intopied by me less than the legal rose needed of the members of the Council.

Witness my hand and seal of the Borough of Alpha

This I i day of May 2010.

	Porosiçh of Almha
	Housing Element and Fair Share Flair
Service List	
Service List	

The New year live and T. He day 84.	The state of the s
The Honorable Edward Z. Hanics, Mayor	Christopher Troxell, Esq.
Borough of Alpha	Borough Attorney
1001 East Boulevard	235 Frost Avenue
Alpha, NJ 08865	Phillipsburg, NJ 08865
Laurie Courter-Barton	Dolores Hanisak
Borough Clerk	Planning Board Secretary
Borough of Alpha	Borough of Alpha
1001 East Boulevard	1001 East Boulevard
Alpha, NJ 08865	Alpha, NJ 08865
New Jersey Highlands Council	Warren County Planning Department
100 North Road	Wayne Dumont Jr. Administration Building
Route 513	165 County Route 519
Chester, NJ 07930	Belvidere, NJ 07823
Ronald C. Morgan, Esq.	ARC of Warren County
Parker McCay, P.A.	319 West Washington Avenue, Suite 2
7001 Lincoln Drive West	PO 8ox 389
PO Box 974	Washington, NJ 07882
Mariton, NJ 08053	
Community Options, Inc.	Lyn P Aaroe, Esq.
16 Farber Road	Planning Board Attorney
Princeton, NJ 08540	126 Mansfield Street
	Belvidere, NJ 07823
David Meiskin	Art Bernard, PP
Millville 1350 LLC	THP, Inc.
191 Throckmorton Street	77 North Union Street
PO 8ox 6653	Lambertville, NJ 08530
Freehold, NJ 07728	
D.R. Horton, Inc.	Office of Smart Growth
700 Eastgate Drive, Suite 110	NJ Department of Community Affairs
Mt. Laurel, NJ 08054	101 South Broad Street
	PO Box 204
	Trenton, NJ 08625
James Kyle, PP/AICP	David Maski, PP/AICP
Kyle Planning and Design	Director of Planning Services
PO Box 236	Van Cleef Engineering Associates
Hopewell, NJ 08525	1128 Route 31
	Lebanon, NJ 08833
Stanley Schrek, PE	
Borough Engineer	
Van Cleef Engineering Associates	
755 Memorial Parkway	
Suite 110	
Phillipsburg, NJ 08865	
1 - 1.0.120191 - 4.21112	



September 2, 2010

Mr. Sean Thompson (via overnight mail and e-mail) Acting Executive Director New Jersey Council on Affordable Housing 101 South Broad Street PO Box 813 Trenton, NJ 08628

Re: Petition for Substantive Certification – Additional Information Borough of Alpha – Warren County, NJ

Dear Mr. Thompson:

Pursuant to your letter of July 21, 2010, I am pleased to submit the additional information requested by the Council required to complete the Borough's petition application. The following items are included for the Council's consideration:

- 1. A service list in the form prescribed by COAH
- 2. A draft affordable housing ordinance
- 3. A draft ordinance and Governing Body resolution designating a municipal housing liaison
- 4. A completed Inclusionary Zoning Checklist for the Grande@ Parkview Estates
- 5. The adopted zoning ordinance applicable to the Grande@ Parkview Estates inclusionary development
- 6. A description of the site (see attached zoning narrative)
- 7. A description of the suitability of the site (see attached zoning narrative)
- 8. A copy of the resolution granting amended preliminary and final approval to D.R. Horton for the Grande@ Parkview Estates inclusionary project.
- 9. A copy of the developer's agreement with D.R. Horton for the Grande @ Parkview Estates.

Not included is a development fee ordinance or spending plan. It is the Borough's intention not to implement a development fee ordinance at this time. With limited development to occur in the future the Borough feels it is not worthwhile to implement the program. They understand that they will surrender any nonresidential development fees collected under the Statewide Nonresidential Development Fee Act.

Should you require additional information or have any questions, please feel free to contact me.

Sincerely,

James T. Kyle, PP/AICP

Principal

Attachments

Cc: NJ Highlands Council (via e-mail)

David Maski, Van Cleef Engineering Associates, via e-mail Stan Schrek, Van Cleef Engineering Associates, via e-mail



CIR

N.J.A.C. 5:96-3.7

A municipality that petitions the Council on Affordable Housing (COAH) for substantive certification or is otherwise participating in COAH's substantive certification process must include an updated service list in order for COAH to review its submittal. At the time it files or petitions for substantive certification a municipality must provide COAH with a Service List which includes the following information (Please print clearly):

1. Current names and addresses of owners of sites included in previously certified or court settled plans that were zoned for low- and moderate-income housing and/or were to pay a negotiated fee(s). Owners of sites that have been completely developed may be excluded;

	The Grande @Parkview	BLOCK	<u>96</u>
PROJECT NAME	Estates	LOT	<u>5</u>
PROPERTY OWNER	DR Horton, Inc.	TITLE	
OWNER	Diction, me.	TITLE	
EMAIL		PHONE NO.	(856) 235- 5150
ADDRESS	700 Eastgate Drive, Suite 110		
	Mt. Laurel, NJ 08054	FAX NO.	

		BLOCK	<u>57</u>
PROJECT NAME	Alpha Group Home	LOT	<u>3</u>
PROPERTY			<u>John</u>
OWNER	ARC of Warren County	TITLE	Whitehead
			(908) 689-
EMAIL	jwhitehead@arcwarren.org	PHONE NO.	<u>7525</u>
ADDRESS	319 West Washington Avenue, Suite 2, PO Box 389, Washington, NJ 07882		<u>(908) 689-</u>
		FAX NO.	<u>4898</u>





N.J.A.C. 5:96-3.7

2. The names and addresses of owners of all new or additional sites included in the Fair Share Plan;

		BLOCK	<u>19</u>
PROJECT NAME	ARC of Warren County	LOT	1
PROPERTY			<u>John</u>
OWNER	ARC of Warren County	TITLE	<u>Whitehead</u>
			(908) 689-
EMAIL	jwhitehead@arcwarren.org	PHONE NO.	<u>7525</u>
ADDRESS	319 West Washington Avenue, Suite 2, PO Box 389, Washington, NJ 07882		(908) 689-
		FAX NO.	<u>4898</u>

		BLOCK	<u>1</u>
PROJECT NAME	Alternatives Homes 2005	LOT	<u>1</u>
PROPERTY			
OWNER	Alternatives, Inc.	TITLE	Tom Scherr
			(908) 685-
EMAIL	tscherr@alternativesinc.org	PHONE NO.	<u>1444</u>
ADDRESS	600 First Ave		(908) 685-
ADDRESS	Raritan, NJ 08869	FAX NO.	<u>2660</u>





N.J.A.C. 5:96-3.7

3. Except for Mayors, Clerks, Municipal Attorneys and Municipal Housing Liaisons, which are automatically added to every Service List by COAH, the names and addresses of all municipal employees or designees that the municipality would like notified of all correspondence relating to the filing or petition;

			Planning
			<u>Board</u>
NAME	<u>Dolores Hanisak</u>	TITLE	Secretary
			(908) 454-
EMAIL	<u>n/a</u>	PHONE NO.	0088 x178
	1001 East Boulevard		(908) 454-
ADDRESS	<u>Alpha, NJ 08865</u>	FAX NO.	0076

NAME	Lyn P. Aaroe		Planning
			<u>Board</u>
		TITLE	Attorney
EMAIL	n/a		(908) 475-
		PHONE NO.	2121
ADDRESS	126 Mansfield St.		(908) 475-
	Belvidere, NJ 07823	FAX NO.	3182

NAME	James Kyle, PP/AICP		Planning
		TITLE	Consultant
EMAIL	jkyle@kyleplanning.com	PHONE NO.	609-529-8692
ADDRESS	PO Box 236		
	Hopewell, NJ 08525	FAX NO.	609-751-9022

NAME	David K. Maski, PP/AICP		Borough
		TITLE	<u>Planner</u>
EMAIL	dmaski@vcea.org	PHONE NO.	908-735-9500
ADDRESS	1128 Route 31 North		
	Lebanon, NJ 08833	FAX NO.	<u>908-735-6364</u>

NAME	Stan Schrek, PE		Borough
		TITLE	<u>Engineer</u>
EMAIL	sschrek@vcea.org		(908) 454-
		PHONE NO.	3080
ADDRESS	755 Memorial Parkway,		
	<u>Suite 110</u>		
	Phillipsburg, NJ 08865	FAX NO.	





N.J.A.C. 5:96-3.7

4. The names and addresses of relevant County, Regional and/or State entities; AND

			<u>James</u>
NAME	New Jersey Highlands Council	TITLE	<u>Humphries</u>
		PHONE	(908) 879-
EMAIL	james.humphries@highlands.state.nj.us	NO.	6737 x112
	100 North Road		(908) 879-
ADDRESS	Chester, NJ 07930	FAX NO.	<u>4205</u>

NAME	Warren County Planning		
MANIL	warren County Flamming		
	<u>Department</u>	TITLE	<u>n/a</u>
EMAIL	planning@co.warren.nj.us	PHONE NO.	908-475-6532
	Wayne Dumont, Jr.		
	Administration Building,		
ADDRESS	165 County Route 519		
	South		
	Belvidere, NJ 07823	FAX NO.	908-475-6537

NAME	NJ Office of Smart		
	<u>Growth</u>	TITLE	<u>n/a</u>
EMAIL	osgmail@dca.state.nj.us	PHONE NO.	609-292-7156
ADDRESS	101 South Broad Street,		
	PO Box 204		
	Trenton, NJ 08625-0204	FAX NO.	609-292-3292





N.J.A.C. 5:96-3.7

5. Names of known interested party(ies).

NAME	Ronald C. Morgan, Esq.	TITLE	
EMAIL		PHONE NO.	
ADDRESS	7001 Lincoln Drive West Marlton, NJ 08053	FAX NO.	

NAME	Art Bernard, PP	TITLE	
			(609) 397-
EMAIL	yukygolfer@aol.com	PHONE NO.	<u>8070</u>
ADDDECC	77 North Union Street		
ADDRESS	Lambertville, NJ 08530	FAX NO.	

NAME	David Meiskin	TITLE	
EMAIL		PHONE NO.	
	191 Throckmorton St.,		
ADDRESS	PO Box 6653		
	Freehold, NJ 07728	FAX NO.	

AN ORDINANCE OF THE BOROUGH OF ALPHA TO ADDRESS THE REQUIREMENTS OF THE COUNCIL ON AFFORDABLE HOUSING (COAH) REGARDING COMPLIANCE WITH THE MUNICIPALITY'S PRIOR ROUND AND THIRD ROUND AFFORDABLE HOUSING OBLIGATIONS

Section 1. Affordable Housing Obligation

- (a) This Ordinance is intended to assure that low- and moderate-income units ("affordable units") are created with controls on affordability over time and that low- and moderate-income households shall occupy these units. This Ordinance shall apply except where inconsistent with applicable law.
- (b) The Borough of Alpha Planning Board has adopted a Housing Element and Fair Share Plan pursuant to the Municipal Land Use Law at N.J.S.A. 40:55D-1, et seq. The Fair Share Plan has been endorsed by the governing body. The Fair Share Plan describes the ways Alpha Borough shall address its fair share for low- and moderate-income housing as determined by the Council on Affordable Housing (COAH) and documented in the Housing Element.
- (c) This Ordinance implements and incorporates the Fair Share Plan and addresses the requirements of N.J.A.C. 5:97, as may be amended and supplemented.
- (d) The Borough of Alpha shall file monitoring reports with COAH in accordance with N.J.A.C. 5:96, tracking the status of the implementation of the Housing Element and Fair Share Plan. Any plan evaluation report of the Housing Element and Fair Share Plan and monitoring prepared by COAH in accordance with N.J.A.C. 5:96 shall be available to the public at the Borough of Alpha Municipal Building, Municipal Clerk's Office, 1001 East Boulevard, Alpha, New Jersey, or from COAH at 101 South Broad Street, Trenton, New Jersey and on COAH's website, www.nj.gov/dca/affiliates/coah.

Section 2. Definitions

The following terms when used in this Ordinance shall have the meanings given in this Section:

"Accessory apartment" means a self-contained residential dwelling unit with a kitchen, sanitary facilities, sleeping quarters and a private entrance, which is created within an existing home, or through the conversion of an existing accessory structure on the same site, or by an addition to an existing home or accessory building, or by the construction of a new accessory structure on the same site.

"Act" means the Fair Housing Act of 1985, P.L. 1985, c. 222 (N.J.S.A. 52:27D-301 et seq.)

"Administrative agent" means the entity responsible for the administration of affordable units in accordance with this ordinance, N.J.A.C. 5:96, N.J.A.C. 5:97 and N.J.A.C. 5:80-26.1 et seq.

[&]quot;Adaptable" means constructed in compliance with the technical design standards of the Barrier Free Subcode, N.J.A.C. 5:23-7.

- "Affirmative marketing" means a regional marketing strategy designed to attract buyers and/or renters of affordable units pursuant to N.J.A.C. 5:80-26.15.
- "Affordability average" means the average percentage of median income at which restricted units in an affordable housing development are affordable to low- and moderate-income households.
- "Affordable" means, a sales price or rent within the means of a low- or moderate-income household as defined in N.J.A.C. 5:97-9; in the case of an ownership unit, that the sales price for the unit conforms to the standards set forth in N.J.A.C. 5:80-26.6, as may be amended and supplemented, and, in the case of a rental unit, that the rent for the unit conforms to the standards set forth in N.J.A.C. 5:80-26.12, as may be amended and supplemented.
- "Affordable development" means a housing development all or a portion of which consists of restricted units.
- "Affordable housing development" means a development included in the Housing Element and Fair Share Plan, and includes, but is not limited to, an inclusionary development, a municipal construction project or a 100 percent affordable development.
- "Affordable housing program(s)" means any mechanism in a municipal Fair Share Plan prepared or implemented to address a municipality's fair share obligation.
- "Affordable unit" means a housing unit proposed or created pursuant to the Act, credited pursuant to N.J.A.C. 5:97-4, and/or funded through an affordable housing trust fund.
- "Agency" means the New Jersey Housing and Mortgage Finance Agency established by P.L. 1983, c. 530 (N.J.S.A. 55:14K-1, et seq.).
- "Age-restricted unit" means a housing unit designed to meet the needs of, and exclusively for, the residents of an age-restricted segment of the population such that: 1) all the residents of the development where the unit is situated are 62 years or older; or 2) at least 80 percent of the units are occupied by one person that is 55 years or older; or 3) the development has been designated by the Secretary of the U.S. Department of Housing and Urban Development as "housing for older persons" as defined in Section 807(b)(2) of the Fair Housing Act, 42 U.S.C. § 3607.
- "Assisted living residence" means a facility licensed by the New Jersey Department of Health and Senior Services to provide apartment-style housing and congregate dining and to assure that assisted living services are available when needed for four or more adult persons unrelated to the proprietor and that offers units containing, at a minimum, one unfurnished room, a private bathroom, a kitchenette and a lockable door on the unit entrance.
- "Certified household" means a household that has been certified by an Administrative Agent as a low-income household or moderate-income household.
- "COAH" means the Council on Affordable Housing, which is in, but not of, the Department of Community Affairs of the State of New Jersey, that was established under the New Jersey Fair Housing Act (N.J.S.A. 52:27D-301 et seq.).
- "DCA" means the State of New Jersey Department of Community Affairs.
- "Deficient housing unit" means a housing unit with health and safety code violations that require the repair or replacement of a major system. A major system includes weatherization, roofing,

plumbing (including wells), heating, electricity, sanitary plumbing (including septic systems), lead paint abatement and/or load bearing structural systems.

"Developer" means any person, partnership, association, company or corporation that is the legal or beneficial owner or owners of a lot or any land proposed to be included in a proposed development including the holder of an option to contract or purchase, or other person having an enforceable proprietary interest in such land.

"Development" means the division of a parcel of land into two or more parcels, the construction, reconstruction, conversion, structural alteration, relocation, or enlargement of any use or change in the use of any building or other structure, or of any mining, excavation or landfill, and any use or change in the use of any building or other structure, or land or extension of use of land, for which permission may be required pursuant to N.J.S.A. 40:55D-1 et seq.

"Inclusionary development" means a development containing both affordable units and market rate units. This term includes, but is not necessarily limited to: new construction, the conversion of a non-residential structure to residential and the creation of new affordable units through the reconstruction of a vacant residential structure.

"Low-income household" means a household with a total gross annual household income equal to 50 percent or less of the median household income.

"Low-income unit" means a restricted unit that is affordable to a low-income household.

"Major system" means the primary structural, mechanical, plumbing, electrical, fire protection, or occupant service components of a building which include but are not limited to, weatherization, roofing, plumbing (including wells), heating, electricity, sanitary plumbing (including septic systems), lead paint abatement or load bearing structural systems.

"Market-rate units" means housing not restricted to low- and moderate-income households that may sell or rent at any price.

"Median income" means the median income by household size for the applicable county, as adopted annually by COAH.

"Moderate-income household" means a household with a total gross annual household income in excess of 50 percent but less than 80 percent of the median household income.

"Moderate-income unit" means a restricted unit that is affordable to a moderate-income household.

"Non-exempt sale" means any sale or transfer of ownership other than the transfer of ownership between husband and wife; the transfer of ownership between former spouses ordered as a result of a judicial decree of divorce or judicial separation, but not including sales to third parties; the transfer of ownership between family members as a result of inheritance; the transfer of ownership through an executor's deed to a class A beneficiary and the transfer of ownership by court order.

"Random selection process" means a process by which currently income-eligible households are selected for placement in affordable housing units such that no preference is given to one applicant over another except for purposes of matching household income and size with an appropriately priced and sized affordable unit (e.g., by lottery).

"Regional asset limit" means the maximum housing value in each housing region affordable to a four-person household with an income at 80 percent of the regional median as defined by COAH's adopted Regional Income Limits published annually by COAH.

"Rehabilitation" means the repair, renovation, alteration or reconstruction of any building or structure, pursuant to the Rehabilitation Subcode, N.J.A.C. 5:23-6.

"Rent" means the gross monthly cost of a rental unit to the tenant, including the rent paid to the landlord, as well as an allowance for tenant-paid utilities computed in accordance with allowances published by DCA for its Section 8 program. In assisted living residences, rent does not include charges for food and services.

"Restricted unit" means a dwelling unit, whether a rental unit or ownership unit, that is subject to the affordability controls of N.J.A.C. 5:80-26.1, as may be amended and supplemented, but does not include a market-rate unit financed under UHORP or MONI.

"UHAC" means the Uniform Housing Affordability Controls set forth in N.J.A.C. 5:80-26.1 et seq.

"Very low-income household" means a household with a total gross annual household income equal to 30 percent or less of the median household income.

"Very low-income unit" means a restricted unit that is affordable to a very low-income household.

"Weatherization" means building insulation (for attic, exterior walls and crawl space), siding to improve energy efficiency, replacement storm windows, replacement storm doors, replacement windows and replacement doors, and is considered a major system for rehabilitation.

Section 3. Reserved

Section 4. Reserved

Section 5. Reserved

Section 6. Reserved

Section 7. Inclusionary Zoning

- (a) **Presumptive densities and set-asides.** To ensure the efficient use of land through compact forms of development and to create realistic opportunities for the construction of affordable housing, inclusionary zoning permits minimum presumptive densities and presumptive maximum affordable housing set-asides as follows:
 - 1. For Sale Developments
 - i. Inclusionary zoning in Planning Area 1 permits residential development at a presumptive minimum gross density of eight units per acre and a presumptive maximum affordable housing set-aside of 25 percent of the total number of units in the development;

The zoning of the AH Affordable Housing zone district provides for a fifteen percent set-aside for restricted units and a density of 4.25 units per acre.

2. Rental Developments

i. Inclusionary zoning permits a presumptive minimum density of 12 units per acre and a presumptive maximum affordable housing set-aside of 20 percent of the total number of units in the development and the zoning provides for at least 10 percent of the affordable units to be affordable to households earning 30 percent or less of the area median income for the COAH region.

The zoning of the AH Affordable Housing zone district provides for a twenty percent set-aside for restricted units and a density of 4.25 units per acre.

3. Where an executed development agreement exists for affordable housing on a specific site or sites, list the sites below and identify the density and set-aside for each.

The Grande @ Parkview Estates – Block 96, Lot 5, density of 4.25 units per acre with a fifteen percent set-aside of for sale units.

(b) **Phasing.** In inclusionary developments the following schedule shall be followed:

Maximum Percentage of Mark	cet-Rate	Minimum Percentage of Low- ar	nd
Units Completed		Moderate-Income Units Comple	ted
25		0	
25+1		10	
50		50	
75		75	
90		100	

- (c) **Design.** In inclusionary developments, to the extent possible, low- and moderate-income units shall be integrated with the market units.
- (d) **Payments-in-lieu and off-site construction.** The standards for the collection of Payments-in-Lieu of constructing affordable units or standards for constructing affordable units off-site, shall be in accordance with N.J.A.C. 5:97-6.4.
- (e) **Utilities.** Affordable units shall utilize the same type of heating source as market units within the affordable development.

Section 8. New Construction

The following general guidelines apply to <u>all</u> newly constructed developments that contain lowand moderate-income housing units, including any currently unanticipated future developments that will provide low- and moderate-income housing units.

- (a) Low/Moderate Split and Bedroom Distribution of Affordable Housing Units:
 - 1. The fair share obligation shall be divided equally between low- and moderate-income units, except that where there is an odd number of affordable housing units, the extra unit shall be a low income unit.
 - 2. In each affordable development, at least 50 percent of the restricted units within each bedroom distribution shall be low-income units.

- 3. Affordable developments that are not age-restricted shall be structured in conjunction with realistic market demands such that:
 - i. The combined number of efficiency and one-bedroom units shall be no greater than 20 percent of the total low- and moderate-income units;
 - ii. At least 30 percent of all low- and moderate-income units shall be two bedroom units;
 - iii. At least 20 percent of all low- and moderate-income units shall be three bedroom units; and
 - iv. The remaining units may be allocated among two and three bedroom units at the discretion of the developer.
- 4. Affordable developments that are age-restricted shall be structured such that the number of bedrooms shall equal the number of age-restricted low- and moderate-income units within the inclusionary development. The standard may be met by having all one-bedroom units or by having a two-bedroom unit for each efficiency unit.

(b) Accessibility Requirements:

- 1. The first floor of all restricted townhouse dwelling units and all restricted units in all other multistory buildings shall be subject to the technical design standards of the Barrier Free Subcode, N.J.A.C. 5:23-7 and N.J.A.C. 5:97-3.14.
- 2. All restricted townhouse dwelling units and all restricted units in other multistory buildings in which a restricted dwelling unit is attached to at least one other dwelling unit shall have the following features:
 - i. An adaptable toilet and bathing facility on the first floor;
 - ii. An adaptable kitchen on the first floor;
 - iii. An interior accessible route of travel on the first floor;
 - iv. An interior accessible route of travel shall not be required between stories within an individual unit;
 - v. An adaptable room that can be used as a bedroom, with a door or the casing for the installation of a door, on the first floor; and
 - vi. An accessible entranceway as set forth at P.L. 2005, c. 350 (N.J.S.A. 52:27D-311a et seq.) and the Barrier Free Subcode, N.J.A.C. 5:23-7 and N.J.A.C. 5:97-3.14, or evidence that the Borough of Alpha has collected funds from the developer sufficient to make 10 percent of the adaptable entrances in the development accessible:
 - A. Where a unit has been constructed with an adaptable entrance, upon the request of a disabled person who is purchasing or will reside in the dwelling unit, an accessible entrance shall be installed.

- B. To this end, the builder of restricted units shall deposit funds within the Borough of Alpha's affordable housing trust fund sufficient to install accessible entrances in 10 percent of the affordable units that have been constructed with adaptable entrances.
- C. The funds deposited under paragraph B. above shall be used by the Borough of Alpha for the sole purpose of making the adaptable entrance of any affordable unit accessible when requested to do so by a person with a disability who occupies or intends to occupy the unit and requires an accessible entrance.
- D. The developer of the restricted units shall submit a design plan and cost estimate for the conversion from adaptable to accessible entrances to the Construction Official of the Borough of Alpha.
- E. Once the Construction Official has determined that the design plan to convert the unit entrances from adaptable to accessible meet the requirements of the Barrier Free Subcode, N.J.A.C. 5:23-7 and N.J.A.C. 5:97-3.14, and that the cost estimate of such conversion is reasonable, payment shall be made to the Borough of Alpha's affordable housing trust fund in care of the Municipal Treasurer who shall ensure that the funds are deposited into the affordable housing trust fund and appropriately earmarked.
- F. Full compliance with the foregoing provisions shall not be required where an entity can demonstrate that it is site impracticable to meet the requirements. Determinations of site impracticability shall be in compliance with the Barrier Free Subcode, N.J.A.C. 5:23-7 and N.J.A.C. 5:97-3.14.

(c) Maximum Rents and Sales Prices

- 1. In establishing rents and sales prices of affordable housing units, the administrative agent shall follow the procedures set forth in UHAC and in COAH, utilizing the regional income limits established by COAH.
- 2. The maximum rent for restricted rental units within each affordable development shall be affordable to households earning no more than 60 percent of median income, and the average rent for restricted low- and moderate-income units shall be affordable to households earning no more than 52 percent of median income.
- 3. The developers and/or municipal sponsors of restricted rental units shall establish at least one rent for each bedroom type for both low-income and moderate-income units.
 - i. At least 10 percent of all low- and moderate-income rental units shall be affordable to households earning no more than 30 percent of median income.
 - **NOTE: N.J.S.A. 52:27D-329.1 (P.L. 2008, C. 46) includes the requirement that all municipal fair share plans provide for the reservation of at least 13% of the affordable units for very low income households, i.e. households earning 30% or less of the median income. The new statute states that the requirement

is not project-specific. Each municipality's version of this ordinance must reflect the determinations made in the Fair Share Plan as to the percentage of units necessary for very low income units in rental projects. Additional incentives to subsidize the creation of affordable housing available to very-low income households may be included in the zoning section of this ordinance or specified in a developer's or redeveloper's agreement.

- 4. The maximum sales price of restricted ownership units within each affordable development shall be affordable to households earning no more than 70 percent of median income, and each affordable development must achieve an affordability average of 55 percent for restricted ownership units; in achieving this affordability average, moderate-income ownership units must be available for at least three different prices for each bedroom type, and low-income ownership units must be available for at least two different prices for each bedroom type.
- 5. In determining the initial sales prices and rents for compliance with the affordability average requirements for restricted units other than assisted living facilities, the following standards shall be used:
 - i. A studio shall be affordable to a one-person household;
 - ii. A one-bedroom unit shall be affordable to a one and one-half person household;
 - iii. A two-bedroom unit shall be affordable to a three-person household;
 - iv. A three-bedroom unit shall be affordable to a four and one-half person household; and
 - v. A four-bedroom unit shall be affordable to a six-person household.
- 6. In determining the initial rents for compliance with the affordability average requirements for restricted units in assisted living facilities, the following standards shall be used:
 - i. A studio shall be affordable to a one-person household;
 - ii. A one-bedroom unit shall be affordable to a one and one-half person household; and
 - iii. A two-bedroom unit shall be affordable to a two-person household or to two one-person households.
- 7. The initial purchase price for all restricted ownership units shall be calculated so that the monthly carrying cost of the unit, including principal and interest (based on a mortgage loan equal to 95 percent of the purchase price and the Federal Reserve H.15 rate of interest), taxes, homeowner and private mortgage insurance and condominium or homeowner association fees do not exceed 28 percent of the eligible monthly income of the appropriate size household as determined under N.J.A.C. 5:80-26.4, as may be amended and supplemented; provided, however, that the price shall be subject to the affordability average requirement of N.J.A.C. 5:80-26.3, as may be amended and supplemented.

- 8. The initial rent for a restricted rental unit shall be calculated so as not to exceed 30 percent of the eligible monthly income of the appropriate household size as determined under N.J.A.C. 5:80-26.4, as may be amended and supplemented; provided, however, that the rent shall be subject to the affordability average requirement of N.J.A.C. 5:80-26.3, as may be amended and supplemented.
- 9. The price of owner-occupied low- and moderate-income units may increase annually based on the percentage increase in the regional median income limit for each housing region. In no event shall the maximum resale price established by the administrative agent be lower than the last recorded purchase price.
- 10. The rent of low- and moderate-income units may be increased annually based on the percentage increase in the Housing Consumer Price Index for the United States. This increase shall not exceed nine percent in any one year. Rents for units constructed pursuant to low- income housing tax credit regulations shall be indexed pursuant to the regulations governing low- income housing tax credits.
- 11. **Utilities.** Tenant-paid utilities that are included in the utility allowance shall be so stated in the lease and shall be consistent with the utility allowance approved by DCA for its Section 8 program.

The following general guidelines apply to <u>all</u> developments that contain low-and moderate-income housing units, including any currently unanticipated future developments that will provide low- and moderate-income housing units.

Section 9. Affirmative Marketing Requirements

- (a) Borough of Alpha shall adopt by resolution an Affirmative Marketing Plan, subject to approval of COAH, compliant with N.J.A.C. 5:80-26.15, as may be amended and supplemented.
- (b) The affirmative marketing plan is a regional marketing strategy designed to attract buyers and/or renters of all majority and minority groups, regardless of race, creed, color, national origin, ancestry, marital or familial status, gender, affectional or sexual orientation, disability, age or number of children to housing units which are being marketed by a developer, sponsor or owner of affordable housing. The affirmative marketing plan is also intended to target those potentially eligible persons who are least likely to apply for affordable units in that region. It is a continuing program that directs all marketing activities toward COAH Housing Region 2 and covers the period of deed restriction.
- (c) The affirmative marketing plan shall provide a regional preference for all households that live and/or work in COAH Housing Region 2 comprised of Essex, Morris, Union and Warren Counties.
- (d) The Administrative Agent designated by the Borough of Alpha shall assure the affirmative marketing of all affordable units consistent with the Affirmative Marketing Plan for the municipality.
- (e) In implementing the affirmative marketing plan, the Administrative Agent shall provide a list of counseling services to low- and moderate-income applicants on subjects such as

- budgeting, credit issues, mortgage qualification, rental lease requirements, and landlord/tenant law.
- (f) The affirmative marketing process for available affordable units shall begin at least four months prior to the expected date of occupancy.
- (g) The costs of advertising and affirmative marketing of the affordable units shall be the responsibility of the developer, sponsor or owner, unless otherwise determined or agreed to by Borough of Alpha.

Section 10. Occupancy Standards

- (a) In referring certified households to specific restricted units, to the extent feasible, and without causing an undue delay in occupying the unit, the Administrative Agent shall strive to:
 - 1. Provide an occupant for each bedroom;
 - 2. Provide children of different sex with separate bedrooms; and
 - 3. Prevent more than two persons from occupying a single bedroom.
- (b) Additional provisions related to occupancy standards (if any) shall be provided in the municipal Operating Manual.

Section 11. Control Periods for Restricted Ownership Units and Enforcement Mechanisms

- (a) Control periods for restricted ownership units shall be in accordance with N.J.A.C. 5:80-26.5, as may be amended and supplemented, and each restricted ownership unit shall remain subject to the requirements of this Ordinance until the Borough of Alpha elects to release the unit from such requirements however, and prior to such an election, a restricted ownership unit must remain subject to the requirements of N.J.A.C. 5:80-26.1, as may be amended and supplemented, for at least 30 years.
- (b) The affordability control period for a restricted ownership unit shall commence on the date the initial certified household takes title to the unit.
- (c) Prior to the issuance of the initial certificate of occupancy for a restricted ownership unit and upon each successive sale during the period of restricted ownership, the administrative agent shall determine the restricted price for the unit and shall also determine the non-restricted, fair market value of the unit based on either an appraisal or the unit's equalized assessed value.
- (d) At the time of the first sale of the unit, the purchaser shall execute and deliver to the Administrative Agent a recapture note obligating the purchaser (as well as the purchaser's heirs, successors and assigns) to repay, upon the first non-exempt sale after the unit's release from the requirements of this Ordinance, an amount equal to the difference between the unit's non-restricted fair market value and its restricted price, and the recapture note shall be secured by a recapture lien evidenced by a duly recorded mortgage on the unit.

- (e) The affordability controls set forth in this Ordinance shall remain in effect despite the entry and enforcement of any judgment of foreclosure with respect to restricted ownership units.
- (f) A restricted ownership unit shall be required to obtain a Continuing Certificate of Occupancy or a certified statement from the Construction Official stating that the unit meets all code standards upon the first transfer of title that follows the expiration of the applicable minimum control period provided under N.J.A.C. 5:80-26.5(a), as may be amended and supplemented.

Section 12. Price Restrictions for Restricted Ownership Units, Homeowner Association Fees and Resale Prices

Price restrictions for restricted ownership units shall be in accordance with N.J.A.C. 5:80-26.1, as may be amended and supplemented, including:

- (a) The initial purchase price for a restricted ownership unit shall be approved by the Administrative Agent.
- (b) The Administrative Agent shall approve all resale prices, in writing and in advance of the resale, to assure compliance with the foregoing standards.
- (c) The method used to determine the condominium association fee amounts and special assessments shall be indistinguishable between the low- and moderate-income unit owners and the market unit owners.
- (d) The owners of restricted ownership units may apply to the Administrative Agent to increase the maximum sales price for the unit on the basis of capital improvements. Eligible capital improvements shall be those that render the unit suitable for a larger household or the addition of a bathroom.

Section 13. Buyer Income Eligibility

- (a) Buyer income eligibility for restricted ownership units shall be in accordance with N.J.A.C. 5:80-26.1, as may be amended and supplemented, such that low-income ownership units shall be reserved for households with a gross household income less than or equal to 50 percent of median income and moderate-income ownership units shall be reserved for households with a gross household income less than 80 percent of median income.
- (b) The Administrative Agent shall certify a household as eligible for a restricted ownership unit when the household is a low-income household or a moderate-income household, as applicable to the unit, and the estimated monthly housing cost for the particular unit (including principal, interest, taxes, homeowner and private mortgage insurance and condominium or homeowner association fees, as applicable) does not exceed 33 percent of the household's certified monthly income.

Section 14. Limitations on indebtedness secured by ownership unit; subordination

- (a) Prior to incurring any indebtedness to be secured by a restricted ownership unit, the administrative agent shall determine in writing that the proposed indebtedness complies with the provisions of this section.
- (b) With the exception of original purchase money mortgages, during a control period neither an owner nor a lender shall at any time cause or permit the total indebtedness secured by a restricted ownership unit to exceed 95 percent of the maximum allowable resale price of that unit, as such price is determined by the administrative agent in accordance with N.J.A.C.5:80-26.6(b).

Section 15. Control Periods for Restricted Rental Units

- (a) Control periods for restricted rental units shall be in accordance with N.J.A.C. 5:80-26.11, as may be amended and supplemented, and each restricted rental unit shall remain subject to the requirements of this Ordinance until the Borough of Alpha elects to release the unit from such requirements pursuant to action taken in compliance with N.J.A.C. 5:80-26.1, as may be amended and supplemented, and prior to such an election, a restricted rental unit must remain subject to the requirements of N.J.A.C. 5:80-26.1, as may be amended and supplemented, for at least 30 years.
- (b) Deeds of all real property that include restricted rental units shall contain deed restriction language. The deed restriction shall have priority over all mortgages on the property, and the deed restriction shall be filed by the developer or seller with the records office of the County of Warren. A copy of the filed document shall be provided to the Administrative Agent within 30 days of the receipt of a Certificate of Occupancy.
- (c) A restricted rental unit shall remain subject to the affordability controls of this Ordinance, despite the occurrence of any of the following events:
 - 1. Sublease or assignment of the lease of the unit;
 - 2. Sale or other voluntary transfer of the ownership of the unit; or
 - 3. The entry and enforcement of any judgment of foreclosure.

Section 16. Price Restrictions for Rental Units; Leases

- (a) A written lease shall be required for all restricted rental units, except for units in an assisted living residence, and tenants shall be responsible for security deposits and the full amount of the rent as stated on the lease. A copy of the current lease for each restricted rental unit shall be provided to the Administrative Agent.
- (b) No additional fees or charges shall be added to the approved rent (except, in the case of units in an assisted living residence, to cover the customary charges for food and services) without the express written approval of the Administrative Agent.
- (c) Application fees (including the charge for any credit check) shall not exceed five percent of the monthly rent of the applicable restricted unit and shall be payable to the

Administrative Agent to be applied to the costs of administering the controls applicable to the unit as set forth in this Ordinance.

Section 17. Tenant Income Eligibility

- (a) Tenant income eligibility shall be in accordance with N.J.A.C. 5:80-26.13, as may be amended and supplemented, and shall be determined as follows:
 - 1. Very low-income rental units shall be reserved for households with a gross household income less than or equal to 30 percent of median income.
 - 2. Low-income rental units shall be reserved for households with a gross household income less than or equal to 50 percent of median income.
 - 3. Moderate-income rental units shall be reserved for households with a gross household income less than 80 percent of median income.
- (b) The Administrative Agent shall certify a household as eligible for a restricted rental unit when the household is a very low-income, low-income household or a moderate-income household, as applicable to the unit, and the rent proposed for the unit does not exceed 35 percent (40 percent for age-restricted units) of the household's eligible monthly income as determined pursuant to N.J.A.C. 5:80-26.16, as may be amended and supplemented; provided, however, that this limit may be exceeded if one or more of the following circumstances exists:
 - 1. The household currently pays more than 35 percent (40 percent for households eligible for age-restricted units) of its gross household income for rent, and the proposed rent will reduce its housing costs;
 - 2. The household has consistently paid more than 35 percent (40 percent for households eligible for age-restricted units) of eligible monthly income for rent in the past and has proven its ability to pay;
 - 3. The household is currently in substandard or overcrowded living conditions;
 - 4. The household documents the existence of assets with which the household proposes to supplement the rent payments; or
 - 5. The household documents proposed third-party assistance from an outside source such as a family member in a form acceptable to the Administrative Agent and the owner of the unit.
- (c) The applicant shall file documentation sufficient to establish the existence of the circumstances in (b)1 through 5 above with the Administrative Agent, who shall counsel the household on budgeting.

Section 18. Administration

(a) The position of Municipal Housing Liaison (MHL) for Borough of Alpha is established by this ordinance. The Borough Council shall make the actual appointment of the MHL by means of a resolution.

- 1. The MHL must be either a full-time or part-time employee of Borough of Alpha.
- 2. The person appointed as the MHL must be reported to COAH for approval.
- 3. The MHL must meet all COAH requirements for qualifications, including initial and periodic training.
 - **NOTE: if the MHL position is one that will always be included in the job description for a particular position in the local staff, e.g. Township Clerk, that position can be named in this ordinance.
- 4. The Municipal Housing Liaison shall be responsible for oversight and administration of the affordable housing program for the Borough of Alpha, including the following responsibilities which may not be contracted out to the Administrative Agent:
 - i. Serving as the municipality's primary point of contact for all inquiries from the State, affordable housing providers, Administrative Agents and interested households;
 - ii. The implementation of the Affirmative Marketing Plan and affordability controls.
 - iii. When applicable, supervising any contracting Administrative Agent.
 - iv. Monitoring the status of all restricted units in the Borough of Alpha's Fair Share Plan;
 - v. Compiling, verifying and submitting annual reports as required by COAH;
 - vi. Coordinating meetings with affordable housing providers and Administrative Agents, as applicable; and
 - vii. Attending continuing education opportunities on affordability controls, compliance monitoring and affirmative marketing as offered or approved by COAH.
- (b) The Borough of Alpha shall designate by resolution of the Borough Council, subject to the approval of COAH, one or more Administrative Agents to administer newly constructed affordable units in accordance with N.J.A.C. 5:96, N.J.A.C. 5:97 and UHAC.
- (c) An Operating Manual shall be provided by the Administrative Agent(s) to be adopted by resolution of the governing body and subject to approval of COAH. The Operating Manuals shall be available for public inspection in the Office of the Municipal Clerk and in the office(s) of the Administrative Agent(s).
 - **NOTE: If it is decided that an employee of the municipality will act as administrative agent or if the Housing Affordability Service (HAS) of the Agency is selected, the determination of such can be included in this ordinance.
- (d) The Administrative Agent shall perform the duties and responsibilities of an administrative agent as are set forth in UHAC and which are described in full detail in the Operating Manual, including those set forth in N.J.A.C. 5:80-26.14, 16 and 18 thereof, which includes:
 - 1. Attending continuing education opportunities on affordability controls, compliance monitoring, and affirmative marketing as offered or approved by COAH;

- 2. Affirmative Marketing;
- 2. Household Certification;
- 3. Affordability Controls;
- 4. Records retention;
- 5. Resale and re-rental;
- 6. Processing requests from unit owners; and
- 7. Enforcement, though the ultimate responsibility for retaining controls on the units rests with the municipality.
- 8. The Administrative Agent shall have authority to take all actions necessary and appropriate to carry out its responsibilities, hereunder.

Section 19. Enforcement of Affordable Housing Regulations

- (a) Upon the occurrence of a breach of any of the regulations governing the affordable unit by an Owner, Developer or Tenant the municipality shall have all remedies provided at law or equity, including but not limited to foreclosure, tenant eviction, municipal fines, a requirement for household recertification, acceleration of all sums due under a mortgage, recoupment of any funds from a sale in the violation of the regulations, injunctive relief to prevent further violation of the regulations, entry on the premises, and specific performance.
- (b) After providing written notice of a violation to an Owner, Developer or Tenant of a lowor moderate-income unit and advising the Owner, Developer or Tenant of the penalties for such violations, the municipality may take the following action against the Owner, Developer or Tenant for any violation that remains uncured for a period of 60 days after service of the written notice:
 - 1. The municipality may file a court action pursuant to N.J.S.A. 2A:58-11 alleging a violation, or violations, of the regulations governing the affordable housing unit. If the Owner, Developer or Tenant is found by the court to have violated any provision of the regulations governing affordable housing units the Owner, Developer or Tenant shall be subject to one or more of the following penalties, at the discretion of the court:
 - i. A fine of not more than [*insert amount*] or imprisonment for a period not to exceed 90 days, or both. Each and every day that the violation continues or exists shall be considered a separate and specific violation of these provisions and not as a continuing offense;
 - ii. In the case of an Owner who has rented his or her low- or moderate-income unit in violation of the regulations governing affordable housing units, payment into the Borough of Alpha Affordable Housing Trust Fund of the gross amount of rent illegally collected;

- iii. In the case of an Owner who has rented his or her low- or moderate-income unit in violation of the regulations governing affordable housing units, payment of an innocent tenant's reasonable relocation costs, as determined by the court.
- 2. The municipality may file a court action in the Superior Court seeking a judgment, which would result in the termination of the Owner's equity or other interest in the unit, in the nature of a mortgage foreclosure. Any judgment shall be enforceable as if the same were a judgment of default of the First Purchase Money Mortgage and shall constitute a lien against the low- and moderate-income unit.
- (c) Such judgment shall be enforceable, at the option of the municipality, by means of an execution sale by the Sheriff, at which time the low- and moderate-income unit of the violating Owner shall be sold at a sale price which is not less than the amount necessary to fully satisfy and pay off any First Purchase Money Mortgage and prior liens and the costs of the enforcement proceedings incurred by the municipality, including attorney's fees. The violating Owner shall have the right to possession terminated as well as the title conveyed pursuant to the Sheriff's sale.
- The proceeds of the Sheriff's sale shall first be applied to satisfy the First Purchase (d) Money Mortgage lien and any prior liens upon the low- and moderate-income unit. The excess, if any, shall be applied to reimburse the municipality for any and all costs and expenses incurred in connection with either the court action resulting in the judgment of violation or the Sheriff's sale. In the event that the proceeds from the Sheriff's sale are insufficient to reimburse the municipality in full as aforesaid, the violating Owner shall be personally responsible for and to the extent of such deficiency, in addition to any and all costs incurred by the municipality in connection with collecting such deficiency. In the event that a surplus remains after satisfying all of the above, such surplus, if any, shall be placed in escrow by the municipality for the Owner and shall be held in such escrow for a maximum period of two years or until such earlier time as the Owner shall make a claim with the municipality for such. Failure of the Owner to claim such balance within the two-year period shall automatically result in a forfeiture of such balance to the municipality. Any interest accrued or earned on such balance while being held in escrow shall belong to and shall be paid to the municipality, whether such balance shall be paid to the Owner or forfeited to the municipality.
- (e) Foreclosure by the municipality due to violation of the regulations governing affordable housing units shall not extinguish the restrictions of the regulations governing affordable housing units as the same apply to the low- and moderate-income unit. Title shall be conveyed to the purchaser at the Sheriff's sale, subject to the restrictions and provisions of the regulations governing the affordable housing unit. The Owner determined to be in violation of the provisions of this plan and from whom title and possession were taken by means of the Sheriff's sale shall not be entitled to any right of redemption.
- (f) If there are no bidders at the Sheriff's sale, or if insufficient amounts are bid to satisfy the First Purchase Money Mortgage and any prior liens, the municipality may acquire title to the low- and moderate-income unit by satisfying the First Purchase Money Mortgage and any prior liens and crediting the violating owner with an amount equal to the difference between the First Purchase Money Mortgage and any prior liens and costs of the

enforcement proceedings, including legal fees and the maximum resale price for which the low- and moderate-income unit could have been sold under the terms of the regulations governing affordable housing units. This excess shall be treated in the same manner as the excess which would have been realized from an actual sale as previously described.

- (g) Failure of the low- and moderate-income unit to be either sold at the Sheriff's sale or acquired by the municipality shall obligate the Owner to accept an offer to purchase from any qualified purchaser which may be referred to the Owner by the municipality, with such offer to purchase being equal to the maximum resale price of the low- and moderate-income unit as permitted by the regulations governing affordable housing units.
- (h) The Owner shall remain fully obligated, responsible and liable for complying with the terms and restrictions of governing affordable housing units until such time as title is conveyed from the Owner.

Section 20. Appeals

Appeals from all decisions of an Administrative Agent designated pursuant to this Ordinance shall be filed in writing with the Executive Director of COAH.

REPEALER

All Ordinances or parts of Ordinances inconsistent herewith are repealed as to such inconsistencies.

SEVERABILITY

If any section, subsection, sentence, clause, phrase or portion of this ordinance is for any reason held invalid or unconstitutional by any court of competent jurisdiction, such portion shall be deemed a separate, distinct and independent provision, and such holding shall not affect the validity of the remaining portions thereof.

EFFECTIVE DATE

This ordinance shall take effect upon passage and publication as provided by law.

First Draft, August 31, 2010

RESOLUTION APPOINTING A MUNICIPAL HOUSING LIAISON

WHEREAS, the Governing Body of the Borough of Alpha petitioned the Council on

Affordable Housing (COAH) for substantive certification of its Housing Element and Fair Share

Plan on June 7, 2010; and

WHEREAS, the Borough of Alpha's Fair Share Plan promotes an affordable housing

program pursuant to the Fair Housing Act (N.J.S.A. 52:27D-301, et. seq.) and COAH's Third

Round Substantive Rules (N.J.A.C. 5:94-1, et. seq.); and

WHEREAS, pursuant to N.J.A.C. 5:94-7 and N.J.A.C. 5:80-26.1 et. seq., the Borough of

Alpha is required to appoint a Municipal Housing Liaison for the administration of the Borough

of Alpha's affordable housing program to enforce the requirements of N.J.A.C. 5:94-7 and

N.J.A.C. 5:80-26.1 et. seq.; and

WHEREAS, the Borough of Alpha has amended Chapter 7 entitled Administration of

Government to provide for the appointment of a Municipal Housing Liaison to administer the

Borough of Alpha's affordable housing program.

NOW THEREFORE BE IT RESOLVED, by the Governing Body of the Borough of

Alpha in the County of Warren, and the State of New Jersey that [to be determined] is hereby

appointed by the Governing Body of the Borough of Alpha as the Municipal Housing Liaison for

the administration of the affordable housing program, pursuant to and in accordance with

Sections [insert numbers] of the Borough of Alpha's Code.

Laurie Courter-Barton Municipal Clerk

_

ORDINANCE CREATING THE POSITION of MUNICIPAL HOUSING LIAISON

ORDINANCE NO	ORDIN	IANCE NO.	-
--------------	-------	-----------	---

AN ORDINANCE TO CREATE THE POSITION OF MUNICIPAL HOUSING LIAISON FOR THE PURPOSE OF ADMINISTERING THE BOROUGH OF ALPHA'S AFFORDABLE HOUSING PROGRAM PURSUANT TO THE FAIR HOUSING ACT.

BE IT ORDAINED by the *Borough Council* of *Alpha Borough* in the County of *Warren* and State of New Jersey that the following amendments be made to Chapter 7 of the Code of the Borough of Alpha:

Section 1. Purpose.

The purpose of this article is to create the administrative mechanisms needed for the execution of *the Borough of Alpha's* responsibility to assist in the provision of affordable housing pursuant to the Fair Housing Act of 1985.

Section 2. Definitions.

As used in this article, the following terms shall have the meanings indicated:

MUNICIPAL HOUSING LIAISON – The employee charged by the governing body with the responsibility for oversight and administration of the affordable housing program for *the Borough of Alpha*.

ADMINISTRATIVE AGENT — The entity responsible for administering the affordability controls of some or all units in the affordable housing program for *the Borough of Alpha* to ensure that the restricted units under administration are affirmatively marketed and sold or rented, as applicable, only to low- and moderate-income households.

Section 3. Establishment of Municipal Housing Liaison position and compensation; powers and duties.

- A. Establishment of position of Municipal Housing Liaison. There is hereby established the position of Municipal Housing Liaison for *the Borough of Alpha*.
- B. Subject to the approval of the Council on Affordable Housing (COAH), the Municipal Housing Liaison shall be appointed by the Governing Body and may be a full or part time municipal employee.
- C. The Municipal Housing Liaison shall be responsible for oversight and administration of the affordable housing program for the Borough of Alpha

including the following responsibilities which may not be contracted out, exclusive of item 6 which may be contracted out:

- (1) Serving as *the Borough of Alpha*'s primary point of contact for all inquiries from the State, affordable housing providers, Administrative Agents, and interested households;
- (2) Monitoring the status of all restricted units in *the Borough of Alpha's* Fair Share Plan;
- (3) Compiling, verifying, and submitting annual reports as required by COAH;
- (4) Coordinating meetings with affordable housing providers and Administrative Agents, as applicable;
- (5) Attending continuing education opportunities on affordability controls, compliance monitoring, and affirmative marketing as offered or approved by COAH;
- (6) If applicable, serving as the Administrative Agent for some or all of the restricted units in *the Borough of Alpha* as described in F. below.
- D. Subject to approval by COAH, the Borough of Alpha may contract with or authorize a consultant, authority, government or any agency charged by the Governing Body, which entity shall have the responsibility of administering the affordable housing program of the Borough of Alpha, except for those responsibilities which may not be contracted out pursuant to subsection C above. If the Borough of Alpha contracts with another entity to administer all or any part of the affordable housing program, including the affordability controls and Affirmative Marketing Plan, the Municipal Housing Liaison shall supervise the contracting Administrative Agent.
- E. Compensation. Compensation shall be fixed by the Governing Body at the time of the appointment of the Municipal Housing Liaison.

Section 4. Severability.

If any section, subsection, paragraph, sentence or other part of this Ordinance is adjudged unconstitutional or invalid, such judgment shall not affect or invalidate the remainder of this Ordinance, but shall be confined in its effect to the section, subsection, paragraph, sentence or other part of this Ordinance directly involved in the controversy in which said judgment shall have been rendered and all other provisions of this Ordinance shall remain in full force and effect.

Section 5. Inconsistent Ordinances Repealed.

All ordinances or parts of ordinances which are inconsistent with the provisions of this ordinance are hereby repealed, but only to the extent of such inconsistencies.

Section 6. Effective Date.

This Ordinance shall take effect immediately upon final adoption and publication in the manner prescribed by law.

Adopted: (Insert date)	
ATTEST:	APPROVED:
xxxxxxxxxxxx	Xxxxxxxxxxxx
Municipal Clerk	Mayor

ZONING FOR INCLUSIONARY DEVELOPMENT (N.J.A.C. 5:97-6.4)

(Submit separate checklist for each site or zone)

General Description

Municipality/County: <u>Alpha Borous</u>	zh, Warren County				
Project Name/Zoning Designation:	The Grande @ Parkvi	ew Esta	<u>tes</u>		
Block(s) and Lot(s): Bl. 96, Lot 5					
Total acreage: <u>25.4</u> Proposed density (nits/gros	s acre): <u>4.25</u>		
Affordable Units Proposed: 16					
Family: <u>16</u>	Sale: <u>16</u>		Rental:	_	
Very low-income units	s: <u>0</u> Sale:		Rental:	_	
Age-Restricted: 0	Sale:		Rental:	_	
Market-Rate Units Anticipated: 92					
Non-Residential Development Anti-	cipated (in square feet)	, if appl	licable: <u>n/a</u>		
Will the proposed development be State-owned property or be located		-			_
Bonuses for affordable units, if appl	licable:				
Rental bonuses as per N.J.A.C.	5:97-3.5:	<u>0</u>			
Rental bonuses as per N.J.A.C.	5:97-3.6(a):	<u>0</u>			
Very low income bonuses as per	r <u>N.J.A.C.</u> 5:97-3.7 ¹ :	<u>0</u>			
Smart growth bonuses as per N.	<u>J.A.C</u> . 5:97-3.18:	<u>0</u>			
Redevelopment bonuses as per <u>l</u>	N.J.A.C. 5:97-3.19:	<u>0</u>			
Compliance bonuses as per N.J.	<u>A.C</u> . 5:97-3.17:	<u>0</u>			
Date inclusionary zoning ad	opted: <u>11/26/2002</u>	Date	development	approvals	granted:
<u>10/18/06</u>					

Information and Documentation Required with Petition

		ect/Program Information Form (previously known as Project/Program Monitoring Form. If relying on iously submitted 2007 monitoring and/or subsequent CTM update, check here \boxtimes in lieu of submitting forms.)
		ft or adopted zoning or land use ordinance, which includes the affordable housing requirement minimum presumptive density for the site/zone.
	-	hies of \underline{all} decisions made on applications for affordable housing development subsequent to ption of the current zoning
If p	aym	ents in lieu of on-site construction of the affordable units is an option, submit:
		Proposed or adopted ordinance establishing the amount of the payments
		Spending plan
A g	ener	al description of the site or zone, including:
	\boxtimes	Name and address of owner
		Name and address of developer(s)
		Subject property street location
		Indicate if urban center or workforce housing census tract
	\boxtimes	Previous zoning designation and date previous zoning was adopted
	\boxtimes	Current zoning and date current zoning was adopted
	\boxtimes	Description of any changes to bulk standards intended to accommodate the proposed densities
	\boxtimes	Tax maps showing the location of site(s) with legible dimensions (electronic if available)
A d	escr	iption of the suitability of the site, including:
		Description of surrounding land uses
		Demonstration that the site has street access
		Planning Area and/or Special Resource Area designation(s) i.e., PA1, PA2, PA3, PA4, PA5, CAFRA, Pinelands, Highlands, Meadowlands, etc., including a discussion on consistency with the State Development and Redevelopment Plan (SDRP) and/or other applicable special resource area master plans
		Demonstration that there is or will be adequate water capacity per $\underline{\text{N.J.A.C.}}$ 5:97-1.4 or that the site is subject to a durational adjustment per $\underline{\text{N.J.A.C.}}$ 5:97-5.4
		Demonstration that there is or will be adequate sewer capacity per $\underline{\text{N.J.A.C.}}$ 5:97-1.4 or that the site is subject to a durational adjustment per $\underline{\text{N.J.A.C.}}$ 5:97-5.4
		iption (including maps if applicable) of any anticipated impacts that result from the following mental constraints:
		Wetlands and buffers
		Steep slopes
		Flood plain areas

Stream classification and buffers
Historic or architecturally important site/district
Contaminated site(s); proposed or designated brownfield site
Based on the above, a quantification of buildable and non-buildable acreage
Agreements with developers or approvals for development of specific property, which sha include:
Number, tenure and type of units
Compliance with N.J.A.C. 5:97-9 and UHAC
Progress points at which the developer shall coordinate with the Municipal Housing Liaison
Information and Documentation Required Prior to Marketing the Completed Units
Resolution or executed contract designating an experienced Administrative Agent, and a statement of his/her qualifications, in accordance with N.J.A.C. 5:96-18
Adopted operating manual that includes a description of program procedures and administration of a statement indicating that the Administrative Agent designated to run the program uses a COAF approved manual
☐ An affirmative marketing plan in accordance with UHAC
Zoning Narrative Section

¹ Pursuant to PL 2008 c.46, Very Low-Income bonuses may only be granted for very low-income units that exceed 13 percent of the of the housing units made available for occupancy by low-income and moderate income households.

Zoning Narrative Section The Grande @ Parkview Estates Borough of Alpha, Warren County Block 96, Lot 5

General Site and Zone Description

The site that is the subject of inclusionary zoning is owned and will be developed by D.R. Horton, Inc., with an address of 700 Eastgate Drive, Suite 110, Mt. Laurel, NJ 08054. The subject property, known as Block 96, Lot 5, is located in the southern portion of the Borough along the east side of County Route 519, a portion known locally as 3rd Avenue and a portion known locally as Springtown Road.

The subject site was previously zoned for single family residential development, but was rezoned to AH Affordable Housing in November of 2002. The zoning permits a maximum gross density of 4.5 units per acre or a maximum of 108 units, whichever is less. A variety of units types are permitted at varying net resulting densities, with a minimum required set aside of 15% of the units as affordable (20% in the case of rentals) in accordance with the rules that were in place at that time. The bulk standards applicable to the zone were implemented to effectively allow for development at the gross density permitted.

Please see the attached aerial photo exhibit that shows a 2007 aerial photograph of the site and surroundings. Note that the exhibit shows the layout of the subdivision, as the final subdivision map was filed with the Warren County Clerk and the lots legally exist at this time. Construction could begin with application for building permits for individual dwellings at the developer's whim.

Site Suitability

The subject site is bordered by Pohatcong Township on the east and south boundaries and by existing single family detached residential development on the north and west boundaries. The land bordering the project in Pohatcong is developed as a school and is owned by the Pohatcong Board of Eduction.

The proposed development will be accessed from County Route 519 via two new public streets.

The subject site is designated as Planning Area 1, the Metropolitan Planning Area, on the Resource Planning and Management Map of the New Jersey State Plan. The development proposed is consistent with the policies of the State Plan in that it provides compact development in an area where existing infrastructure exists to support it.

The site has access to public sewer and water, as outlined in the attached resolution of approval.

Anticipated Impacts from Environmental Constraints

The development proposed by D.R. Horton has all approvals required for construction, including any permits required from the New Jersey Department of Environmental Protection. The site is a relatively flat farm field that has no wetlands, no steep slopes, no flood plains or streams and is not a critical environmental or historic site. The buildable acreage of the site is 25.4 acres.

Agreements with Developers and Approvals

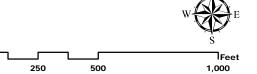
The proposed development received an amended preliminary and final approval from the Borough of Alpha Planning Board as detailed in a memorializing resolution dated October 18, 2006. The final subdivision map has been filed with the Warren County Clerk's office and all lots legally exist as of today.





The Grande @ Parkview Boundary

Municipal Boundary



§ 410-16 AH Affordable Housing Zone.

[Amended 11-26-2002 by Ord. No. 02-11]

A. Purpose.

- (1) The purpose of the AH District is to create a realistic opportunity for affordable housing to be constructed in the Borough of Alpha in accordance with the rules set forth by COAH. Special standards and procedures applicable to the AH District only are set forth herein to expedite the production of the affordable housing.
- (2) Any provision of this chapter or any other ordinance which is in conflict with this section and which imposes restrictions or limitations not otherwise required for health and safety, shall be inapplicable to the AH Zone.

<u>B.</u> Application procedures.

- (1) The applicant shall submit all plans and documents to the Board for review and approval as required by Chapter 350, Subdivision of Land, Chapter 315, Site Plan Review, or any more recently enacted ordinance similarly entitled, as applicable. The Board shall distribute the plans to those agencies required by law to review and/or approve development plans and to all other municipal agencies which normally review development plans. The failure of a municipal agency to submit a report to the Board shall not extend the time for review and action by the Board.
- (2) The technical advisors to the Board shall review the complete application for technical compliance and shall convey comments directly to the applicant's advisors in advance of the public hearing so that at the time of the public hearing the applicant will have had sufficient opportunity to resolve any technical problems associated with the submission. Daytime meetings shall be scheduled at the request of the applicant between the Board's technical advisors and the applicant's advisors for this purpose.
- (3) The Board shall hold a public hearing in accordance with N.J.S.A. 40:55D-46 on the application. The Board shall take action on the application within 95 days from the date of submission of a complete application for preliminary or for simultaneous preliminary and final approval. If a subsequent final approval is sought, action on the final plan shall be taken by the Board within 30 days of the date a complete application is submitted.

 (4) The applicant is encouraged to submit a concept plan for informal review by the Board pursuant to N.L.S.A. 40:55D-10.1 prior to the preparation of a preliminary.
- (4) The applicant is encouraged to submit a concept plan for informal review by the Board pursuant to N.J.S.A. 40:55D-10.1 prior to the preparation of a preliminary development plan.

 (5) The development plans submitted shall contain all of the information required by
- (5) The development plans submitted shall contain all of the information required by ordinance for the preparation of a site plan and/or a subdivision, as applicable, except that the Board may exempt the applicant from the requirement to submit full environmental, traffic and community impact statements, provided that the applicant submits specific data requested by the Board to facilitate its review which shall include, as a minimum, wetlands and stream encroachment analyses, if applicable, intersection studies and school population projections.

C. Permitted uses.

(1) Principal uses.

(a) One-family detached dwellings at a net density not to exceed four dwelling units per acre.

- (b) One-family attached dwellings, townhouses [as defined hereinafter at Subsection $\underline{H}(2)$], and twin (or side-by-side two-family) dwellings at a net density not to exceed six dwelling units per acre.
- (c) Multifamily dwellings containing up to four dwelling units each at a net density not to exceed 12 dwelling units per acre.
- (d) Senior citizen housing in any of the above-listed housing types.
- (e) Public or private parks and playgrounds.
- (f) Public or private recreation buildings and facilities.
- (g) Public or private schools and day-care facilities.
- (2) Accessory uses and structures.
 - (a) Garages and off-street parking facilities.
 - (b) Storage and maintenance buildings.
 - (c) Customary accessory structures approved as part of the site plan for the development, including fences, walls, lampposts, trellises and the like, and customary utility structures.
 - (d) Signs in accordance with Article VII of this chapter.
- D. Development, density and bulk requirements.
- (1) Development requirements. Development in the AH Zone shall be served by public water and sewerage systems.
- (2) Density. The permitted gross density of development on the tract shall not exceed 4.5 dwelling units per acre or 108 units, whichever is less.
- (3) Setback requirements for townhouses and multifamily dwellings only:
 - (a) There shall be the following minimum distances between buildings:
 - [1] Windowless wall to windowless wall: 20 feet.
 - [2] Window wall to windowless wall: 25 feet.
 - [3] Window wall to window wall:
 - [a] Front to front: 60 feet.
 - [b] Rear to rear: 50 feet.
 - [c] End to end: 30 feet.

Note: The Board may reduce the above distances by not more than 1/3 if there is an angle of 20° or more between buildings and if extensive landscaping or buffers are placed between buildings in the areas where the above distances are reduced.

- [4] Any building face to local street curbface or edge of pavement: 30 feet.
- [5] Any building face to collector street curbface or edge of pavement: 40
- [6] Any building face to arterial street curbface or edge of pavement: 50 feet.
- [7] Any building face except garage face to common parking area: 12 feet.
- [8] Garage face to common parking area: 20 feet.

Note: Where a building abuts a parking lot (other than parallel parking), the above setbacks shall be measured excluding the parking spaces.

(b) In no case shall a building or garage face be closer than 20 feet to any street right-of-way.

- (4) Area and setback requirements for twin (or side-by-side two-family) dwellings and one-family attached dwellings only:
 - (a) Minimum lot area allocated: 3,200 square feet per unit.
 - (b) Minimum lot width allocated: 40 feet per unit.
 - (c) Minimum front yard: 20 feet.
 - (d) Minimum rear yard: 20 feet.
 - (e) Minimum distance between buildings: 25 feet end to end.
 - (f) Twin (or side-by-side two-family) dwellings and one-family attached dwellings need not be located on subdivided individual lots, provided that said units shall be designed to be subdividable in conformance with the above standards. Plans shall be submitted demonstrating that such a subdivision is feasible. Such demonstration shall be in the form of a drawing showing all potential lot lines and lot dimensions and setbacks.
- (5) Area and setback requirements, one-family dwellings:
 - (a) Lot area. No individual lot shall contain less than 6,000 square feet nor have a lot width of less than 60 feet and a lot depth of less than 100 feet.
 - (b) Building setbacks:
 - [1] Front yard: 20 feet.
 - [2] Rear yard: 35 feet. A deck is permitted to be constructed within the required rear yard, provided its width is less than or equal to 1/3 of the lot width, and its setback from the rear lot line is at least 20 feet.
 - [3] Side yards: 10 feet each.
 - [4] Where individual lots are not being subdivided, yards shall be created for each building such that a subdivision could occur and all lots and buildings would conform to the area and setback requirements set forth herein. Plans shall be submitted demonstrating that such a subdivision is feasible. Such demonstration shall be in the form of a drawing showing all potential lot lines and lot dimensions and setbacks.
- (6) Coverage. The maximum coverage by buildings in the portion of the tract used to compute the net density shall not exceed 25%. The maximum coverage by all impervious surfaces, including buildings, shall not exceed 60%.
- (7) Buffer areas. No building, driveway or parking area shall be located within 50 feet of any tract boundary line, except that this requirement shall not apply to a tract boundary abutting an existing railroad right-of-way or publicly owned land. Buildings may be located at distances less than 50 feet, but not less than the required setback, provided that a buffer consisting of plantings, berms or fences is provided between the building and the tract boundary line.
- (8) Building height. No building shall exceed 2.5 stories in height, nor shall any building exceed 35 feet in height.
- (9) Minimum floor area for individual units:
 - (a) One bedroom: 550 square feet.
 - (b) Two bedroom: 660 square feet.
 - (c) Three bedroom: 850 square feet.

- E. Parking requirements.
- (1) Parking shall be provided for all residential uses in accordance with the Residential Site Improvement Standards (N.J.A.C. 5:21).
- (2) Parking spaces in common parking areas shall be located within 250 feet of the dwelling unit served.
- (3) All required parking shall be provided off-street, except that nothing herein shall be construed to prohibit additional nonrequired, on-street parallel parking spaces, provided the street width is appropriately designed.
- <u>F.</u> Affordable housing requirements. Affordable housing units are required to be constructed in accordance with the following:
- (1) Number. All developments in the AH Zone shall be required to provide affordable housing at the rate in accordance with the following:

Housing Type	Rate
One-family dwelling	15%
All other housing types:	
Sale units	20%
Rental units	15%

If the percentage of affordable housing units required to be provided yields a fraction of 0.5 or more, the number shall be rounded up to the next whole number.

- (2) Types and locations of affordable housing units. The affordable housing units shall reflect at least two of the housing types represented in the development as a whole (for example, townhouses and one-family dwellings), unless only one type of market-priced housing unit is constructed. The locations of all affordable housing units shall be designated on the site plan.
- (3) Phasing. In each inclusionary development, affordable housing shall be constructed in accordance with the following phasing schedule:

Percentage of Total Market Housing Unit Certificates of Occupancy	Minimum Percentage of Affordable Housing Unit Certificates of Occupancy
25%	0%
25% plus 1 unit	10%
50%	50%
75%	75%
90%	100%
100%	100%

(4) Affordability requirements. The affordable housing units constructed shall comply in all respects with the requirements of the Borough's Affordable Housing Ordinance and COAH's Substantive Rules (N.J.A.C. 5:93-1 et seq.)

- (5) Administration and marketing costs. The developer shall assume all of the costs of administering the terms of the Affordable Housing Ordinance (through a third-party affordable housing administration agency selected by the Borough) as well as the costs of implementing the Affirmative Marketing Plan for the affordable housing units in the development.
- (6) Condominium and homeowners' association fees. Condominium and homeowners' association fees shall be fairly assessed based on the square footage of units for both market and affordable housing units of the same type. The rate for all condominium and homeowners' association fees for the affordable housing units shall be 100% of the rate for the market units of the same type, and this rate shall be reflected in the computation of the affordable sales prices.
- (7) Subsidies. Government subsidies may be used at the discretion of the applicant to fulfill the requirements of this section. The lack of said subsidies shall in no way alter or diminish the affordable housing requirements of this section.
- (8) Approvals to run with the land. Any development for which site plan approval has been approved shall be considered a single development for purposes of this section, regardless of whether parts or sections are sold or otherwise disposed of to person or legal entities other than the one which received approval. All approvals and conditions of approval shall run with the land. Any tracts or parcels sold shall include documentation satisfactory to the Planning Board Attorney setting forth the requirements for the provision of low- and moderate-income housing units.

<u>G.</u> Common open space and common elements.

- (1) A minimum of 20% of the portion of the tract utilized in the computation of the net density for multifamily, one-family attached, twin or townhouse dwellings shall be designated as common open space which may consist of conservation area, public use area, open space area, recreation area and/or other common open space. Up to 25% of the designated common open space may consist of natural or man-made water bodies. The common open space area shall exclude private patios and yards and any area located between a building and street or common parking area.
- (2) All property owners and/or tenants of the units within the portion of the tract yielding the common open space shall have the right to use the common open space and any recreational facilities located on it.
- (3) Appropriate facilities for recreation and outdoor entertainment shall be provided within the common open space.
- (4) Common open space and other open space may be deeded to the municipality, if accepted by the governing body.
- (5) All common open space or other open space not accepted by the municipality and all common elements in the development shall be deeded to an open space organization established to own and maintain the common elements as provided at N.J.S.A. 40:55D-43. The open space organization documents shall be submitted to the Board Attorney for review and approval.
- <u>H.</u> Engineering and construction design standards. The standards for engineering and construction of the project shall be governed by the Residential Site Improvement Standards and by the provisions of this section.

(1) Lighting.

- (a) Streetlighting shall be provided at all street intersections and along all collector and local streets, parking areas and anywhere else deemed necessary for safety reasons.
- (b) Any outdoor lighting such as building and sidewalk illumination, driveways with no adjacent parking, the lighting of signs, and ornamental lighting shall be shown on the lighting plan in sufficient detail to allow a determination of the effects upon adjacent properties, roads, and traffic safety from glare, reflection and overhead sky glow in order to recommend steps needed to minimize these impacts.
- (c) The average intensity of lighting permitted on roadways shall be as follows:

Street Classification	Location	Minimum Footcandles
Local streets	Except intersections	0.2
	Intersections	2.0
Collector streets	Except intersections	0.4
	Intersections	3.0

- (2) Additional townhouse and multifamily dwelling design requirements.
 - (a) No townhouse building shall contain more than eight townhouse dwelling units, and no multifamily dwelling shall contain more than four dwelling units.
 - (b) No building shall exceed a length of 180 feet.
 - (c) Each dwelling unit shall have at least two exterior exposures with at least two windows in each exposure; alternatively, each dwelling unit shall be designed in conformance with the Uniform Construction Code such that either 8% of the floor area of all habitable rooms shall be in windows or the maximum depth of the unit shall not exceed 22 feet.
 - (d) No room within a dwelling unit intended for human habitation shall be located in a cellar, basement or attic except that a cellar or basement may contain a family room or recreation room.
 - (e) Accessory buildings shall meet the property line setbacks of the principal buildings.
 - (f) The maximum height of an accessory building shall be 16 feet, except that recreational buildings and facilities shall be governed by the height limitations for principal buildings.
 - (g) Garages may be built into the principal structure or separately constructed as hereinafter provided. Each garage space shall be at least 10 feet in width and 20 feet in depth. Each group of attached garages shall have a joint capacity of not more than eight automobiles which shall be arranged in a row. There shall be a minimum distance of 10 feet between structures.
 - (h) All buildings shall be serviced by CATV facilities.
 - (i) Laundry facilities may be provided in each unit or in each building. Outside clothes drying is prohibited.

- (j) One or more completely enclosed but unroofed structures for the collection and storage of solid waste and recyclables shall be provided. No garbage, recyclables or other refuse shall be stored or collected except in such approved structures.

 (k) In addition to storage areas contained within the dwelling unit, a minimum of 250 cubic feet of storage space shall be provided for each dwelling unit, which private lockable storage space shall be located at ground level and shall be directly accessible from the outside of the building for purposes of storing bicycles, perambulators and similar outdoor equipment.
- (1) Screening and fencing shall be provided as needed to shield parking areas and other common facilities from the view of adjoining properties and streets.
- (3) Landscaping. Provisions shall be made for the preservation of existing trees and natural features to the extent possible. All disturbed areas shall be landscaped. Landscaping shall be provided as follows:
 - (a) Shade trees shall be planted along all streets and in common parking areas. Such trees shall be a minimum of two inches in caliper at time of planting, shall be native to the area, and shall be planted a minimum of 50 feet on center along both sides of all streets and common parking areas. The Planning Board shall approve the choice of plantings.
 - (b) As a minimum standard, common areas and yards shall be planted at the following rates per dwelling unit:
 - [1] One conifer, six feet to eight feet high at time of planting;
 - [2] One deciduous tree, 1.5 to two inches in caliper; and
 - [3] Ten shrubs, 15 to 18 inches high at time of planting.
 - (c) Buffer areas shall be left in a natural state wherever trees and shrubbery exist which are outside the limits of disturbance; otherwise, buffer areas shall be planted with conifers, six feet to eight feet high at time of planting, eight feet on center at the rate of one tree per 400 square feet of buffer area.
 - (d) All disturbed areas shall be planted in grass or ground cover.
 - (e) All plantings shall be of nursery stock, balled and burlapped, healthy and free of disease, and guaranteed for at least two growing seasons.

ALPHA BOROUGH PLANNING BOARD
RESOLUTION MEMORIALIZING THE GRANT OF
AMENDED PRELIMINARY AND FINAL APPROVALS,
SUBJECT TO CERTAIN CONDITIONS, TO
MAJOR SUBDIVISION
APPLICATION NO. 03-03
ALPHA 519, L.L.C.
THE GRANDE AT PARK RIDGE ESTATES
(BLOCK 96, LOT 5)

WHEREAS, application having originally been made on by application form dated January 27, 2003, and January 29, 2003, by Alpha 519, L.L.C. having its office and place of business at P.O. Box 6653, Freehold, New Jersey, 07728, seeking the grant of preliminary major subdivision approval of the proposed subdivision and site-planned development of certain property presently owned by Alpha Land Partners, having its office and place of business at 4651 North East Ocean Boulevard, Jensen Beach, Florida, 34957, said property known and designated as Block 96, Lot 5, on the Alpha Borough Tax Map, proposing the subdivision of said tract into ninety-four (94) individual lots, ninety-two (92) of which are proposed for improvement with single-family residences and one of which is proposed to be developed into sixteen (16) condominium units in four (4), four (4) unit buildings, said property having frontage upon Springtown Road and Third Avenue (also known as Warren County Route 519) and said property being located within the AH-Affordable Housing Zone District, the proposal being a Mt. Laurel inclusionary (affordable housing) project; and,

WHEREAS, in support of the original application for preliminary major subdivision approval, as aforesaid, the applicant having submitted a certain plat entitled: Preliminary Major Subdivision for The Grande at Park Ridge Estates, Lot 5, Block 96, Borough of Alpha, Warren County, New Jersey, said plat prepared by James F. Biegen, P.E. of Maser Consulting, P.A., said plat dated April 25, 2003, and being constituted of twenty-five (25) individual sheets bearing a latest revision date of April 25, 2003; and,

WHEREAS, hearings were held upon the original application for preliminary major subdivision approval at the regular meetings of the Alpha Borough Planning Board convened on: March 19, 2003; April 16, 2003; May 21, 2003; and June 18, 2003; and,

WHEREAS, the development proposal in support of which the original application for preliminary major subdivision, as aforesaid, has been submitted, summarized herewith, was previously particularly described as follows:

- The subdivision applicant is Alpha 519, L.L.C., which has its office and place of business at P.O. Box 6653, Freehold, New Jersey, 07728.
- The property owner is Alpha Land Partners, which has its office and place of business at 4651 North East Ocean Boulevard, Jensen Beach, Florida, 34957.

EXHIBIT E

- The subject property is known and designated as Block 96, Lot 5, on the Alpha Borough Tax Map.
- The subject property has frontage upon, proposed new roadway access to and is located on the easterly side of Springtown Road and Third Avenue, also known as Warren County Route 519.
- The subject property contains a total area, prior to subdivision, of 25.396 acres or 1,106,249.0 square feet.
- By application form dated January 27, 2003, application has been made for the grant of preliminary and final major subdivision and site plan approvals.
- 7. It is proposed that the subject property, constituted of a total area, prior to subdivision, of 25.396 acres, be subdivided into a total of ninety-four (94) lots, ninety-two (92) of which are proposed for improvement by single-family detached residences, one lot to be the site of a stormwater management detention basin and one lot to be improved with sixteen (16) affordable condominiums to be contained in four (4), four (4) unit multi-family buildings.
- Particularly, the subdivision application proposes the creation of ninety-two (92) individual lots for construction of detached market-rate single-family residences on each of same, which lots will contain minimum areas of 0.15 acres or 6,600 square feet, those lots being designated on sheets 3, 4 and 5 (of 25) of the plat entitled: Preliminary Major Subdivision for The Grande at Park Ridge Estates, Lot 5, Block 96, Borough of Alpha, Warren County, New Jersey, as Lot Nos. 5.01-5.92.
- 9. Proposed new Lot 5.94, which will be constituted of an area of 1.43 acres or 62,477 square feet, will be the site of the stormwater management detention basin and will be located to the rear (easterly) of a tier of existing improved lots fronting upon Third Avenue.
- 10. Lot 5.93, containing an area of 1.69 acres or 73,453 square feet and located at the southeasterly corner of the site and contiguous to the Conrail Railroad right-of-way, is proposed to be improved by construction of sixteen (16) condominiums, to be contained in four (4), four (4) unit multi-family buildings.
- 11. On December 28, 1995, the Alpha Borough Planning Board adopted an amended Housing Plan Element to the subsisting Alpha Borough Master Plan indicating, in net summary after the allowance of certain credits, the need for the

Page 2 of 16

Application No. 03-03

construction of sixteen (16) new affordable housing units to satisfy the Borough's Mt. Laurel housing obligation.

- 12. That amended Housing Plan Element (page 42) identified the subject property (Block 96, Lot 5) for development of low and moderate income housing to satisfy the Borough's affordable housing obligation of sixteen (16) units.
- 13. Subsequent to the Planning Board's adoption of the revised Housing Plan Element of the Master Plan (on December 28, 1995), the Borough adopted a Fair Share Plan identifying Block 96, Lot 5 (the property which is the subject of the subdivision site plan applications) as the Borough's inclusionary site to satisfy its sixteen (16) unit new construction obligation.
- 14. Thereafter, by Ordinance 124-19 adopted August 12, 2002, the Borough amended its zoning regulations to implement the amended Housing Plan Element and Fair Share Plan, zoning the subject property (Block 96, Lot 5) for AH-Affordable Housing development.
- 15. However, the designation of the Alpha 519, L.L.C. property (Block 96, Lot 5) as the Borough's inclusionary housing site and the rezoning of same to AH-Affordable Housing uses, permitting the construction of up to sixteen (16) new construction units affordable to persons of low and moderate income was the result of general planning considerations, only, relating to the size of the tract, the topography of the tract, its apparent suitability for development and its access to a County road (County Route 519).
- 16. That designation did not, could not and was not ever intended to be the culmination of a site-specific detailed analysis as to engineering feasibility for any particular development proposal.
- That is, as is always the case with respect to master planning (and the subsequent rezoning of a site), such undertakings were the result of a general overall planning analysis, only, and did not eliminate the need for an applicant to demonstrate, on a site-specific basis, with detailed engineering and planning methodology and proofs, that the site is developable in accordance with State, County and municipal statutes, ordinances and regulations, including, but not limited to, considerations such as intersection design and construction requirements.

Page 3 of 16

Application No. 03-03

Alpha 519, L.L.C. Grant Amended Preliminary and Final Approvals to Major Subdivision

Prepared by: Lyn Paul Aaroe, Esq.
Attorney, Alpha Borough Planning Board

WHEREAS, at the regular meeting of the Alpha Borough Planning Board held on June 18, 2003, the Board determined, by a vote of four (4) in favor; one (1) opposed and one (1) abstention, to deny, without prejudice, preliminary and final major subdivision and site plan application designated Application No. 03-03, being the application of Alpha 519, L.L.C. for The Grande at Park Ridge Estates major subdivision of certain property known and designated as Block 96, Lot 5, on the Alpha Borough Tax Map; and,

WHEREAS, the Planning Board having adopted a Resolution memorializing said denial, said Resolution dated and adopted August 20, 2003; and,

WHEREAS, the basis of the Planning Board's denial of said application are particularly set forth in the Resolution dated and adopted August 20, 2003, and specifically appearing as paragraphs 1 through 28, inclusive; and,

WHEREAS, basis 20 contained in the Board's August 20, 2003, memorializing Resolution provided particularly as follows:

Rather, it appears to the Planning Board that, absent the grant of easements by the third-party property owners and absent the undertaking by the County of Warren of condemnation proceedings with respect to those easements, the roadway intersections cannot be constructed as proposed;

WHEREAS, reapplication having been made to the Alpha Borough Planning Board on August 22, 2004, renewing the original application for the grant of preliminary subdivision and site plan approval; and,

WHEREAS, in support of the reapplication for the grant of preliminary major subdivision and site plan approval, the applicant having submitted a certain plat entitled: Preliminary and Final Major Subdivision and Site Plan for the Grande at Park Ridge Estates, Lot 5, Block 96, Borough of Alpha, Warren County, New Jersey, said plat prepared by James F. Biegen, P.E. of Maser Consulting, P.A., said plat dated February 6, 2003, being constituted of forty-four (44) sheets, inclusive of the title sheet, and bearing a latest revision date of February 1, 2005; and,

WHEREAS, as detailed on the preliminary major subdivision plats submitted as identified hereinabove, the proposed improvements, including revisions to the original plats submitted to the Board, (summarized herewith) are as follows:

 The subject property, which is known and designated as Block 96, Lot 5, on the Alpha Borough Tax Map contains a total area of 25.396 acres or 1,106,249 square feet.

Page 4 of 16

Application No. 03-03

Alpha 519, L.L.C. Grant Amended Preliminary and Final Approvals to Major Subdivision

Prepared by: Lyn Paul Aaroe, Esq.

Attorney. Alpha Borough Planning Board

- The subject property is presently owned by Alpha Land Partners, located at 4651
 Northeast Ocean Boulevard, Jensen Beach, Florida, 34957.
- iii. Applicant, Alpha 519, L.L.C., having its office and place of business at P.O. Box
 - 6653, Freehold, New Jersey, 07728, is under contract of sale to purchase said property.
- iv. The subject property has frontage upon, proposed roadway access to and is located on the easterly side of Springtown Road, also known as Warren County Route 519 and Third Avenue, also known as Warren County 519.
- v. The subject property is bounded on the east by the Conrail Railroad right-of-way.
- vi. The subject property is proposed to be subdivided into ninety-two (92) lots, upon which single-family residences will be constructed, one (1) lot thereof to be improved with sixteen (16) condominium dwelling units and one (1) lot to be utilized as a stormwater management detention basin lot.
- vii. Roadway access, which will be a system of public roadways to be dedicated to and accepted by the Borough of Alpha, will be achieved by means of a boulevard-style (dualized) roadway entrance along the frontage of the subject property on Springtown Road (Warren County Route 519) located between Tax Lots 13 and 14 in Block 96.
- viii. That boulevard (dualized) entryway then leads to a series of loop streets known as: Larmer Road, Dowlen Drive, Wilton Drive and Wisley Court.
- ix. Located at the eastern-most corner of the tract and access by means of a short roadway to be known as Wisley Court, will be the sixteen (16) affordable dwelling units.
- X. At the northerly portion of the frontage of the subject property on Third Avenue (Warren County Route 519) and located between Lots 7 and 5.01 in Block 96 will be a 12 foot width F.A.B.C. paved emergency access and maintenance driveway, which will connect with Wilton Drive.
- xi. The condominium dwelling units located at the eastern-most portion of the tract and at the terminus of Wisley Court will be constructed within four (4) buildings, each having dimensions of 32.00 feet by 60.00 feet.

Page 5 of 16

Application No. 03-03

- xii. Parking for the condominium unit buildings will be provided by means of a parking area located in the center of the building location area, which will be improved with a total of thirty-four (34) parking spaces, seventeen (17) parking spaces on either side (north and south) of the parking area.
- xiii. Stormwater management for the site will be achieved by means of an elongated stormwater detention basin located on proposed new Lot 5.94, which contains an area of 1.38 acres or 62,417.8 square feet and which is located behind (easterly) the tier of County Route 519 frontage lots located immediately at the intersection of Springtown Road (Warren County Route 641) and Third Avenue (Warren County Route 519) and westerly of the tier of Lots Nos. 5.45 through 5.52.
- xiv. Each of the single-family lots will contain areas in excess of the minimum required 6,000 square feet and will otherwise comply with all the minimum area and other bulk standards applicable to the Affordable Housing (AH) Zone District in which said tract is located.
- xv. The multi-family (condominium) affordable dwelling units will be established at a density of 9.5 dwelling units per acre, in conformity with the maximum gross density permitted in the Affordable Housing (AH) Zone District of 12 dwelling units per acre.
- xvi. Parking for the multi-family (condominium) units will be provided at the rate of 2.1 parking spaces per dwelling unit or thirty-four (34) total parking spaces, which conforms to the requirements of the Affordable Housing (AH) Zone District.
- xvii. Sight triangles with respect to the proposed intersection of Larmer Road with Springtown Road (Warren County Route 519) will be established on the northerly and southerly side of said intersections.
- xviii. Particularly, the sight triangle on the northerly side of the intersection will be established across Lots 13 and 12. The sight triangle on the southerly side of the intersection will be established across Lots 14 and 15.
- xix. It is required by the Warren County Engineer's Office that, in addition to establishment of sight triangles, the actual line of sight also be established and protected by means of an easement or other enforceable legal methodology.
- xx. The actual line of sight (which is detailed on Sheet 40 of 44 of the preliminary

Page 6 of 16

Application No. 03-03

- major subdivision and preliminary site plan plats) encompasses the following lots on the northerly side of the intersection: Lots 10, 11, 12 and 13.
- xxi. The line of sight encompasses the following lots on the southerly side of the intersection: Lots 14 and 15.
- xxii. Water service to the tract will be provided by facilities to be established and supplied by Aqua New Jersey.
- xxiii. The project will be served by potable water and fire protection by means of establishment of fire hydrants in location approved by the Alpha Borough Fire Department.
- xxiv. Sanitary sewer service will be provided to the project by means of a gravity connection to the existing sewer main located within Springtown Road, which is owned and operated by the Borough of Alpha.
- xxv. It is proposed that the four (4) buildings (32.00 feet by 60.00 feet each) located on proposed new Lot 5.93 at the terminus of Wisley Court, each to contain four (4) dwelling units, for a total of sixteen (16) dwelling units be owned, leased and occupied by persons of low and moderate income, thereby implementing the Housing Plan/Fair Share Plan of the Borough of Alpha in satisfaction of its affordable housing obligation under the Fair Housing Act and the doctrine of the New Jersey Supreme Court in the Mt. Laurel decisions.

WHEREAS, the applicant previously informed the Board that it has acquired rights over the properties of the various third-parties in order to establish the sight triangle easements and the line of sight easements to protect the sight distance for the proposed intersection of Larmer Road with Springtown Road (Warren County Route 519), with one (1) exception. That is, the applicant has acquired all rights necessary to construct the intersection and protect the sight distance, by means of sight triangle easements and line of sight easements with the exception of the line of sight easement which traverses Block 96, Lot 11 owned by Jack and Mary Ann Frank, with respect to property commonly known as 1604 Third Avenue. However, although the applicant, as yet, has been unable to acquire the line of sight easement, the applicant has demonstrated to the satisfaction of the Board that it has made more than a reasonable and diligent attempt to do so by offering what appears to be well in excess of the reasonable value of said easement, but that the property owner appears to be unwilling to sell said easement; and,

WHEREAS, at the regular meeting of the Board held on February 16, 2005, the Board determined, by a vote of seven (7) in favor, one (1) opposed and one (1) abstention, to grant preliminary (only) major subdivision approval to Application No. 03-03, being the application of

Page 7 of 16

Application No. 03-03

Alpha 519, L.L.C., having its office and place of business at P.O. Box 6653, Freehold, New Jersey, 07728, proposing the subdivision of certain property presently owned by Alpha Land Partners, having its office and place of business at 4651 Northeast Ocean Boulevard, Jensen Beach, Florida, 34967, said property known and designated as Block 96, Lot 5, said property having frontage upon, proposed new roadway access to and being located on the easterly side of Springtown Road, also known as Warren County Route 519, and on the easterly side of Third Avenue, also known as Warren County Route 519 and said property being located in the Affordable Housing (AH) Zone District, proposing the subdivision thereof into ninety-two (92) single-family residences located upon lots each containing minimum areas of 6,000 square feet, all as more particularly detailed on the preliminary major subdivision plats submitted; and,

WHEREAS, the Board's grant of preliminary (only) major subdivision approval, as aforesaid, was memorialized by Resolution dated and adopted March 14, 2005, subject to revisions which occurred on March 15, 2005 and April 20, 2005; and,

WHEREAS, subsequent application having been made for the grant of final major subdivision and site plan approval, in support of which the applicant having submitted a certain plat entitled: Final Plat-Major Subdivision for Park Ridge Estates, Lot 5, Block 96, Situate in Borough of Alpha, Warren County, New Jersey, said plat prepared by Leonardo E. Ponzio, P.L.S. of Maser Consulting, said plat dated February 6, 2003, being constituted of three (3) sheets and having been revised on: May 6, 2003; September 20, 2004; February 1, 2005; and February 21, 2005; and,

WHEREAS, a hearing was held on the application for the grant of final major subdivision approval at the regular meeting of the Board convened on April 20, 2005, at which the applicant appeared through David Meisken, a principal in the applicant, and at which the applicant's engineer, Mark Zelina, P.E., also appeared and at which the applicant was represented by counsel, to wit, Ronald Morgan, Esq., and at which the Board reviewed and considered the April 20, 2005, completeness and substantive report of Donald P. Schlachter, P.E., P.P., C.M.E., the Board's special substituted engineer, and.

WHEREAS, the Board having previously determined, based upon the review of the application conducted by Donald P. Schlachter, P.E., P.P., C.M.E., the Planning Board's special substituted engineer and that conducted by Lyn Paul Aaroe, Esq., the Planning Board attorney that, in accordance with the provisions of the Municipal Land Use Law, particularly N.J.S.A. 40:55D-50(a.): ... the detailed drawings, specifications and estimates of the application for final approval conform to the standards established by ordinance for final approval, the conditions of preliminary approval and ... the standards prescribed by the "Map Filing Law" and is, consequently, approvable and should be approved and the Board being additionally satisfied that, in accordance with the applicant's attorney's representations in that regard, the issue of the applicant's inability to acquire a line of sight easement traversing Block 96, Lot 11, owned by Jack and Mary Ann Frank, said property commonly known as 1604 Third Avenue, has been

Page 8 of 16

Application No. 03-03

Alpha 519, L.L.C. Grant Amended Preliminary and Final Approvals to Major Subdivision

Prepared by: Lyn Paul Aaroe, Esq. Attorney, Alpha Borough Planning Board rendered most and the acquisition of said line of sight easement has become unnecessary in that the applicant has proposed and the County of Warren has conceptually endorsed the relocation of the centerline of Third Avenue in a generally westerly direction, in order to slightly relocate the cartway thereof, thereby resulting in a corresponding westerly shift of the line of sight attending the intersection of Larmer Road and Springtown Road (Warren County Route 519);

WHEREAS, at the regular meeting of the Board convened on April 20, 2005, the Board determined, by a vote of eight (8) in favor, none opposed and no abstentions, to grant conditional final major subdivision and site plan approval to Application No. 03-03 being the application of Alpha 519, L.L.C., having its office and place of business at P.O. Box 6653, Freehold, New Jersey, 07728, proposing the subdivision of certain property presently owned by Alpha Land Partners, having its office and place of business at 4651 Northeast Ocean Boulevard, Jensen Beach, Florida, 34967, said property known and designated as Block 96, Lot 5, said property having frontage upon, proposed new roadway access to and being located on the easterly side of Springtown Road, also known as Warren County Route 519, and on the easterly side of Third Avenue, also known as Warren County Route 519 and said property being located in the Affordable Housing (AH) Zone District, proposing the subdivision thereof into ninety-two (92) single-family residences, located upon lots each containing minimum areas of 6,000 square feet. all as more particularly detailed on the preliminary major subdivision plats submitted and as identified hereinabove, which application was previously granted preliminary (only) major subdivision approval by the Board at the regular meeting of February 16, 2005, and as memorialized by Resolution dated and adopted March 14, 2005 (revised March 15, 2005 and April 20, 2005); and,

WHEREAS, the Board's taking of the Official Action (the grant of conditional final major subdivision and site plan approval) was memorialized by Resolution dated and adopted May 16, 2005, subject to certain revisions which occurred on June 15, 2005 and June 16, 2005; and,

WHEREAS, application having been made for the grant of amended preliminary and final major subdivision and site plan approvals by Alpha 519, L.L.C. for the Grande at Park Ridge Estates for the subdivision of property owned by the applicant, said property known and designated as Block 96, Lot 5, on the Alpha Borough Tax Map, said amended application having been necessitated by requirements imposed upon the applicant by the Warren County Planning Board and Warren County Engineer and the New Jersey Department of Environmental Protection (NJDEP) on account of the Stormwater Management Rules (N.J.A.C. 7:20, et. seq.); and,

WHEREAS, in support of the application for the grant of amended preliminary and final major subdivision approvals, as aforesaid, the applicant having submitted a certain plat entitled: Preliminary and Final Major Subdivision and Site Plan for the Grande at Park Ridge Estates, Lot 5, Block 96, Borough of Alpha, Warren County, New Jersey, said plats prepared by James F. Biegen, P.E. of Maser Consulting, P.A., said plats dated February 6, 2003, being constituted of

Page 9 of 16

Application No. 03-03

forty-five (45) sheets and having been revised on: April 25, 2003; May 28, 2004; August 20, 2004; October 15, 2004; February 1, 2005; February 21, 2005; August 10, 2005; August 31, 2005; October 7, 2005; December 15, 2005; December 21, 2005; January 19, 2006; March 1, 2006; and September 19, 2006; and

WHEREAS, Michael S. Finelli, P.E., P.P., C.M.E., the Planning Board's Special Substituted Engineer, having issued reports upon the amended preliminary and final major subdivision application and the plats submitted in support thereof, said reports dated: May 3, 2006; August 15, 2006; and October 17, 2006; and,

WHEREAS, a hearing was held upon the application for amended preliminary and final subdivision approvals, as aforesaid, at the regular meeting of the Board convened on October 18, 2006, at which the applicant appeared, through David Meisken, a principal in the applicant, and at which the applicant was represented by counsel, to wit, Ronald C. Morgan, Esq., and at which James Biegen, P.E., the applicant's professional engineer, also appeared and at which Kevin M. Smith, P.E. of the firm of Finelli Consulting Engineers, Inc. presented Mr. Finelli's October 17, 2006, report to the Board; and,

WHEREAS, at the hearing held upon the application at the regular meeting of the Board convened on October 18, 2006, various objectors and other parties interested in the application appeared before the Board and testified with respect thereto; and,

WHEREAS, as a result of the application for amended preliminary and final major subdivision approvals, the Board's review of the plats submitted in support thereof; the Board's review of the May 3, 2006, August 15, 2006 and October 17, 2006 reports of Michael S. Finelli, P.E., P.P., C.M.E., the Planning Board's Special Substituted Engineer, the Alpha Borough Planning Board herewith describes the application for amended preliminary and final major subdivision approvals particularly as follows:

- 1. The revisions made to the preliminary and final major subdivision plats (as evidenced by the revision dates recited hereinabove) were made to comply with the conditions of preliminary and final major subdivision approvals, as set forth in the Board's memorializing Resolution; the comments and requirements of the Warren County Planning Board and the requirements of the New Jersey Department of Environmental Protection (NJDEP) as a result of its review for compliance with the Stormwater Management Rules (NJAC 7:20 et. seq).
- 2. The requirements of the Warren County Planning Board (reflecting the requirements of the Warren County Engineer's Office) included, but were not limited to, a realignment of the centerline of Warren County Route 519 in the vicinity of the site entrance (Seifert Road) in a westerly direction (away from the

Page 10 of 16

Application No. 03-03

Alpha 519, L.L.C. Grant Amended Preliminary and Final Approvals to Major Subdivision

Prepared by: Lyn Paul Aaroe, Esq.
Attorney, Alpha Borough Planning Board

site) and the reconfiguration of the existing intersection of Springtown Road and Third Avenue.

- 3. The provisions set forth hereinabove and the work to be undertaken in compliance therewith will occur entirely within the right-of-way of Warren County Routes 519 and 641 and, as such, are primarily within the jurisdiction of the Warren County Planning Board.
- 4. However, in that the Borough of Alpha has concurrent jurisdiction with the County of Warren with respect to the proposed new subdivision street intersection being altered by the revisions, amended application is required, and has been made, to the Alpha Borough Planning Board.
- 5. In order to comply with the requirements of the New Jersey Department of Environmental Protection (NJDEP) and the requirements of the Stormwater Management Rules (NJAC 7:20 et. seq), the originally proposed detention basin has been significantly redesigned and enlarged.
- Particularly, the originally proposed detention basin, proposed to be located on proposed Lot 5.94 (containing an area of 1.43 acres) has been increased in area to 1.75 acres.
- 7. The redesign and enlargement of the detention basin has converted the basin to a two-stage detention basin with a 4 foot high retaining wall around the perimeter of the larger component of the basin.
- 8. As a result of the enlargement of the originally proposed detention basin (1.43 acres to 1.75 acres), proposed Lots 5.41 through Lot 5.52, inclusive, have been reduced in area to slightly above the minimum lot size allowed by the Zoning Ordinance.
- Additionally, a portion of the proposed landscape plantings originally proposed to be established on the detention basin perimeter have been relocated to the rear portions of reconfigured lots 5.43 to 5.52, inclusive.
- By letter report dated May 3, 2006, Michael S. Finelli, P.E., P.P., C.M.E., the Board's Special Substituted Engineer, reported to the Board (page 3, paragraph 1) that:

Based upon the summary of plan revisions as previously referenced, it is our opinion that the reconfiguration of Lots 5.41 through 5.52 and Lot 5.94; the considerable enlargement and redesign of the detention basin; the proposed

Page 11 of 16

Application No. 03-03

construction of a retaining wall around the perimeter of the detention basin; and the relocation of proposed landscaping constitutes a substantial amendment to the plans as compared to the originally approved Site Plan and Subdivision application. Therefore, it is our opinion that the applicant should file an amended Site Plan and Subdivision application with the Board.

WHEREAS, the Alpha Borough Planning Board, based upon the advice and recommendation of its attorney and engineer, having concurred that the revisions represent a substantial amendment to the plans previously submitted to, reviewed and reapproved by the Board and necessitate amended applications for preliminary and final major subdivision approvals and the approval of the Board thereof; and,

WHEREAS, the reconfigured (reduced in area to slightly above the minimum size required by the Zoning Ordinance) lots resulting from the amendments described hereinabove are herewith described as follows:

- Lot 5.41 will contain an area of 0.141 acres or 6,133.1 square feet.
- Lot 5.42 will contain an area of 0.144 acres or 6,273.4 square feet.
- Lot 5.43 will contain an area of 0.185 acres or 8,066.6 square feet.
- Lot 5.44 will contain an area of 0.140 acres or 6,120.0 square feet.
- Lot 5.45 will contain an area of 0.140 acres or 6,120.0 square feet.
- Lot 5.46 will contain an area of 0.140 acres or 6,120.0 square feet.
- Lot 5.47 will contain an area of 0.140 acres or 6,120.0 square feet.
- Lot 5.48 will contain an area of 0.140 acres or 6,120.0 square feet.
- Lot 5.49 will contain an area of 0.187 acres or 8,160.0 square feet.
- Lot 5.50 will contain an area of 0.185 acres or 8,056.0 square feet.
- Lot 5.51 will contain an area of 0.141 acres or 6,120.5 square feet.
- Lot 5.52 will contain an area of 0.145 acres or 6,313.3 square feet.

Page 12 of 16

Application No. 03-03

Alpha 519, L.L.C. Grant Amended Preliminary and Final Approvals to Major Subdivision

Prepared by: Lyn Paul Aaroe, Esq.

Attorney, Alpha Borough Planning Board

 Lot 5.94 (the stormwater management detention basin lot) will contain an area of 1.749 acres or 76,170.2 square feet.

NOW, THEREFORE, BE IT RESOLVED, by the Planning Board of the Borough of Alpha that, as a result of the application made to it for the grant of amended preliminary and final major subdivision approvals, as aforesaid, the hearing held thereon at the regular meeting of the Board convened on October 18, 2006 and the Board's review of the May 3, 2006; August 15, 2006; and

October 17, 2006, reports of Michael S. Finelli, P.E., P.P., C.M.E., the Board's Special Substituted Engineer, the following OFFICIAL ACTION is taken with respect thereto:

- APPLICATION NO. 03-03 being the application of ALPHA 519, L.L.C. 1. having its office and place of business at P.O. Box 6653, Freehold, New Jersey, 07728, proposing the subdivision of certain property presently owned by Alpha Land Partners, having its office and place of business at 4651 Northeast Ocean Boulevard, Jensen Beach, Florida, 34967, said property known and designated as BLOCK 96, LOT 5, said property having frontage upon, proposed new roadway access to and being located on the easterly side of Springtown Road, also known as Warren County Route 519, and on the easterly side of Third Avenue, also known as Warren County Route 519 and said property being located in the Affordable Housing (AH) Zone District, proposing the subdivision thereof into ninety-two (92) single-family residences, located upon lots each containing minimum areas of 6,000 square feet, all as more particularly detailed on the preliminary and final major subdivision plats submitted and as identified hereinabove, which application was previously granted preliminary (only) major subdivision approval by the Board at the regular meeting of February 16, 2005, and as memorialized by Resolution dated and adopted March 14, 2005 (revised March 15, 2005 and April 20, 2005), and which was granted conditional final major subdivision approval at the regular meeting of the Board convened on April 20, 2005 and as memorialized by Resolution dated and adopted May 16, 2005 (revised June 15, 2005 and June 16, 2005), BE, and same is herewith GRANTED AMENDED PRELIMINARY AND FINAL MAJOR SUBDIVISION APPROVALS.
- The foregoing Official Action is taken, subject to full compliance by the applicant with the following terms and conditions:
 - a. All the terms and conditions attending the grant of preliminary major subdivision, as set forth in the Board's March 14, 2005 (revised March 15, 2005 and April 20, 2005) Resolution memorializing the grant of

Page 13 of 16

Application No. 03-03

preliminary major subdivision approval and the Board's May 16, 2005 (revised June 15, 2005 and June 16, 2005) Resolution memorializing the grant of conditional final major subdivision approval are incorporated herein by reference, as if set forth at length, and are herewith deemed to be conditions attending the grant of the approval herewith memorialized.

- b. The applicant shall comply with all the requirements and/or recommendations contained in the May 3, 2006; August 15, 2006; and October 17, 2006 reports of Michael S. Finelli, P.E., P.P., C.M.E., the Board's Special Substituted Engineer.
- c. The applicant shall provide proof that it has secured and currently is vested with rights to establish sight easements to protect the sight distance in both directions from the proposed roadway intersection in accordance with applicable standards and as said sight triangle easement areas are depicted on the plats submitted and as identified hereinabove.
- d. The applicant shall provide proof of payment of all real estate taxes and assessments due on the subject property through the fourth quarter of 2006.
- The applicant shall construct all site improvements, appurtenances and amenities in strict compliance with the revised application submitted to, reviewed and approved by the Board and the subdivision and site plan plats submitted and as identified hereinabove, any deviations therefrom requiring resubmission to, re-review and reapproval by the Board. Provided, however, that the Alpha Borough engineer, as the construction inspecting authority, shall be vested with the authority and discretion to approve minor field changes with respect to construction of infrastructure and all other improvements necessitated by field conditions unanticipated during the original design and approval process. Such minor field changes approved by the Alpha Borough engineer shall not necessitate any review or approval by the Land Use Board, merely the maintenance by the Borough engineer of an inventory of minor field changes approved. Any doubt or difficulty in the mind of the Alpha Borough engineer as to whether a requested change is minor in nature shall be resolved by deeming same to be major, requiring approval of the Alpha Borough Council and/or the Alpha Borough Planning Board.
- f. The applicant shall reimburse the Borough of Alpha for the costs of professional services rendered in administrative response to the amended

Page 14 of 16

Application No. 03-03

application submitted, including the cost of preparation of this memorializing Resolution.

- g. It shall be the sole responsibility of the owners of the individual lots upon which the relocated landscape plantings will be placed to protect, preserve and maintain same. A document of record, imposing such obligations on the individual homeowners, shall be prepared by the applicant, submitted to and be subject to the review and approval of the Planning Board attorney and, upon the approval thereof, same shall be recorded in the Warren County Clerk's Office.
- h. The applicant shall grant to the Borough of Alpha the requisite easement to allow for access for purposes of discretionary inspection, maintenance and repairs, if necessary, to the stormwater management detention basin and appurtenant facilities in the event of a default of the primary responsible party (the Homeowners Association) in doing so.
- i. In accordance with the applicant's agreement to do so, the applicant shall construct a retaining wall along the common boundary line of the project tract with that of Harry Zikas, Sr., the owner of property known and designated as Block 96, Lot 6. Such retaining wall shall be subject to the inspection and approval of the Alpha Borough engineer.

ALPHA BOROUGH PLANNING BOARD

THOMAS SEISS, CHAIRMAN

BOLORES HANISAK, SECRETARY

I hereby certify the foregoing Resolution to be a true and complete memorialization of the Official Action taken by the Alpha Borough Planning Board at its regular meeting held on October 18, 2006, by a motion and vote as follows:

MOTION TO GRANT AMENDED PRELIMINARY AND FINAL APPROVALS TO THE AMENDED PRELIMINARY AND FINAL SUBDIVISION AND SITE PLAN PLATS SUBMITTED AND AS IDENTIFIED HEREINABOVE, WITH RESPECT TO APPLICATION NO. 03-03-ALPHA 519, L.L.C. FOR THE GRANDE AT PARK RIDGE ESTATES MAJOR SUBDIVISION OF BLOCK 96, LOT 5, SUBJECT TO CERTAIN CONDITIONS:

IN FAVOR:

Mr. Lee, Mrs. Olah, Mr. Seiss, Mr. Pettinelli*.

OPPOSED:

Mrs. Schwar.

ABSTAIN:

Mr. Mihursky.

ATTEST:

DOLORES HANISAK, SECRETARY

Dated: January 17, 2007 Revised: February 15, 2007 Revised: March 26, 2007

ABPB: Alpha519GrantAmendPre&FinalMajorSubApprovs.Reso.

*The initial vote on this application resulted in a tie (3 to 3) vote, resulting in no action having been taken. After the convening of an executive session for matters of attorney/client privilege, the foregoing motion to approve the amended preliminary and final subdivision and site plan application was made, seconded and carried.

Page 16 of 16.

Application No. 03-03

Alpha 519, L.L.C. Grant Amended Preliminary and Final Approvals to Major Subdivision

Prepared by: Lyn Paul Acroe, Esq.
Attorney, Alpha Borough Planning Board

DEVELOPER'S AGREEMENT

WHEREAS, the Developer obtained preliminary and final major subdivision and site plan approval from the Borough of Alpha Planning Board (the "Board") for property designated as Block 96, Lot 5, as shown on the Tax Map of the Borough of Alpha and memorialized by five Resolutions dated March 14, 2005, last revised April 20, 2005 (granting preliminary major subdivision and site plan approval), May 18, 2005, last revised June 16, 2005 (granting final subdivision approval), September 21, 2005 (granting preliminary site plan approvals for 16 affordable condominium units), September 21, 2005 (granting final site plan approval for the 16 affordable condominium units), and January 17, 2007, last revised March 26, 2007 (granting amended preliminary and final subdivision approval), attached and made a part hereof as Exhibits "A", "B"; "C"; "D" and "E".

WHEREAS, the Developer intends to develop the property for affordable and marketrate housing which is further described in the aforesaid Exhibits and which is located on County
Route 519 (also known as Springtown Road), also known as The Grande at Park Ridge Estates,
as set forth in the Subdivision and Site Plans (collectively the "Development Plans") prepared by
Maser Consulting, P.A. described in the aforesaid Exhibits; and

NOW, THEREFORE, in consideration of the Board's approval of the Development Plans and the issuance of the necessary permits and approvals by the municipality, it is mutually agreed by and between the parties as follows:

SECTION I

IMPROVEMENTS

- 1. Improvements to be Completed by Developer The Developer shall, at its sole cost and expense, construct and install all of the improvements shown on the Development Plans, required as part of the approval of the application. Developer shall comply with and provide proof to the Municipal Engineer that all conditions of preliminary and final approvals have been satisfied.
- 2. <u>Construction Schedule</u> Construction of the project shall be completed in accordance with a Construction Schedule to be agreed upon by the Developer and the Municipal Engineer. The Construction Schedule may provide for Phases for financing and performance/maintenance guarantee release purposes. Upon completion of the improvements, Developer may request Certificates of Substantial Completion provided that all improvements, with the exception of the final course of paving and other similar items not directly related to the public's health and safety, are installed. As used herein, "A Certificate of Substantial Completion" means a written certificate issued by the Municipal Engineer certifying the substantial completion of the improvements and indicating they have been satisfactorily constructed and installed in compliance with requirements of the Development Approvals, applicable standards and the reasonable requirements of the Municipal Engineer.
- 3. <u>Safety Measures During Construction</u> Developer shall not commence any construction or land disturbance in furtherance thereof until the property is made safe for the

public by installing fences, barricades, dust control measures, soil erosion and mud abatement devices along with lighting as required by the New Jersey Uniform Construction Code, Soil Conservation District, or as may be deemed necessary by the Municipal Engineer or municipal inspectors in order to prevent the possibility of personal injury, property damage or nuisance. It shall be the Developer's responsibility to maintain such devices after commencement of construction and before dedication of public improvements.

- 4. Minor Modifications and/or Field Changes The Municipal Engineer is authorized to approve or require minor modifications to the approved plans if those modifications are necessitated by field conditions which would otherwise make it impractical for the Developer to complete the improvements in accordance with the Development Plans approved by the Board; provided, however, any such modifications do not require any variance relief from the requirements of the Municipality's zoning ordinance, and provided further that the Developer shall, at any reasonable time, if requested, submit amended Development Plans or details reflecting the modifications. Any modifications deemed to be "major" shall only be granted by the Planning Board. If a dispute arises between the Developer and Municipal Engineer over the distinction between "minor" and "major", all changes shall be deemed "major" and must be approved by the Planning Board which shall be the final arbiter.
- 5. Compliance with Law All improvements shall be constructed and installed in accordance with county, state and federal laws along with specifications, ordinances, rules and regulations which are validly enacted by the Municipality. All structures are subject to inspection and approval by the applicable sub-code official with all other site improvements not under the jurisdiction of a Construction Code Official subject to inspection approval by the Municipal Engineer or his designee.

- 6. <u>As-built Drawings</u> Developer shall provide the Municipal Engineer with "as-built" drawings indicating the location and size of all site improvements no later than when Developer seeks a final bond release for the improvements for the phase in question.
- 7. Pre-construction Meeting At least seventy-two (72) hours before the commencement of any land disturbance or construction, a pre-construction meeting shall be held with Municipal representatives, the Developer and its engineers and contractors. In the event of temporary suspension of construction, the Municipal Engineer shall be notified of the renewed starting date. The Municipal Engineer shall complete inspections in a timely manner so as to permit the Developer to proceed with construction in an orderly, safe and expeditious way. No back-filling shall take place following the installation of any required improvements until inspection by the Municipal Engineer or his designee.
- 8. <u>Inspection Fees</u> An escrow account shall be established to facilitate payment of all engineering inspection fees in accordance with the New Jersey Municipal Land Use Law ("MLUL"). Inspections by the Municipal Engineer or his designee shall be charged against this account at the rate prescribed by ordinance.
- 9. <u>Building and Engineering Permits</u> The Municipal Engineer shall not issue a Notice to Proceed until the Developer obtains all necessary permits and provides a certification indicating it is in receipt of same. As used herein, the phrase "Notice to Proceed" means a written notice to proceed issued by the Municipal Engineer following delivery by the Developer of all required final revisions of all documents and plats along with all permits, licenses and authorizations to the Municipal Engineer. Prior to the issuance of a Notice to Proceed, which shall not be unreasonably withheld or delayed, the Developer shall submit proof of all required

permits and approvals from the appropriate agencies for that phase, along with phase construction plans approved by the Municipal Engineer.

- 10. <u>Time for Completion</u> Work to be performed under this Agreement shall be completed in a timely fashion in accordance with the provisions of the Municipal Land Use Law. Work permitted to be deferred until after final approval and for which a performance guarantee has been posted in accordance with this Agreement shall be excluded from the five (5) year period.
- 11. <u>Right-of-Ways and Easements</u> Developer shall provide a deed of easement to the municipality for municipal road widening purposes (if applicable) subject to review and approval of the Municipal Engineer and Board Attorney. Further, Developer shall establish maintenance easements for proposed Lots for water quality and detention basins, said document language to be reviewed and approved in advance by the Board Attorney.
- 12. Performance Guarantee To guarantee the performance of the terms and conditions of this Developer's Agreement, and to guarantee that the Developer conforms with all appropriate ordinances, rules and regulations of the Municipality and its agencies regarding installation of public improvements, the Developer, as a condition of final approval, shall post a performance guarantee in accordance with the requirements of the Municipality's ordinances and the MLUL in an amount equal to 120% of the established cost of the remaining improvements. The Municipal Engineer shall prepare a guarantee estimate in accordance with the MLUL. These guarantees may, at the option of the Developer, be in the form of Cash, Surety Bond or Letter of Credit and in a form consistent with the standards adopted by the New Jersey Department of Community Affairs ("DCA") pursuant to Section 1 of P.L. 1999, c. 68.

 Reduction, in any amount of the guarantee due to improvements already installed, shall be

permitted in accordance with the procedure outlined at N.J.S.A. 40:55D-53. In conjunction with the provision of a maintenance guarantee, as provided below, the Municipality will grant reductions and releases to the Performance guarantees in compliance with the MLUL. Public improvements shall be deemed dedicated at the time of filing of the Subdivision Plat in the Warren County Clerk's Office.

- Substantial Completion shall be granted or denied by the Municipal Engineer within thirty (30) days of a written notice from the Developer declaring the substantial completion of the improvements described in the notice. Notice shall be transmitted to the Municipal Engineer by Certified Mail or hand delivered with a copy to the Municipal Clerk and the Secretary of the Planning Board. The Municipal Engineer shall inspect all improvements contained within the request and file a written report with the Municipal Clerk and Planning Board Secretary. In the event of rejection of all or a portion of the improvements, the report shall state the reasons.
- 14. <u>Maintenance Guarantee</u> In accordance with the MLUL, Developer agrees to provide the municipality a maintenance guarantee for a period of two (2) years from the date of completion and municipal acceptance of all improvements required by this Agreement for the phase in question. Performance guarantees will not be released nor other approvals or certificates issued until the maintenance guarantee is posted.
- 15. <u>Coordination</u> In addition to the items already set forth, it shall be the Developer's responsibility to insure the following:
 - A. Developer shall install soil sedimentation control measures prior to any disturbance on site in accordance with the rules and regulations of the Soil Conservation Agency having jurisdiction in the Municipality.

- B. In the event blasting is required on site, Developer shall, in addition to complying with state permits and N.J.A.C. 12:190-7.1 et seq., notify the Municipal Construction Official prior to conducting any blasting operations and provide the specific location of the blasting and the intended time of blasting. Developer shall also provide the necessary notices to utility companies and railroads when blasting within certain distances of those utility lines, etc. as delineated in N.J.A.C. 12:190-7.1.
- C. Cut sheets shall be provided to the Municipal Engineer's office directly and to the on-site inspector during construction.
- D. All conditions contained in the Resolutions of approval of the Board as shown in Exhibits "A", "B"; "C"; "D" and "E" and as set forth in this Developer's Agreement shall be incorporated into four (4) sets of conformance plans to be submitted to the Municipal Engineer prior to any construction or disturbance of the site. Certification from the Developer's design engineer that the plans are in accordance with the foregoing shall be required on the conformance plans.
- E. A deed description for municipal road dedications and easements shall be prepared and forwarded prior to the filing of the Filed Map to the Board's Attorney and Engineer for review and approval before the final plat seeking final major subdivision approval for the project or any phase is submitted to the Planning Board.
- F. No disturbance of wetlands shall take place except for improvements shown on the approved subdivision plats and wetlands protection shall comply with applicable rules and regulations of the New Jersey Department of Environmental Protection ("DEP") and Soil Conservation Service.

SECTION II

GENERAL PROVISIONS

- 16. Engineering and Legal Charges Engineering, inspection and legal fees incurred by the Municipality and Board, including but not limited to any enforcement proceedings, shall be reimbursed by the Developer at the hourly rates established by those professionals with the municipality and in accordance with the MLUL.
- 17. <u>Title Certification</u> Following execution of this Agreement and Developer's acquisition of the property, Developer shall file with the Municipal Clerk a certificate issued by a licensed New Jersey title company or attorney at law certifying to the Municipality that title to all lands shown on the subdivision plat required for all improvements (with the exception of those off-tract areas) are or will be vested in Developer on or before the commencement of construction.
- 18. Transfers Not in the Ordinary Course Any assignment, transfer or sale of the subject property, or any part thereof, shall not operate to relieve Developer, its heirs, successors or assigns, from its obligations to complete the construction of all improvements required in this Agreement and the Resolutions of the Board to maintain same for the two (2) year period of the maintenance guarantee until and unless a successor Developer assumes the obligations hereunder and replaces the Performance Guarantees in a form acceptable to the Municipality which approval shall not be unreasonably withheld or delayed. Developer may be selling approved subdivision lots without necessarily constructing homes on the individual parcels. Developer shall remain obligated to the municipality for required site improvements other than the homes itself. Finally, in the event of a transfer, all provisions of this Developer's Agreement along with terms of the Resolutions shall specifically run with the land and the covenants shall be

enforceable by the Municipality should it become necessary or advisable for it to institute legal proceedings in order to enforce provisions of these documents. Developer, its heirs, successors or assigns, shall be responsible and agree to pay the municipal costs in bringing any such action including reasonable attorney fees.

19. Approvals by other Governmental Agencies Except as otherwise provided herein, it is agreed and understood that Developer shall be responsible to secure all other approvals required by county, state, federal, municipal or other agencies having jurisdiction prior to commencement of construction of the relevant improvement. Copies of said permits and approvals shall be filed with the Planning Board. Issuance of a building permit, Notice to Proceed, Certificate of Final Approval or other action by the municipality or its agents shall not constitute a waiver of Developer's obligation to secure other governmental approvals.

SECTION III

LIMITATION ON MUNICIPAL LIABILITY

- 20. <u>Municipal Parties Not Liable to Third Parties</u> The Municipality or any of its officials or employees assume no contractual or other liability to any persons, firms or corporations dealing with the Developer as a result of entering into this Developer's Agreement. Any activities taking place on site shall be within the sole authority of the Developer.
- 21. <u>Municipal Parties Not Liable to Contractors or Suppliers</u> Nothing contained herein shall be construed to render the Municipality or any of its officers, boards or employees liable for any charges, costs or debts or material, labor or other expenses incurred in the making of the improvements.
- 22. <u>Indemnification</u> Developer shall be and remain liable for any and all damage or money loss incurred by the Municipality, its officers or agents as a result of any negligence, wrongdoing, omission or commission by the Developer, its successors, heirs or assigns or any

person, firm or corporation acting on behalf of the Developer arising from the making of both on- and off tract improvements or from the performance of the terms of this Agreement. Developer shall hold harmless and indemnify the Municipality, its officers, agents, boards and employees which may arise from any such damage or loss, from the construction of improvements and the performance of the terms of this Agreement to the extent the Municipality's or its employees' or boards' actions or inactions have been passive, secondary or vicarious only. This indemnification shall not affect the Developer's right to proceed against third parties.

SECTION IV

OPERATIONS

- 23. <u>Nuisance</u> Developer agrees not to commit any public or private nuisance. Developer shall comply with municipal noise control ordinances and any applicable ordinances regulating construction. No provision of this Agreement shall be deemed to be a waiver of any right of the Municipality or its agencies under any statute, ordinance or other law.
- 24. <u>Abatement of Unsafe Conditions</u> Developer shall correct and make safe any dangerous or unsafe condition created by it or those acting for it adversely affecting the public safety or general welfare or affecting the safety or welfare of other occupants of the project as determined by the appropriate enforcement official of the Municipality.
- 25. <u>Insurance</u> Developer shall procure insurance for public and personal injury liability and property damage liability including contingent liability and contractual liability which might result from the performance of the work required under this agreement and shall provide the Municipality prior to starting work with a Certificate of Insurance designating the Municipality as an additional insured under each policy which shall be in the following amounts:

Comprehensive General Liability (Bodily Injury and Property Damage including blanket and contractual liability for the assumption of all liability pertaining to suit not caused by the direct negligence of the Borough)	\$2,000,000
Comprehensive Automobile Liability (bodily injury)	\$2,000,000
Property Damage (Per occurrence with no limitation on aggregate)	\$1,000,000
Umbrella Excess Liability	\$2,000,000
Worker's Compensation and Employers liability to cover all contractor's	As per Statute

SECTION V

employees in accordance with statutory requirements

MAINTENANCE/USE OF PREMISES

26. <u>Maintenance and Repair After Construction</u> - The Municipality shall have the right, but not obligation, to maintain all improvements which are completed by the Developer under this Agreement and the approvals granted by the Board. In the event the Developer or owner fails to make repairs within a reasonable time period, the Municipality shall have the authority to undertake the necessary work and to charge the Developer or owner for the cost of work completed.

SECTION VI

MISCELLANEOUS

27. Access - Developer agrees to permit all municipal motor vehicles and Board of Education motor vehicles to use all roads which have been constructed but prior to municipal acceptance within the subdivision from this date until the date of final acceptance of roads by the Municipality. Such vehicles shall be used to promote the public health, safety and welfare and include but not be limited to police, fire, first aid vehicles and school buses. Further, by

executing this Agreement, Developer shall be deemed to have requested in writing provisions of Title 39 apply to the streets within this subdivision pursuant to N.J.S.A. 39:5A-1 et. seq. and that appropriate signage be installed. Execution of this Agreement by the Municipality shall be deemed to be an acceptance of this request subject to any approvals required by the New Jersey Department of Transportation.

- 28. <u>Severability of Provisions</u> If any section of this Agreement shall for any reason be adjudged by a court to be invalid, such judgment shall not affect the remaining sections of this Agreement. The provisions of this Agreement are intended to be severable.
- 29. <u>Successors Bound</u> This Agreement shall be binding upon the successors and assigns of the parties signing it and each of the provisions of this Agreement shall have the same force and effect as if set forth at length as conditions of the grant of Development Approvals.
- 30. <u>Maintenance of Public Improvements</u> Until such time as Developer has completed the public improvements including roadways which the Municipality has accepted by formal Resolution in accordance with Section I, Paragraph 12 of this Agreement, the Developer shall be responsible to maintain the roads and keep them free of all snow and debris so as to give access to fire and other emergency and police vehicles and occupants of the subdivision.
- 31. Force Majeure. In the event that either party hereto shall be delayed or hindered in or prevented from the performance of any act required hereunder by reason of labor difficulties, inability to secure outside agency approvals, inability to procure materials, restrictive governmental laws or regulations, insurrection, war, acts of God, or other reason of like nature not the fault of the party delayed in performing work or doing acts required under the terms of this Agreement, then performance of such act shall be excused for the period of the delay and the

period for the performance of any such act shall be extended for the lesser of (i) a period equivalent to the period of such delay or (ii) twenty four (24) months.

32. <u>Notices</u> - All notices shall be served by Certified Mail, return receipt requested and regular mail upon the parties at the addresses shown on page one. Copies of all notices shall be delivered to the parties' attorneys via regular mail and fax:

If to Developer

D.R. Horton, Inc. - New Jersey

700 East Gate Drive

Suite 110

Mount Laurel, New Jersey 08054

Attention:

Mitchell Newman, Esquire

Telephone: (856) 235-5150 Facsimile: (856) 235-2390

With a copy to: Frank J. Petrino, Esquire Sterns and Weinroth 50 West State Street P.O. Box 1298

Trenton, New Jersey 08607-1298 Telephone: (609) 392-2100 Facsimile: (609) 392-2199

If to the municipality: Muncipal Clerk

Borough of Alpha 1001 East Boulevard, Alpha, New Jersey 08865 Telephone: (908) 454-0088 Facsimile: (908) 454-0076

With a copy to: Plant

Planning Board Secretary Borough of Alpha 1001 East Boulevard Alpha, New Jersey 08865 Telephone: (908) 454-0088 Facsimile: (908) 454-0076

Lyn Paul Aaroe, Esq. 126 Mansfield Road

Belvidere, New Jersey 07823 Telephone: (908) 475-1717 Facsimile: (908) 475-3182 Planning Board Attorney

Christopher M. Troxell, Esq. 235 Front Avenue Phillipsburg, New Jersey 08865 Telephone: (908) 213-2100 Facsimile: (908) 213-8849 Borough Solicitor

SECTION VII

DEFAULT

33. Upon default by the Developer, the Municipality shall be entitled to all rights and remedies provided by N.J.S.A. 40:55D-53 and under all applicable law. A default shall occur if the Developer (1) delays completion of the work beyond the time limits set. forth in this Agreement; (2) unreasonably delays completion of the work after notice by the Municipality to proceed as set forth in this Agreement; or (3) departs from the requirements of the plans, resolutions, specifications, rules, regulations, statutes or ordinances without the consent of the Municipality. All remedies available to the Municipality in the event of default are cumulative. Election of one remedy does not preclude election of any or all other remedies.

SECTION VIII

AFFORDABLE HOUSING

- 34. The Developer agrees to construct, market and sell the affordable units in accordance with COAH's rules including, but not limited to, controls on affordability, bedroom distribution, low/moderate income split, affirmative marketing, and phasing.
- 35. The Developer shall assume full responsibility for income qualifications. The Municipality shall fully cooperate in this endeavor and abide by any instructions or directives of COAH or the Superior Court with respect to (a) maintaining lists of potential affordable

occupants in the community's housing region, and (b) preparing and filing COAH's annual monitoring forms.

36. The parties acknowledge that the Developer's project is "inclusionary" and is therefore exempt from the payment of affordable housing development fees under COAH's rules.

IN WITNESS WHEREOF the parties have executed this Agreement on the day and year written at the top of the first page.

D.R. HORTON, INC. - NEW JERSEY

Mitchell Newman, Senior Vice President

ATTEST: MUNICIPALITY OF ALPHA

LAURIE COURTER, Municipal Clerk

CLARA TARSI, Council President

Edward House

15