Figure 1: P`Ubb]b[Area



Preservation Area Municipal Boundaries

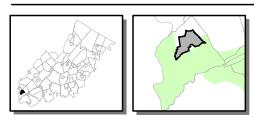
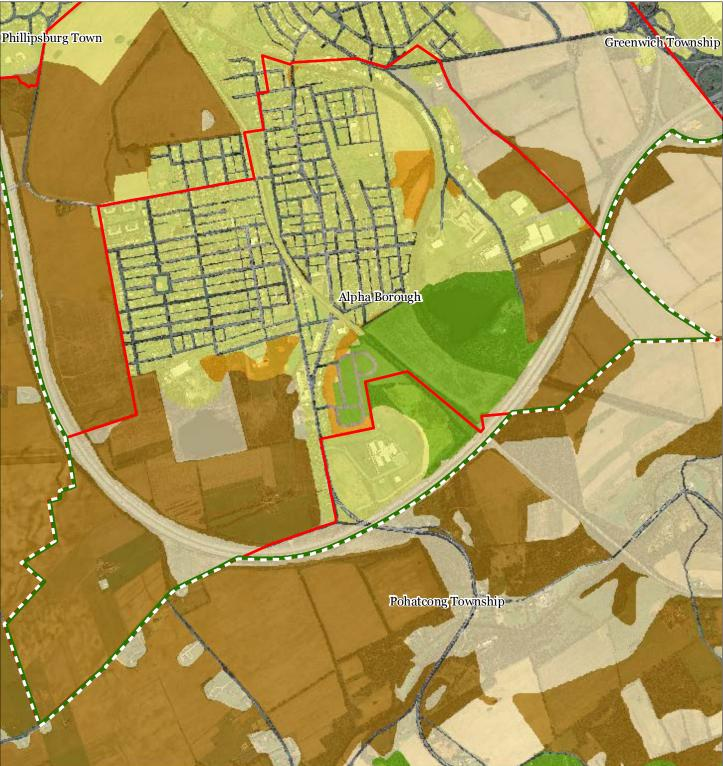




Figure 2: Land Use Capability Map Zones



Regional Master Plan Overlay Zone Designation





Sub-Zone

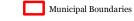






Preservation Area







Existing Community Environmentally Constrained

Conservation Environmentally Constrained

Lake Community

Wildlife Management

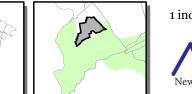
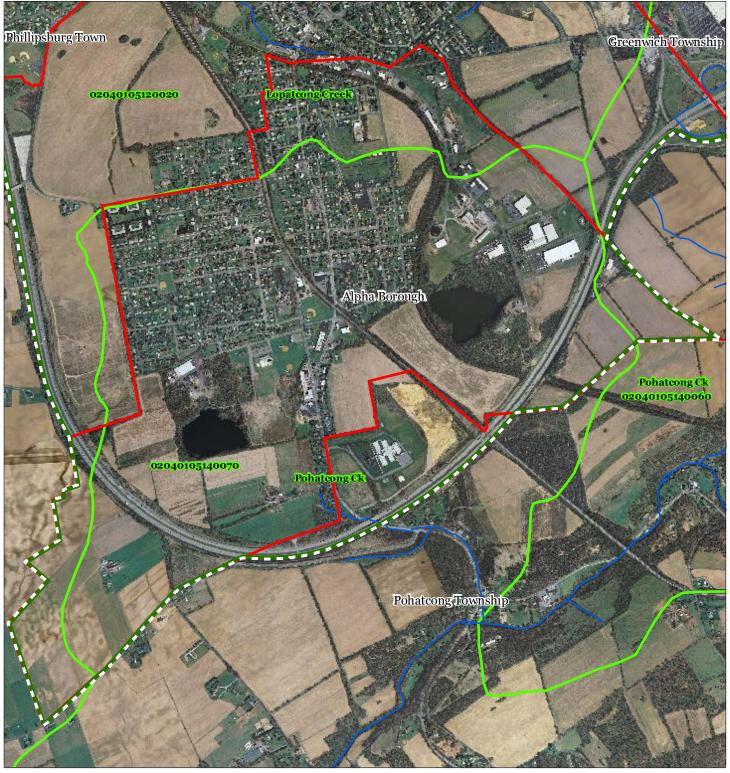




Figure 3: HUC 14 Boundaries



HUC 14 Subwatersheds Stream Centerlines Preservation Area Municipal Boundaries







Figure 5: Total Forest Area

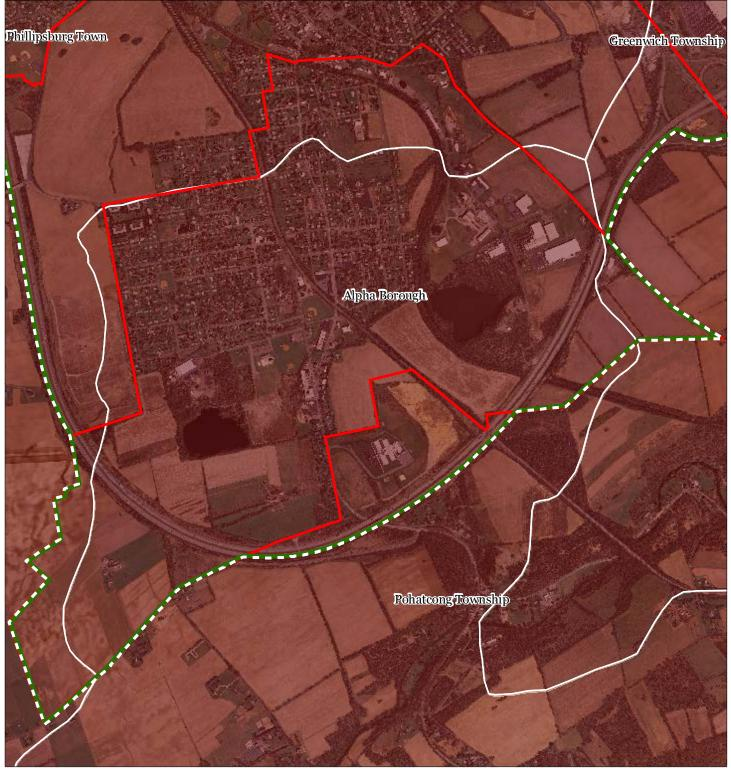








Figure 6: Forest Subwatersheds



Forest Integrity by HUC14 Subwatershed

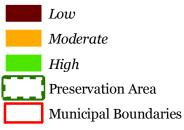
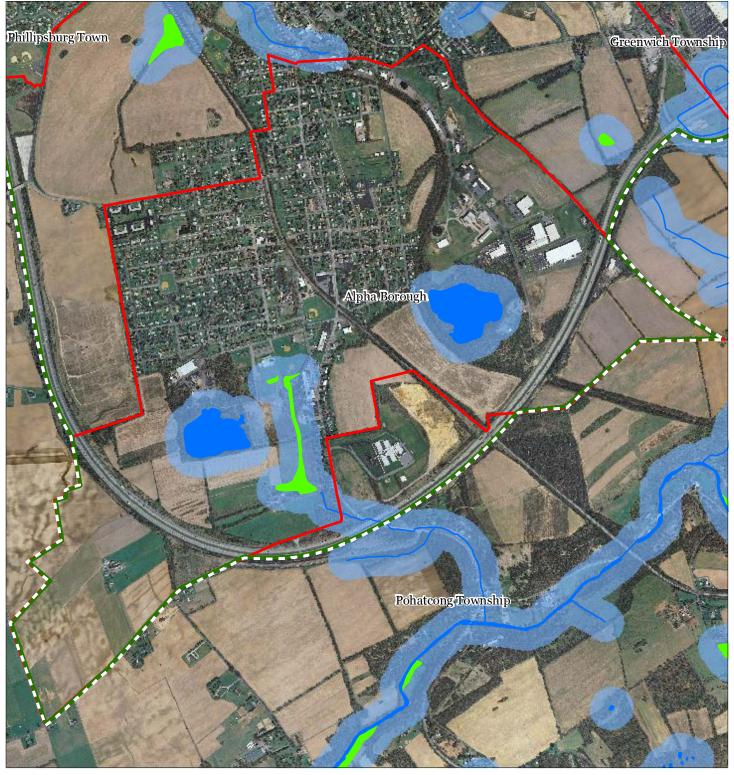
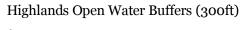






Figure 7: Highlands Open Waters





- Streams
- Wetlands
- Lakes & Ponds
- Preservation Area
- Municipal Boundaries

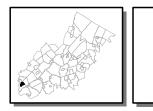
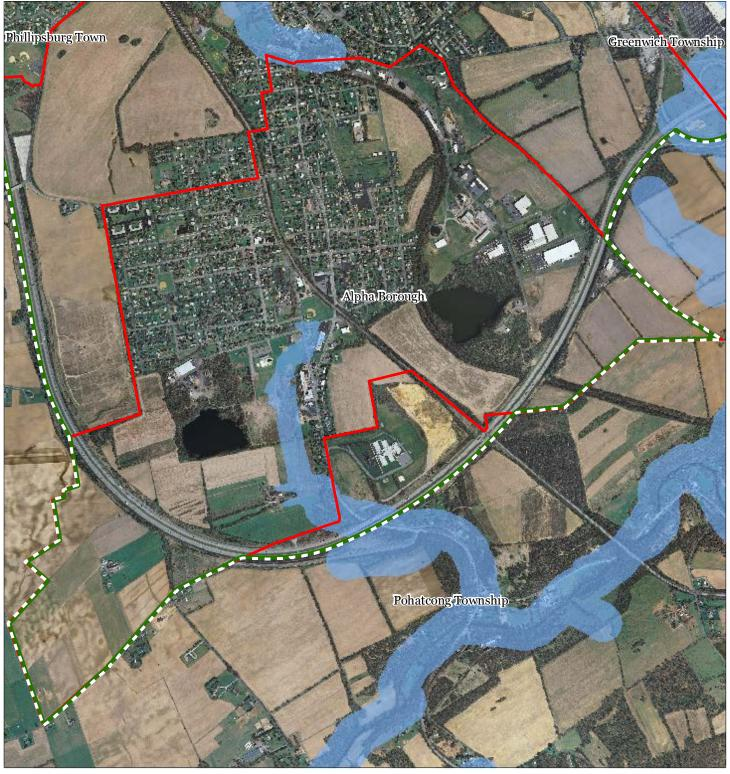






Figure 8: Highlands Riparian Area

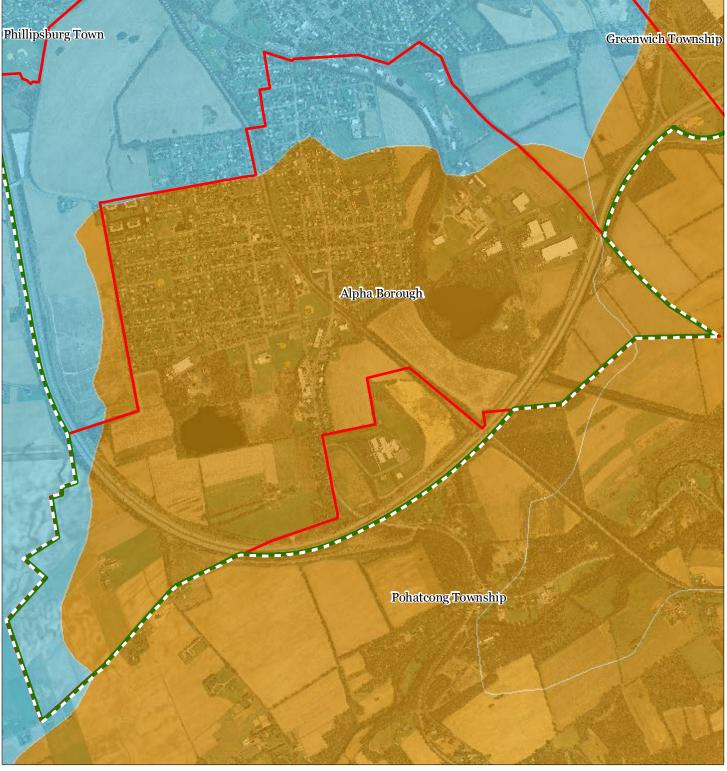


Riparian Area Preservation Area Municipal Boundaries





Figure 9: Watershed Values



Watershed Values by HUC14 Subwatershed

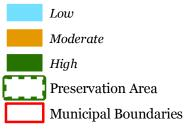
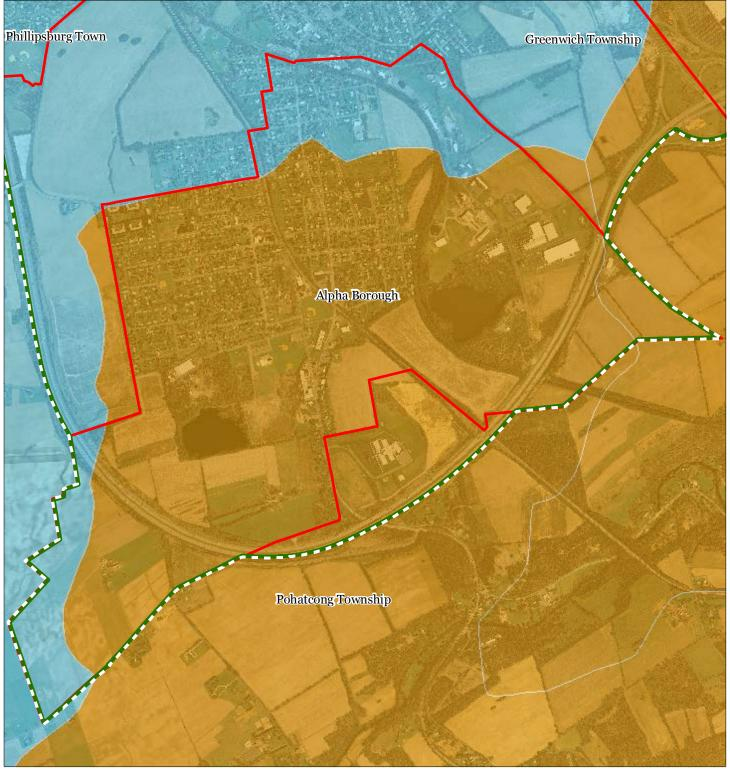








Figure 10: Riparian Integrity



Riparian Integrity by HUC14 Subwatershed

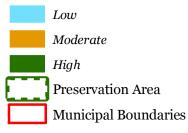
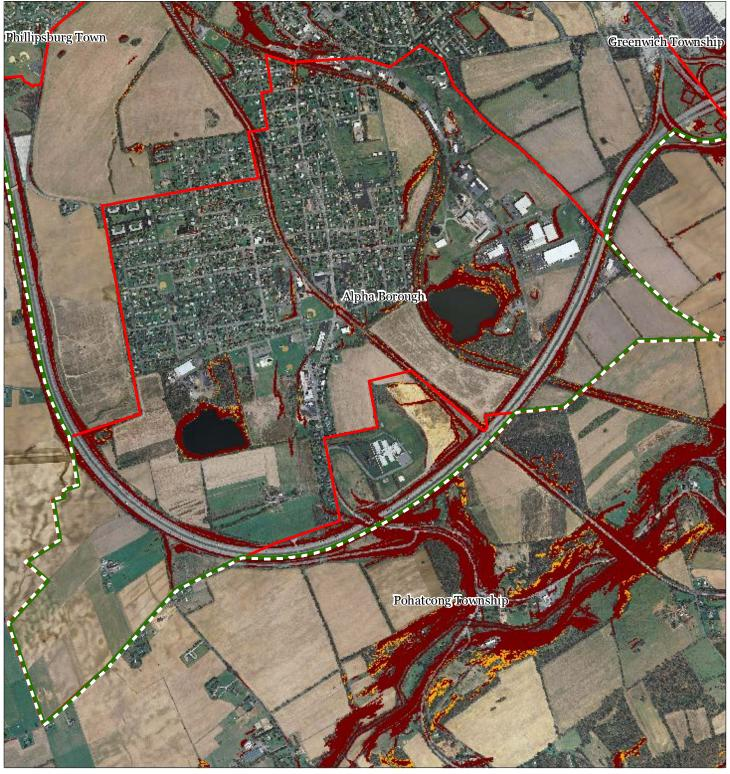






Figure 11: Steep Slope Protection Areas



Steep Slope

 Moderate

 Severe

 Preservation Area

 Municipal Boundaries







Figure 12: Critical Wildlife Habitat



Critical Wildlife Habitat Preservation Area Municipal Boundaries

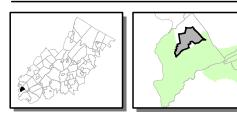




Figure 15: Preserved Lands

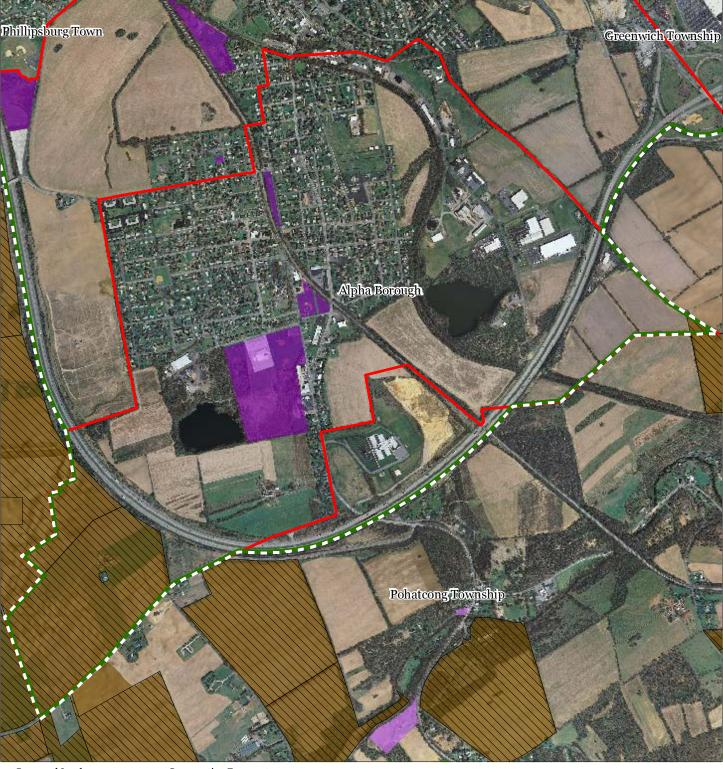


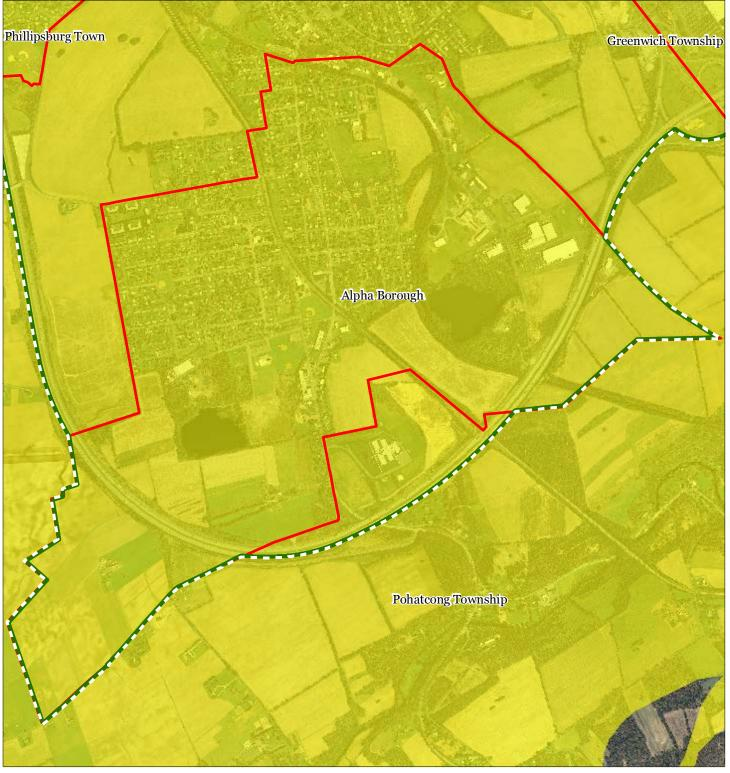








Figure 18: Carbonate Rock Area



Carbonate Rock Area Preservation Area Municipal Boundaries

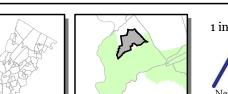
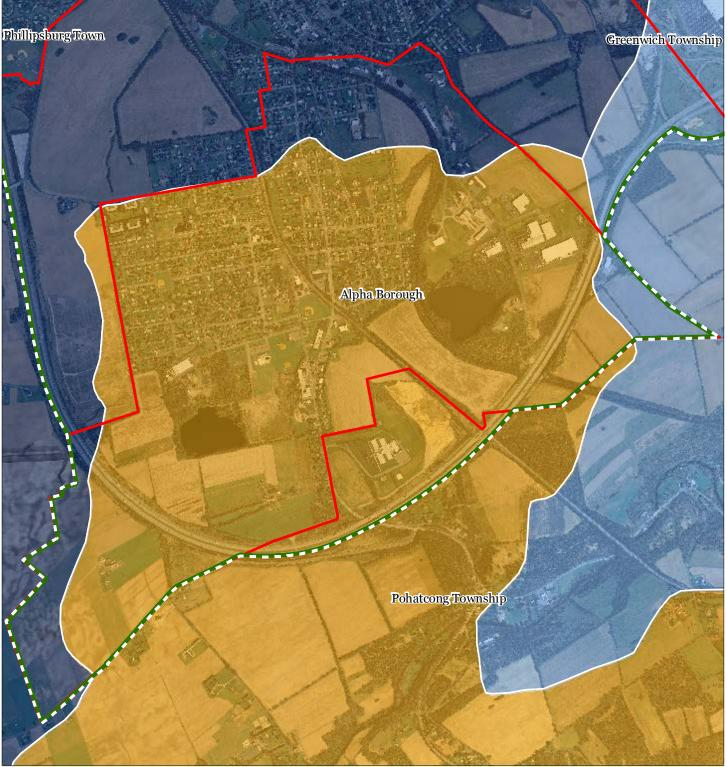





Figure 20: Net Water Availability



Net Water Availability By HUC14 Million Gallons Per Day (MGD)



Preservation Area
Municipal Boundaries



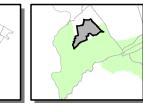
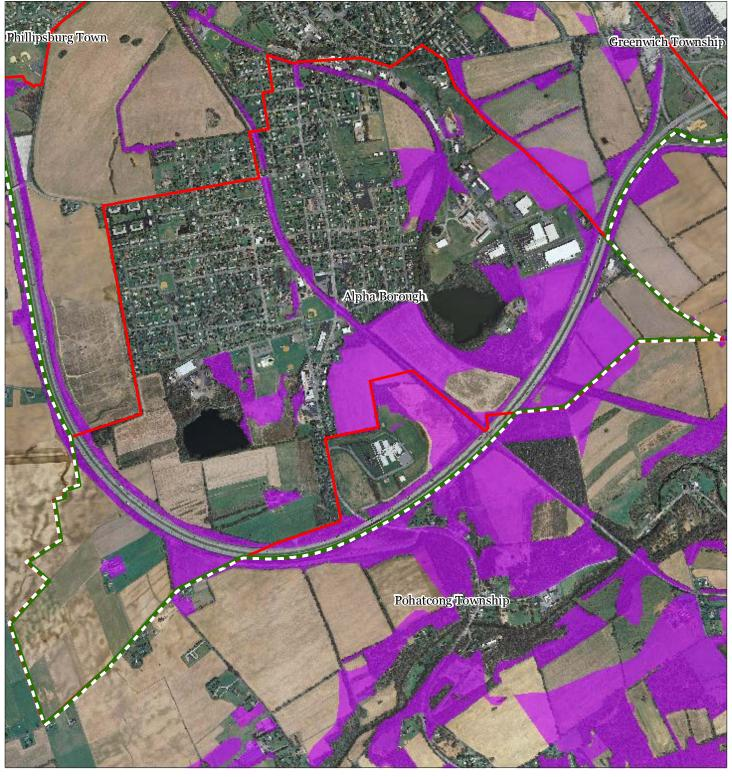




Figure 21: Prime Ground Water Recharge Areas



Prime Groundwater Recharge Areas Preservation Area Municipal Boundaries

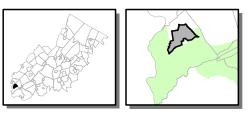
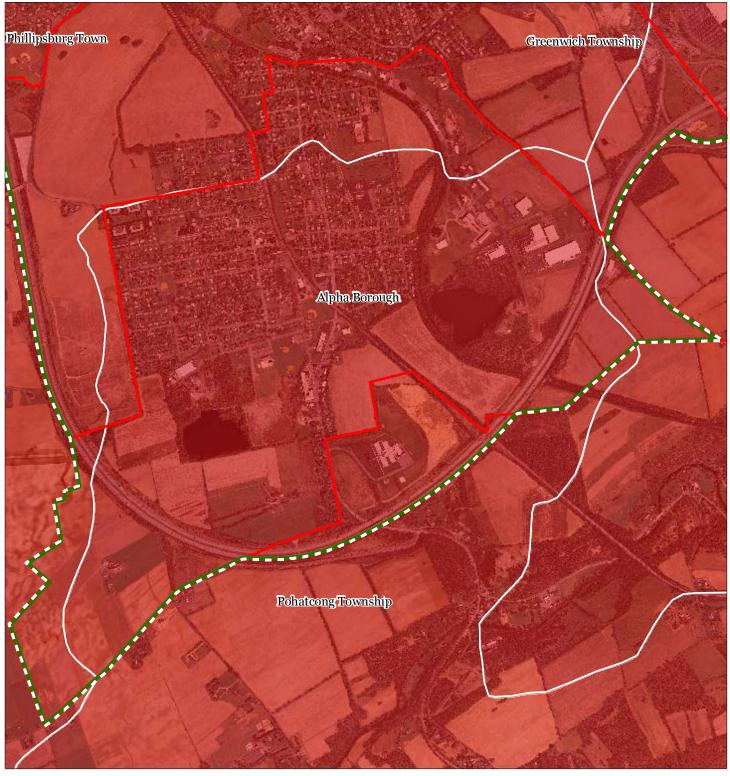




Figure 22: HUC 14s on NJDEP Impaired Waters List



Impaired Waters Overall Assessment by HUC14 Subwatershed

- Non Impacted
 Insufficient Data Available
 Moderate
 Water Quality Impaired
 Preservation Area
 - Municipal Boundaries



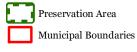




Figure 23: Wellhead Protection Areas



- Public Community Wells
- Public Non-Community Wells
- Wellhead Protection Areas
- 2-Year Tier
 - 5-Year Tier
 - 🏹 12-Year Tier





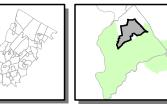
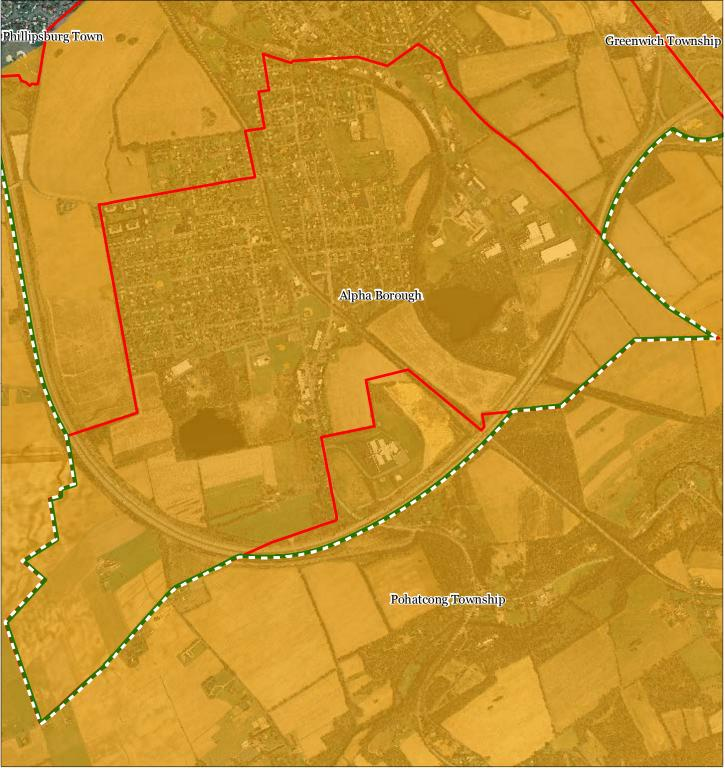




Figure 24: Agricultural Resource Area



Agricultural Resource Area Preservation Area Municipal Boundaries





Figure 25: Agricultural Priority Area



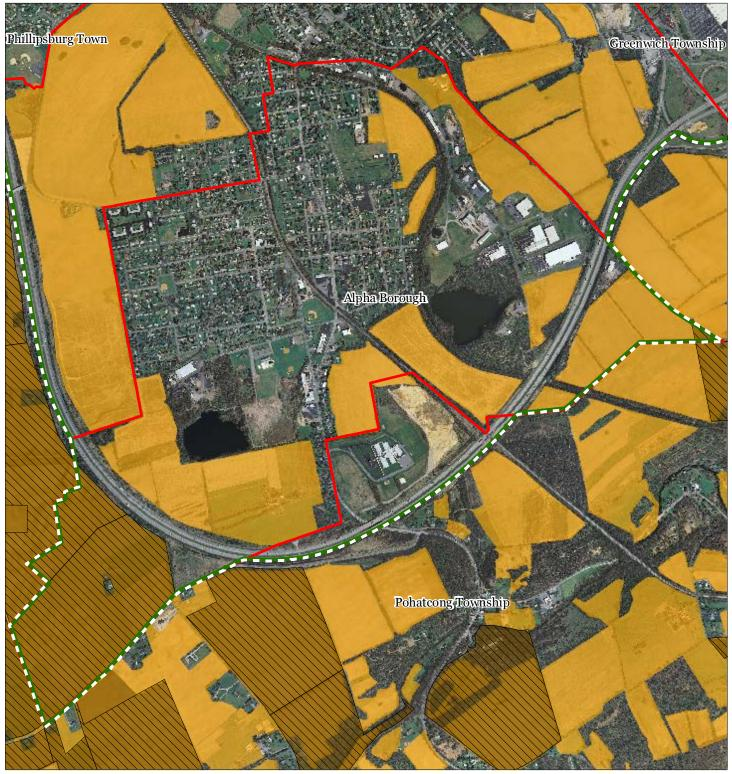
Agricultural Priority Area







Figure 26: Preserved Farms, SADC Easements, All Agricultural Uses



SADC Easements



SADC Final SADC Preserved

Preserved Farmland

Agriculture Uses

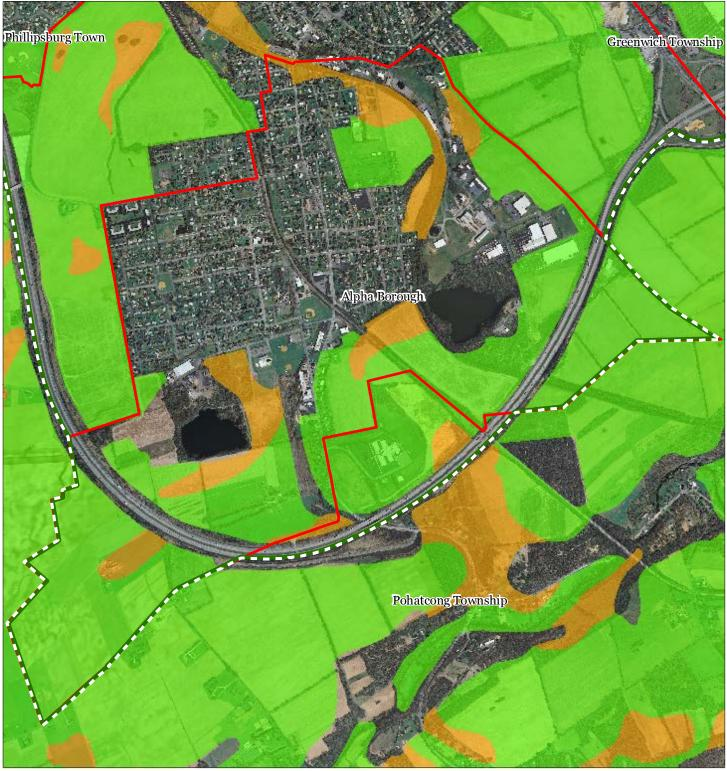
Preservation Area Municipal Bounda

Municipal Boundaries






Figure 27: Important Farmland Soils



Important Farmland Soils



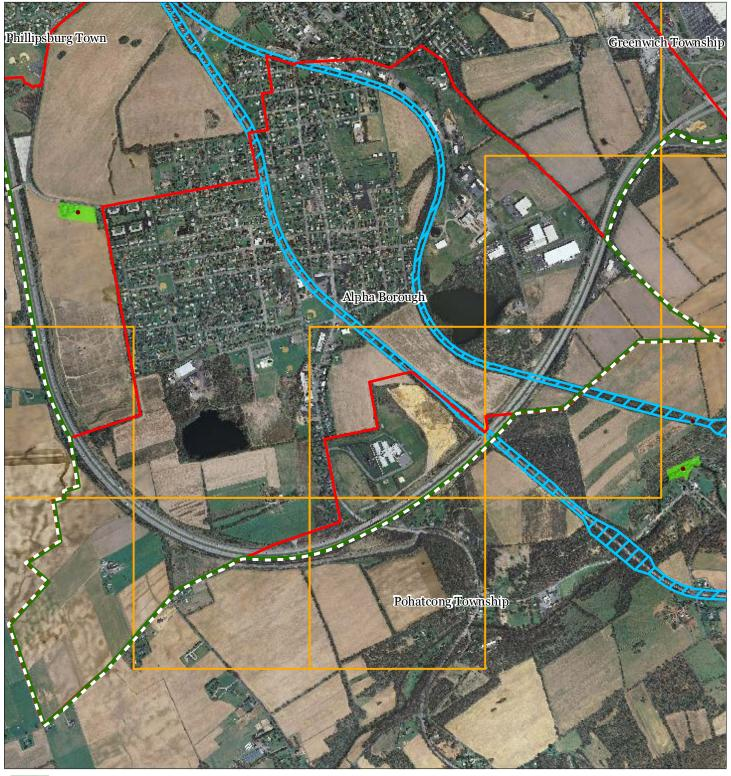
Prime Farmland Farmland of Local Importance Farmland of Statewide Importance Farmland of Unique Importance Preservation Area Municipal Boundaries







Figure 28: Historic, Cultural, and Archaeological Resources Inventory



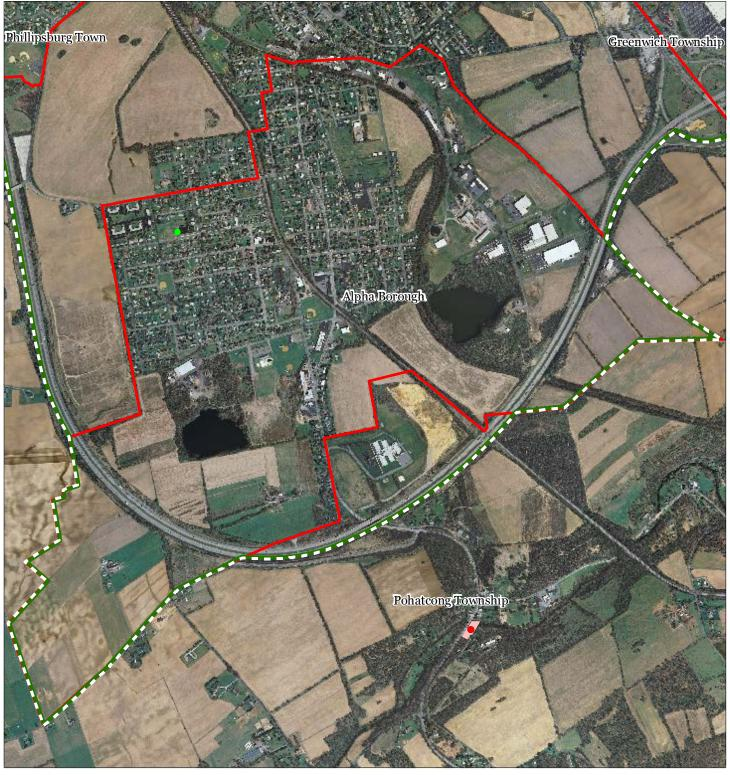


Preservation Area Municipal Boundaries Archaeological Grids (1 sqmi) NJ Historic Districts Historic Property Points Historic Property Polygons





Figure 30: Highlands Contaminated Site Inventory



Highlands Contaminated Site Inventory

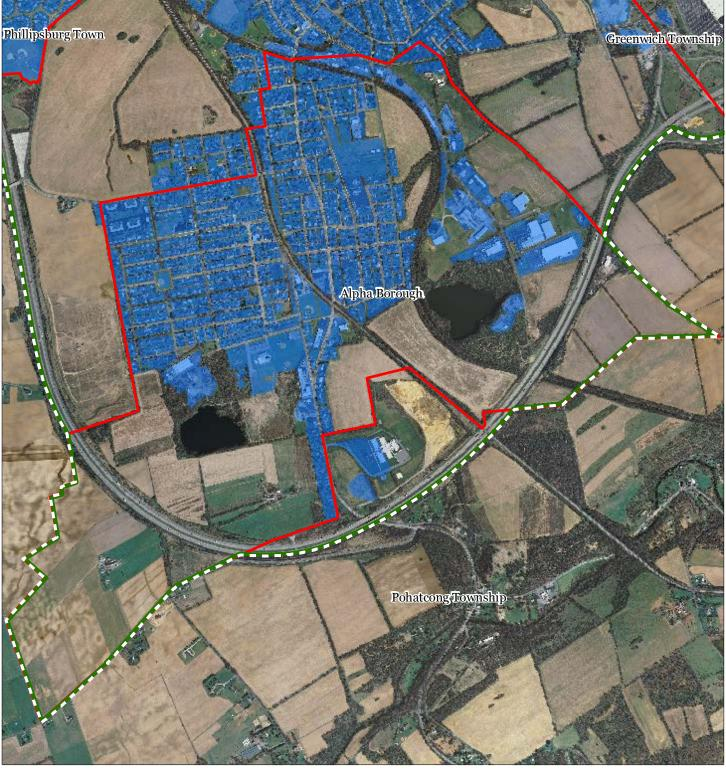
- Tier 1 Sites
 Tier 1 Sites (Polygons)
- Tier 2 Sites
 - Preservation Area
 - Municipal Boundaries







Figure 31: Public Community Water Systems

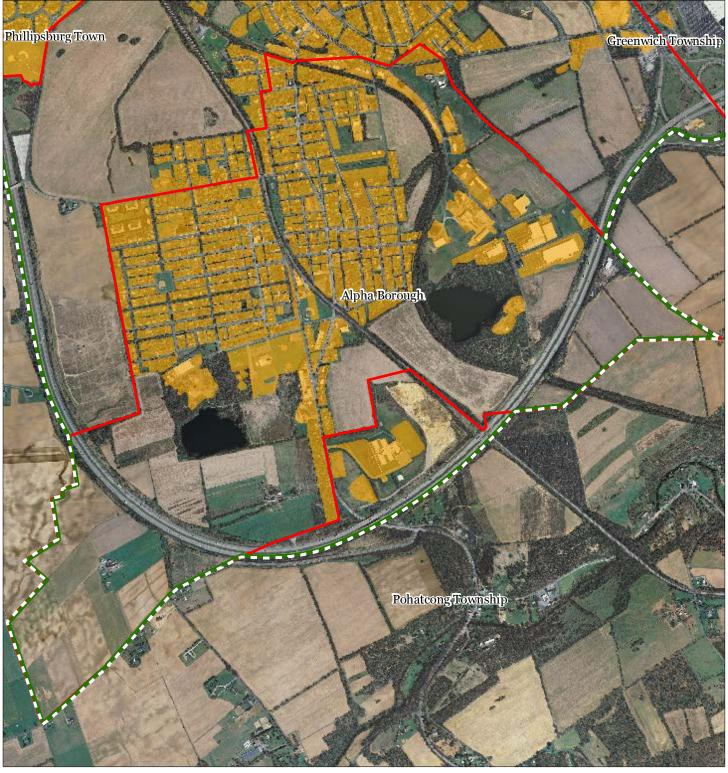


Public Community Water Systems Preservation Area Municipal Boundaries





Figure 32: Highlands Domestic Sewerage Facilities



Highlands Domestic Sewerage Facilities

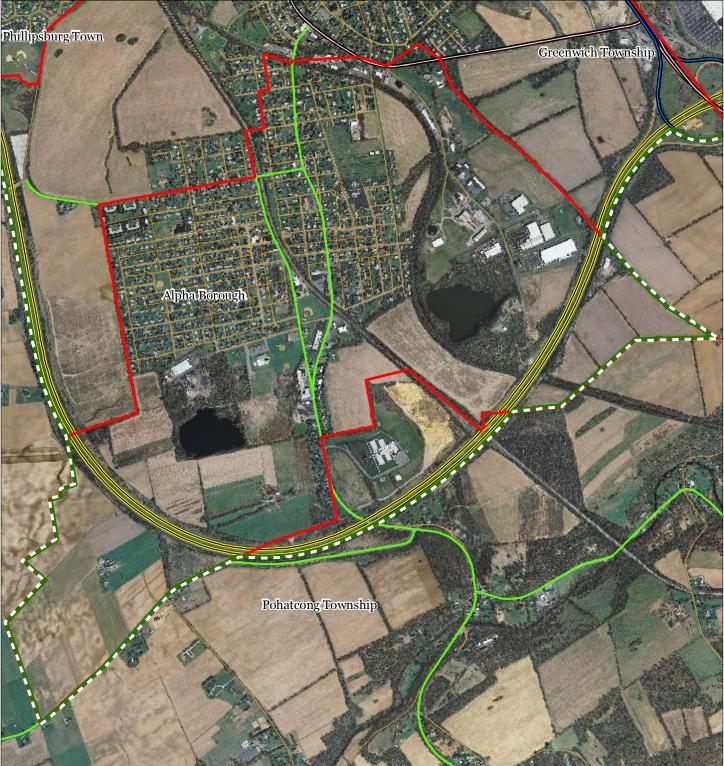
Preservation Area Municipal Boundaries

Existing Area Served





Figure 33: Highlands Roadway Network



Roadway Network

- Interstate Highways
- U.S. Routes
- *State Routes*
 - *County Routes*
 - ---- Local Routes

Preservation Area Municipal Boundaries



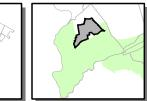
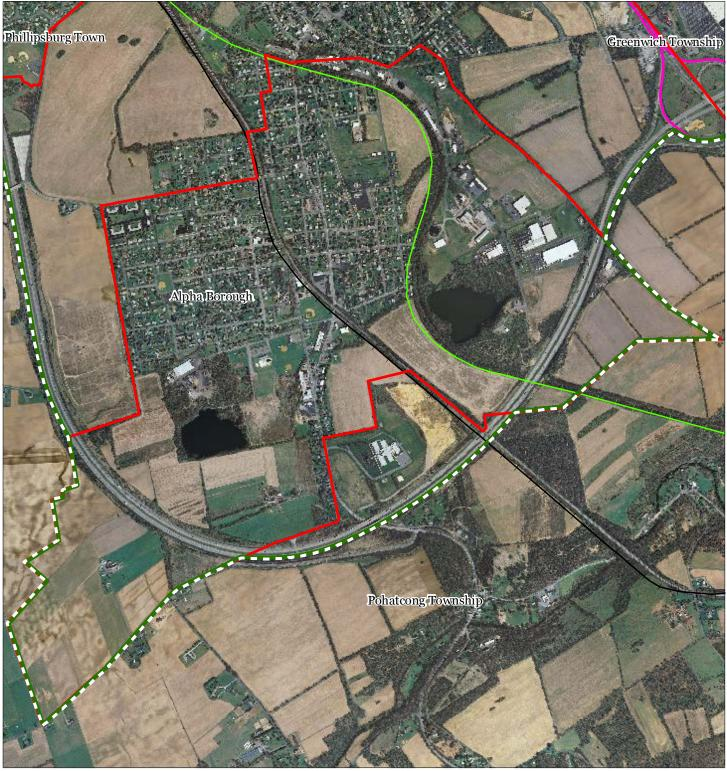




Figure 34: Highlands Transit Network



Rail Network

- Boonton Line

 \bullet

†

Rail Stations

Airports

Park and Ride Sites

NJ Transit Bus Lines

Private Bus Lines

- Morris and Essex Line
- Raritan Valley Line
- Freight Rail Lines
- ----- Freight Rail Lines
- Abandoned Freight Rail



