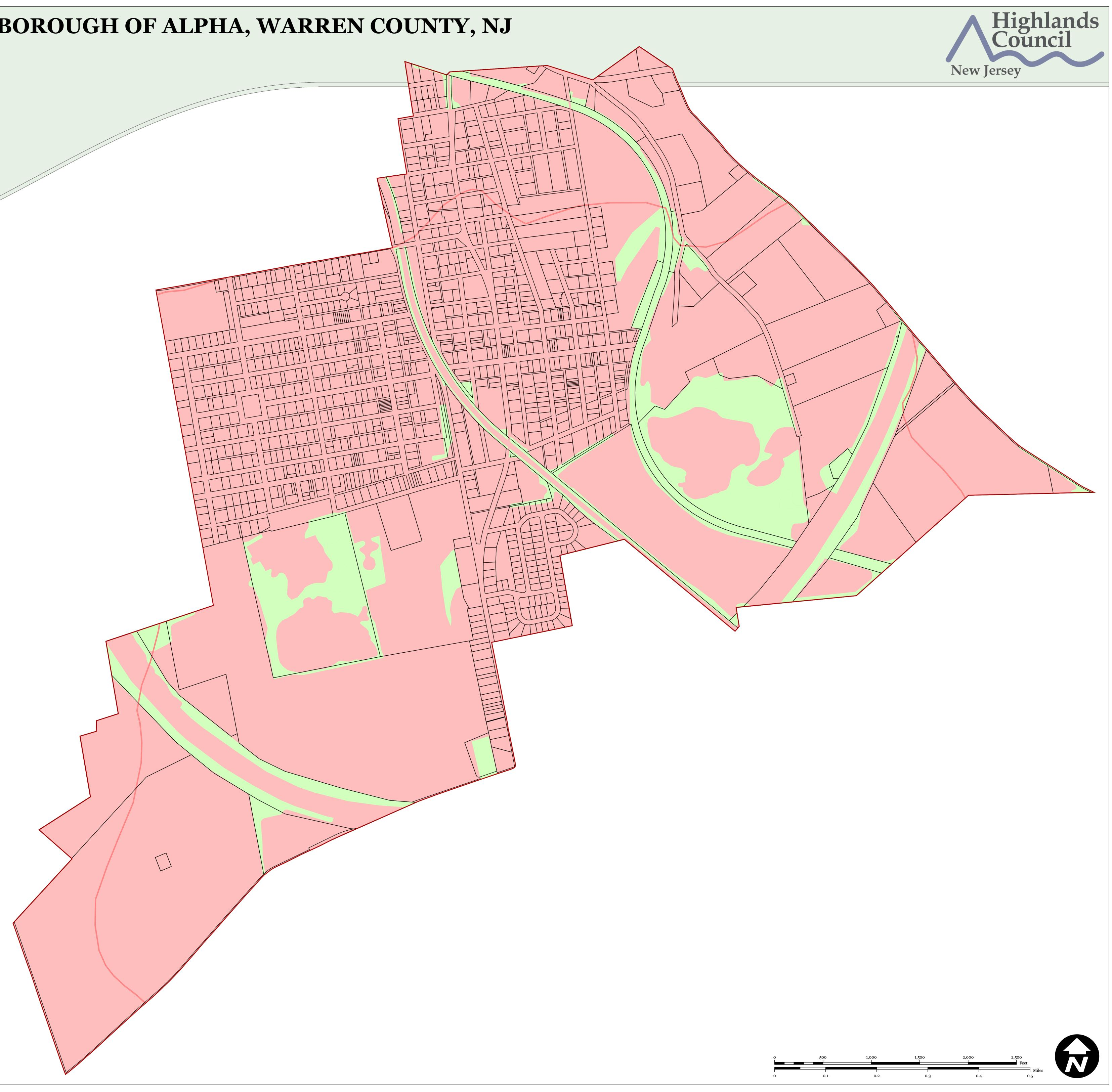


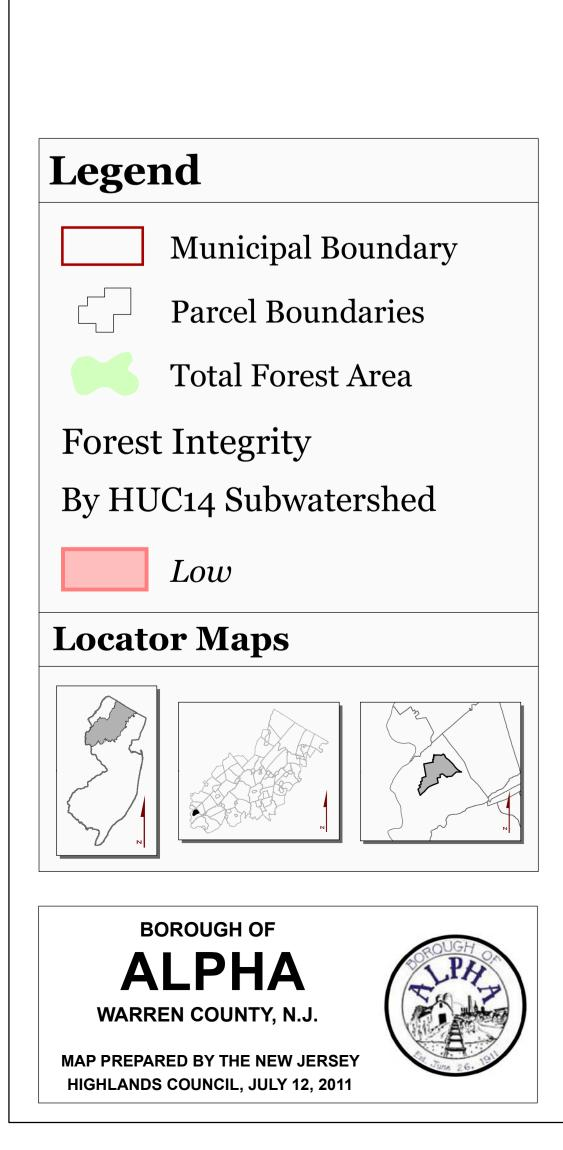
0	500	1,000	1,500
0	0.1	0.2	

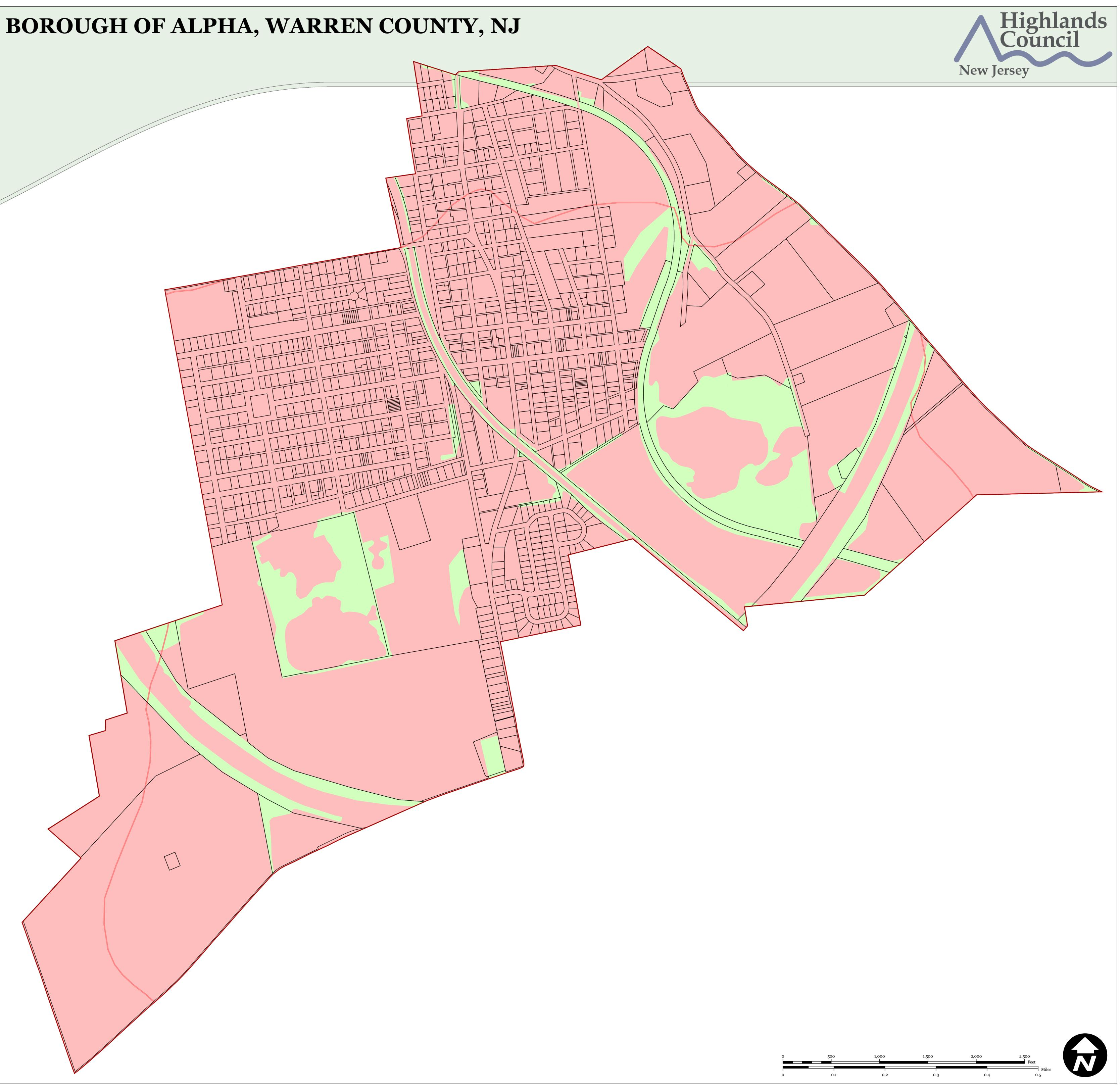
Exhibit 2:

Borough of Alpha Highlands Planning Area

Total Forest Area Forest Subwatershed Integrity Areas







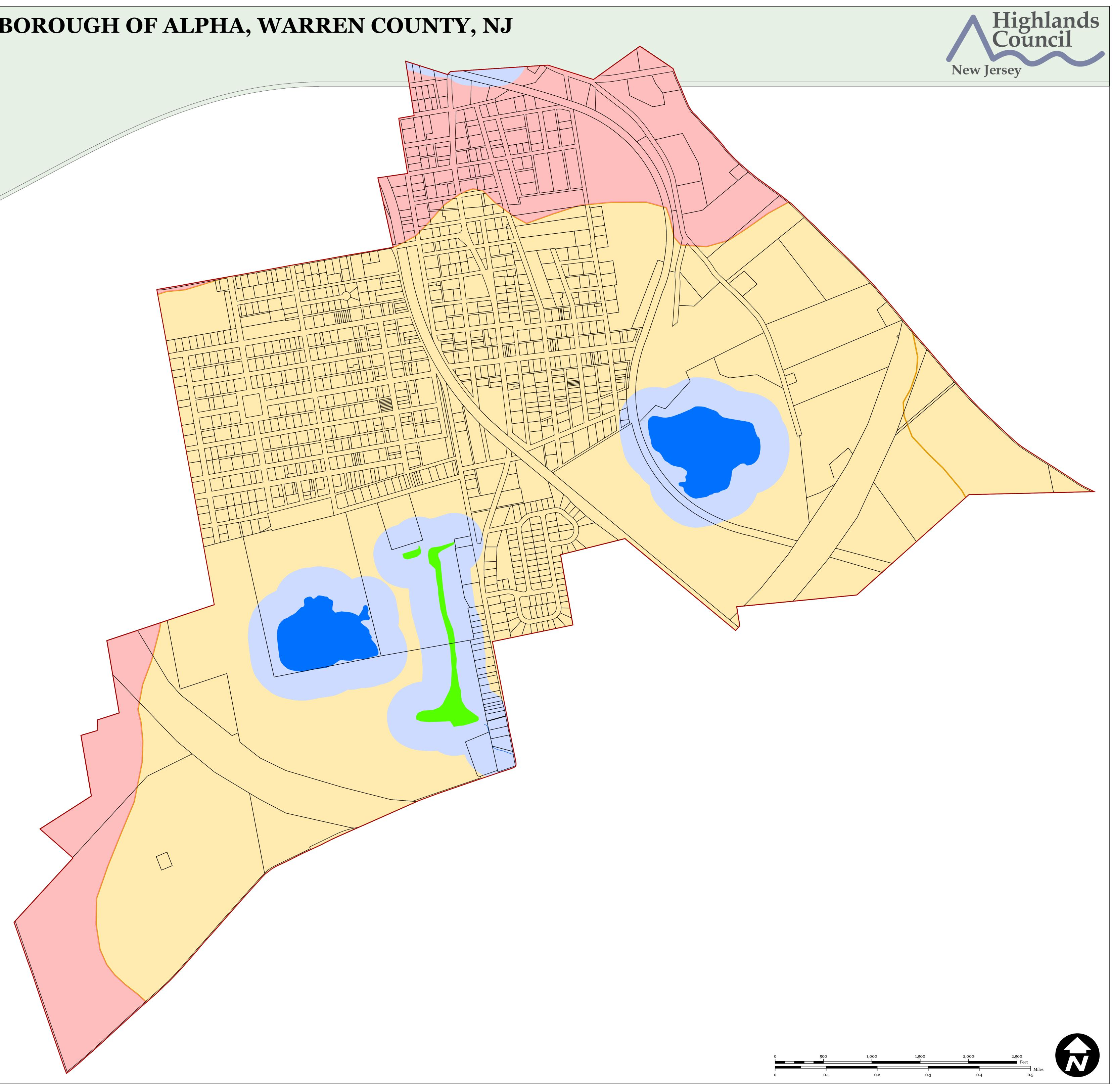
0	500	1,000	1,500
0	0.1	0.2	

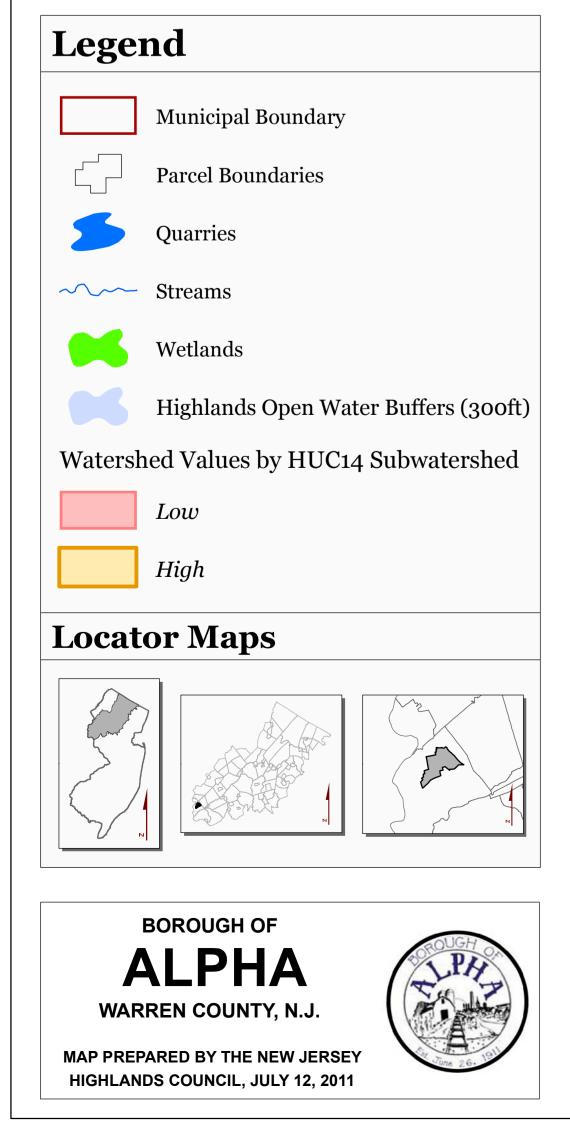
Exhibit 3:

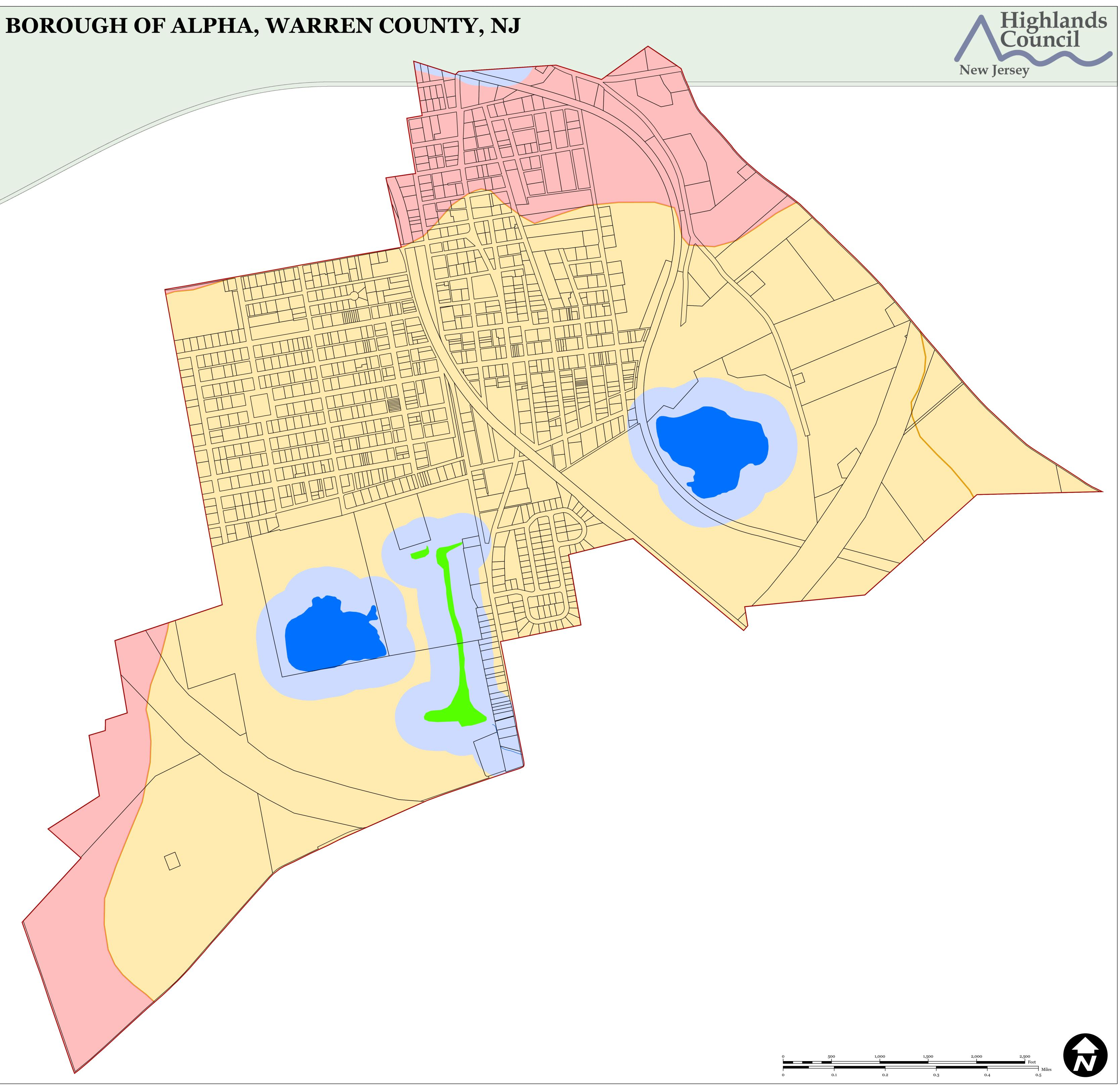
Borough of Alpha Highlands Planning Area

Highlands Open Waters

Watershed Resource Value Areas







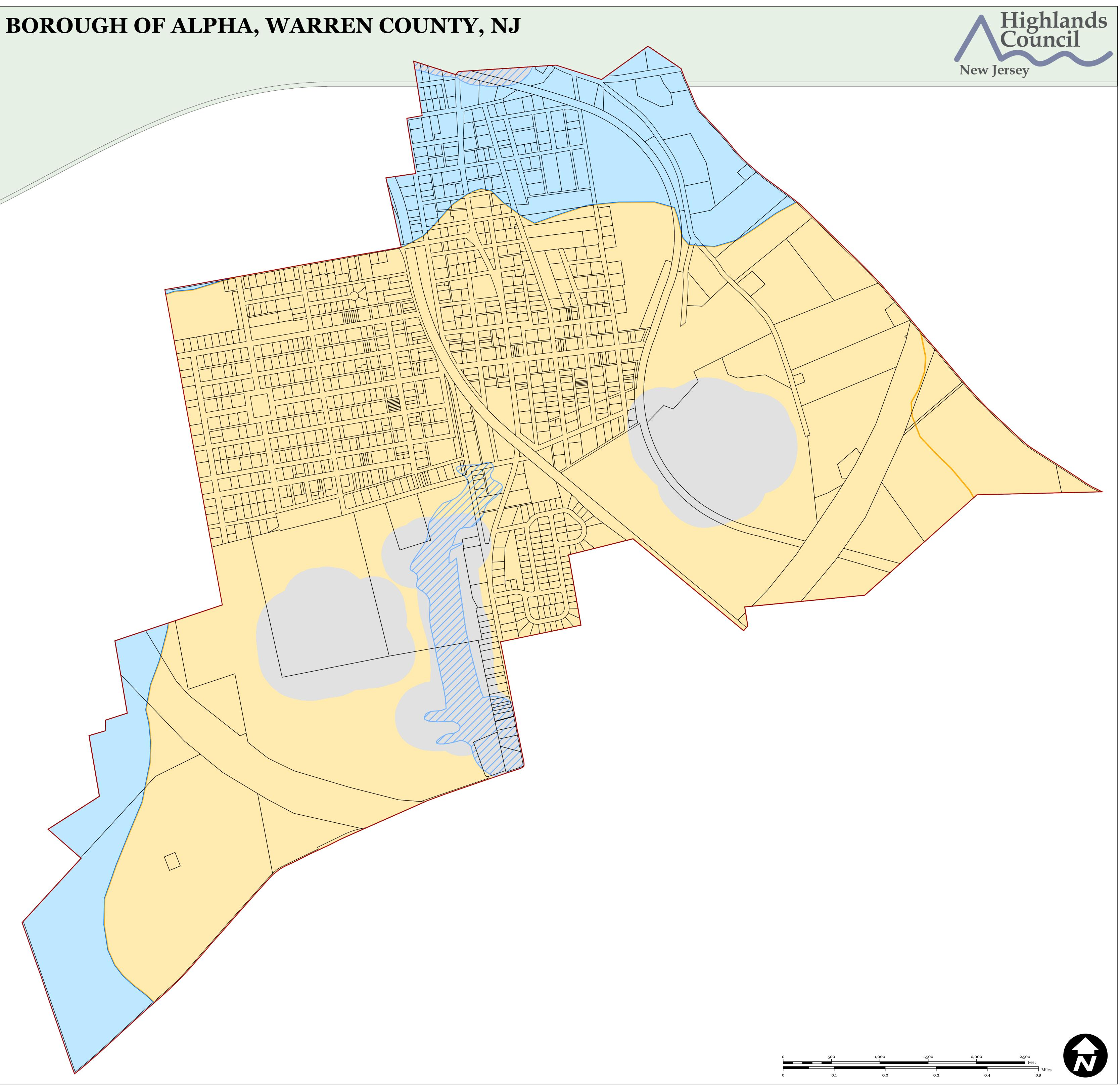
0	500	1,000	1,500
0	0.1	0.2	

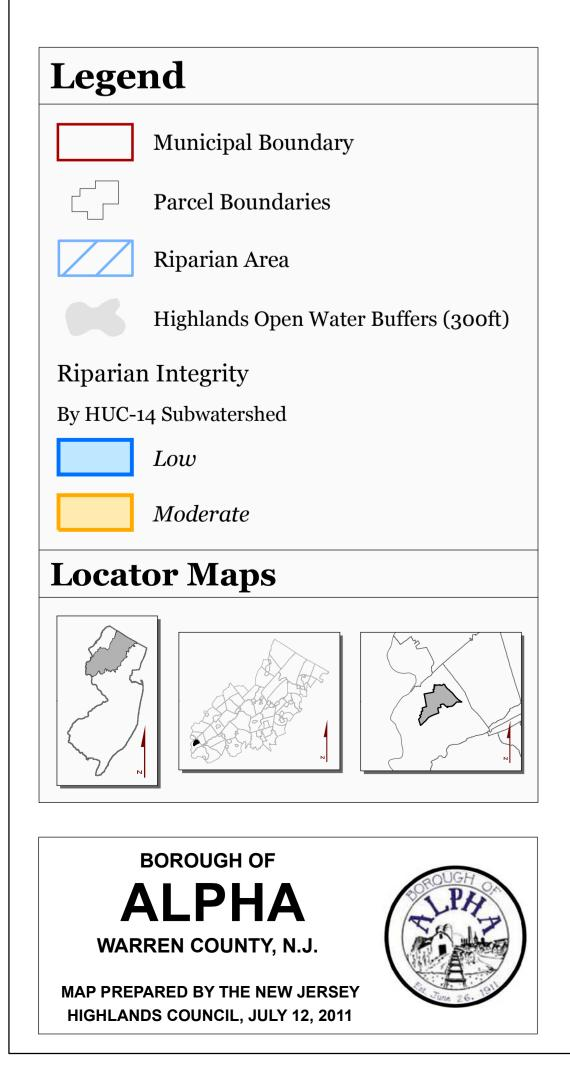
Exhibit 4:

Borough of Alpha Highlands Planning Area

Riparian Area

Riparian Subwatershed Integrity Areas

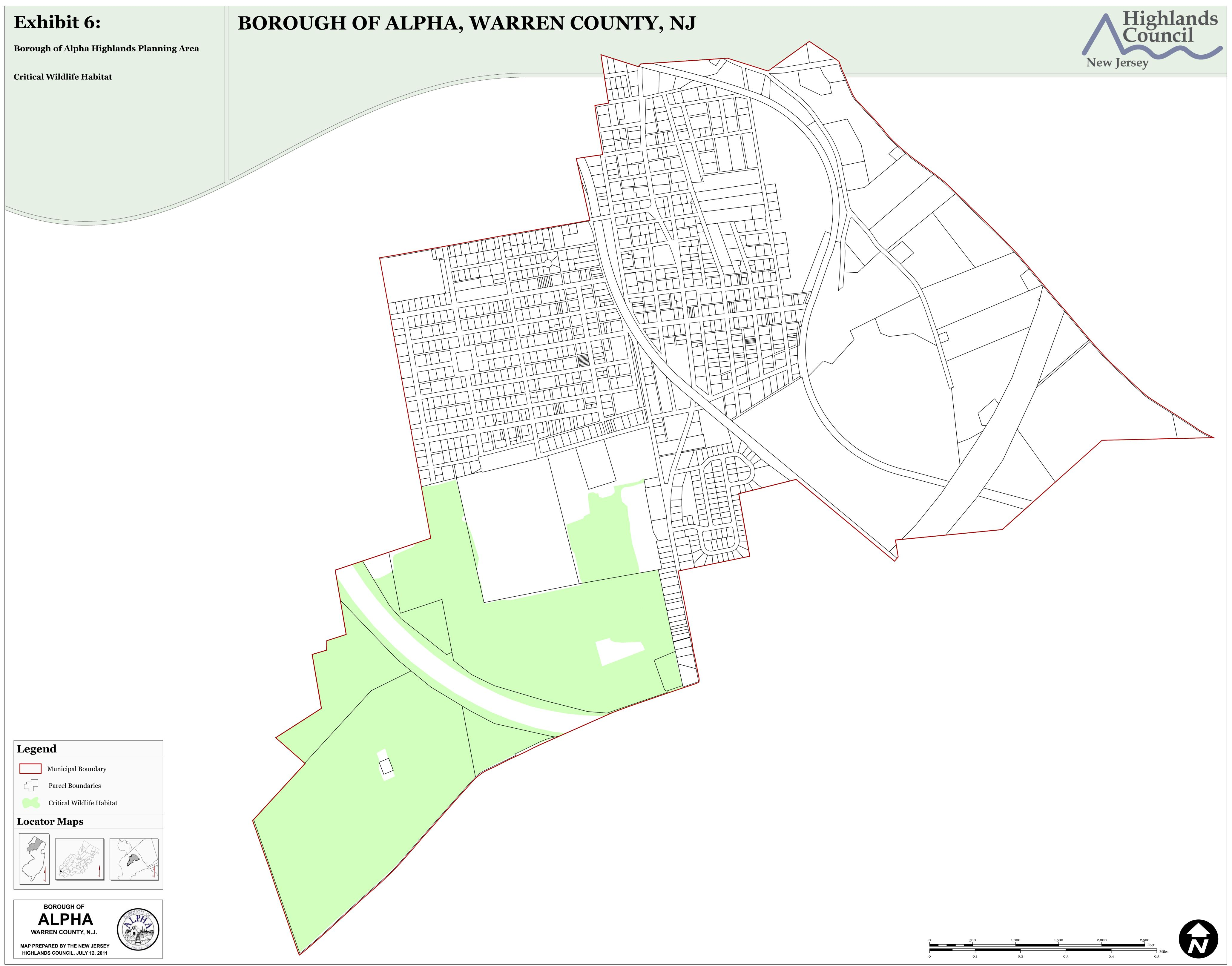


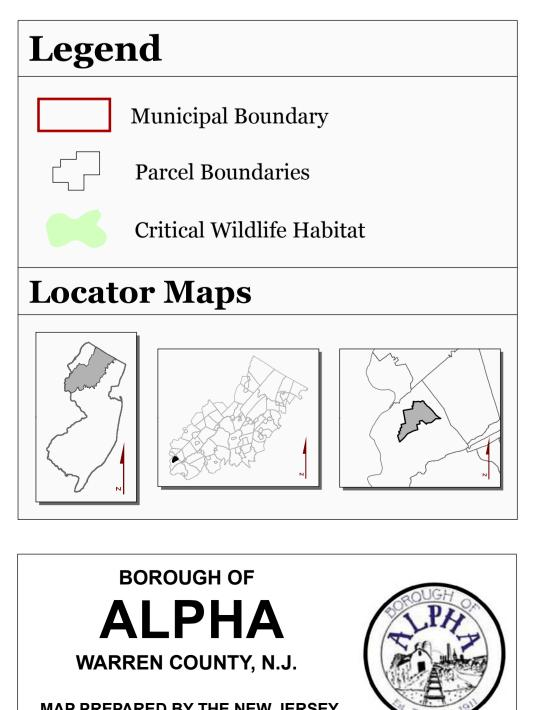


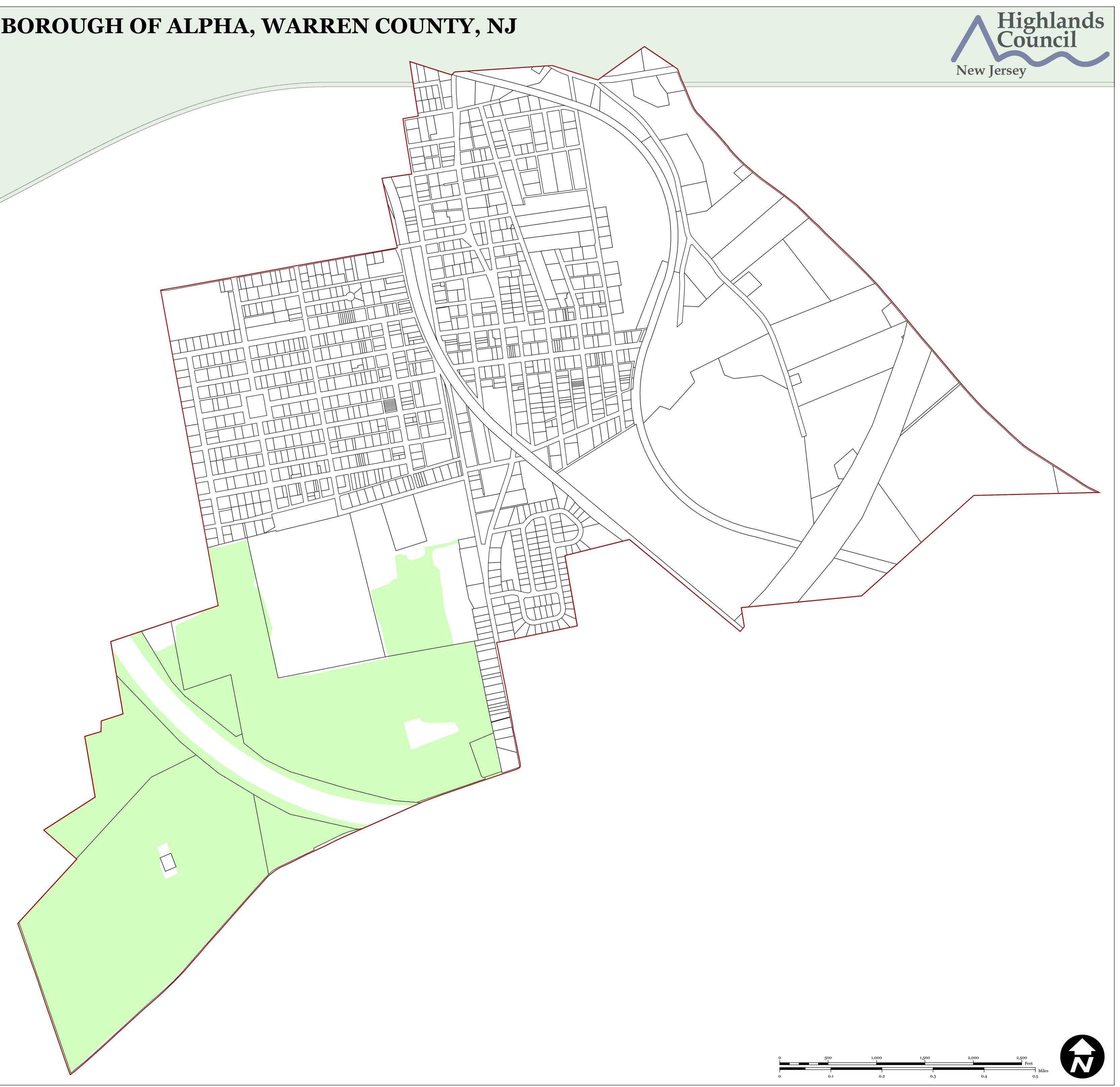
0	500	1,000	1,500
0	0.1	0.2	



0	500	1,000	1,50
			11 23
0	0.1	0.2	







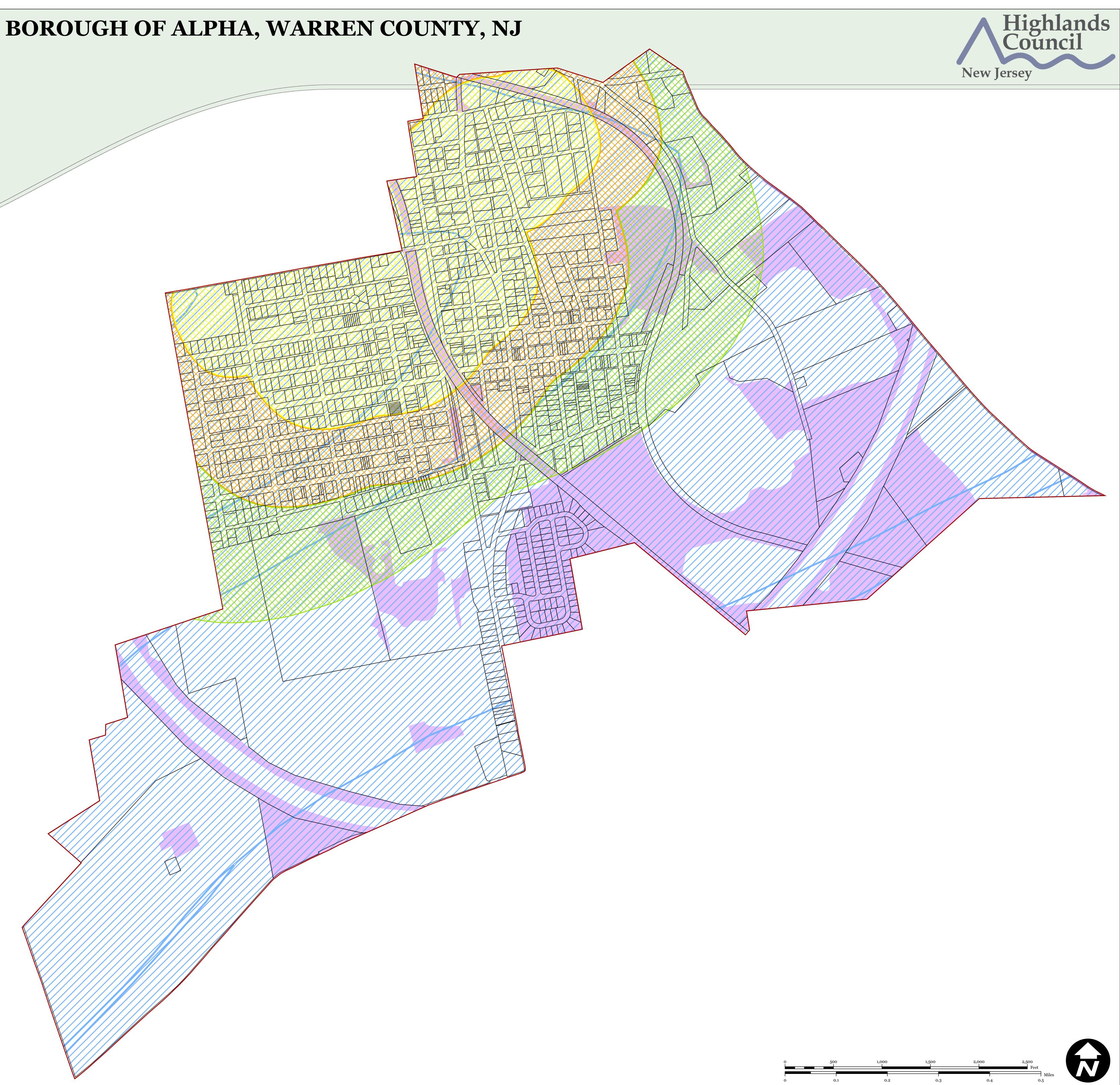
0	500	1,000	1,500
0	0.1	0.2	

Exhibit 7:

Borough of Alpha Highlands Planning Area

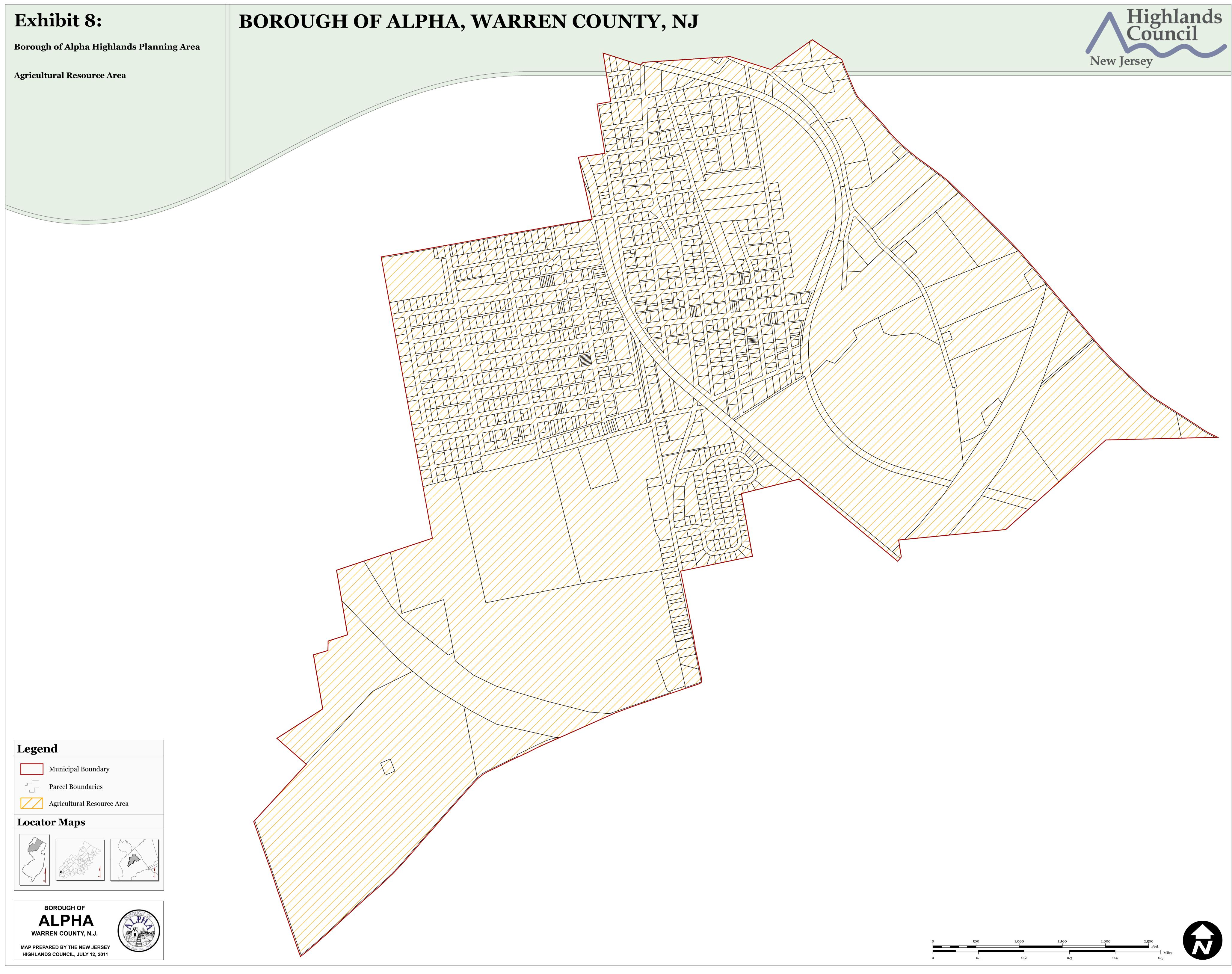
Carbonate Rock Area

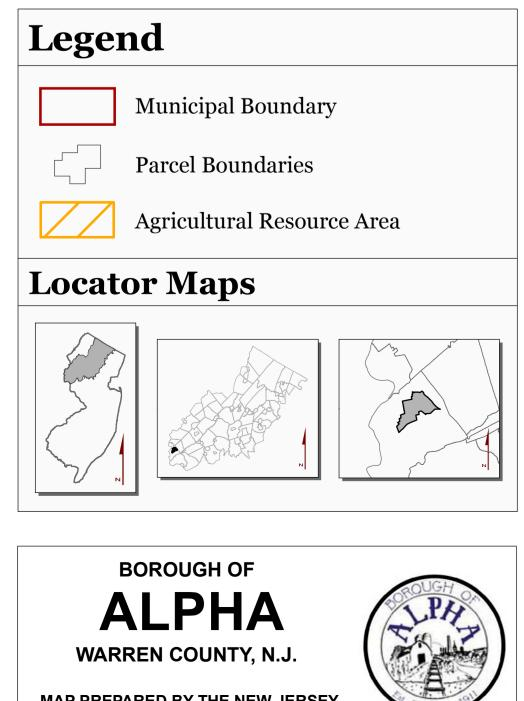
Prime Ground Water Recharge Area Wellhead Protection Areas

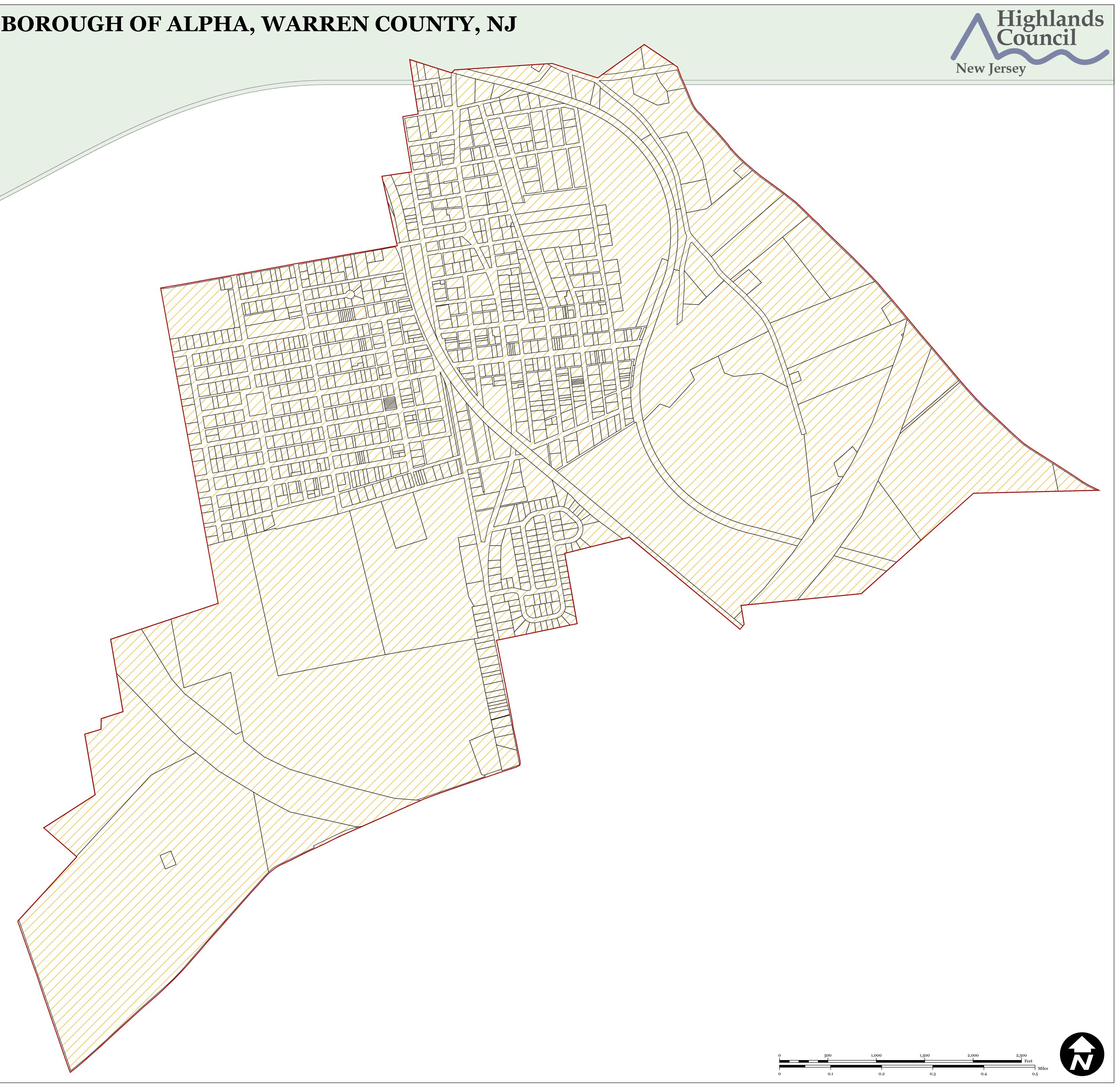




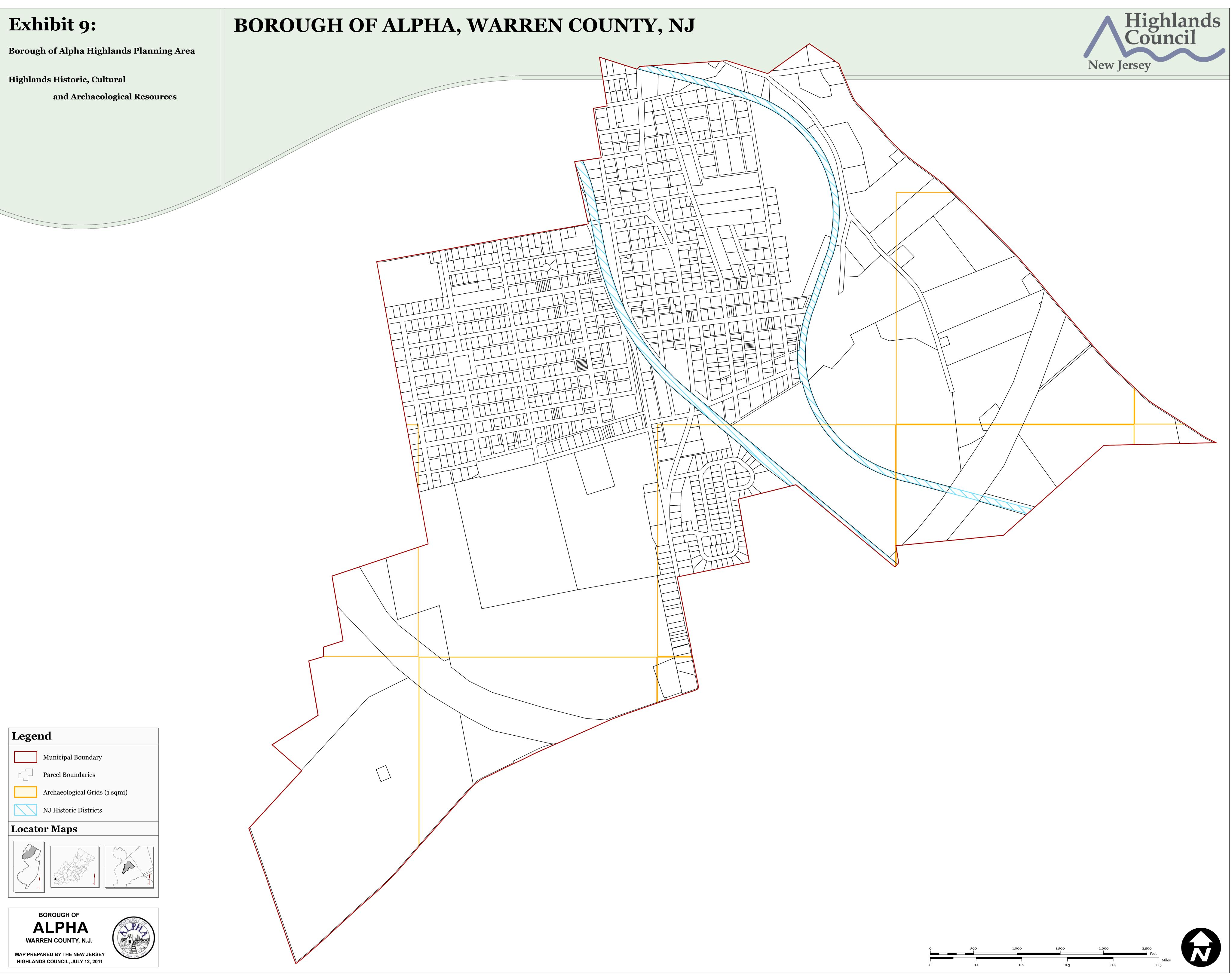
0	500	1,000	1,500
0	0.1	0.2	

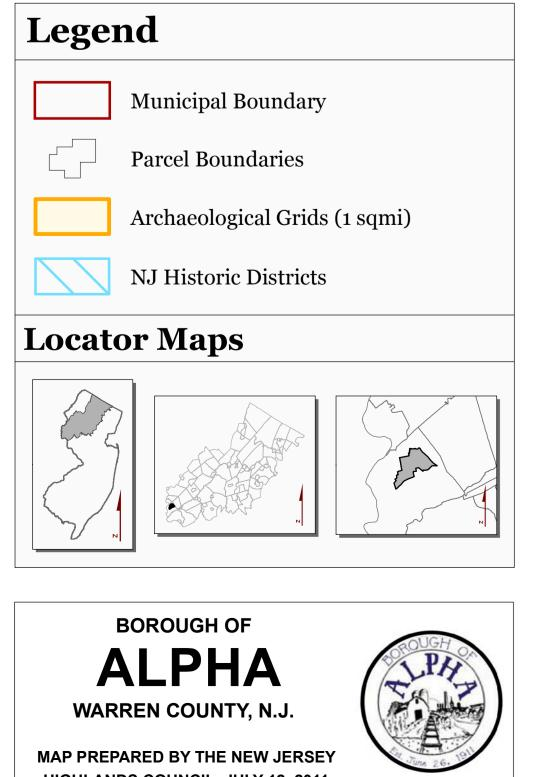






0	500	1,000	1,50
0	0.1	0.2	





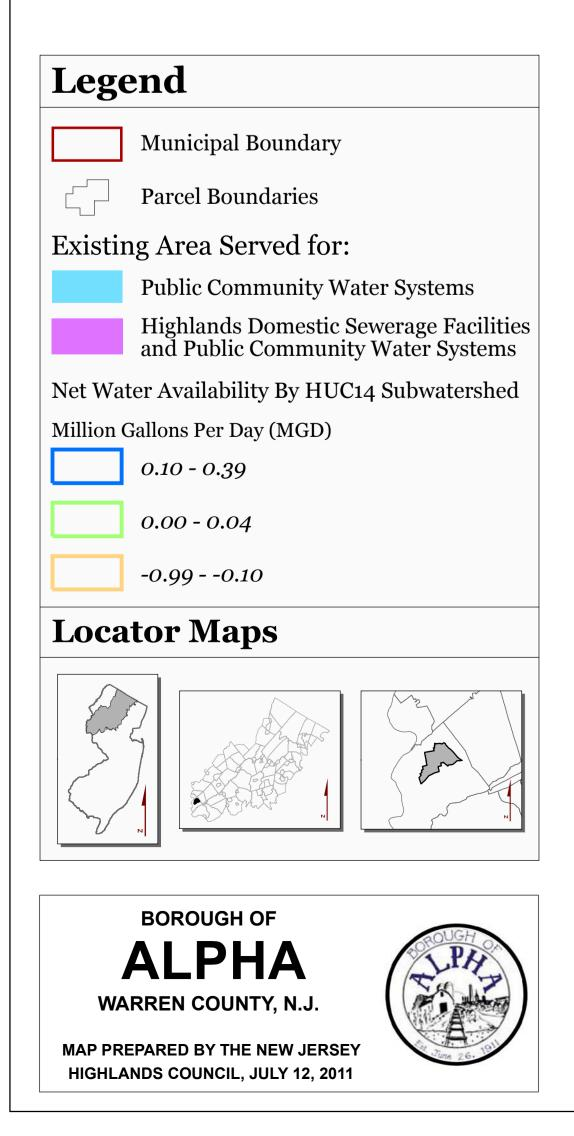
0	500	1,000	1,500
0	0.1	0.2	

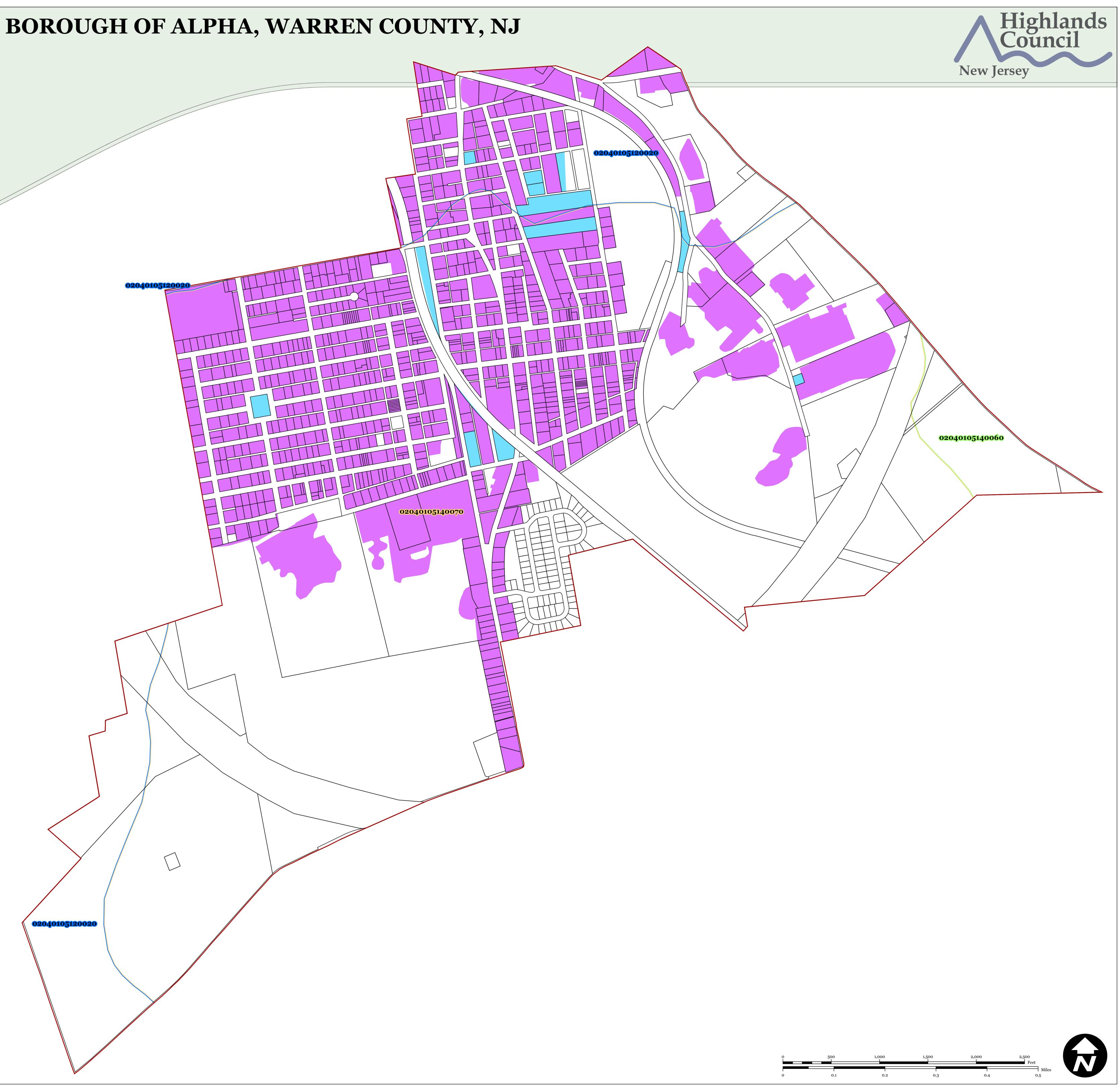
Exhibit 10:

Borough of Alpha Highlands Planning Area

Net Water Availability by HUC-14 Subwatershed **Highlands Domestic Sewerage Facilities Public Community Water Systems**

02040105120020





0	500	1,000	1,50
0	0.1	0.2	