



Site Remediation and Waste Management Program

Off-Site Source Ground Water Investigation Technical Guidance

September 2018 Version 1.1

Table of Contents

1.0	Introduction
1.1	Intended Use of Guidance Document
1.2	Document Overview
2.0	Administrative Requirements
2.1	Regulatory Basis
2.2	Affirmative Obligation to Investigate/Remediate Discharges
2.3	Contamination Discovered/Department Notification
2.4	On-Site Ground Water Contamination from an Off-Site Source is Verified
2	.4.1 Unregulated Heating Oil Tanks
3.0	Preliminary Assessment7
3.1	Preliminary Assessment Tools7
3.2	Preliminary Conceptual Site Model (CSM) and Lines of Evidence
4.0	Off-Site Source Ground Water Investigation
4.1	Data Objectives
4	.1.1 Ground Water Flow Direction Determination
4	.1.2 Document that Contamination is Migrating or has
	Migrated onto the Site from an Off-Site Source
4	.1.3 Demonstrate a Migration Pathway between the Off-Site
	Source and On-Site Area of Concern10
4	.1.4 Demonstrate that there is no Contribution from any On-Site Area of Concern10
4.2	Use of Existing Data
4.3	Refine the Conceptual Site Model11
4.4	Adequate Demonstration of an Off-Site Source11
5.0	Introduction to Case Studies

FIGURES

Figure 1 Off-site Source Investigation Flow Chart	
---	--

TABLES

Table 1 Data Gathering Tools Table	14
Table 2 Potential Line of Evidence Checklist	21

APPENDICES

Appendix A Service Station Case Study	
Appendix B Multi-Scenario Case Study	
Appendix C Acronyms	

Off-Site Source Technical Guidance

1.0 Introduction

1.1 Intended Use of Guidance Document

This guidance document is designed to help the person responsible for conducting the remediation (PRCR) to comply with the New Jersey Department of Environmental Protection (Department or NJDEP) requirements established by the Technical Requirements for Site Remediation (Technical Rules), N.J.A.C. 7:26E. This guidance will be used by many different people involved in the remediation of a contaminated site, such as Licensed Site Remediation Professionals (LSRP), Non-LSRP environmental consultants, and other environmental professionals. Therefore, the generic term "investigator" will be used to refer to any person that uses this guidance to remediate a contaminated site on behalf of the PRCR, including the PRCR itself.

The procedures for a person to vary from the technical requirements in regulation are outlined in the Technical Rules at N.J.A.C. 7:26E-1.7. Variances from a technical requirement or departure from guidance must be documented and adequately supported with data or other information. In applying technical guidance, the Department recognizes that professional judgment may result in a range of interpretations on the application of the guidance to site conditions.

This guidance supersedes any previous Department guidance issued on this topic. Technical guidance may be used immediately upon issuance. This guidance was prepared with stakeholder input. The following people were on the Committee that prepared this document:

<u>New Jersey Department of Environmental Protection representatives</u>: George Nicholas, Co-Chairperson (Retired) Christina Page, Chairperson Amy DaSilva Ray Pinkstone Ron Poustchi

External representatives: Michelle Barbaro, LUKOIL (Retired) Kari Brookhouse, LSRP, Wood Environment & Infrastructure Solutions, Inc. Ed Henke, Shell Oil Products US Chris Pittarese, LSRP, LSRP Consulting, Inc. Marc Policastro, Esq., Giordano, Halleran, & Ceisla Steve Posten, LSRP, Wood Environment & Infrastructure Solutions, Inc. Vamsee M. Veera, Key Environmental, Inc.

The Committee would also like to acknowledge the contributions of former Committee Members Gwen Zervas (NJDEP - Former Chairperson) and Bill Lindner (NJDEP).

1.2 Document Overview

This technical guidance focuses on the investigation necessary to determine if contaminated ground water is migrating onto a site from an off-site contaminant source. It provides tools and strategies to aid the investigator in developing lines of evidence to document this condition and identifies administrative

procedures for notifying the Department and issuing a Response Action Outcome (RAO) to address it. This Technical Guidance does not address soil, non-aqueous phase liquid, or sediments.

An off-site source of ground water contamination condition exists when one or more contaminants migrate onto a site from an off-site property. The term "off-site source" pertains to the ground water contamination migrating onto the subject site, not the actual source. The site may or may not have distinct ground water contamination attributable to the site itself. Section 3.9(a) of the Technical Requirements for Site Remediation (N.J.A.C. 7:26E) describes the steps to properly investigate and document the presence of an off-site source of ground water contamination. The investigation outlined in N.J.A.C. 7:26E-3.9(a) is optional. The person responsible for conducting remediation (PRCR, as defined in N.J.A.C. 7:26C-1.3) may choose to conduct an investigation in accordance with N.J.A.C. 7:26E 3.9(a) to be relieved of the responsibility to remediate it, or they may choose to remediate the contamination themselves. It is important to note that N.J.A.C. 7:26E-3.9 requires the investigator to document that contamination exist. However, N.J.A.C. 7:26E-3.9 does not require the investigator to document the actual location of the off-site source(s) that is causing the contamination.

The Department's Commingled Plume Technical Guidance document complements this document. A commingled plume condition defined in the Commingled Plume Technical Guidance as a condition that exists when ground water plumes, originating from two or more temporally or spatially discrete contaminant discharges, have mixed or encroached upon one another to the extent that the remediation performed on one plume will affect the remediation of the other contaminant plume(s). When a ground water plume originating from an off-site source combines, to some extent, with another ground water plume originating from an on-site source, the investigator should consult the Commingled Plume Technical Guidance document. The Commingled Plume Technical Guidance document can be viewed and downloaded from the SRP Guidance Library located at http://www.nj.gov/dep/srp/guidance/.

It is important to note that the subject guidance does not alleviate the PRCR obligations to complete the proper investigation and remediation pursuant to the *Administrative Requirements for the Remediation of Contaminated Sites*, N.J.A.C. 7:26C, *Remediation Standards*, N.J.A.C. 7:26D, and the *Technical Requirements for Site Remediation*, N.J.A.C. 7:26E. However, the Department recognizes the challenge of using newly issued technical guidance when a remediation affected by the guidance may have already been conducted or is currently in progress. To provide for the reasonable implementation of new technical guidance, the Department will allow a 6-month "phase-in" period between the date the technical guidance is issued final (or the revision date) and the time it should be used.

2.0 Administrative Requirements

2.1 Regulatory Basis

Regulatory requirements for determining the presence of an off-site source of contamination are outlined in N.J.A.C. 7:26E-3.9.

- N.J.A.C. 7:26E-3.9(a) allows the person responsible for conducting the remediation to investigate the extent to which contamination in on-site soil or ground water is due to an off-site source.
- N.J.A.C. 7:26E-3.9(a)1 requires the collection of a sufficient number of horizontal and vertical samples to adequately determine there is an off-site source of contamination. Samples must be collected at the property boundary (or further upgradient if necessary) in order to be upgradient of, and beyond the influence of, any on-site area of concern (AOC).

- N.J.A.C. 7:26E-3.9(a)2 requires that a sufficient number of samples be collected to demonstrate that a contaminant migration pathway exists between the off-site source and the on-site AOC.
- N.J.A.C. 7:26E-3.9(a)3 requires a preliminary assessment to be conducted pursuant to N.J.A.C. 7:26E-3.1 and, if necessary, a site investigation pursuant to N.J.A.C. 7:26E-3.3 to determine whether a source of the contaminant exists on-site.
- N.J.A.C. 7:26E-3.9(b) states that the person responsible for conducting the remediation is not required to remediate the contamination migrating onto their site.

2.2 Affirmative Obligation to Investigate/Remediate Discharges

In accordance with the *Brownfield and Contaminated Site Remediation Act* (N.J.S.A. 58:10B-1.3), an owner or operator of an industrial establishment that has discharged a hazardous substance must remediate the discharge. Therefore, it is important to know whether a discharge identified on a site is from the site or from an off-site source because:

- If an IEC condition exists, timeframes and requirements apply that would need to be addressed in accordance with N.J.A.C. 7:26E-1.11 and the Department's *IEC Technical Guidance* and IEC website (<u>http://www.nj.gov/dep/srp/guidance/IEC/index.html</u>).
- If no action is taken and it is later determined that the contamination was a site related discharge, the PRCR could be subject to applicable fines and penalties.

In all instances, the investigator shall ensure the protection of public health and the environment (N.J.S.A. 58:10C-16), even when the investigator may be uncertain as to the specific source or responsibility of ground water contamination.

2.3 Contamination Discovered/Department Notification

In accordance with N.J.A.C. 7:1E-5.3(a) and 7:26C-1.7, when contamination that is not already known to the Department is identified at a site, the PRCR must immediately call the NJDEP Hotline (1-877-WARNDEP) to report the contamination to the Department. This includes notification for each new AOC, unless the case is subject to the *Industrial Site Recovery Act* [ISRA (N.J.A.C. 7:26B)]. For ISRA cases, one call to the Hotline and one incident number is sufficient for the entire site unless a discharge (or contaminant) detected is suspected to be migrating onto the site from an off-site source, in which case it should be reported. For sites that have been addressed as part of an existing case prior to issuance of this guidance, and where contamination on the subject site was identified and is undergoing remediation, the PRCR or LSRP are not required to report the historic discharge.

When calling the Hotline, the operator will request information about the discharge and provide the caller with a Communication Center Number (i.e., Incident Number). It is important to record the Communication Center Number to use later if an off-site source investigation is completed (N.J.A.C. 7:26E-3.9) and an RAO is issued. The RAO issued could be either an "Area of Concern Response Action Outcome" (RAO-A) or an "Entire Site RAO" (RAO-E). Refer to Figure 1 (Flow Chart) for an overview of the off-site source investigation process.

Within 14 days after a discharge of hazardous substance has been reported to the Department's Hotline, the PRCR must submit a Confirmed Discharge Notification (CDN) Form to the Department or complete the CDN through the NJDEP Online Portal [N.J.A.C. 7:26C- 1.7(d)]. Within 45 days of the same triggering event, the PRCR must notify the Department that an LSRP has been retained using the LSRP

Notification of Retention or Dismissal form available through the NJDEP Online Portal [N.J.A.C. 7:26C-2.3(a)].

2.4 On-Site Ground Water Contamination from an Off-Site Source is Verified

If an off-site source investigation is conducted in accordance with N.J.A.C. 7:26E-3.9 (see Section 4.0 of this document) and the results of that investigation support the conclusion that contamination is migrating onto the site from an off-site source, conduct the following procedures:

- Call the DEP Hotline (1-877-WARNDEP) and use the following phrase to report the confirmed offsite source of contamination: "I am reporting a discharge in ground water that is not related to my site under investigation and the contamination is verified to be from an off-site source". The investigator should then be prepared to provide the operator with the information below:
 - Identify if the sampling conducted to confirm the verified, unknown off-site source was completed on or off the subject site
 - Identify the address and land use of the property or properties where the sampling was conducted (residential or non-residential)
 - All contaminants detected (related to the off-site source), contaminant concentrations, and the contaminated media (i.e. ground water)
 - Identify if a preliminary assessment/site investigation was conducted to confirm that contamination migrating onto the site is from an unknown off-site source.
 - Identify the Department's Preferred Identification Number (PI#) of the subject site (the site that is receiving the contamination from an off-site source)
 - All receptors that may be affected (schools, daycares, residences, etc.)
 - If a potential or actual IEC condition exists and a responsible entity is not identified, clearly report the IEC condition to the operator so the Department can appropriately document and address it.

The DEP Hotline Operator will provide a new Communication Center Number for the verified unknown off-site source.

Following the notification to the Department as outlined in the bullets above, the LSRP can then issue an RAO for the off-site source of contamination. This will allow the Department to remove the incident number from the responsibility of the on-site responsible entity. The RAO should reference the initial Communication Center Number (i.e., Incident Number) provided by the NJDEP Hotline Operator when the investigator first called to report the contamination believed to be from an off-site source (Section 2.3 above). This number is inserted in the "Re:" or "Reference" section of the RAO (top of the first page of the RAO). The second Communication Center Number provided by the DEP Hotline Operator when the investigator called to report a "verified unknown off-site source" (as described earlier in this Section) should be referenced in the appropriate line of the RAO Notice titled "Contamination Remains On-Site due to Off-Site Contamination".

As previously stated in Section 2.3, for some ISRA sites and sites that have been addressed as part of an existing case prior to issuance of this guidance, the off-site source of contamination may not have been reported. In this case, the Communication Center Number (i.e., Incident Number) in the "Reference" section of the RAO should be left blank. The Communication Center Number provided for the "verified unknown off-site source" (as described earlier in this Section) should be referenced where prompted in the RAO Notice "Contamination Remains On-Site due to Off-Site Contamination". See the RAO example for the Service Station Case Study in Appendix A.

The investigator must submit all supporting documentation for the issuance of an RAO as required by N.J.A.C. 7:26C-2.3(a)7. If issuing an RAO-A for the off-site source of contamination, the LSRP has the option to report to the Department only the AOCs related to the off-site source investigation in the Case Inventory Document (CID), Preliminary Assessment (PA) report and PA form.

In order to assist the Department with properly locating the verified, unknown off-site source and evaluating risk to receptors, the person responsible for conducting remediation shall [N.J.A.C 7:26E-1.6(a)] submit the ground water laboratory data and Electronic Data Deliverables (EDD) supporting the verified, unknown off-site source. To expedite this process, the EDD should be emailed to the Department at speedd@dep.nj.gov as applicable.

2.4.1 Unregulated Heating Oil Tanks

If an LSRP/sub-surface evaluator (SSE) encounters contaminants on or off the subject site and the subject site is a heating oil tank at a residential property, then the LSRP/SSE or person responsible for conducting remediation should follow the Department's *Administrative Guidance for Addressing Unknown Off-Site Sources of Contamination*. This guidance can be accessed and downloaded from SRP's Guidance Library here: http://www.nj.gov/dep/srp/guidance.

3.0 Preliminary Assessment

During an off-site source investigation, a PA is required pursuant to N.J.A.C. 7:26E-3.9. The goal of the PA relative to this guidance document is to evaluate whether the observed contamination is from an on-site source or the result of contamination migrating onto the site from an off-site source. The investigator should consider the current and historical use of off-site properties in addition to the on-site property usage to obtain a more comprehensive understanding of regional land use and potential sources.

The data and information collected in the PA will represent one or more lines of evidence needed to demonstrate that the observed contamination is from an off-site source. If discharges/sources are identified on-site, but it is possible to show that they are not contributing to the off-site plume migrating onto the site (i.e., the plumes are distinct and separate), it is still possible to remediate the on-site source and associated contamination while issuing an RAO-A for the off-site source/plume.

When conducting the PA, it is recommended that the investigator follow the NJDEP *Preliminary Assessment Technical Guidance* (<u>http://www.nj.gov/dep/srp/guidance</u>).

When evaluating AOC(s), ensure that all potential contaminants are evaluated. The investigator should also take into account the degradation of parent compounds [i.e., tetrachlorethylene (PCE)] and the resulting daughter products [i.e., trichloroethylene (TCE), dichloroethlyene (DCE), and vinyl chloride (VC)]. For instance, if the suspected off-site contaminant were VC, the investigator would need to evaluate not only all potential on-site sources where VC was present, but also those potential AOCs where PCE was present. It should be considered that occasionally, the detection of contaminants in ground water might be related to an on-site discharge even though the results of a PA did not indicate the contaminant was used on-site.

3.1 Preliminary Assessment Tools

Various investigative tools can be used to obtain pertinent data when conducting the PA. Some of the more widely used tools for the data gathering process are provided in the Data Gathering Tools Table (Table 1) and include:

- <u>Sanborn Maps</u>: Fire insurance companies created these maps predominately for urban areas in the United States. The maps are helpful to assess historic uses and environmental hazards that may have existed on a property or on nearby properties. Sanborn Maps are available to purchase through:
 - o Commercial services, via the Internet
 - The New Jersey State Library, which is located at 185 West State Street, Trenton, New Jersey. A New Jersey State Library Card is required to access the maps online.
 - Princeton University, which has full color maps here: <u>http://libweb.princeton.edu/libraries/firestone/rbsc/aids/sanborn/sanborn-web.xls</u>.
- <u>NJ-Geo Web</u>: This can be used to identify potential sources of contamination throughout the State and can be accessed through the SRP home page or here: <u>http://www.nj.gov/dep/gis/geowebsplash.htm</u>.
- <u>Data Miner</u>: This internet tool contains a variety of reports, which provides public access to a wide range of the State's environmental information. Data Miner can be accessed here: <u>https://www13.state.nj.us/DataMiner</u>. Several tutorials are provided in the "help" tab on the Data Miner main page.

Regardless of the tools employed, a PA provides some of the lines of evidence for completing the offsite source investigation; specifically, in demonstrating whether there are potential on-site sources causing or contributing to the contamination believed to be from an off-site source.

3.2 Preliminary Conceptual Site Model (CSM) and Lines of Evidence

The Conceptual Site Model (CSM) is a written and/or illustrative representation of the physical, chemical and biological processes that control the transport, migration and impact of contamination to human and/or ecological receptors (Source>Pathway>Receptor). The goal of a CSM is to provide a description of relevant site features and the surface and subsurface conditions necessary to understand the extent of identified contaminants of concern (CoCs) and the risk they pose to receptors. The CSM is an iterative tool that should be developed and refined as information is obtained during review of the site history and throughout the site and/or remedial investigation and even afterward if new data becomes available. The level of detail of the CSM should match the complexity of the site and available data. Development and refinement of the CSM will help identify investigative data gaps in the characterization process and can ultimately support remedial decision-making (*Technical Guidance for Preparation and Submission of a Conceptual Site Model*: http://www.nj.gov/dep/srp/guidance/).

A successful off-site source investigation will typically employ the CSM approach and multiple lines of evidence. Lines of evidence include the following:

- ground water concentration gradients
- surface water and/or ground water flow direction
- suspected source operating history
- surface or subsurface soil sample results
- temporal variation in concentrations

Within the context of this guidance document, the CSM will focus on documentation of one or more offsite sources and the pathways (typically ground water) through which contamination is migrating onsite. Some of the benefits of developing a CSM in the PA phase of the investigation include identifying AOCs, helping locate sampling points, estimating ground water flow direction and identifying potential off-site sources.

As part of the CSM development, the investigator will begin building multiple lines of evidence to support decisions and conclusions regarding the off-site source determination. A recommended checklist has been provided to aid the investigator in identifying the lines of evidence that would support an off-site source determination. The Potential Lines of Evidence Checklist is provided as Table 2. Refining the CSM is discussed further in Section 4.3 of this document.

4.0 Off-Site Source Ground Water Investigation

4.1 Data Objectives

For the off-site source investigation, data objectives focus on meeting the requirements of N.J.A.C 7:26E 3.9. Those objectives include the following:

- determine ground water flow direction,
- document that contamination is migrating or has migrated onto the site from an off-site source,
- demonstrate there is a migration pathway between the off-site source and the on-site AOC, and
- demonstrate that no on-site AOC is contributing to the observed contamination coming from the offsite source by performing a PA. If necessary, a site investigation (SI) may be required if potential AOCs are identified.

4.1.1 Ground Water Flow Direction Determination

To comply with N.J.A.C. 7:26E 3.9(a), an understanding of ground water flow is required to establish upgradient and downgradient flow relationships relative to the AOC in question and the overall site. The investigator should determine ground water flow direction in all relevant water bearing zones or aquifers involved in the off-site source investigation. Additional detail on determining ground water flow direction is available in section 3.3.1.1 of the Department's *Ground Water SI/RI/RA Technical Guidance* (http://www.nj.gov/dep/srp/guidance/) and Appendix D of the Department's *Monitored Natural Attenuation Technical Guidance* (http://www.nj.gov/dep/srp/guidance/).

4.1.2 Document that Contamination is Migrating or has Migrated onto the Site from an Off-Site Source

To comply with N.J.A.C. 7:26E 3.9(a)1, the investigator should collect a ground water sample at the property boundary (or further upgradient if necessary) to be upgradient of, and beyond the influence of any on-site AOC (as identified through the completion of a PA). The investigator should collect samples from the water-bearing zones believed to contain contamination originating from the off-site source, and for all applicable CoCs associated with the off-site source.

It should be recognized that in certain circumstances a simple concentration gradient may not exist between the suspected off-site source of ground water contamination and on-site ground water contamination. For example, a truncated plume or a pulsed/periodic discharge from an off-site source may not result in a simple concentration gradient. In these cases, lower plume concentrations may be observed at the off-site source area relative to on-site concentrations. Evaluation of such conditions may require additional forensic analysis, such as knowledge of the nature and timing of off-site remedial activities or discharges, the performance of flow and solute transport ground water modeling to substantiate observed conditions, etc. (for additional information, see Table 1: Data Gathering Tools).

4.1.3 Demonstrate a Migration Pathway between the Off-Site Source and On-Site Area of Concern

When evaluating a ground water contaminant migration pathway, ground water flow direction is one of the primary lines of evidence used to assess contaminant movement. However, in some cases, contaminant degradation, dilution, changing hydraulic conditions and preferential flow paths can affect the direction and concentration of contaminants migrating onto a site. Due to these factors, it is important to demonstrate that a migration pathway exists or existed between the point at the property boundary where contaminants are migrating onto the site and the on-site AOC where contamination is detected. Some tools and approaches used to demonstrate the presence of a migration pathway might include the following:

- <u>Ground water sampling</u>: Collect ground water samples along the perceived flow path between the off-site contamination and the AOC in question to document the presence of a pathway. Make sure to collect samples in the same water bearing zones that are impacted from the off-site contamination.
- <u>Fate and transport modeling</u>: Use applicable ground water laboratory data and ground water flow direction data to evaluate contaminant fate and transport. The investigator should explain and justify the appropriateness of the evaluation and all aquifer parameters used.
- <u>Evaluate the potential for preferential flow paths</u>: Characterize lithology (clay layers, high permeability zones, etc.), and identify the presence of buried utilities to evaluate if they affect on-site contaminant migration.

4.1.4 Demonstrate that there is no Contribution from any On-Site Area of Concern

To comply with N.J.A.C. 7:26E-3.9, the investigator must demonstrate that potential on-site sources are not contributing to the ground water contaminant plume by performing a PA and, if necessary, a site investigation (SI) if potential AOCs are identified.

When investigating potential contribution from on-site AOCs, ground water samples should be collected in areas that are proximal to and hydrologically downgradient of the AOC; however, the presence of an upgradient plume may make it difficult to differentiate between impact from on-site and off-site sources. The investigator should review the CSM paying particular attention to flow direction, contaminant degradation, potential pathways, and fate and transport modelling before choosing sampling locations.

Additional guidance specific to conducting ground water site investigations can be found on the Department's *Ground Water SI/RI/RA Technical Guidance* at <u>http://www.nj.gov/dep/srp/guidance/</u>.

4.2 Use of Existing Data

Depending on the circumstances, it may be possible to use existing on-site and off-site data as a line of evidence to support a claim that off-site ground water contamination is causing on-site ground water

contamination. However, the use of existing data must be adequately justified. The investigator should consider the following points when using existing data:

- **Sample Quality:** Ground water sampling techniques, sample handling and analytical methodologies can affect data quality. When using data collected by other remediating parties, there may be uncertainties regarding how the sample was collected and/or analyzed. Providing that the samples were collected in accordance with the Department's Field Sampling Procedures Manual and analyzed by a NJDEP Certified Lab, the data should be acceptable.
- **Sampling Date**: Aquifer flow conditions, geochemistry and contaminant concentrations can fluctuate over time. Ground water samples used for comparative purposes should represent similar hydrogeologic and geochemical conditions.
- **Sampling Parameters**: If using existing data, the analytical parameters for the sample should include all the constituents identified to be migrating onto the site from the off-site source.
- **Sample Location**: Existing data used to support an off-site source determination should be collected at appropriate locations. At a minimum, data being used to demonstrate the presence of a flow path between the property boundary and the AOC in question should be located along the presumed contaminant flow path. Likewise, data being used to demonstrate that on-site AOCs are not contributing to detected contamination should be proximal or downgradient of those AOCs. In addition, specific requirements in N.J.A.C. 7:26E 3.9(a)1 require a sample to be collected at the property boundary (or further upgradient if necessary) to be upgradient of, and beyond the influence of any on-site AOC. The intent of this requirement is to document that contamination is migrating onto the site from an off-site source. Depending on the location of sampling points, existing data may or may not meet the intent of this regulatory requirement.
- Water-bearing Zone: Existing data should be collected from the same aquifer or water-bearing zone(s) as the contamination migrating onto the site from the off-site source.

4.3 Refine the Conceptual Site Model

As new data becomes available, the investigator should update and refine the CSM. In addition to identifying potential off-site sources, it is necessary to establish the local or regional hydrogeologic conditions that support on-site contamination resulting from the lateral or vertical migration of contaminants from the off-site source(s) to the AOC in question. This may require collection of additional data on surface and subsurface conditions (lithology and ground water flow direction), contaminant types/distribution, potential source areas/ migration pathways, preferential flow paths, and risk to receptors. Updating the CSM through incorporation of these new may result in a change to the initial interpretation of contaminant migration into or within the site. As the investigator develops credible lines of evidence within the CSM, data gaps may become apparent; if so, these should be addressed to the extent necessary to adequately support all conclusions regarding the nature of contaminant migration.

4.4 Adequate Demonstration of an Off-Site Source

An off-site source determination must:

• Demonstrate that contamination is migrating, or has migrated, onto the site from an off-site source through an understanding of ground water flow paths and hydraulic gradients;

- Document that a migration pathway exists or existed between the contamination coming onto the site at the property boundary and the on-site AOC being investigated; and
- Identify all actual or potential on-site contributions to the contamination that is migrating onto the site from an off-site source.

Ultimately, the investigator must use their professional judgment to decide if they have collected enough information during each phase of the investigation to adequately support the off-site source determination.

Based on site conditions, three basic scenarios exist for off-site source demonstrations as described below:

- a) If an off-site source is demonstrated and there are no on-site contributions to the contamination, then N.J.A.C. 7:26E 3.9(b) states that the person responsible for conducting the remediation is not required to remediate the contamination migrating onto their site. The investigator should then follow the administrative procedures detailed in Section 2.4 of this document to address the contamination migrating onto their site from the off-site source.
- b) If an off-site source is demonstrated but there is also an on-site source contributing to the plume (or cannot be ruled out as contributing to the plume), then the investigator should refer to the Department's *Commingled Plume Technical Guidance*. The Commingled Plume Technical Guidance identifies additional options, tools and procedures to help the investigator move forward in the remedial process.
- c) If an off-site source is demonstrated and there is contamination from an on-site source that does not commingle with the off-site plume migrating onto the site, then the PRCR is required to remediate only the contamination associated with the on-site source [N.J.S.A. 58:10B-12g (5) and N.J.A.C. 7:26E-3.9(b)]. The investigator should follow the administrative procedures detailed in Section 2.4 of this document to address the contamination migrating onto their site from the off-site source.

5.0 Introduction to Case Studies

To provide guidance regarding the nature and extent of field investigation necessary to document the presence of an off-site source in ground water, case studies have been developed for illustrative purposes. The Service Station Case Study (Appendix A) evaluates the situation of multiple plumes of the same constituent on-site from both on-site and off-site sources at a service station. The Multi-Scenario Case Study (Appendix B) is based on an actual field site for which the confidence level and availability of on-site and off-site documentation has been varied to accommodate a range of appropriate response actions. The cases include the following:

- on-site and off-site confirmatory monitoring/sampling
- targeted on-site up gradient sampling, and
- no sampling (relying on documented off-site monitoring and sampling to achieve regulatory requirements).

Figure 1: Off-Site Source Investigation Flow Chart

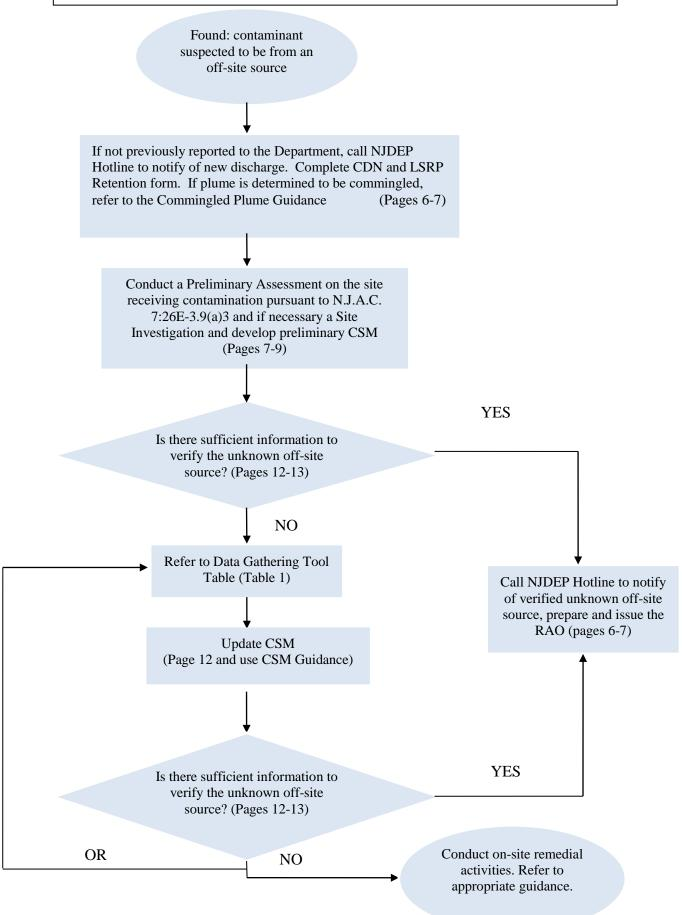


Table 1: Data Gathering Tools								
	I: Source Assessment Tools							
ΤοοΙ	Tool Description Applicability Benefits Drawback							
Aerial Photo Review	Historical aerial photography	Evaluate historical land use (ground disturbance, visual anomalies, etc.).	Evaluate historical land use (ground disturbance, visual anomalies, etc.).	Sporadic availability; limited availability prior to 1950; scale and quality issues.				
Sanborn Maps	Sanborn Maps Fire insurance maps		Identify AOCs/potential sources of contamination and cont1aminant pathways.	Map coverage is limited outside of urban areas.				
Topographic Maps	U.S.G.S. quadrangle maps	.G.S. quadrangle maps Identification of drainage systems; historic land use.		Scale issue with older (15 minute) quadrangle maps; land use features updated sporadically; inferences regarding ground water flow should be calibrated with measured hydraulic head data.				
Geologic Maps/Reports	U.S.G.S. and N.J.G.S.	Identify aquifer characteristics, depth/thickness.	Evaluate potential ground water impact area/extent.	Information not available for all areas; should be supplemented with site- specific investigation data.				

Table 1: Data Gathering Tools						
	I: Source Assessment Tools					
Tool	Drawbacks					
File Review	File Review N.J. Open Public Records Act Site-specific investigation/remediation reports and pertinent correspondence.		Potential detailed information regarding on-site and off-site remedial investigations.	Information may not be comprehensive; procurement of files can be subject to lengthy delays.		
DEP Online Resources	Data Miner; i-MAP, NJGeoWeb	Overview of site-specific remedial case status; location of pertinent environmental/institutional features relative to site.	Site-specific remedial case status overview; location of Classification Exception Areas (CEAs), Known Contaminated Sites (KCS), Currently Known Extent of Ground Water Contamination (CKE), etc.	Data Miner can be difficult to access; information from sources may not be comprehensive.		
Lineament Analysis	Stereo aerial photography review performed to identify linear features in soil/bedrock	Identification of surface features that reflect the physical expression of underlying bedrock structure.	Faults or fracture traces or changes in lithology often represent preferential ground water flow paths.	Requires experience in interpreting stereo photos; data sets are not always available; requires field mapping to confirm findings.		
Magnetics, electromagnetics, ground penetrating radar (GPR)	Surface geophysical methods used to infer subsurface conditions/identify anomalies	Identification of metallic objects; approximate depth to saturation; soil disturbance/major lithology variation.	No waste stream; non-intrusive.	Requires experienced operator to process data; subject to personal judgments; subject to artifacts.		

Table 1: Data Gathering Tools								
	II: Ground Water/Hydraulic Characterization Tools							
ΤοοΙ	Tool Description Applicability Benefits D							
Existing Monitoring Wells	Existing on-site or off-Site monitoring wells.	Water level measurement; estimation of hydraulic gradient.	Allow for seasonal evaluation of lateral hydraulic gradient.	Long screens below water table can mix stratified systems and compromise ability to discern discrete hydrostratigraphic units.				
Nested Wells	different depths. interpretation; usually necessary for fractured bedrock environments. well points designed primarily for hydraulic head measurement. Determination of point ground water-level elevation.		Allow for seasonal evaluation of lateral and vertical hydraulic gradient and ground water quality; can be used to devise 3- dimensional flow patterns.	Improperly completed nested wells can result in cross- contamination of stratified systems; screens should be short on the order of 1 to 5 feet (less is better); useful only when wells are in very close proximity to each other; interpreter needs to be fully versed in ground water flow mechanics.				
Piezometers			Allows for evaluation of lateral or vertical hydraulic head gradients in areas with insufficient monitoring well coverage; multiport installation typical in bedrock boreholes.	Not ideal for ground water sampling as the diameter of the piezometer is typically narrow with respect to sampling tools; usually driven in with hammer system thus limited to relatively shallow depths; deeper piezometers typically wells with short screens.				
Hydraulic Profiling Tool	Direct push tool used for screening- level characterization of hydraulic conductivity distribution.	Provide continuous estimates of hydraulic conductivity and identify vertical variation on hydraulic conductivity distribution.	Can be coupled with MIP to provide rapid screening of both contaminant concentration distribution and hydraulic conductivity distribution (permeable and restrictive zones).	Expensive; pressure head-related solutions for hydraulic conductivity are subject to same limitations as instantaneous discharge (slug) tests; data are best interpreted to describe distribution of permeable and restrictive zones and relationship with contaminant distribution.				

Table 1: Data Gathering Tools						
	II: Ground Water/Hydraulic Characterization Tools					
ΤοοΙ	Benefits	Drawbacks				
Slug Testing	Estimate lateral hydraulic conductivity of water bearing zone. Hydraulic conductivity is an aquifer parameter necessary for the estimation of seepage velocity and is a required input parameter for the performance of ground water modelling.			Test influences water bearing zone only within the immediate vicinity of well screen; interpretation and application of data requires experienced hydrogeologist.		
Pump Test	Estimate lateral/vertical hydraulic conductivity of water bearing zone.	Preferred method for estimating transmissivity/hydraulic conductivity and storativity for estimation of aquifer yield, seepage velocity, and performance of ground water modeling.	Characterizes large volume of aquifer; if data are recorded from multiple monitoring wells, two and three-dimensional flow patterns can be interpreted.	Test design requires experienced hydrogeologist, knowledge of local geology and hydrogeology, and good conceptual model for the site; time durations may be approximately 72 hours; requires at least one monitoring well; pumping rates need to be adequate to "stress" the aquifer; generates large waste stream.		
Tracer Test	Use of dyes or other markers to track the direction and calculate the rate of ground water flow.		Identification of dye or other marker in monitoring location definitively establishes a direct pathway from source.	Requires downgradient monitoring points, blind tests (without good conceptual site model) is not recommended; may require public notification or regulatory agency permitting.		
Ground Water Modeling	Analytical or numerical flow and solute transport modeling.	Evaluate variability in ground water flow paths due to pumping, seasonal variability in recharge, etc.; evaluate CoC and breakdown product distribution over time.	Estimate the growth of contaminant plumes over time, including hindcasting and forecasting; evaluate reasonableness of contaminant migration scenarios.	Can be difficult to reasonably estimate input parameters; typically requires technical specialist for application; requires calibration to field conditions and performance of sensitivity analyses to evaluate confidence of solutions.		

Table 1: Data Gathering Tools							
	III: Bedrock-Specific Characterization Tools						
ΤοοΙ	Tool Description Applicability Benefits						
Rock Coring	Rock Coring Recovery of intact rock sample. Evaluation of fracture or bedding labor			Expensive, requires skilled driller; highly specialized drilling equipment; requires experienced geologist to interpret.			
Packer Test	Packer TestMethod for testing/sampling discrete zone within bedrock borehole.Analysis of multiple zones allows for evaluation of vertical hydraulic and chemical stratification of aquifer; variations from different vendors allow multiple zones to be simultaneously sampled.		Isolates sampling to specific interval; can be used with other tools: pump/slug test, spinner test, ground water sampling; once installed; can be left in place for subsequent follow up testing.	Expensive, requires skilled operator to install highly specialized equipment; pressure monitoring required above, within and below packer array to validate integrity of seal.			
Downhole Geophysics	Visual and geophysical scanning of bedrock borehole.	Evaluate nature of bedrock flow system.	Identify water-bearing zones for correlation of on-site or off-site flow paths.	Best used in conjunction with core data; in fresh water conditions, interpretation beyond fracture orientation is qualitative (curve matching); requires experience contractor to perform and experience geologist to interpret. Can become expensive on deep holes.			
FLUTe Liner	Fabricated liner of varying material/ application that is emplaced in bedrock borehole.	When installed/removed under controlled conditions, can provide estimates of transmissivity/hydraulic conductivity; typically applied in fractured bedrock to rapidly seal borehole and prevent cross- contamination.	Specialized liners can also be used to: (1) map vertical distribution of DNAPL or dissolved contamination in fractures; (2) act as a multilevel sampler.	Effectiveness reduced where there are significant borehole wall asperities; independent analysis for results not fully documented; requires skilled individual and specific equipment to perform thus can be expensive; liners are usually designed and constructed for a single borehole only.			

Table 1: Data Gathering Tools							
	IV: Contaminant Characterization Tools						
ΤοοΙ	Description	Applicability	Benefits	Drawbacks			
Existing Monitoring Wells	Existing on-site or off-site LNAPL observation when screened through the water table; ground water quality (sampling).			Ground water sampling produces liquid waste stream; long screens below water table can mix stratified systems or compromise detection of discrete zones of contamination (dilution).			
Temporary well points/hydropunch	Temporary conventional well installation (filter pack and screen) or Geoprobe/hydropunch test penetration.	In-situ ground water quality sampling.	Rapid data acquisition (one-day); limits exposure to cross contamination in stratified systems if borehole/test penetration sealed and abandoned properly.	Temporary well installation best suited to water table investigations, especially if limited understanding of the local geology or hydrogeology; head data suspect if local equilibrium cannot be reached within one day.			
Ground water Samples	Collection of ground water samples for laboratory analysis.	Constituents of Concern (CoCs); major solute chemistry; geochemistry.	Characterize distribution of CoCs (source, plume core); major solute chemistry can aid in understanding subsurface flow pattern, especially useful in understanding stratification or discrete formation water characteristics.	Ground water sampling produces liquid waste stream; long screens below water table can mix stratified systems or compromise detection of discrete zones of contamination (dilution).			
Membrane Interface Probe (MIP)	Direct push tool used for screening- level characterization of site contamination.	Identify vertical concentration distribution of volatile organic contaminants in the vadose and saturated zone.	Through performance of transect and profile or gridded investigation array, can assist in understanding of contaminant migration through development of three-dimensional contaminant distribution plots.	Expensive; should be applied following development of conceptual site model that describes or anticipates the general location of source zone contamination and the orientation of the hydraulic gradient.			

Table 1: Data Gathering Tools					
IV: Contaminant Characterization Tools					
ΤοοΙ	Description	Applicability	Benefits	Drawbacks	
Laser Induced Fluorescence (LIF)/TarGOST And DyeLIF ™	Direct push tool used for screening- level characterization of LNAPL/heavy oils (LIF/TarGOST®) and DNAPL (DyeLIF ™).	Identify vertical distribution of LNAPL/MGP-tarrelated constituents and DNAPL in the vadose and saturated zone.	Transect and profile or gridded investigation array, can assist in understanding NAPL behavior through development of 3D NAPL/contaminant distribution plots. Target remediation to NAPL zones.	Expensive; should be applied following development of conceptual site model that describes or anticipates the general location of source zone contamination.	
NAPL Fingerprinting	Laboratory analysis of PAHs and Biomarkers (hopanes, steranes) in petroleum NAPL.	Identify sources of petroleum NAPL.	High confidence in the differentiation of petroleum NAPL sources.	Expensive to complete and requires highly skilled individuals to perform laboratory analysis and interpret results.	
Compound specific isotope analysis (CSIA)	Laboratory analysis of the stable isotope concentration of specific fuel oxygenate or chlorinated solvent compounds.	Identify/differentiate sources of fuel oxygenate or chlorinated solvent compounds; constituents and isotope analyses typically performed MTBE/TBA (¹³ C/ ¹² C, ² H/ ¹ H); PCE,TCE,DCE, vinyl chloride (¹³ C/ ¹² C, ³⁷ Cl/ ³⁵ Cl).	Definitive documentation of biodegradation of fuel oxygenates and chlorinated solvent compounds, and high confidence in the differentiation of these compounds.	Expensive to complete and requires highly skilled individuals to perform laboratory analysis and interpret results.	
Daughter product ratio maps	Plots of the ratio of breakdown products to total concentrations at each monitoring point.	Typically applied to the analysis of chlorinated solvents (e.g., PCE, TCE, DCE, vinyl chloride).	Allows for differentiation of plumes from separate sources, or relative assessment of plume age; rapid analysis of data typically available from routine VOC ground water sampling.	Analysis may not be definitive based on age of source(s) and density of monitoring points.	
Ground Water Modeling	Analytical or numerical flow and solute transport modeling.	Evaluate variability in ground water flow paths due to pumping, seasonal variability in recharge, etc.; evaluate CoC and breakdown product distribution over time.	Estimate the growth of contaminant plumes over time, including hindcasting and forecasting; evaluate reasonableness of contaminant migration scenarios.	Can be difficult to reasonably estimate input parameters; typically requires technical specialist for application; requires calibration to field conditions and performance of sensitivity analyses to evaluate confidence of solutions.	

TABLE 2

Potential Lines of Evidence Checklist

This is an optional checklist for the Investigator that identifies the information or potential lines of evidence that could be collected to support the conclusion of an off-site source. Several items on this checklist may not apply to each site and depending upon the complexity / simplicity, there may be more or less information necessary in the data gathering process and/or development of potential lines of evidence to demonstrate the off-site source of contamination. Use of this checklist is at the discretion of the Investigator. This is for the Investigator's purposes only and is not required to be submitted to the Department.

Check off the boxes that support that contamination is from an off-site source.

Sit	e Na	Prepared By:					
Sit	e Ad	dress:	NJDEP PI#				
Inc	ciden	t #:	Block:	Block:		Lot:	
			_				
			On	-Site	Off-Site ((if known)	
			Current	Historical	Current	Historical	
	1		Operations	Operations	Operations	Operations	
	Pre	eliminary Assessment *					
		Ownership and Operations					
		Aerial Photography					
		Historical Sanborn Fire Insurance Maps					
		NJ GeoWeb					
		Data Miner					
	Site Inspection						
			-			•	
	OP	PRA / File Reviews					
		Potential / Existing / Historic Areas of Concern and					
		Source Areas					
		Remediation History/Status - NFA/RAO					
		Deed Notice / CEA					
		Constituents of Concern Utilized					
			On	-Site	Off-Site ((if known)	
	Co	nceptual Site Model**					
		Ground Water Flow Direction					
		Lithology / Depth to Ground Water					
	Pathways: Utilities/Subsurface Features, Surface Water						
	Features		 				
		Contaminant Gradient	_				
		Upgradient Samples***					

Notes:

(http://www.nj.gov/dep/srp/guidance/)
**
Refer to the Department's Conceptual Site Model Guidance Document
(http://www.nj.gov/dep/srp/guidance/)

Required as per the Department's Technical Requirements of Site Remediation (<u>http://www.state.nj.us/dep/srp/regs/</u>) N.J.A.C.
 7:26E-3.1(b), last amended May 7, 2012; refer to the Department's Preliminary Assessment Guidance Document

^{***} Required as per the Department's Technical Requirements of Site Remediation N.J.A.C. 7:26E-3.9(a), last amended May 7, 2012

APPENDIX A

SERVICE STATION CASE STUDY

Service Station Case Study

The site is approximately 1/4 acre in size and is located in a suburban area of southern New Jersey. It consists of a convenience store, parking lot, several underground storage tanks (USTs). The land use surrounding the site is commercial and residential.

Historically, the site was originally a small gasoline/service station with one 550-gallon waste oil UST and one 4,000-gallon gasoline steel UST. The two USTs were removed from the site. Ground water was not encountered in either excavation. The post-excavation soil sample collected from the waste oil UST excavation was non-detect for all compounds. Post excavation samples collected from the excavation of the gasoline UST contained benzene concentrations above the most stringent soil cleanup criteria. The Department was contacted and a Communication Center Number (a.k.a. Incident Number) was assigned. Currently, the site is a gas station/convenience store with two 10,000-gallon unleaded gasoline USTs and one 8,000-gallon diesel UST.

Three monitoring wells (MW) were installed on-site to evaluate ground water quality. MW-1 was located in the former gasoline UST excavation; MW-2 was located in the assumed downgradient direction (east) of MW-1; and MW3 was located in the assumed downgradient direction from the former waste oil UST. Ground water flow was determined to be east-southeast. Benzene was detected at concentrations exceeding the Ground Water Quality Standards (GWQS) in wells MW1 and MW2. Additionally, tetrachloroethene (PCE) was detected in all three monitoring wells. The detection of PCE in the three monitoring wells was reported to the Department and another Incident Number (12-12-1212-12-12) was issued for the PCE contamination. In addition, a Confirmed Discharge Notification Form was submitted to the Department for the presence of PCE.

The concentrations of PCE in ground water ranged from $2 \mu g/L$ to $6 \mu g/L$. The concentrations of benzene in monitoring wells MW1 and MW2 were $166 \mu g/L$ and $45 \mu g/L$, respectively (Figure 1). PCE concentrations did not trigger a Vapor Intrusion (VI) investigation as the concentrations were below the Ground Water Screening Levels. Benzene concentrations in MW-1 and MW-2 triggered a VI investigation even though both wells were located more than 30 feet from the convenience store. This is because the 30-foot VI investigation trigger distance for petroleum hydrocarbons is based on the limits of groundwater contamination, not necessarily the location of a monitoring well. Since both wells were contaminated, the LSRP extrapolated ground water contamination to be closer to the convenience store. The results of the sub-slab soil gas survey at the Convenience store. The soil Gas Screening Levels. Since a completed receptor pathway did not exist, the LSRP terminated the VI investigation.

Two additional monitoring wells were installed at the site. MW-4 was installed in an upgradient off-site location, near the property boundary to evaluate the potential for PCE migrating onto the site from an off-site source. MW-5 was installed adjacent to the 8,000-gallon diesel UST as part of the ongoing remedial investigation (Figure 2). Ground water sampling indicated that the

concentration of PCE in MW-4 was greater than the concentrations of PCE in any on-site monitoring well. While the investigation of the benzene plume was ongoing, the LSRP also conducted additional work to document that the PCE contamination detected on-site was from an off-site source or the result of a current or historic on-site discharge.

A Preliminary Assessment (PA) was conducted to determine whether a source of PCE exists (or existed) at the site. The PA identified that the waste oil UST could have been a source for the PCE contamination. As previously stated, the soil sample collected at the waste oil UST was non-detect for all compounds.

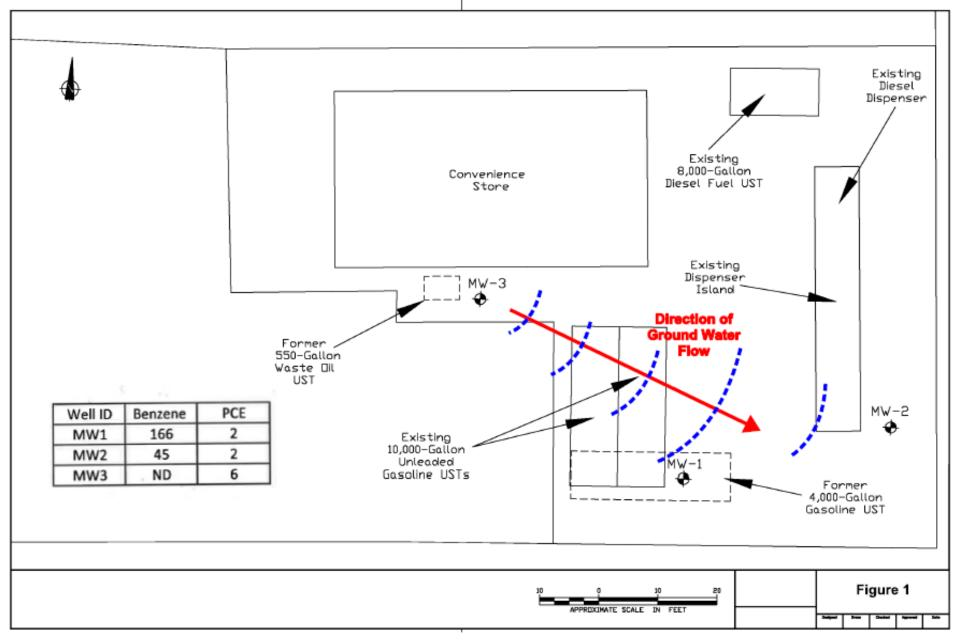
Based upon the results of the PA, ground water sampling data and ground water flow, the LSRP determined that the PCE was migrating onto the site from an offsite source. The LSRP for the service station contacted the NJDEP Hotline and reported that a verified unknown off-site source of PCE associated with Incident Number 12-12-12-1212-12 was determined to be migrating onto

Lines of Evidence:

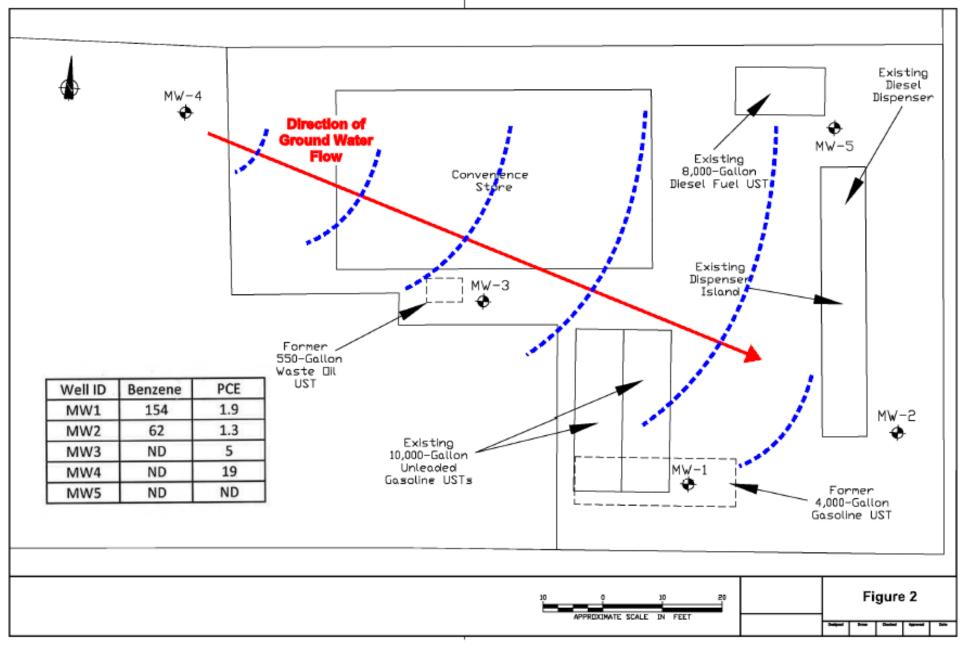
- PA conducted
- No soil samples contained concentrations of PCE
- Off-site hydraulic gradient defined by installation of off-site monitoring well
- Off-site source of PCE contamination documented by higher concentrations of PCE coming onto the site

the site from an unknown off-site source. The LSRP provided all requested information and received a new Incident Number for the unknown off-site source of PCE contamination. The LSRP issued an RAO-A for the "PCE in Ground Water" AOC associated with the off-site PCE contamination by including the notice titled "Contamination Remains On-Site due to Off-Site Contamination" in the RAO. The RAO referenced the original incident number issued for the PCE contamination (12-12-1212-12-12) and the newly issued Incident Number for the unknown off-site PCE source was inserted into the "Contamination Remains On-Site due to Off-Site Contamination" notice.

APPENDIX A: FIGURE 1



APPENDIX A: FIGURE 2



EXAMPLE RAO

[INSERT DATE]

PRCR Address City, Municipality, Zip

Re: Response Action Outcome

Remedial Action Type: Unrestricted Use Scope of Remediation: Area(s) of Concern: PCE in ground water from an unknown source and no other areas **Case Name: Service Station** Address: 100 Milky Way Note: Leave Communication Number blank if the contamination was already reported to the **Municipality:** Neptune Department prior to issuance of this Guidance, **County: Monmouth** as part of a historic/legacy site investigation that included contaminants in addition to those Block: 15 Lot: 3 associated with the off-site source. Preferred ID: 000000 **Communication Center # 12-12-12-1212-12**

Dear Person Responsible for Conducting the Remediation:

As a Licensed Site Remediation Professional authorized pursuant to N.J.S.A. 58:10C to conduct business in New Jersey, I hereby issue this Response Action Outcome for the remediation of the *area(s) of concern* specifically referenced above. I directly oversaw and supervised all of the referenced remediation and personally reviewed and accepted all of the referenced remediation has been completed in compliance with the Administrative Requirements for the Remediation of Contaminated Sites (N.J.A.C. 7:26C), that is protective of public health, safety and the environment. Also, full payment has been made for all Department fees and oversight costs pursuant to N.J.A.C. 7:26C-4.

This remediation includes the completion of a *Preliminary Assessment, Site Investigation, Remedial Investigation* as defined pursuant to the Technical Requirements for Site Remediation (N.J.A.C. 7:26E),

My decision in this matter is made upon the exercise of reasonable care and diligence and by applying the knowledge and skill ordinarily exercised by licensed site remediation professionals in good standing practicing in the State at the time these professional services are performed.

As required pursuant to N.J.A.C. 7:26C-6.2(b)2ii, a copy of all records related to the remediation that occurred at this location is being simultaneously filed with the New Jersey Department of Environmental Protection (Department). These records contain all information upon which I based my decision to issue this Response Action Outcome.

By operation of law a Covenant Not to Sue pursuant to N.J.S.A. 58:10B -13.2 applies to this remediation. The Covenant Not to Sue is subject to any conditions and limitations contained herein. The Covenant Not to Sue remains effective only as long as the real property referenced above continues to meet the conditions of this Response Action Outcome.

CONDITIONS

Pursuant to N.J.S.A. 58:10B-120, **Person Responsible for Conducting the Remediation** and any other person who is liable for the cleanup and removal costs, and remains liable pursuant to the Spill Compensation and Control Act, N.J.S.A. 58:10-23.11 et seq. shall inform the Department in writing, on a form available from the Department, within 14 calendar days after its name or address changes. Any notices you submit pursuant to this paragraph shall reference the above case numbers and shall be sent to:

New Jersey Department of Environmental Protection Bureau of Case Assignment and Initial Notice Mail Code 401-05H 401 East State Street, 5th floor PO Box 420 Trenton, New Jersey 08625-0420

NOTICES

Contamination Remains On-Site due to Off-Site Contamination

Please be advised that contamination in the ground water at this site exists above the Ground

Water Quality Standards (N.J.A.C. 7:9C-1.7) which may limit ground water use at this site. Based on completion of a preliminary assessment and site investigation (as applicable), pursuant to N.J.A.C. 7:26E-3, and completion of a background investigation pursuant to N.J.A.C. 7:26E-3.9, there is no onsite contribution to this contamination and I have confirmed the source of this contamination is from offsite. This aspect of the site was reported to the Department and assigned the

Note: As described in Section 2.4, the Communication Center Number provided for the "verified unknown off-site source" is inserted here.

Department's Hotline incident number 13-13-13-1313-13. Any redevelopment on this site should take into consideration the potential for vapor intrusion from the ground water contamination.

In concluding that this remediation has been completed, I am offering no opinions concerning whether either primary restoration (restoring natural resources to their pre-discharge condition) or compensatory restoration (compensating the citizens of New Jersey for the lost interim value of the natural resources) has been completed.

Pursuant to N.J.S.A. 58:10C-25, the Department may audit this Response Action Outcome and associated documentation up to three years following issuance. Based on a finding by the Department that a Response Action Outcome is not protective of public health, safety and the environment, the Department can invalidate the Response Action Outcome. Other justifications

for the Department's invalidation of this Response Action Outcome are listed in the Administrative Requirements for the Remediation of Contaminated Sites at N.J.A.C. 7:26C-6, including, but not limited to, a Department audit following issuance of this document may be initiated at any time if: a) undiscovered contamination is found that was not addressed by the Response Action Outcome, b) if the Licensed Site Remediation Professional Board conducts an investigation of the Licensed Site Remediation Professional issuing the Response Action Outcome or, c) if the license of that person is suspended or revoked.

Thank you for your attention to these matters. If you have any questions, please contact me at (xxx)xxx-xxxx.

Sincerely,

Name, Licensed Site Remediation Professional #

c: Local, County Environmental Health Act Agency and Regional Health Department(s) Mayor/Clerk/Town Council, City of [City] Municipal Clerk NJDEP Bureau of Case Assignment and Initial Notice

APPENDIX B

MULTI-SCENARIO CASE STUDY

Parts 1, 2, 3

Multi-Scenario Case Study

The Site is approximately 1/3 acre in size and is located in an urban area of northern New Jersey. The Site consists of a bank building and a parking lot; this land use has been associated with the Site for at least several decades. Land use surrounding the Site is primarily residential single family and apartment complexes, although industrial properties are located to the north, and commercial properties, including auto repair, auto body/tire repair, and dry cleaning are located to the west of the Site. A commercial shopping district is located to the south of the Site.

In 2000, a 2,000-gallon heating oil underground storage tank (UST) was removed from below the parking lot, in an area just to the north of the bank building. The UST was observed to be perforated and 63 tons of oil-stained soil were removed from the UST excavation. Postexcavation samples indicated the presence of Total Petroleum Hydrocarbons (TPH)¹ and benzene at one location in excess of the Total Organic Contaminant (TOC) cleanup criterion and Impact to Ground Water Soil Cleanup Criterion (IGWSCC), respectively, in effect at that time. The contaminated sample was located between the tank excavation and the brick building foundation, and additional soil excavation was not deemed practical. Subsequent soil delineation sampling indicated the presence of TOC in excess of the cleanup criterion at one additional location down gradient of the source (under a sidewalk adjacent to a city street); no chlorinated volatile organic compounds (CVOCs) were detected in any soil samples. The hydraulic gradient at the Site was estimated through the installation of temporary well points (piezometers) in sample boreholes during soil delineation sampling; based on vertical points previously established by a licensed surveyor, the gradient was measured to be shallow, and appeared to be oriented to the south/southeast.

In 2001, three monitoring wells were installed on-site to evaluate potential ground water contamination from the historic UST releases. MW-1 was located in the tank excavation; MW-2 was located down gradient (southeast) of MW-1; and MW-3 was located cross-gradient of MW-1 and MW-2 (southwest and west, respectively). No fuel constituents were detected in ground water, but several CVOCs, particularly trichloroethene (TCE), were detected in all wells. TCE concentrations ranged from 190-250 μ g/L, well in excess of the ground water quality standard (GWQS) of 1 μ g/L. The observed pattern of TCE contamination (uniform concentration across site with no apparent source), coupled with the on-site land use and observed adjacent commercial land uses, strongly suggested the presence of an upgradient, off-site source of area-wide CVOC contamination.

A PA was performed in 2003 and submitted to NJDEP; to varying degrees of certainty (as noted in Cases #1, #2 and #3, below), the PA did not identify any potential historic sources of CVOCs on-site. Consultation with municipal officials as part of the PA did reveal that CVOC contamination of ground water was apparently common in the area, but no further investigation of off-site sources was performed at that time. Following a series of mergers and acquisitions, a LSRP was assigned to the case by the new property owner (also a Bank) in 2010, as required by the 2009 Site Remediation Reform Act (SRRA). Because of changes in analytical protocols, the

¹ TPH and the TOC criterion were replaced by the Extractable Petroleum Hydrocarbon (EPH) Protocol in August 2010.

LSRP performed confirmatory soil sampling [Extractable Petroleum Hydrocarbons (EPH) and VOC) at locations that had previously exceeded TOC/benzene criteria; resultant findings were below current criteria. Ground water sampling indicated a continued lack of fuel constituents; TCE concentrations were much lower than previously observed; i.e., $3-10 \mu g/L$ in crossgradient and downgradient wells, respectively; non-detect in the source well).

The three scenarios outlined below result in a range of responses to site conditions based on assumed varying levels of information obtained from the PA and the results of supplemental Open Public Record Act (OPRA) file reviews of off-site properties.

Case #1

In this case, the PA was conducted, however site history and ownership could only be documented back to the early 1960s. Aerial photography images were of poor quality prior to 1966, and the Sanborn Fire Insurance Map coverage was incomplete (maps missing or images cut-off across Site area prior to 1950). An "auto repair" shop was noted across the street from the Site to the north (upgradient) on 1973, 1989 and 1994 Sanborn Maps. The OPRA file review did not document the presence of an upgradient, off-site source. Under such a scenario, if on-site upgradient investigation data are inconclusive or such investigation is not feasible due to access constraints, off-site investigation would likely be necessary. Such investigation could include the installation of monitoring wells or piezometers to establish the area-wide hydraulic gradient

(if on-site data are limited or equivocal), and/or performance of hydropunch/ temporary well sampling or monitoring well installation to document upgradient target compound contamination in ground water.

For Case #1, a rapid hydropunch investigation was performed along the upgradient Site boundary; due to scheduling limitations associated with a pending property sale, this investigation was limited to sample collection only at the

Lines of Evidence:

- PA conducted
- On-site land use history partially documented
- Off-site hydraulic gradient defined by Installation of off-site piezometer
- Off-site source of CVOC contamination documented by performance of off-site ground water sampling (hydropunch transect).

water table interval from four locations (indicated as HP-1 through HP-4 in the attached Case #1, Page 1 figure). Laboratory analytical data from this investigation were not conclusive regarding the presence of an off-site source; i.e., two of the sample locations did not detect CVOCs, and concentrations of selected CVOCs at the other locations were less than in the on-site monitoring wells. Due to some uncertainty regarding the orientation of the hydraulic gradient across the Site (due to small variation in head elevation), a piezometer (PZ-1) was installed in a city street ROW located one block to the north of the Site (in the presumed upgradient direction). Water level elevation measurements from the piezometer and the on-site wells clearly established a north to south hydraulic gradient in the area. Subsequently, a more targeted and comprehensive hydropunch ground water sampling investigation was performed in the street ROW to the north of the Site (two locations at multiple depths; HP-5 and HP-6 on the attached Case #1, Page 1

figure). Data from this investigation clearly established the presence of significant CVOC contamination in ground water upgradient of the Site.

Case #2

This case is identical to Case #1, except that the OPRA file reviews documented the presence of one upgradient, off-site source of CVOCs (Case #2, Page 1 of 3). This property is located about three blocks north of the Site ("Upgradient Property 1"). Case file data indicated the presence of a range of CVOCs in both soil and ground water. Contamination was documented in both the shallow (water table) water bearing zone (consistent with the Site), and deeper into the saturated zone. Measurements of water levels in monitoring wells indicated a hydraulic gradient to the south towards the Site (Case #2, Page 2 of 2).

Due to incomplete Site history information and the distance of the off-site source from the Site, a series of hydropunch direct push penetrations were performed around the upgradient boundary of the Site to document the presence of off-site contamination. The entire northeast-southwest boundary of the Site was investigated due to uncertainties in seasonal variation of the hydraulic

gradient (due to the shallow nature of the gradient), and the observed presence of cross-gradient land uses that could also contribute CVOCs to the Site. Ground water samples were obtained from three depths at each hydropunch location, since both shallow and deeper contamination was noted at the off-site source area, either of which could contribute to observed contamination at the Site.

As indicated on Case #2, Page 3, the results of the hydropunch investigation clearly documented the presence of off-site source(s) of CVOC contamination entering the Site. TCE, as well as a suite of CVOCs, were consistently detected in the range of 10s-100s μ g/L, with a TCE

Lines of Evidence:

- PA conducted
- Off-site hydraulic gradient partially documented
- Off-site, upgradient CVOC contamination in soil and ground water documented at a source several blocks away from site
- On-site land use history partially documented
- Off-site source of CVOC contamination documented by performance of on-site upgradient property boundary ground water sampling (hydropunch transects)

concentration of $1,100 \ \mu g/L$ in a deeper interval of HP-1. The fact that no CVOCs were detected in some intervals at some locations suggests that a more comprehensive "screening-level" approach such as the hydropunch investigation (i.e., multiple locations and multiple depths) would be preferred to an approach that entailed installation of one or more monitoring wells at fixed depths.

Case 3

In this case, the PA documented continuing operation of the Site as a Bank property back to 1917 (through chain of title and City Directory listings). Review of aerial photography (through 1946) and Sanborn Fire Insurance Maps (through 1892) did not indicate the presence of any structures

on-site other than a home (abandoned in 1930) and the bank building (constructed between 1908 and 1930). "Machine shop", "auto storage", "auto repair" and "tool manufacturer" facilities were noted on the Sanborn Maps as occupying adjacent properties to the north/northwest (upgradient) of the Site between 1930 and 1994.

The OPRA file reviews documented the presence of two upgradient, off-site sources of CVOCs (Case #3, Page 1 of 2). These properties are located one and three blocks north of the Site ("Upgradient Property 1" and "Upgradient Property 2", respectively), and extensive case file data indicates the presence of a range of CVOCs in both soil and ground water. Contamination was documented in both the shallow (water table) water bearing zone (consistent with the Site), and deeper

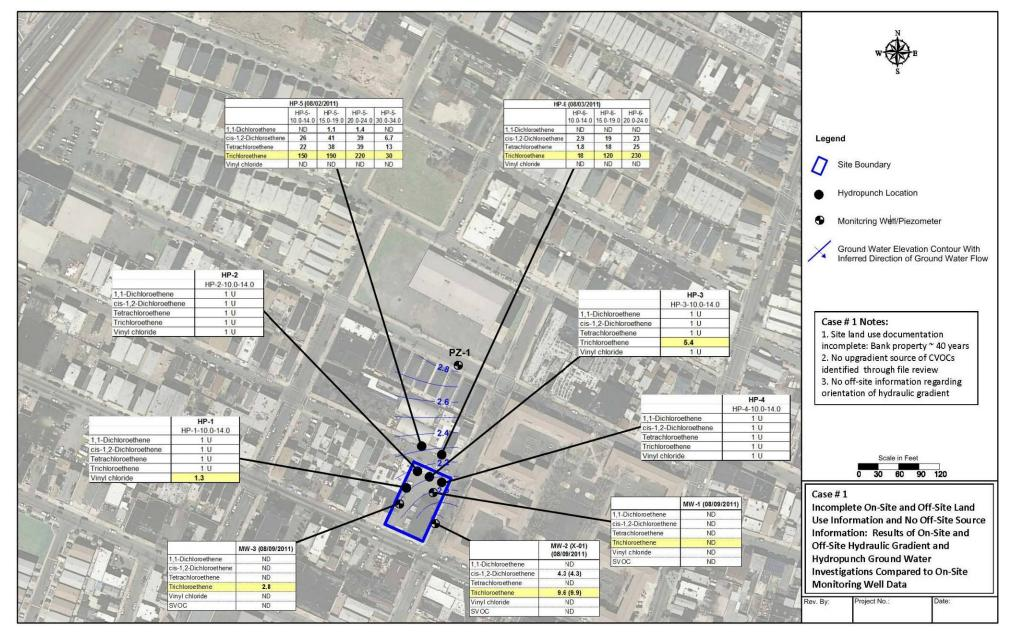
Lines of Evidence:

- PA conducted
- Off-site hydraulic gradient documented
- Off-site, upgradient CVOC contamination in soil and ground water at multiple sources documented
- On-site land use history fully documented

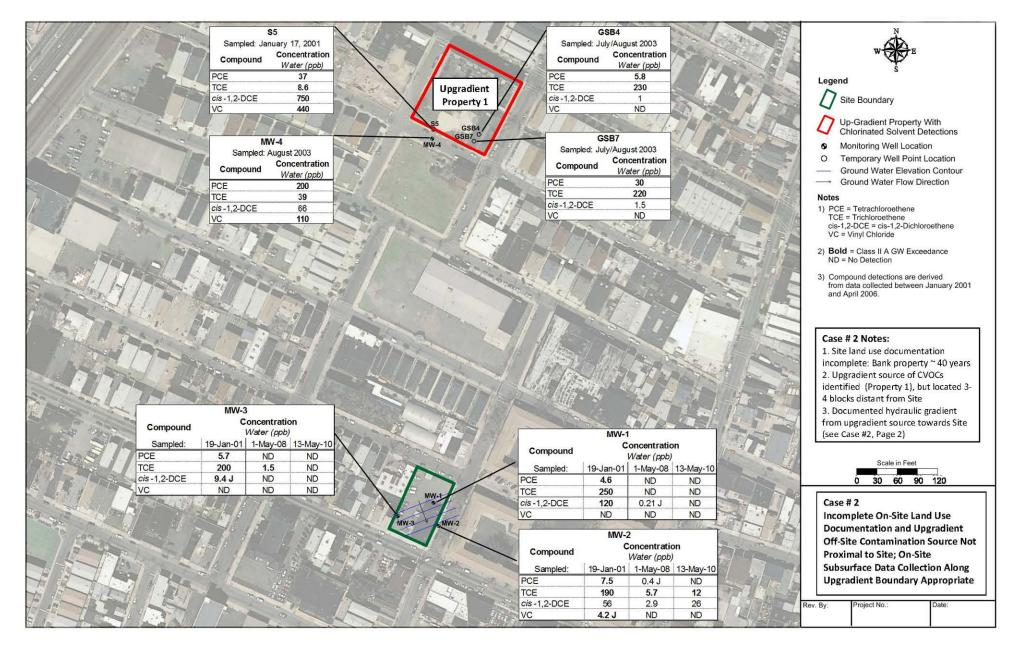
into the saturated zone. Measurements of water levels in monitoring wells over an extended period of time from both off-site properties (9 wells at Upgradient Property 1 and 10 wells at Upgradient Property 2) clearly indicate a hydraulic gradient to the south towards the Site (excerpts from the historical record are illustrated in Case #3, Page 2 of 2).

For these reasons, the recommended course of action to document the off-site source of contamination for Case# 3 consisted of conducting both a PA and an OPRA file review of off-site data and documentation. No additional subsurface sampling was deemed necessary either on-site or off-site. It is important to note that in this case (Case #3); the PA included multiple lines of evidence, which clearly established that the CVOCs were not attributable to any on-site AOCs. The investigator also utilized existing off-site ground water data to satisfy the regulatory requirement (N.J.A.C 7:26E-3.9(a)1 and 2) that background ground water samples be collected.

Appendix B: Case Study #1 (Page1 of 1)

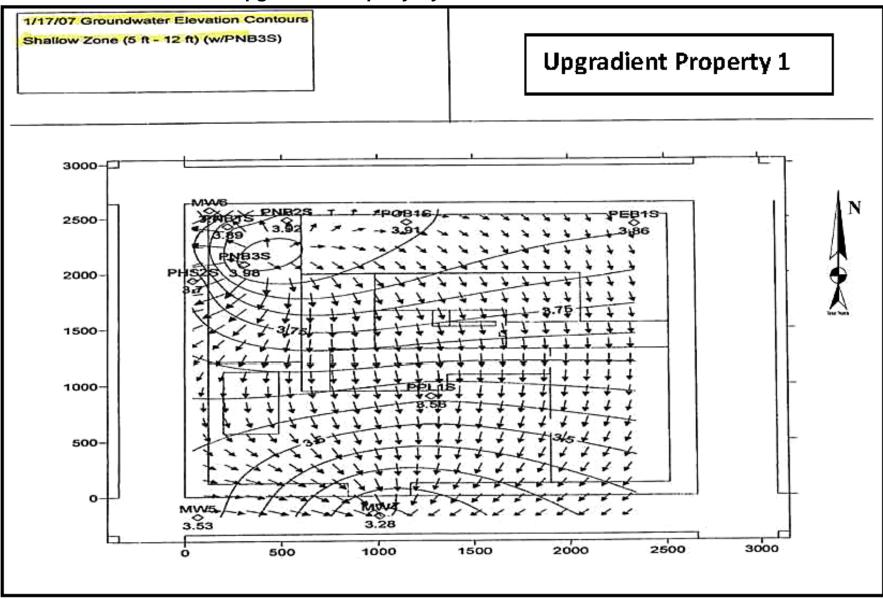


Appendix B: Case Study #2 (Page 1 of 3)

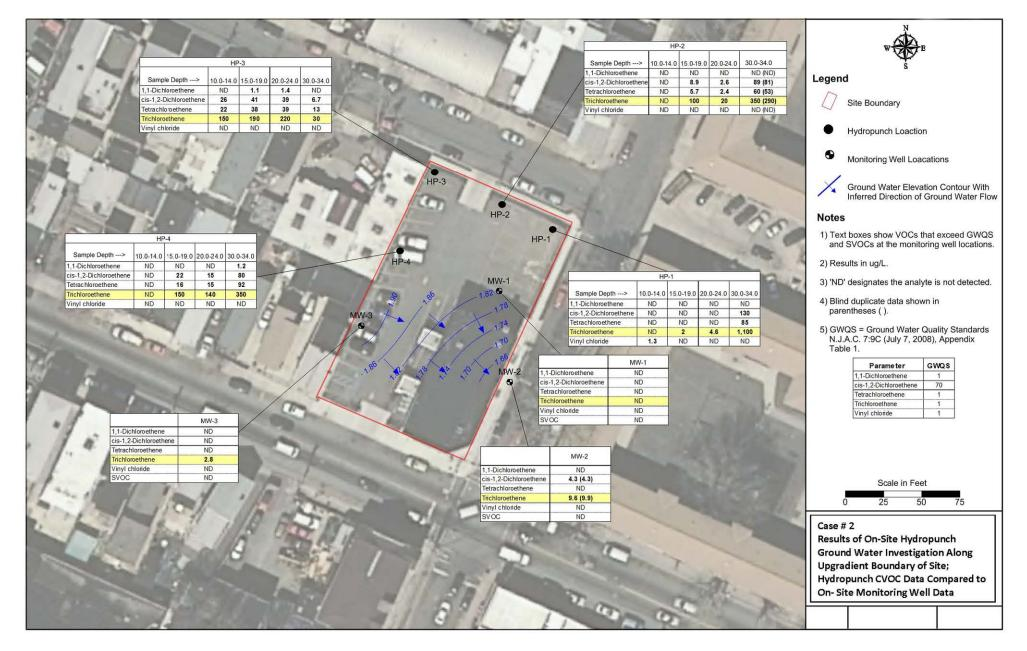


Appendix B: Case Study #2 (Page 2 of 3)

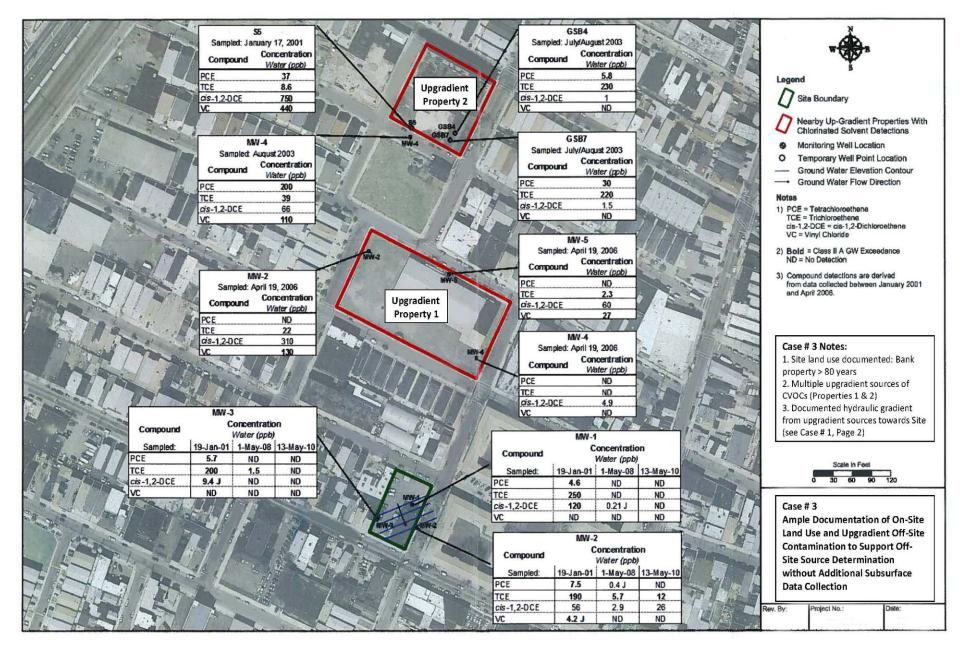
Upgradient Property Hydraulic Gradients



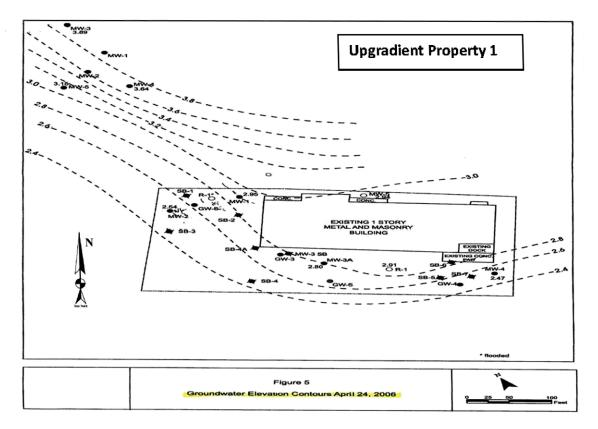
Appendix B: Case Study #2 (Page 3 of 3)

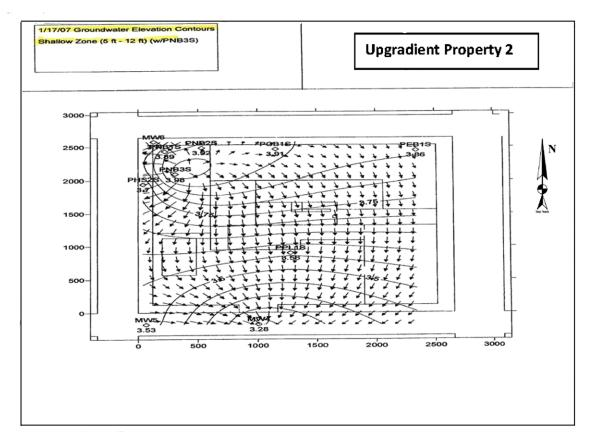


Appendix B: Case Study #3 (Page 1 of 2)



Appendix B: Case Study #3 (Page 2 of 2)





APPENDIX C

ACRONYMS

Acronyms

ACO	Administrative Consent Order
AOC	Area of Concern
CDN	Confirmed Discharge Notification
CEA	Classification Exception Area
CID	Case Inventory Document
COC	Contaminant of Concern
CSM	Conceptual Site Model
CVOCs	Chlorinated Volatile Organic Compounds
DAP	Diffuse Anthropogenic Pollution
DCE	Dichloroethylene
DER/DN	Declaration of Environmental Restrictions/Deed Notices
EDD	Electronic Data Deliverables
EPH	Extractable Petroleum Hydrocarbons
GWQS	Ground Water Quality Standards
IEC	Immediate Environmental Concern
IGWSCC	Impact to Ground Water Soil Cleanup Criterion
ISRA	Industrial Site Recovery Act
KCS	Known Contaminated Sites
LSRP	
	Licensed Site Remediation Professional
MW	Licensed Site Remediation Professional Monitoring Well
MW N.J.A.C.	
	Monitoring Well
N.J.A.C.	Monitoring Well New Jersey Administrative Code
N.J.A.C. NJDEP	Monitoring Well New Jersey Administrative Code New Jersey Department of Environmental Protection
N.J.A.C. NJDEP N.J.S.A.	Monitoring Well New Jersey Administrative Code New Jersey Department of Environmental Protection New Jersey Statutes Annotated
N.J.A.C. NJDEP N.J.S.A. OPRA	Monitoring Well New Jersey Administrative Code New Jersey Department of Environmental Protection New Jersey Statutes Annotated Open Public Records Act

PI#	Preferred Identification Number
RA	Remediation Agreement
RAO	Response Action Outcome
RAO-A	Area of Concern Response Action Outcome
SI	Site Investigation
SRP	Site Remediation Program
TCE	Trichloroethylene
TOC	Total Organic Contaminant
TPH	Total Petroleum Hydrocarbons
UST	Underground Storage Tank
VC	Vinyl Chloride
VI	Vapor Intrusion
VOC	Volatile Organic Compound