

FIGURE POHATCONG - 1 EXISTING SEWER SERVICE AREAS

Wastewater Management Plan Pohatcong Township, Warren County, New Jersey November 9, 2015

NJ0024716 / Phillipsburg STP / HDSF

NJG0169048 / Elnorah Inc. T/A Stepping Stone School / NON-HDSF

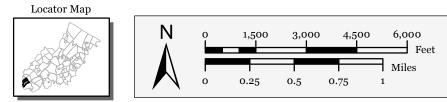
General Service Area for Wastewater Facilities with Planning Flows of Less Than 2,000 gallons per day (gpd) which Discharge to Ground Water*

Municipal Boundary

Highlands Center

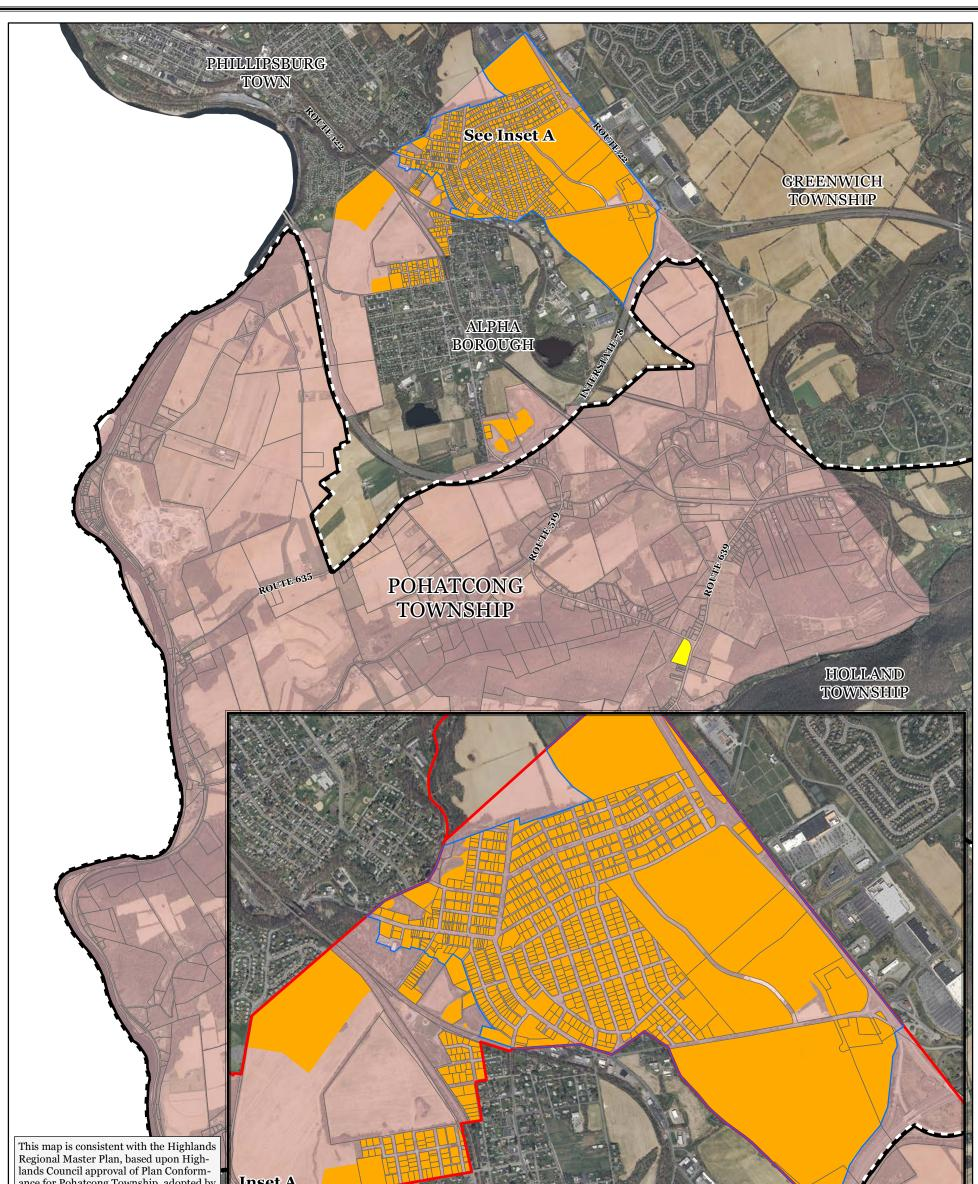
Preservation Area

Parcels



The information contained on this map is the best available according to the Highlands Council. However, unintentional inaccuracies may occur, particularly where data or information is derived from sources other than the Highlands Council. The Highlands Council cannot be responsible for the misuse or misinterpretation of the information presented herein. Therefore, under no circumstances shall the State of New Jersey or specifically, the Highlands Council be liable for any actions taken or omissions made from reliance on any information contained herein from whatever source nor shall the State be liable for any other consequences from any such reliance. Additional sources of information may have been used to collect the GIS digital data, but this secondary product has not been verified by those sources.

*Wastewater flows in excess of 2,000 gpd shall not be permitted in this area unless the Highlands Council has determined that the discharge is consistent with the Regional Master Plan <u>and</u> the discharge is approved by NJDEP as a revision or amendment to this Wastewater Management Plan. This designation includes restriction of individual subsurface sewage disposal system development or subdivisions of 6 units or greater, unless approved under septic system density provisions of the Highlands Land Use Ordinance adopted by Pohatcong Township pursuant to Highlands Council approval of its Petition for Plan Conformance.



ance for Pohatcong Township, adopted by Resolution 2011-23, August 3, 2011.

FIGURE POHATCONG - 2 FUTURE SEWER SERVICE AREAS

Wastewater Management Plan Pohatcong Township, Warren County, New Jersey November 9, 2015

NJ0024716 / Phillipsburg STP / HDSF

NJG0169048 / Elnorah Inc. T/A Stepping Stone School / NON-HDSF

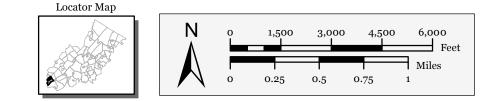
Septic Area (Planning Flows of 2,000 gallons per day (gpd) or Less)*

Municipal Boundary

Highlands Center

Preservation Area

Parcels



The information contained on this map is the best available according to the Highlands Council. However, unintentional inaccuracies may occur, particularly where data or information is derived from sources other than the Highlands Council. The Highlands Council cannot be responsible for the misuse or misinterpretation of the information presented herein. Therefore, under no circumstances shall the State of New Jersey or specifically, the Highlands Council be liable for any actions taken or omissions made from reliance on any information contained herein from whatever source nor shall the State be liable for any other consequences from any such reliance. Additional sources of information may have been used to collect the GIS digital data, but this secondary product has not been verified by those sources.

*Wastewater flows in excess of 2,000 gpd shall not be permitted in this area unless the Highlands Council has determined that the discharge is consistent with the Regional Master Plan <u>and</u> the discharge is approved by NJDEP as a revision or amendment to this Wastewater Management Plan. This designation includes restriction of individual subsurface sewage disposal system development or subdivisions of 6 units or greater, unless approved under septic system density provisions of the Highlands Land Use Ordinance adopted by Pohatcong Township pursuant to Highlands Council approval of its Petition for Plan Conformance.

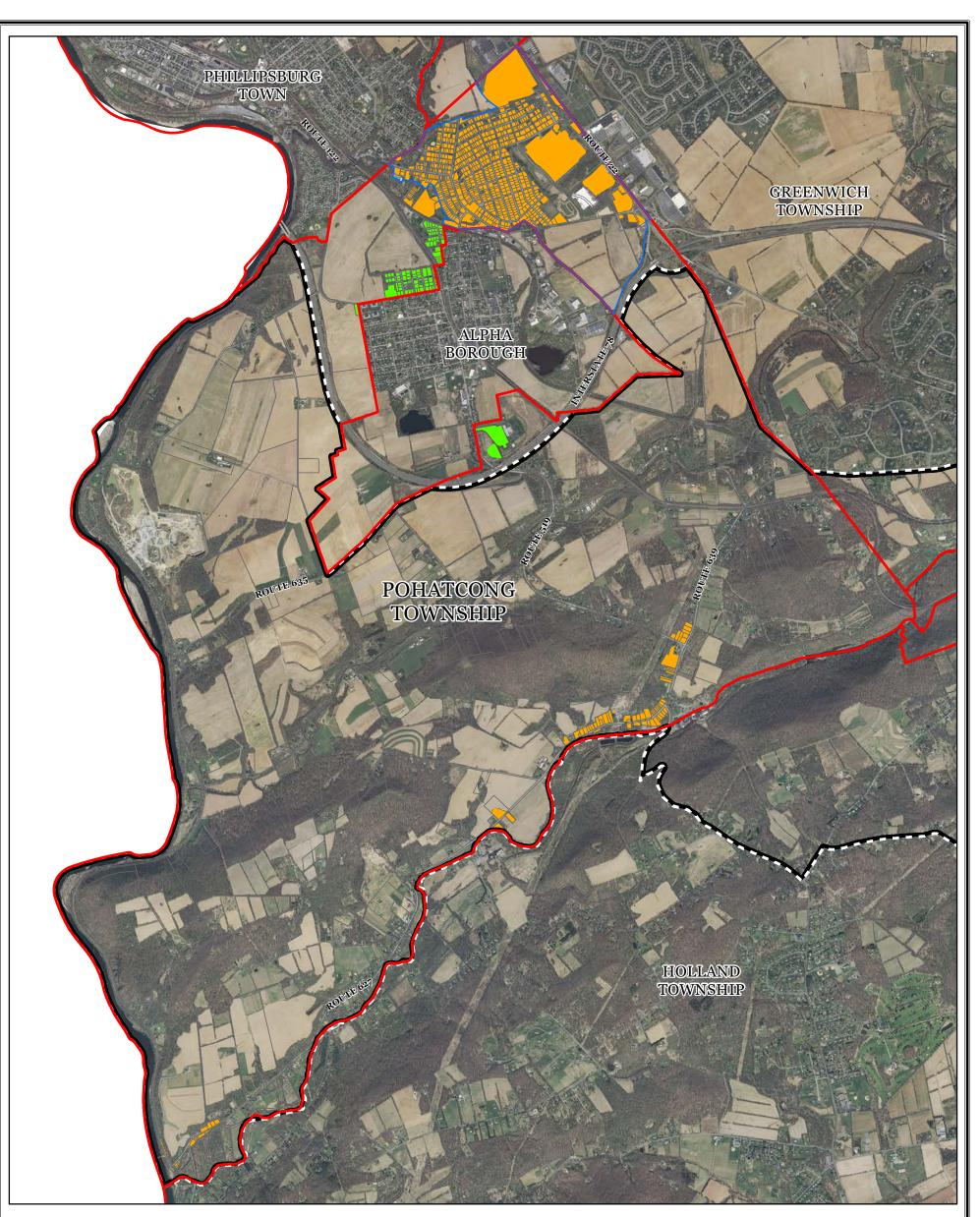
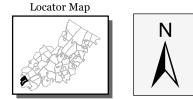



FIGURE POHATCONG - 3 PUBLIC COMMUNITY WATER SYSTEMS

Wastewater Management Plan Pohatcong Township, Warren County, New Jersey November 9, 2015





Public Community Water Systems Existing Area Served

2119001 / Aqua New Jersey (Phillipsburg) / Facility #58

2102001 / Alpha Municipal Water Works / Facility #54

Highlands Center

HUC14 Subwatersheds

Municipal Boundary

Preservation Area

The information contained on this map is the best available according to the Highlands Council. However, unintentional inaccuracies may occur, particularly where data or information is derived from sources other than the Highlands Council. The Highlands Council cannot be responsible for the misuse or misinterpretation of the information presented herein. Therefore, under no circumstances shall the State of New Jersey or specifically, the Highlands Council be liable for any actions taken or omissions made from reliance on any information contained herein from whatever source nor shall the State be liable for any other consequences from any such reliance. Additional sources of information may have been used to collect the GIS digital data, but this secondary product has not been verified by those sources.

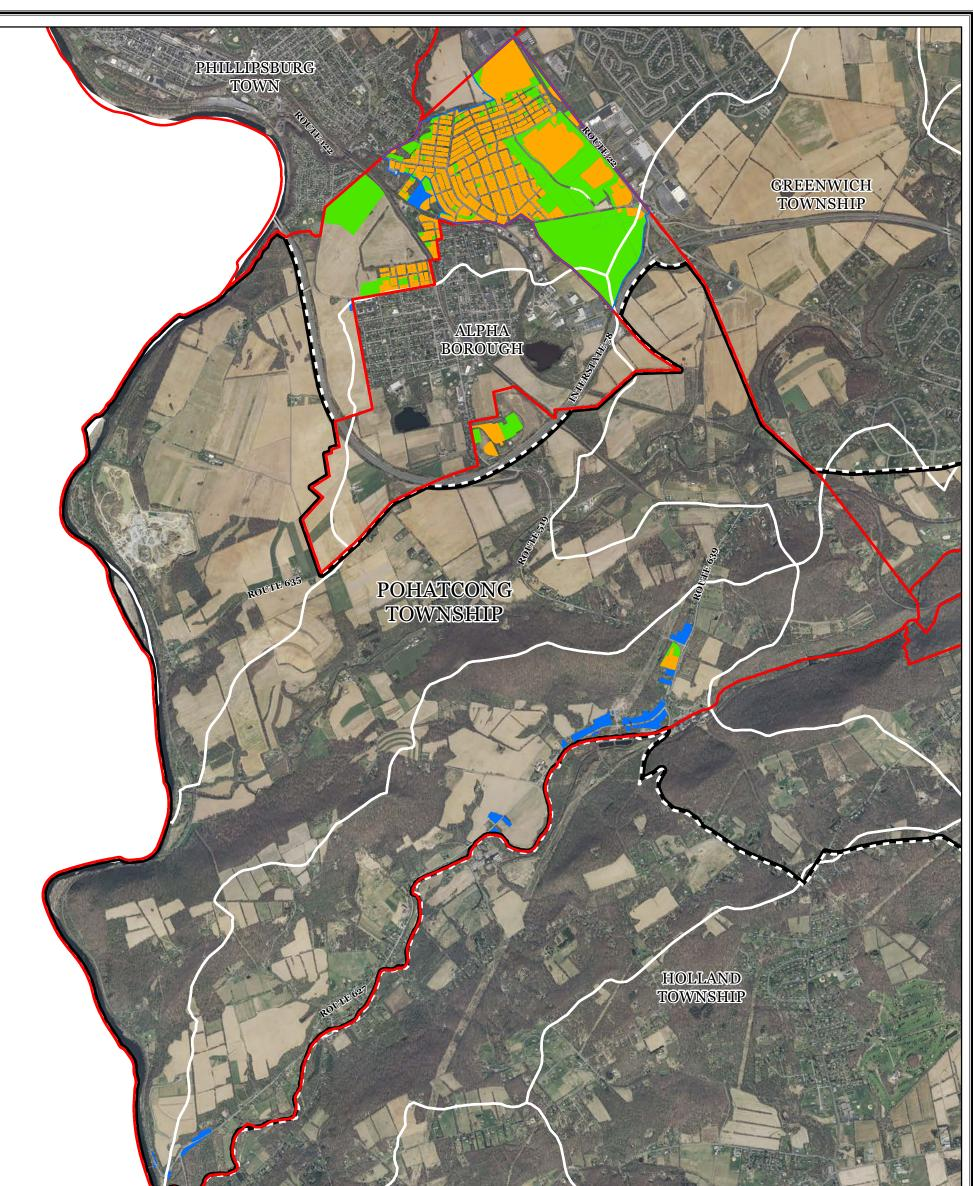




FIGURE POHATCONG - 4 FUTURE PUBLIC COMMUNITY WATER SYSTEMS

Wastewater Management Plan Pohatcong Township, Warren County, New Jersey November 9, 2015

Future Public Community Water Systems

Future Sewer Service Area AND Public Community Water System Existing Area Served

Future Sewer Service Area ONLY

Public Community Water System Existing Area Served ONLY

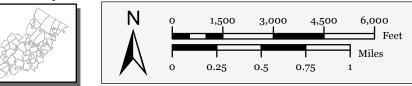
HUC14 Subwatersheds



Municipal Boundary

Preservation Area





The information contained on this map is the best available according to the Highlands Council. However, unintentional inaccuracies may occur, particularly where data or information is derived from sources other than the Highlands Council. The Highlands Council cannot be responsible for the misuse or misinterpretation of the information presented herein. Therefore, under no circumstances shall the State of New Jersey or specifically, the Highlands Council be liable for any actions taken or omissions made from reliance on any information contained herein from whatever source nor shall the State be liable for any other consequences from any such reliance. Additional sources of information may have been used to collect the GIS digital data, but this secondary product has not been verified by those sources.