### **Delaware River Basin Commission**

### Planning Scenarios for Sea Level Rise Impacts to Drought Management

Amy L. Shallcross, P.E. Manager, Water Resource Operations

with Fanghui Chen, Ph.D., P.E. Taylor Krolik John Yagecic, P.E. Anthony Preucil Namsoo Suk, Ph.D.

Advisory Committee on Climate Change August 3, 2021

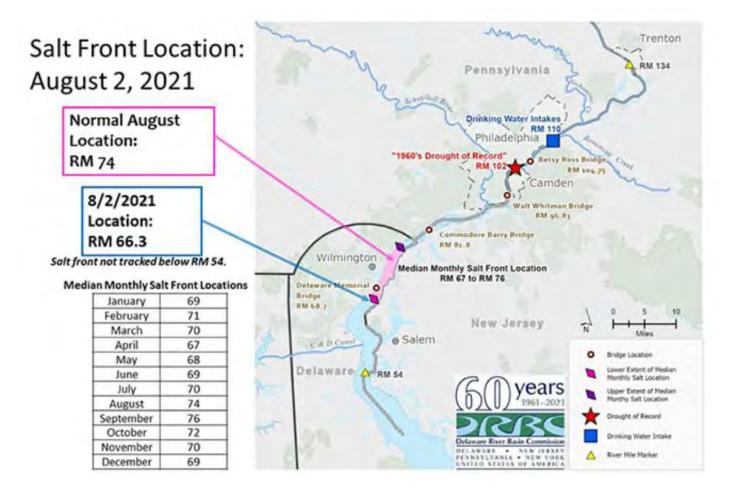


Presented to an advisory committee of the DRBC on August 3, 2021. Contents may not be re-published or re-posted in whole or in part without the permission of the DRBC.

# Objectives

- Inventory sea level rise (SLR) estimates for 2060 and 2100 in the Delaware Estuary using journal articles from major institutions. (NOAA, IPCC, USACE, Rutgers, others)
- \* Choose a range of SLR for drought and flow management planning projects
- \* Estimate impacts to the saltwater freshwater / interface (the salt front) during average and drought periods using SLR estimates
- Discuss choice of projections with the Advisory Committee on Climate Change





### **Proposed Modeling Assumptions**

#### \* Literature Review

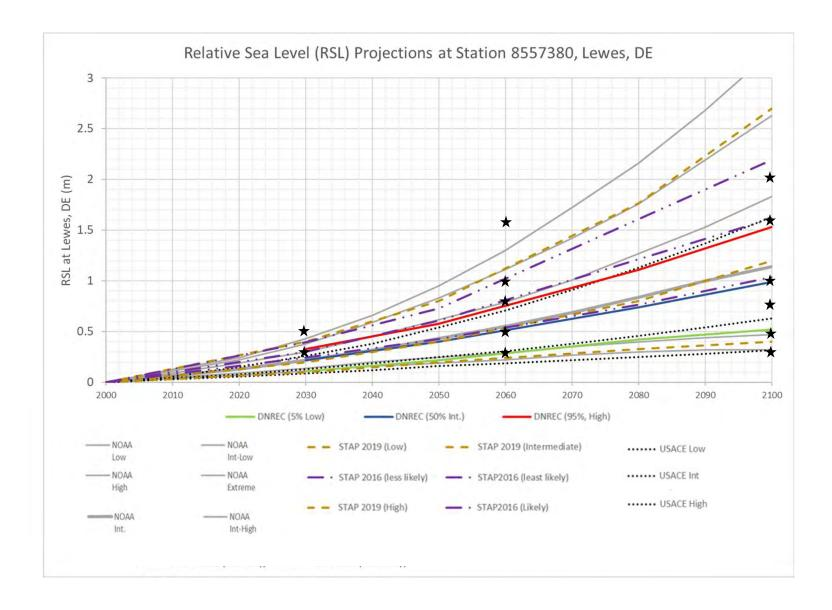
- \* STAP2016 Probabilistic/Generic scenario based
- \* DNREC 2017 (University of Delaware) RCP8.5
- \* NOAA 2017 Probabilistic Monte Carlo
- \* USACE 2014 Historic plus semi-empirical based on temperature
- \* STAP 2019 (Rutgers) Probabilistic/RCP-based/New Ice Melting Accounting

#### \* Relative to Year 2000 (Baseline)

### \* Representative

	Proposed Sea Level Rise Projections for Modeling Salinity							
Μ	eters	0	0.3	0.5	0.8	1.0	1.6	2.0
Fe	et	0	1	1.6	2.6	3.28	5.3	6.56







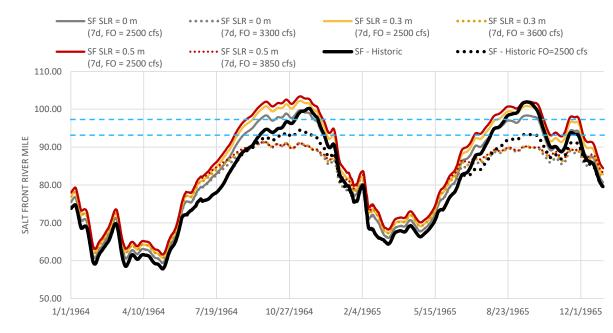
## Proposed Sea Level Rise Planning and Modeling Scenarios

	Scenario Planning Years			Description (Democratation	
SLR Scenario	2030	Description/Representation			
0.3 m (1 ft)	х	x	x	<ul> <li>Near-term adaptation planning for risk adverse infrastructure. For the high emission scenario, 0.3 m (1 ft) represents a value that has a high probability of being exceeded by</li> <li>2030 (irrespective of emission scenario) {95% probability for 2030}</li> </ul>	
0.5 m (1.6 ft)	x	x	x	Medium range planning. For the high emission scenario, 0.5 m (1.6 ft) represents a value that is likely to be exceeded in 2060 (low and medium emission scenarios) and extremely likely to be exceeded in 2100. { <i>likely by 2050 (2060)</i> }	
0.8 m (2.6 ft)		x	х	Medium range planning for risk-adverse infrastructure. For the high emission scenario, 0.8 m (2.6 ft) has a low probability of being exceeded by 2060 and will likely be exceeded by 2100 {possible, but extremely unlikely by 2060}	
1.0 m (3.3 ft)		x	x	<b>Long-range planning.</b> For the high emission scenario, 1.0 m (3.3 ft) has a low probability of being exceeded by 2075 and is likely to be exceeded by 2100. { <i>high end of the likely range by 2100 for low emission</i> }	
1.6 m (5.3 ft)		x	x	Long-range planning for risk-adverse infrastructure. For the high emission scenario, 1.6 m (5.3 ft) has a low probability of being exceeded by <b>2100</b> . {5% probability by 2100}	
2.0 m (6.6 ft)			x	<b>Conservative long-range planning for risk-adverse infrastructure.</b> For the high emission scenario, 2.0 m (6.6 ft) is unlikely to be exceeded by <b>2100</b> . {<1% probability by 2100}	



### **Possible Flow Requirements**

#### REGRESSION-MODEL-BASED 7-DAY-AVERAGED SALT FRONT



Sea Level Rise	Possible Flow Objective (cfs) for Salt Front Below Schuylkill River 92.5
Historic	2500 – 3000
0 m	3300
0.3	3600
0.5	3850
1.0	4600
1.6	5100



Based on EFDC-lite. Flow Objective determined by raising any flow below a certain value.

### **Questions for AC3**

- \* Is a lower bound of 0.3 m (1 ft), which is "likely" to happen by 2060 low enough considering adaptation strategy implementation lead times? If not, why?
- \* Would you eliminate any of the values? If so, why?
- \* Are three intermediate SLR values enough? If not, why?
- \* Is the upper bound of 1.6 m (5.3 ft) high enough considering the "likelihood" of much higher values occurring before 2100 is small? What would be the advantage of adding a higher projection?
- \* Have you used SLR projections for purposes other than flood-related protection? If so, in what context?
- \* What other expressions of risk can be used to provide additional context for decision makers?