



Meteorological Model Ensemble Forecast System (MMEFS) (0 – 7 Day Potential River Levels)

Graphics Improvement

Presented to the Flood Advisory Committee of the DRBC on May 24, 2016. Contents should not be published or re-posted in whole or in part without the permission of DRBC. Robert Shedd Service Coordination Hydrologist NOAA/NWS Middle Atlantic River Forecast Center May 2016





Social Science Studies

socialscience.focusonfloods.org

NEATHCA CA

Two Studies led by Nurture Nature Center:

- River flood forecast products (Easton, PA and Lambertville, NJ funded by NOAA OAR in 2012
- Coastal flood forecast products funded by NOAA Sea Grant/NJ Sea Grant Consortium in 2015
- Scenario based focus groups and surveys with flood-affected residents

Presented to the Flood Advisory Committee of the DRBC on May 24, 2016. Contents should not be published or re-posted in whole or in part without the permission of DRBC.





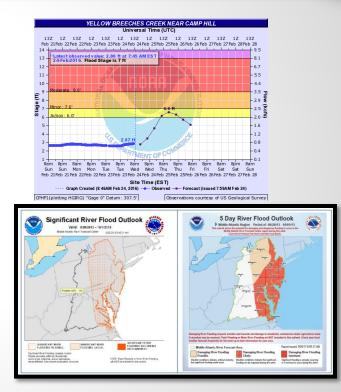


Presented to the Flood Advisory Committee of the DRBC on May 24, 2016. Contents should not be published or re-posted in whole or in part without the permission of DRBC.

What did we learn?



- RIVER LEVELS matter
- COLOR and GRAPHIC
 DESIGN matter
- LEGENDS, TITLES, LABELING AND TEXT matter
- NWS BRIEFINGS matter







UNCERTAINTY MESSAGES need to be carefully considered.

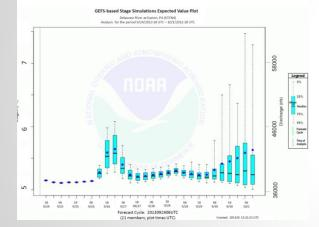
- Current ensemble forecast graphics were very confusing
- Some participants did want to receive uncertainty information
- Almost no participants could properly interpret the information from the current suite of Meteorological Model Ensemble River Forecasts (MMEFS) graphics



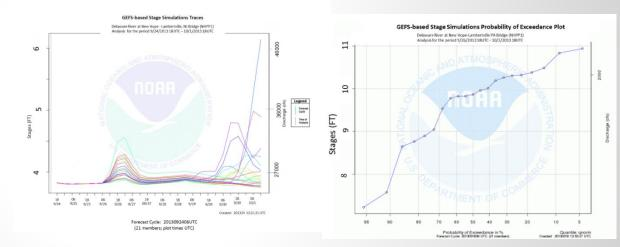


Using what we learned: MMEFS





Presented to the Flood Advisory Committee of the DRBC on May 24, 2016. Contents should not be published or re-posted in whole or in part without the permission of DRBC.



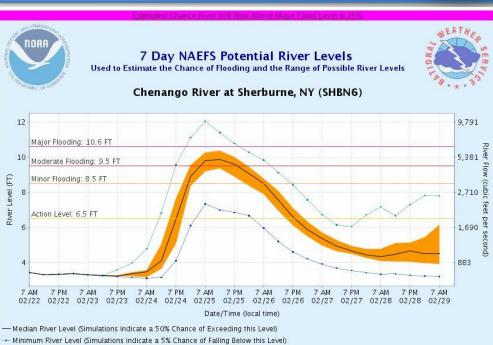


Final Re-designed Graphics



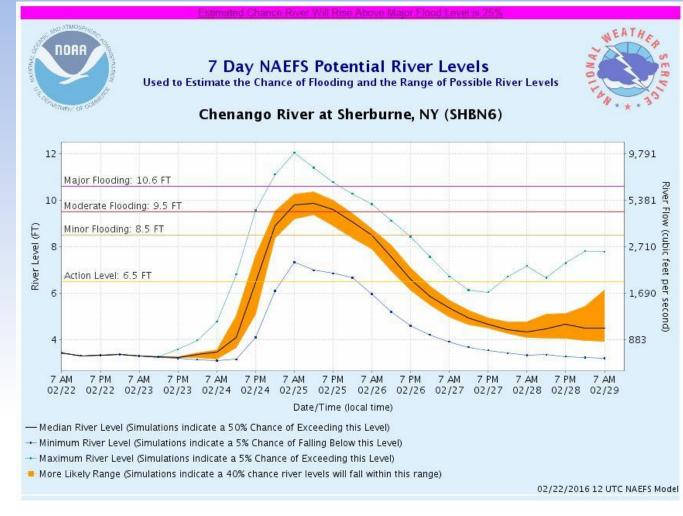
- <u>Quick Recognition</u>: 'What am I looking at, 'Why is this important', 'What is this trying to tell me'.
- <u>Pleasing</u> to the eye.
- <u>Carefully Use Text and Color</u> to help make the purpose and core message obvious
- <u>Simplify</u>-
 - Focus on primary message
 - Use non-technical language
 - Be willing to omit some details
 - Balance statistical rigor vs clarity
- <u>Test</u> mock-ups with a range of customers.

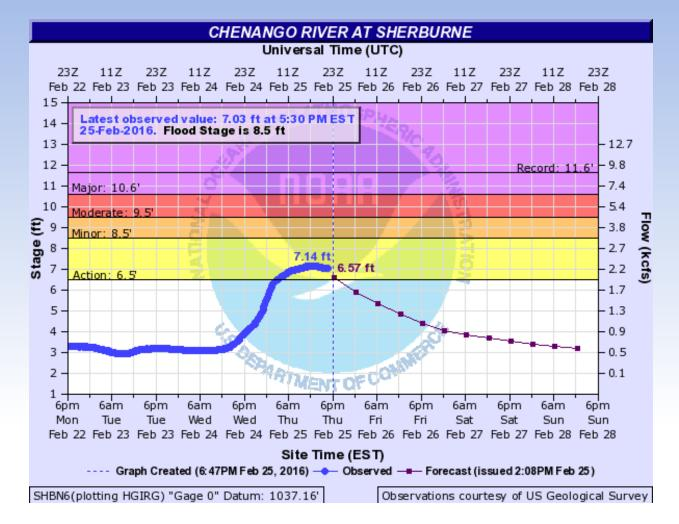
Presented to the Flood Advisory Committee of the DRBC on May 24, 2016. Contents should not be published or re-posted in whole or in part without the permission of DRBC.



- Maximum River Level (Simulations indicate a 5% Chance of Exceeding this Level)
- More Likely Range (Simulations indicate a 40% chance river levels will fall within this range)

02/22/2016 12 UTC NAEFS Model



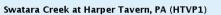


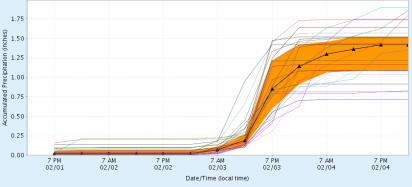
Additional Graphics

- Precipitation Simulations
- Accumulated Precipitation Simulations
- River Level Simulations (expanded)
- Simulated Water Stored in Snowpack
- Temperature Simulations



3 Day SREF Accumulated Precipitation Simulations Used as Input to the River Level Simulations





Individual Model Simulations (21 Total)

★ Median Precipitation (Simulations indicate a 50% Chance of Exceeding this Rainfall Amount)

More Likely Range (Simulations indicate a 40% chance precipitation amounts will fall within this range)

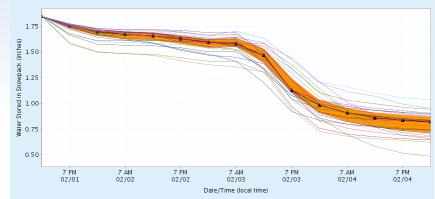
Presented to the Flood Advisory Committee of the DRBC on May 24. 2016. Contents should not be published or re-posted in whole or in part without the permission of DRBC.



3 Day SREF Simulated Stored Water in Snowpack Used as Input to the River Level Simulations



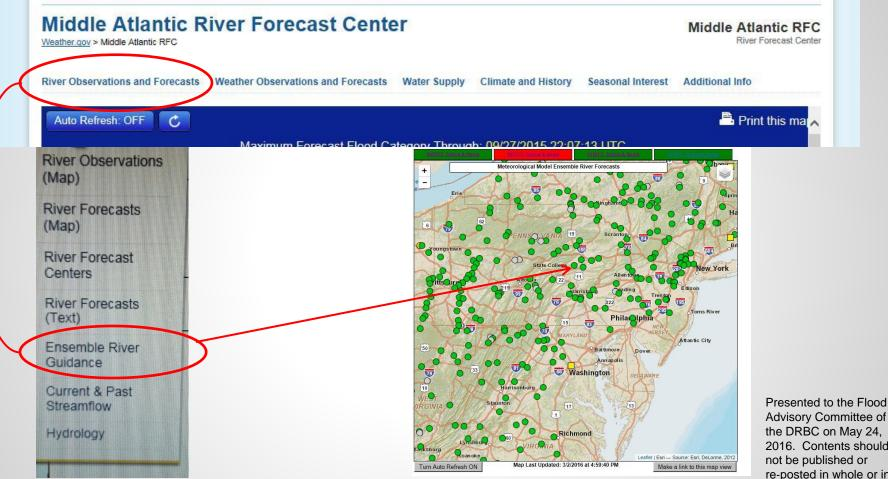
Swatara Creek at Harper Tavern, PA (HTVP1)



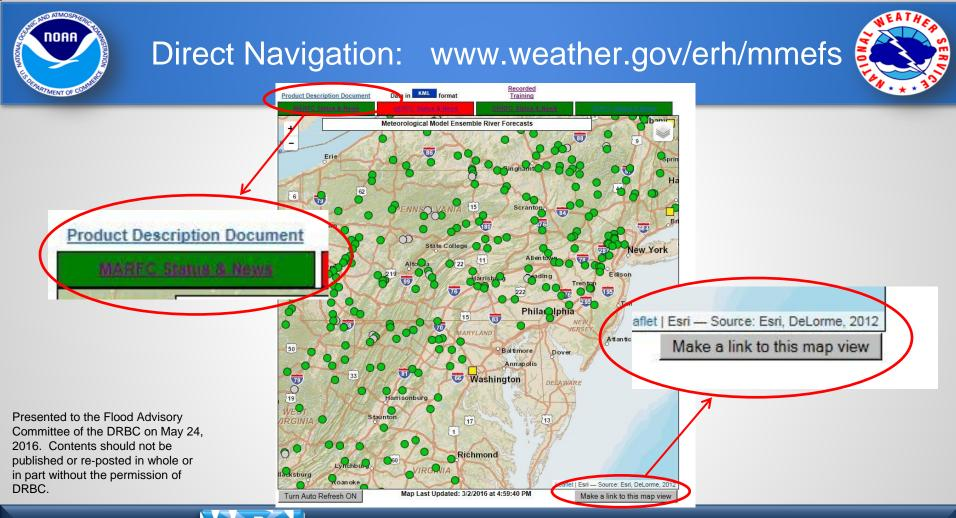
- Individual Model Simulations (21 Total)

← Median Estimate of Water Stored in Snowpack (Simulations indicate a 50% Chance of Exceeding this Value)

More Likely Range (Simulations indicate a 40% chance Water Stored in Snowpack will fall within this range)

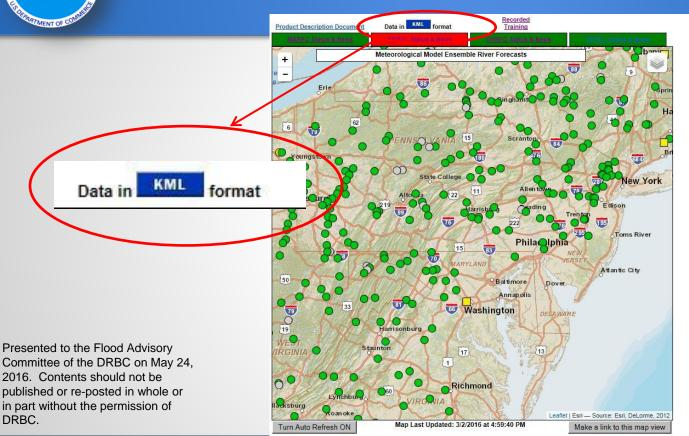


Advisory Committee of the DRBC on May 24, 2016. Contents should not be published or re-posted in whole or in part without the permission of DRBC.









NOAA

KML data useful for ingest into your software or situational displays



Acknowledgements:



Social Science Study Participants

Nurture Nature Center, Easton, PA East Carolina University RMC Research, Inc Jacques Cousteau National Estuarine Research Reserve WFO Binghamton, NY WFO Mount Holly, PA Middle Atlantic RFC MMEFS Graphics Improvement Team

> Middle Atlantic RFC Northeast RFC Ohio RFC Southeast RFC Eastern Region Headquarters WFO Taunton, MA

Presented to the Flood Advisory Committee of the DRBC on May 24, 2016. Contents should not be published or re-posted in whole or in part without the permission of DRBC.

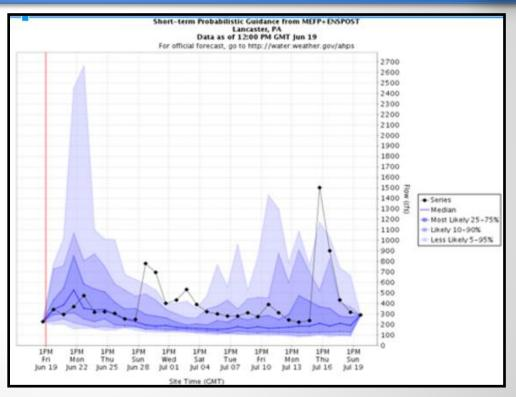


Other Major Projects: HEFS Hydrologic Ensemble Forecast System

Building a Weather-Ready Nation



- Ensemble forecasts for time periods
 from days to weeks to months
- Currently being used by NYC DEP to support their reservoir operations
- Under evaluation to validate model performance

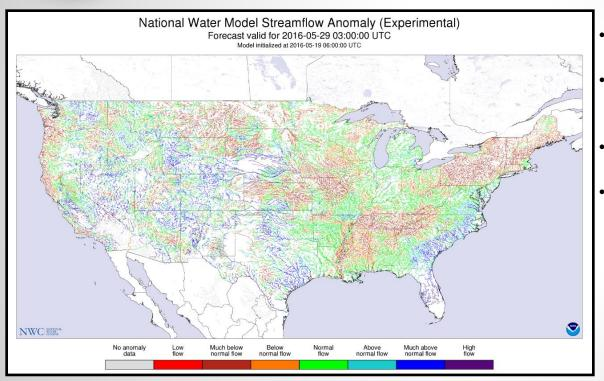




Other Major Projects: NWM National Water Model

Building a Weather-Ready Nation





- National Water Center in Tuscaloosa beginning to spin up operations
- National Water Model currently in 30 day test period before beginning "operations" in June
- Several years of development and validation expected
- Producing several TB of data / day





Please let us know:

- How you use MMEFS
- Specific cases when it was helpful
- Problems and Issues
- Recommended improvements

Robert.Shedd@noaa.gov

