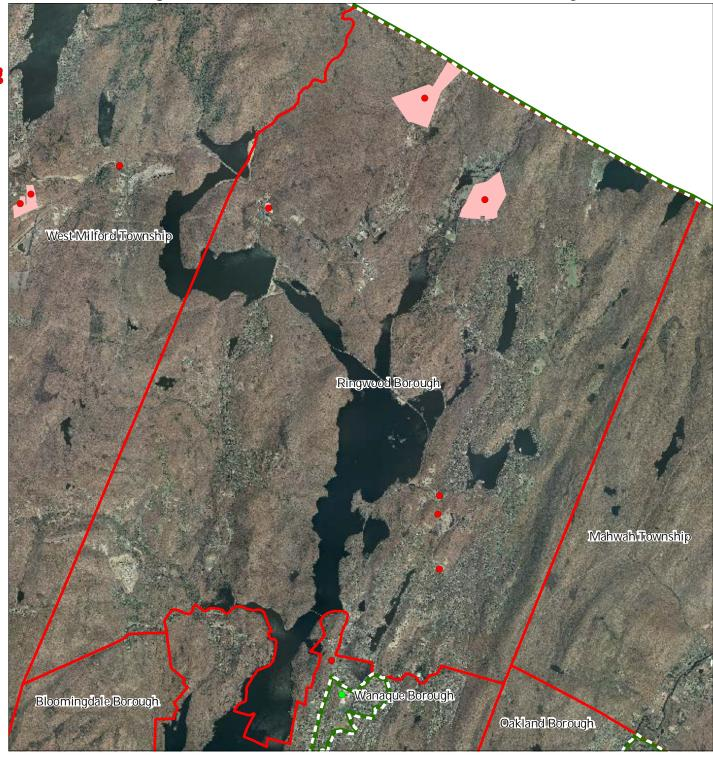


Exhibit C: Highlands Contaminated Sites Inventory



Highlands Contaminated Site Inventory

- Tier 1 Sites
 Tier 1 Sites (Polygons)
- Tier 2 Sites

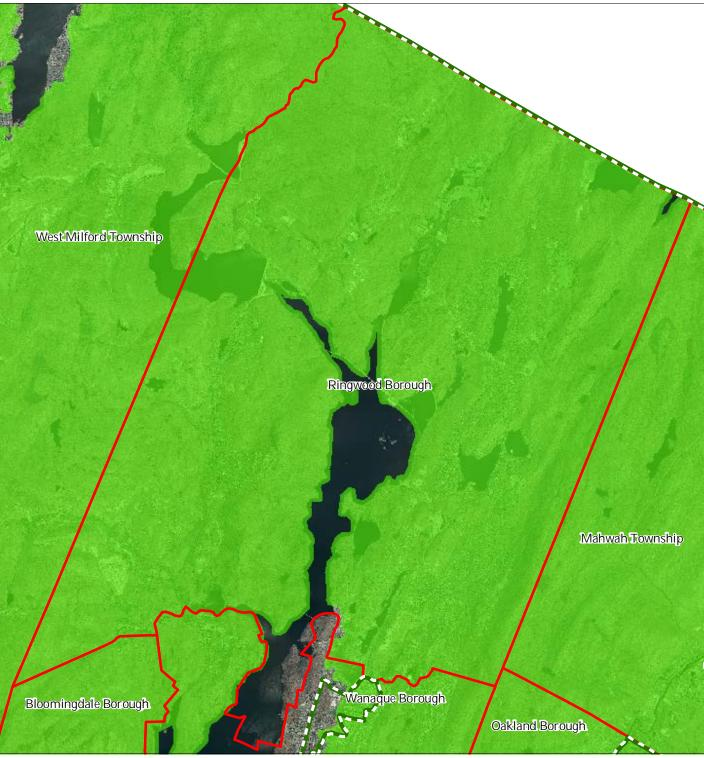


Municipal Boundaries





Exhibit E: Forest Resource Area

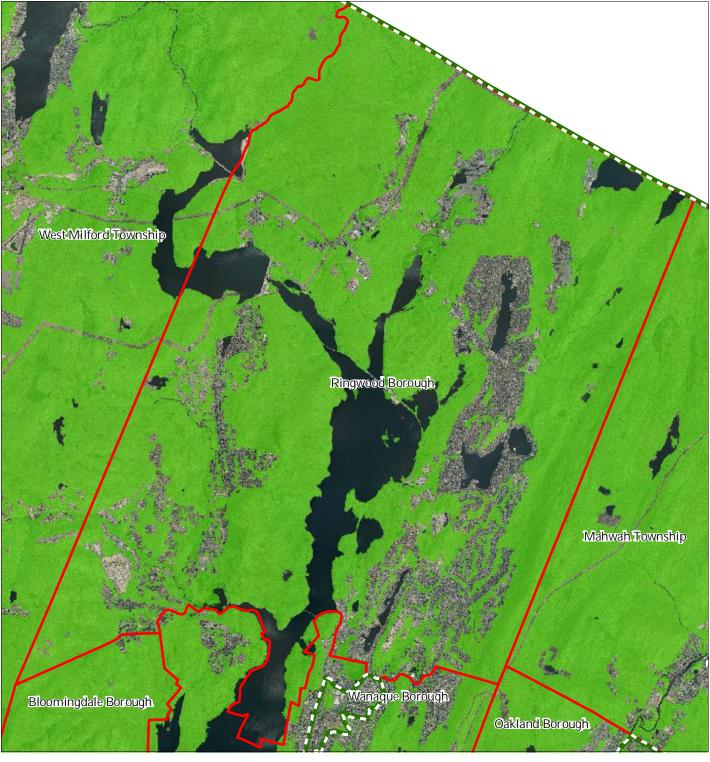


Forest Resource Area Preservation Area Municipal Boundaries





Exhibit F: Total Forest Area

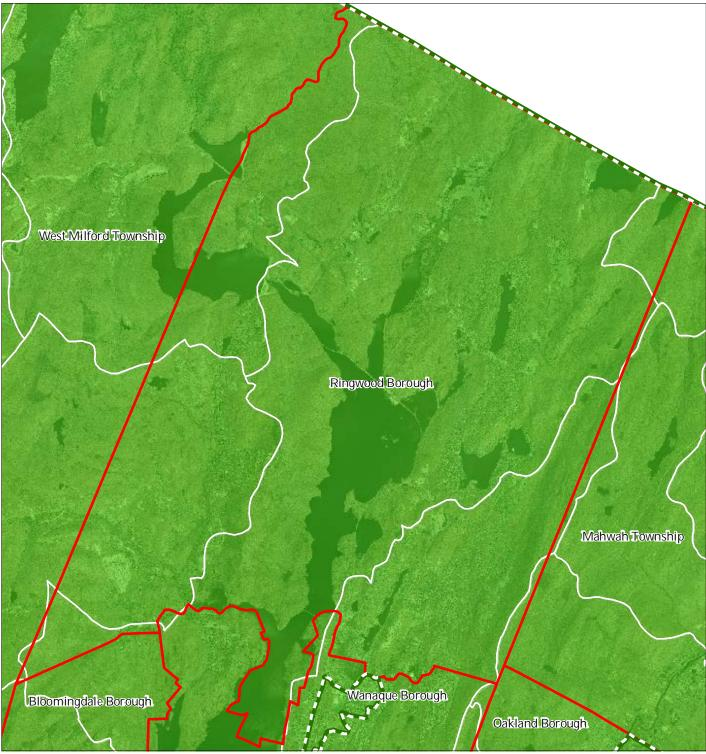


Forested Areas Preservation Area Municipal Boundaries

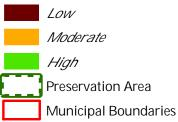




Exhibit G: Forest Subwatersheds



Forest Integrity by HUC14 Subwatershed



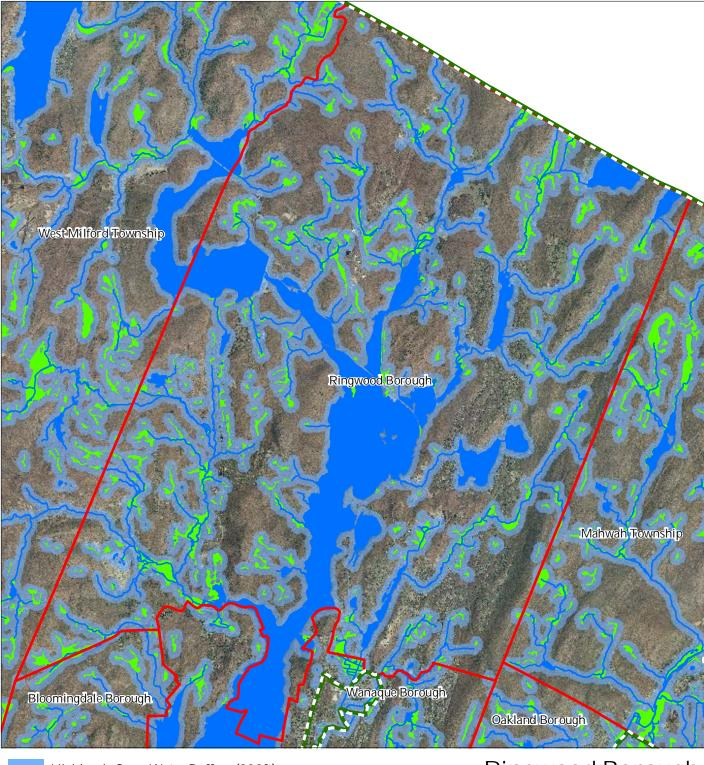


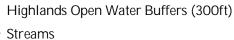


Ringwood Borough

New Jersey

Exhibit H: Highlands Open Waters





- Wetlands
- Lakes & Ponds
- Preservation Area
- **Municipal Boundaries**

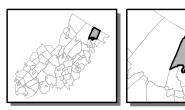
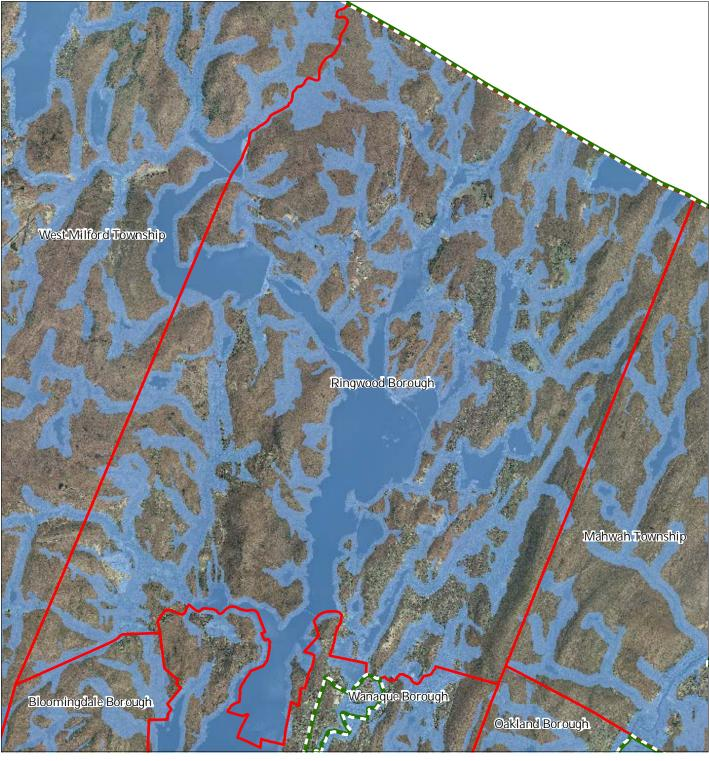






Exhibit I: Highlands Riparian Areas



Riparian Area Preservation Area Municipal Boundaries

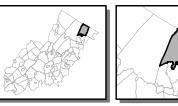
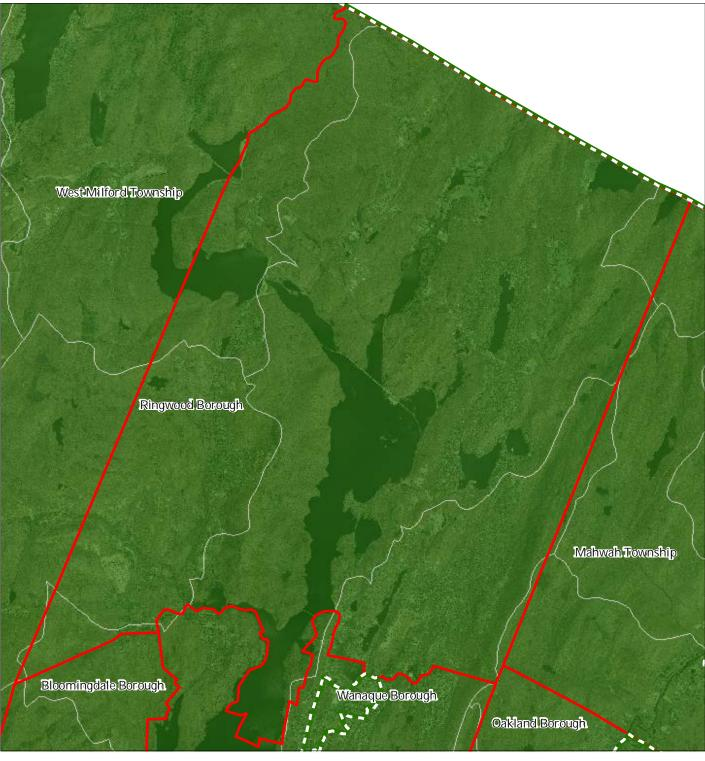




Exhibit J: Watershed Values



Watershed Values by HUC14 Subwatershed

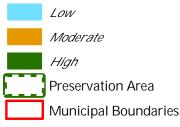
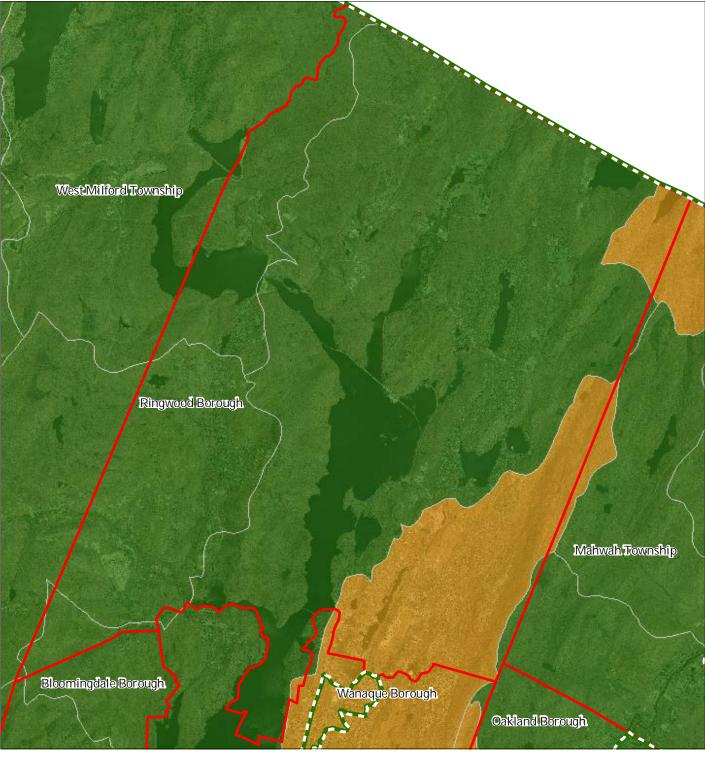






Exhibit K: Riparian Integrity



Riparian Integrity by HUC14 Subwatershed

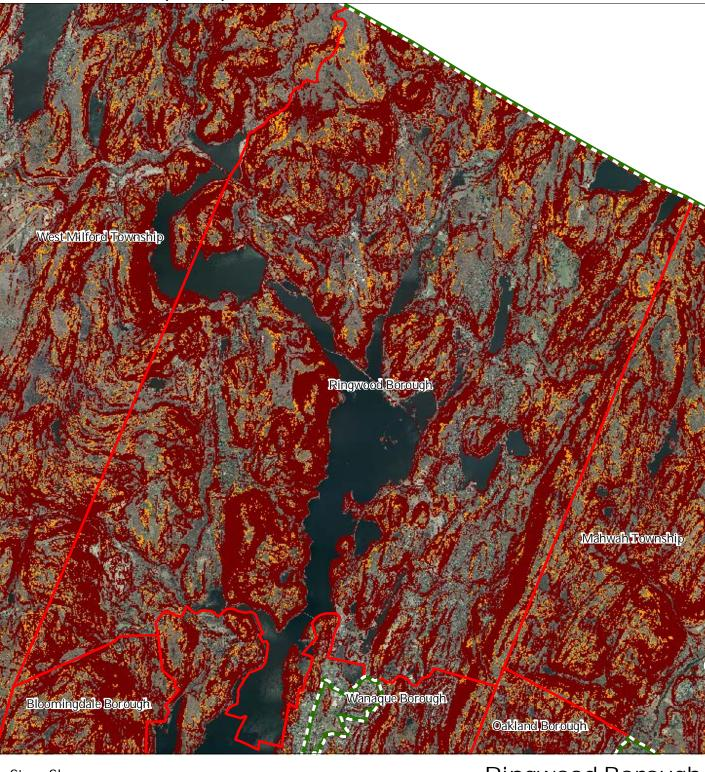








Exhibit L: Steep Slope Protection Areas



Steep Slopes



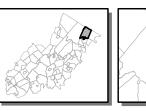
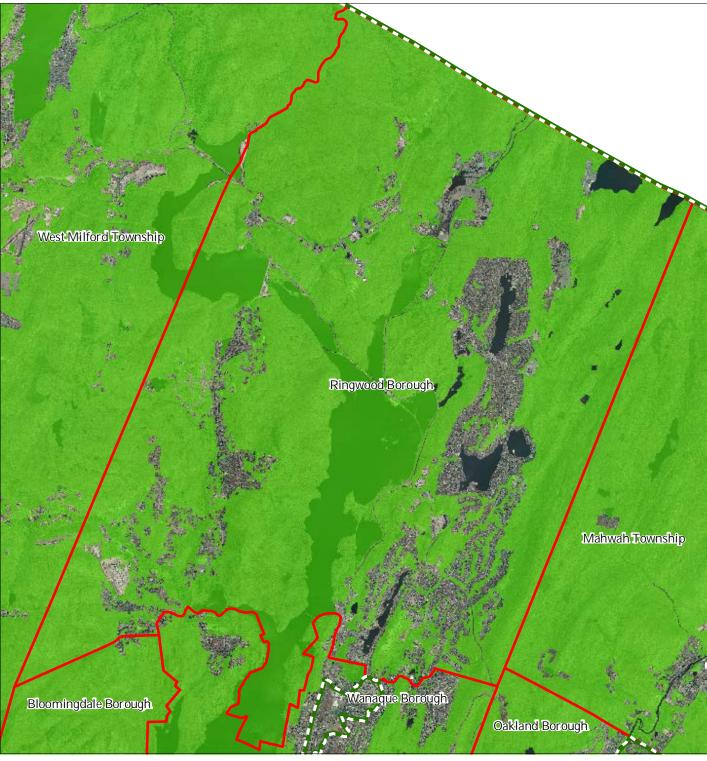






Exhibit M: Critical Wildlife Habitat



Critical Wildlife Habitat Preservation Area Municipal Boundaries

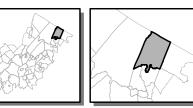
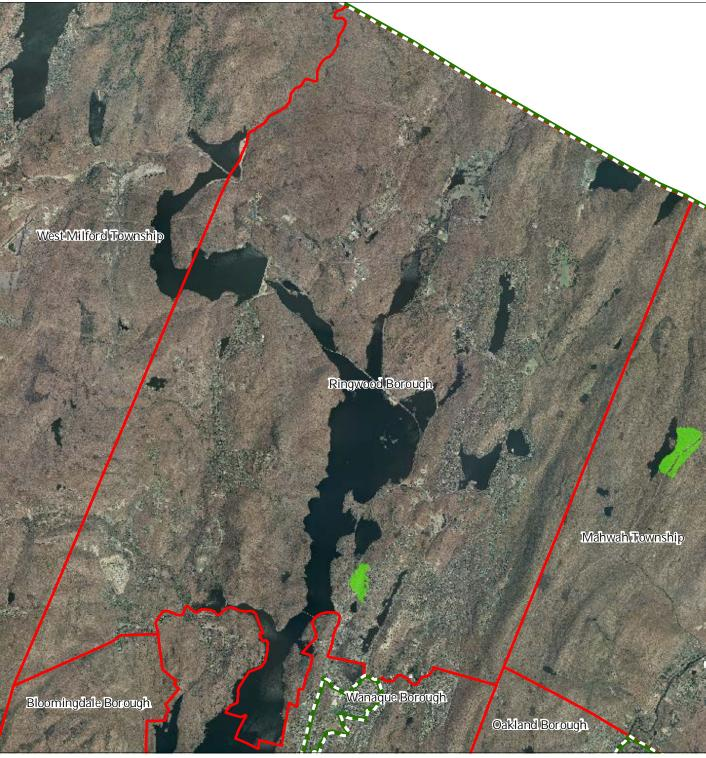




Exhibit N: Significant Natural Areas

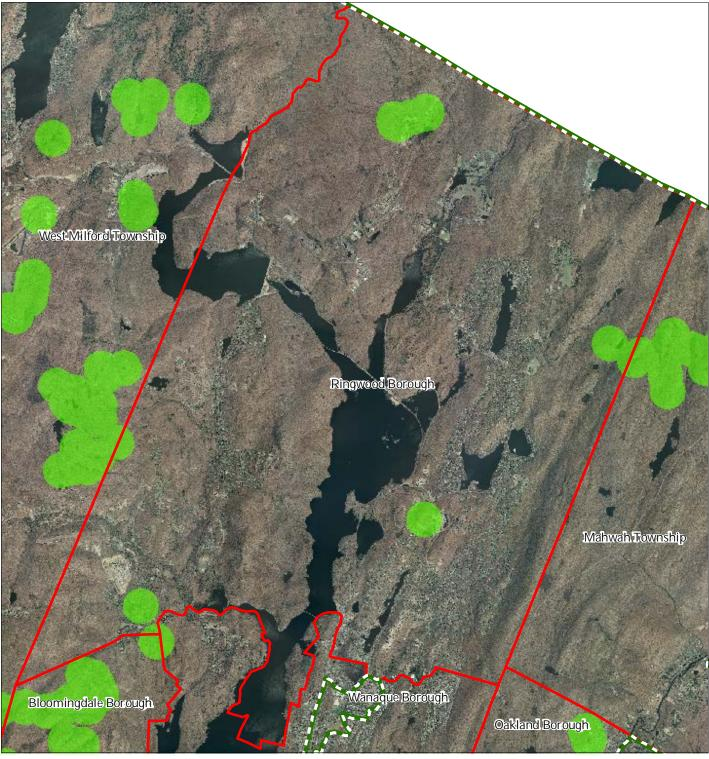


Significant Natural Areas Preservation Area Municipal Boundaries





Exhibit O: Vernal Pools

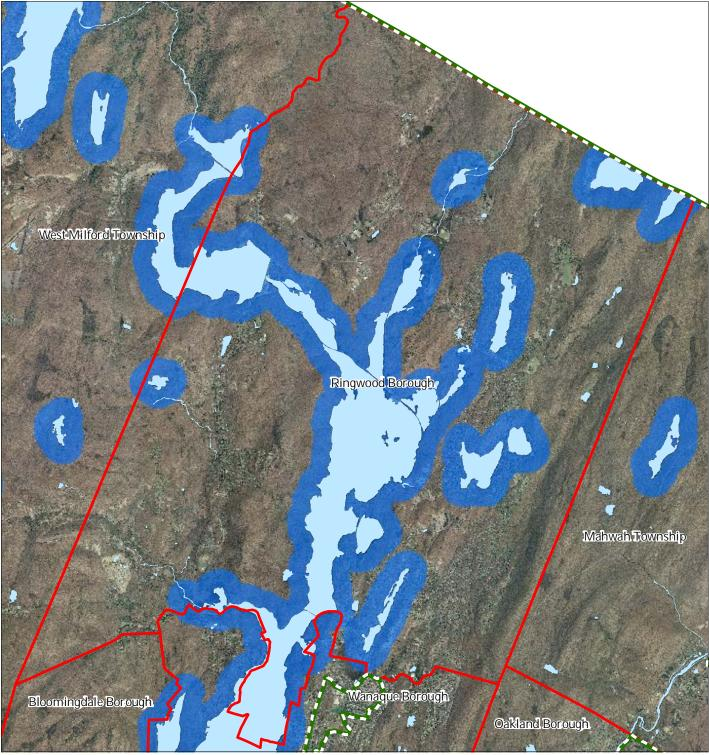


Vernal Pools + 1000ft Buffer Preservation Area Municipal Boundaries





Exhibit Q: Lake Management Area

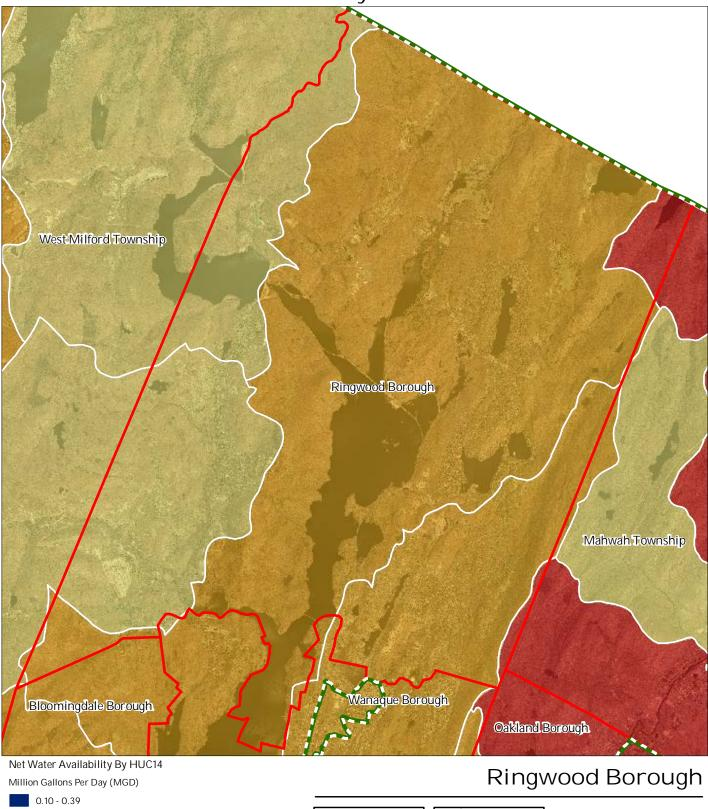


Lakes & Ponds Lake Management Areas Preservation Area Municipal Boundaries





Exhibit R: Net Water Availability



0.10 - 0.39 0.05 - 0.09 0.00 - 0.04 -0.09 - 0.00 -0.99 - -0.10 -7.10 - -1.00

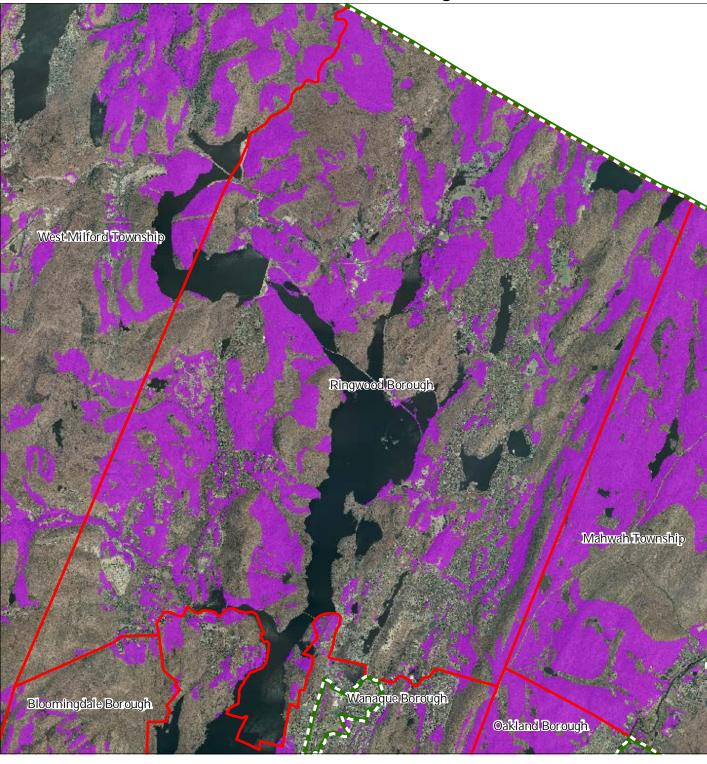








Exhibit S: Prime Ground Water Recharge Areas

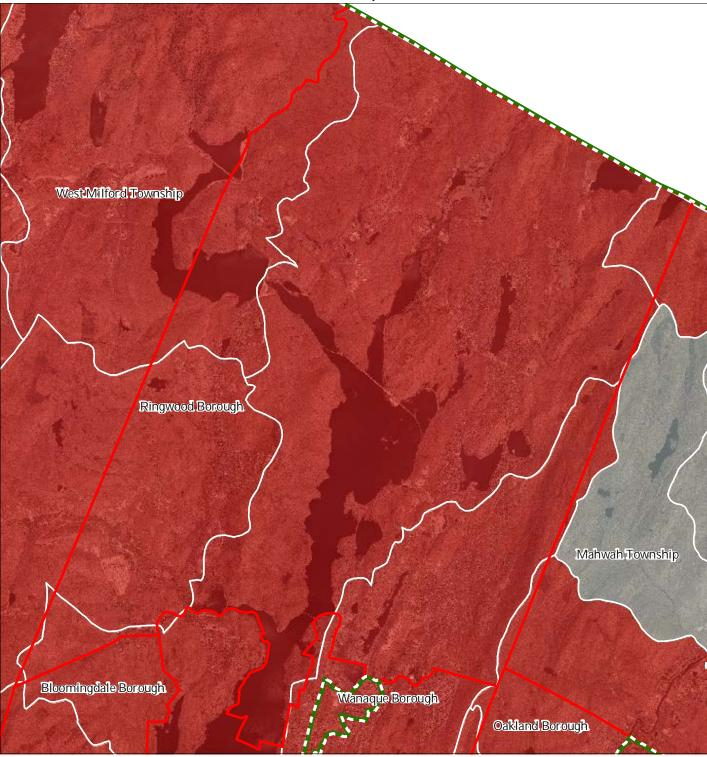


Prime Groundwater Recharge Areas Preservation Area Municipal Boundaries





Exhibit T: HUC 14s on NJDEP Impaired Waters List

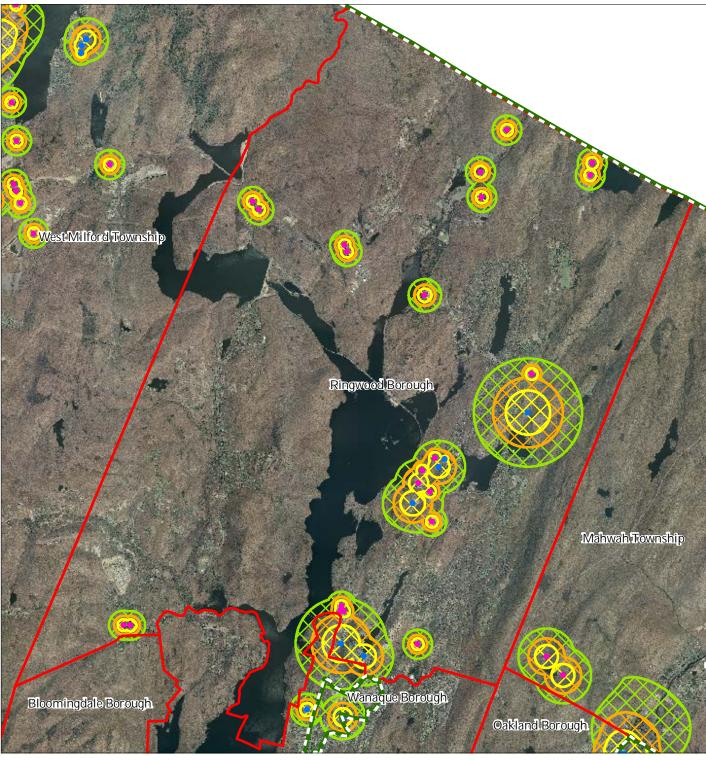


Impaired Waters Overall Assessment by HUC14 Subwatershed

Non Impacted Insufficient Data Available Moderate Water Quality Impaired Preservation Area Municipal Boundaries



Exhibit U: Wellhead Protection Areas



- Public Community Wells
- Public Non-Community Wells

Wellhead Protection Areas

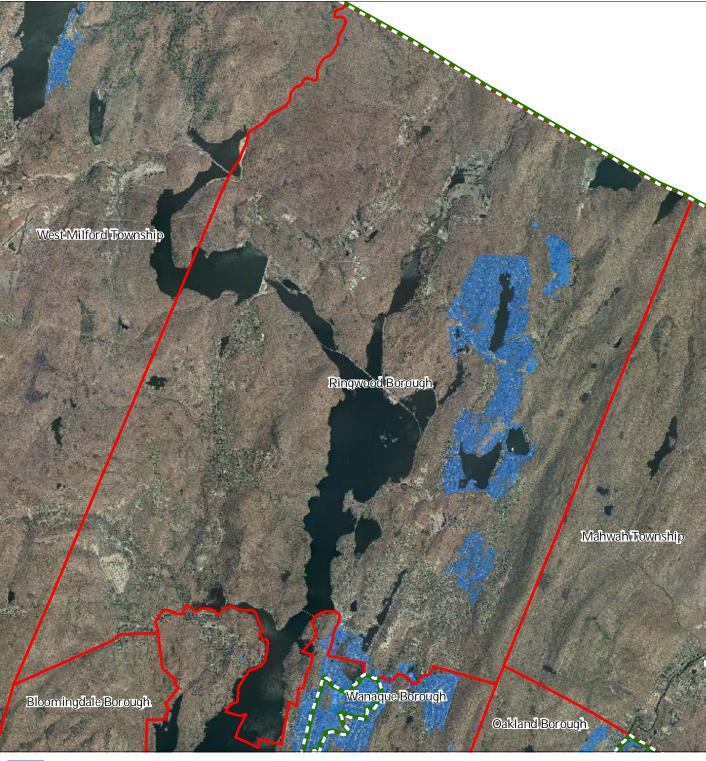
2-Year Tier 5-Year Tier X 12-Year Tier Pre

Preservation Area Municipal Boundaries





Exhibit V: Public Community Water Systems

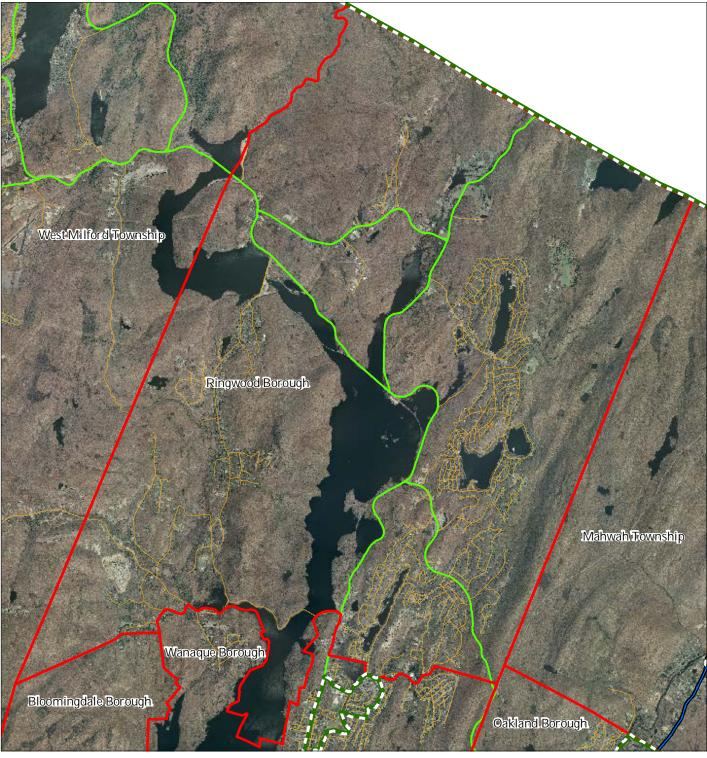


Public Community Water Systems Preservation Area Municipal Boundaries





Exhibit Y: Highlands Roadway Network



Roadway Network

- Interstate Highways
- U.S. Routes
- State Routes
- County Routes
 - Local Routes

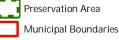








Exhibit Z: Highlands Transit Network

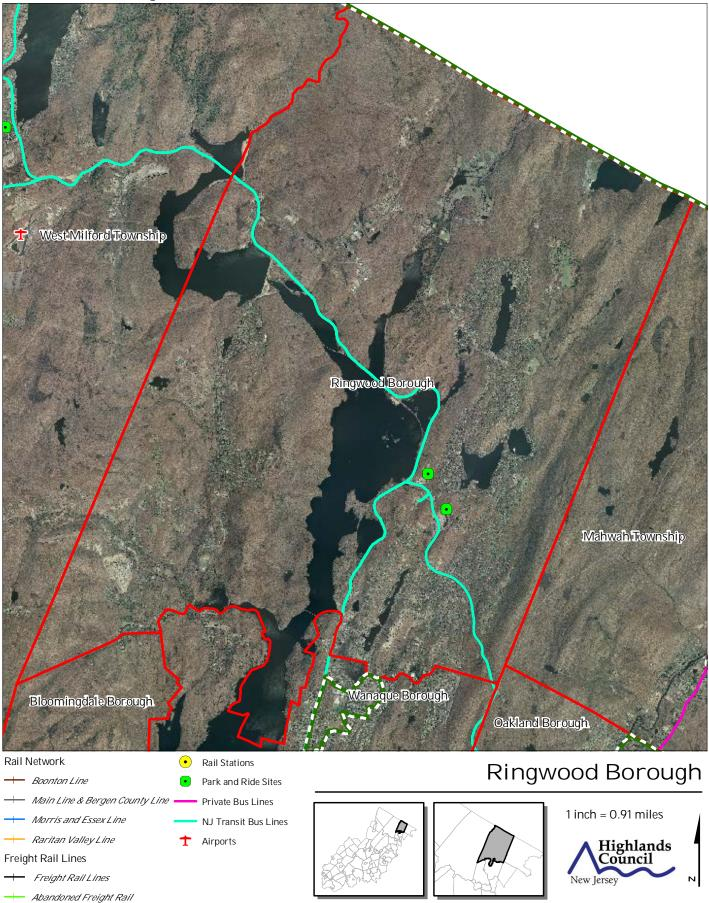
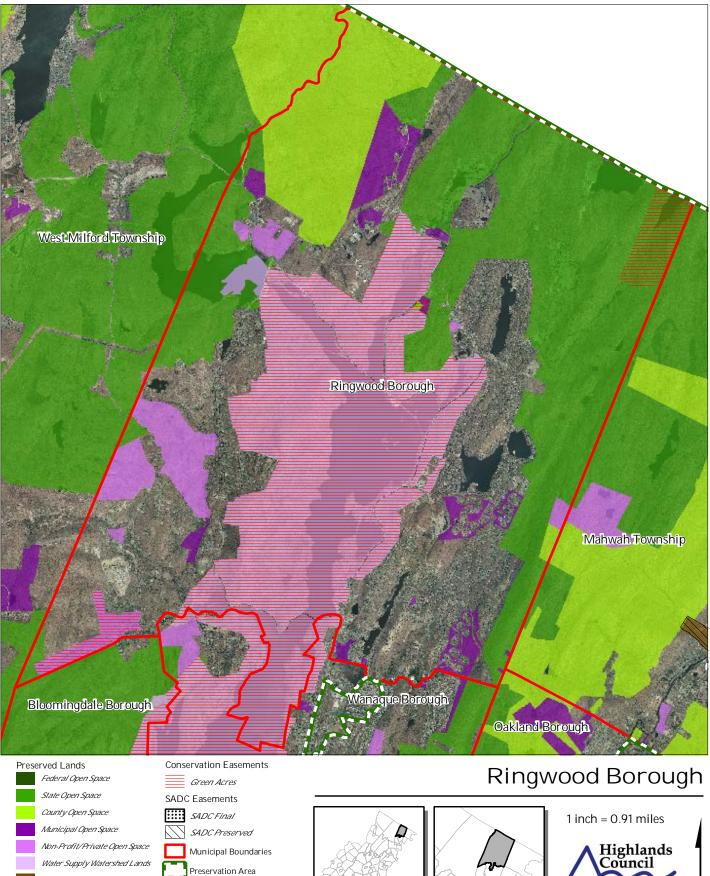


Exhibit AA: Preserved Lands

Preserved Farmland

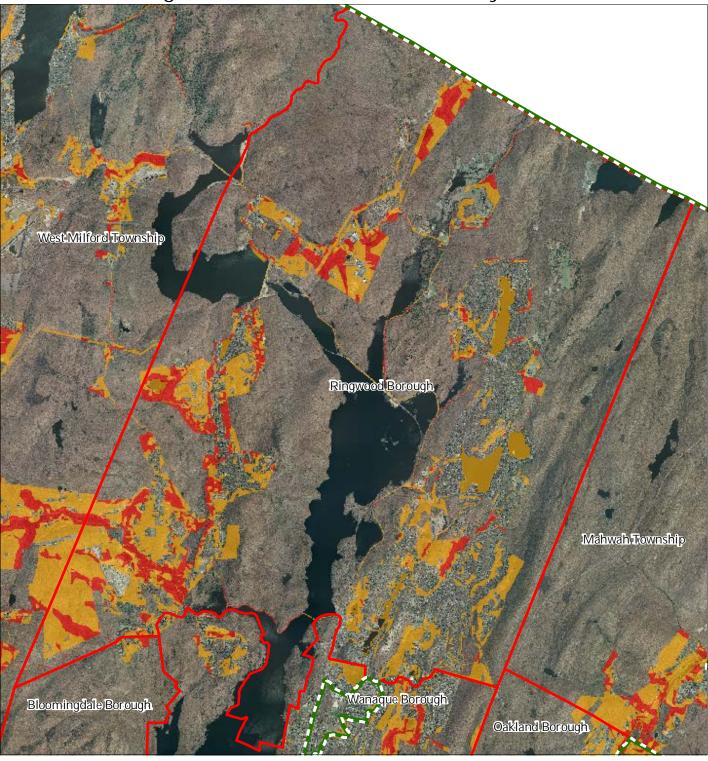
Highlands Transfer of Development Lands



08/2011

New Jersey

Exhibit BB: Highlands Conservation Priority Areas



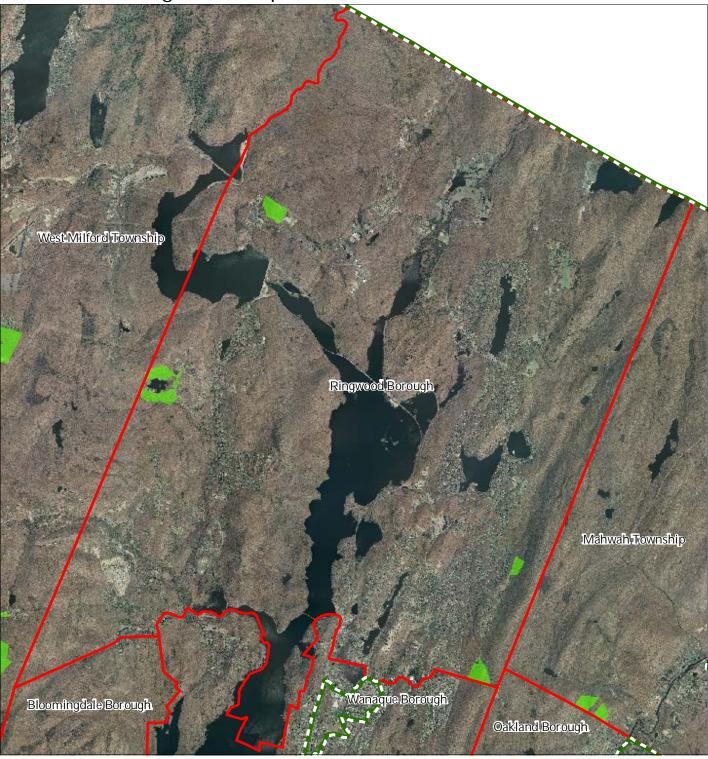
Conservation Prioirity Area

*Moderate High*Preservation Area
Municipal Boundaries





Exhibit CC: Highlands Special Environmental Zone



Special Envrionmental Zones Preservation Area Municipal Boundaries





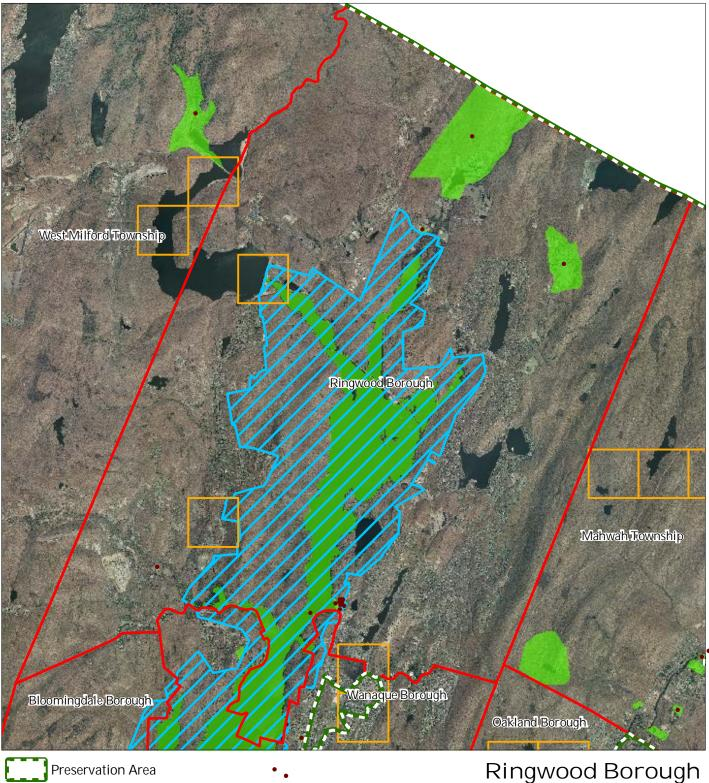


Exhibit HH: Historic, Cultural, and Archaeological Resources Inventory

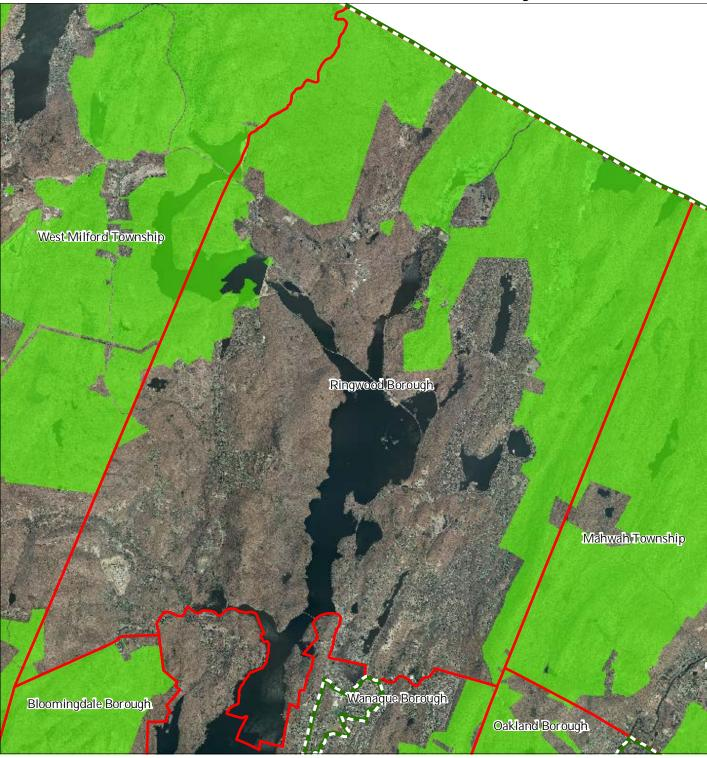
Municipal Boundaries Archaeological Grids (1 sqmi) NJ Historic Districts Historic Property Points Historic Property Polygons

1 inch = 0.91 r





Exhibit II: Baseline Scenic Resources Inventory



Scenic Resources Municipal Boundaries Preservation Area





91 \]V]h>>> SDRP Planning Areas

