Exhibit A: Township Highlands Preservation Area

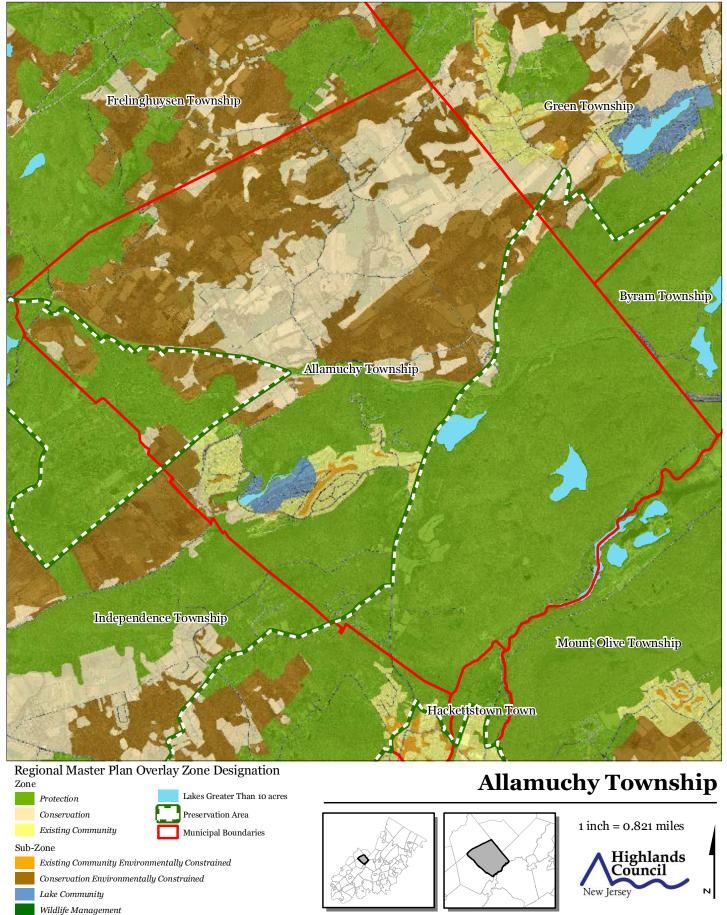


Exhibit B: Township Existing Land Use Inventory

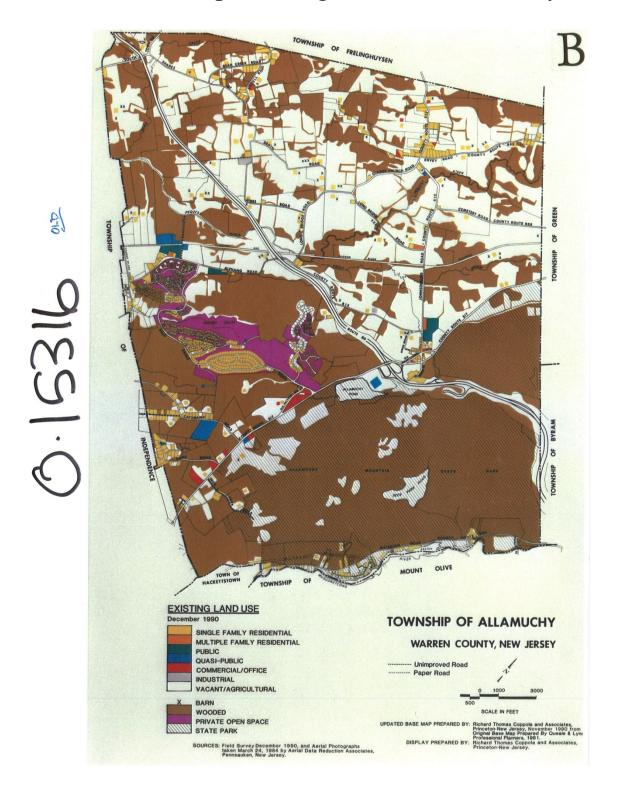
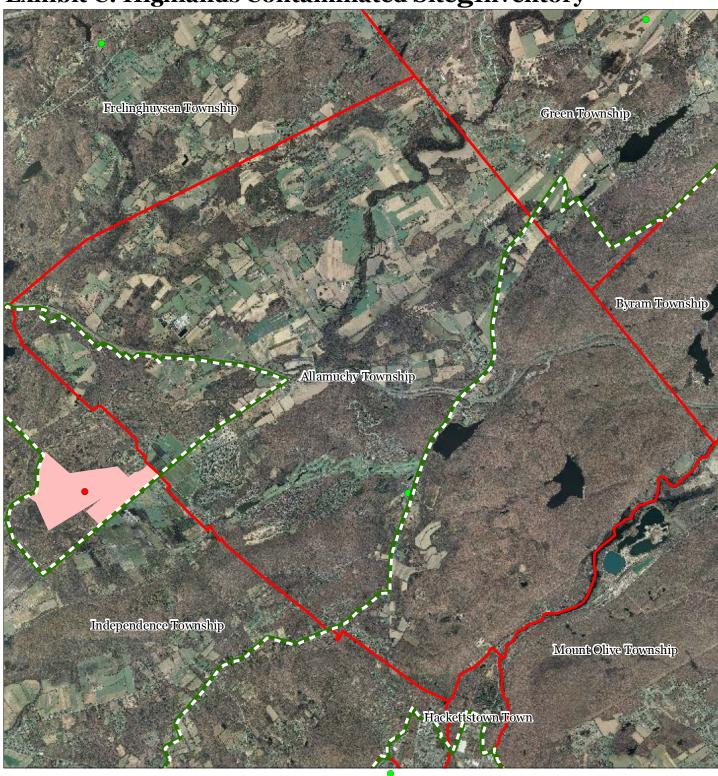


Exhibit C: Highlands Contaminated SitegInventory



Highlands Contaminated Site Inventory

Tier 1 Sites

Tier 1 Sites (Polygons)

Tier 2 Sites

Preservation Area

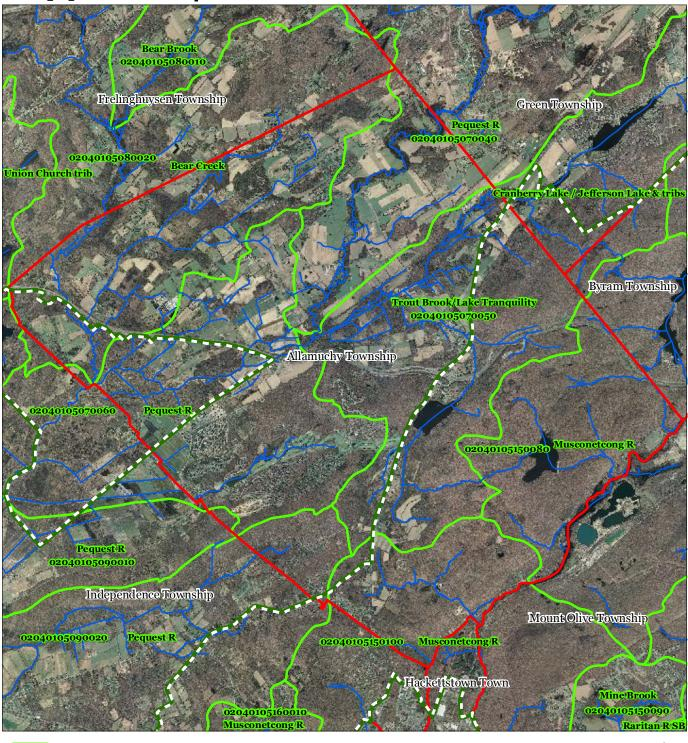
Municipal Boundaries

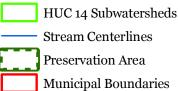






9l \ JV]h8: HUC 14 Subwatershed Boundaries







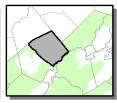
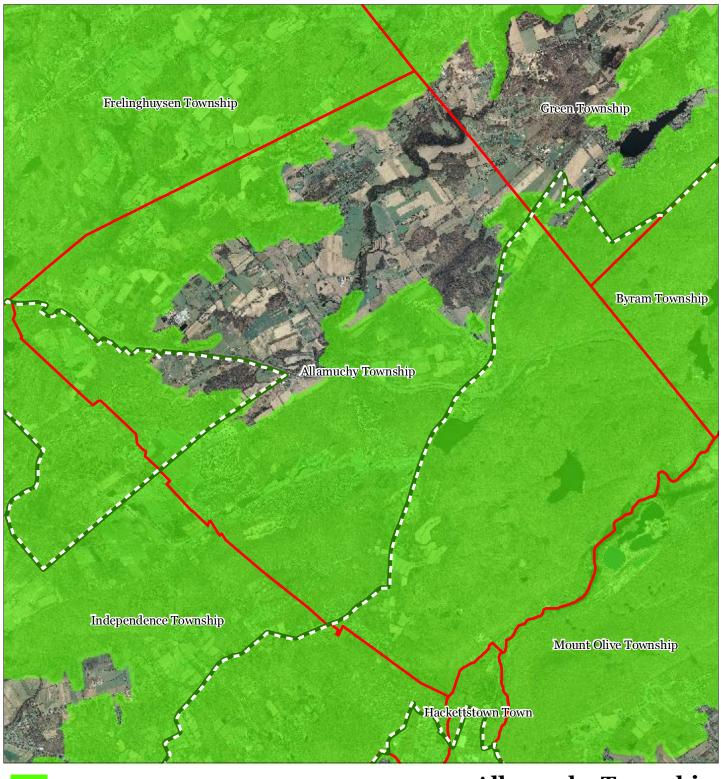


Exhibit E: Forest Resource Area



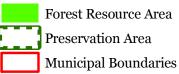






Exhibit F: Total Forest Area



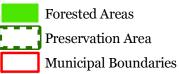
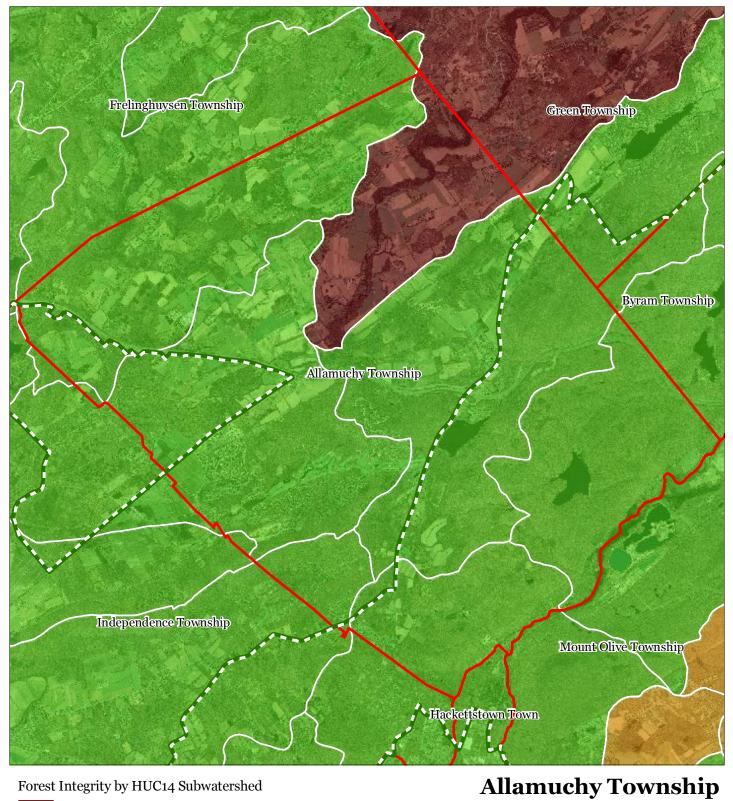






Exhibit G: Forest Subwatersheds



Low Moderate High Preservation Area

Municipal Boundaries







Exhibit H: Highlands Open Waters

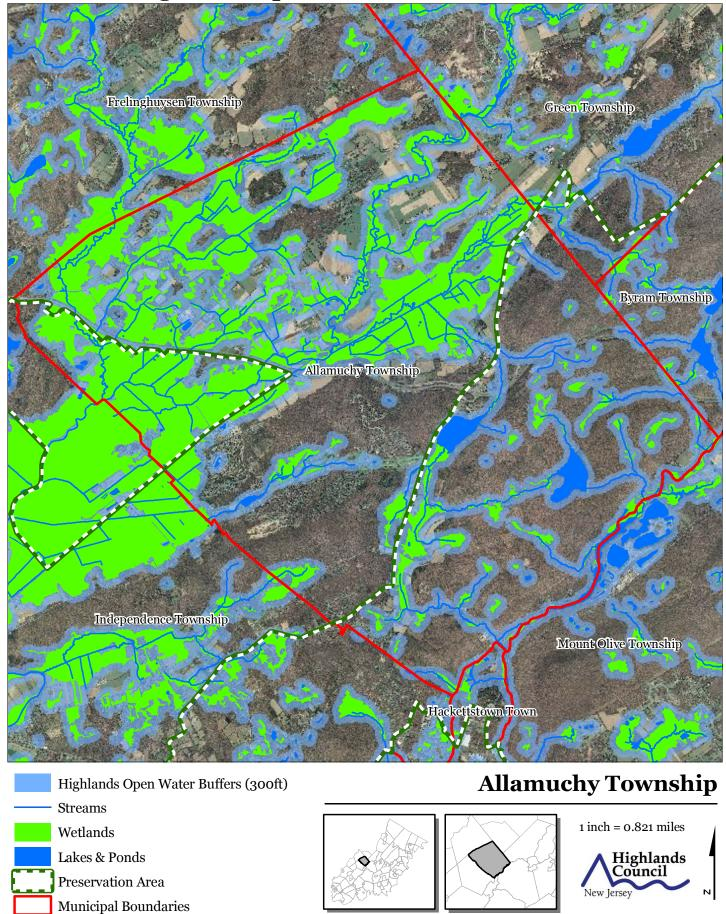
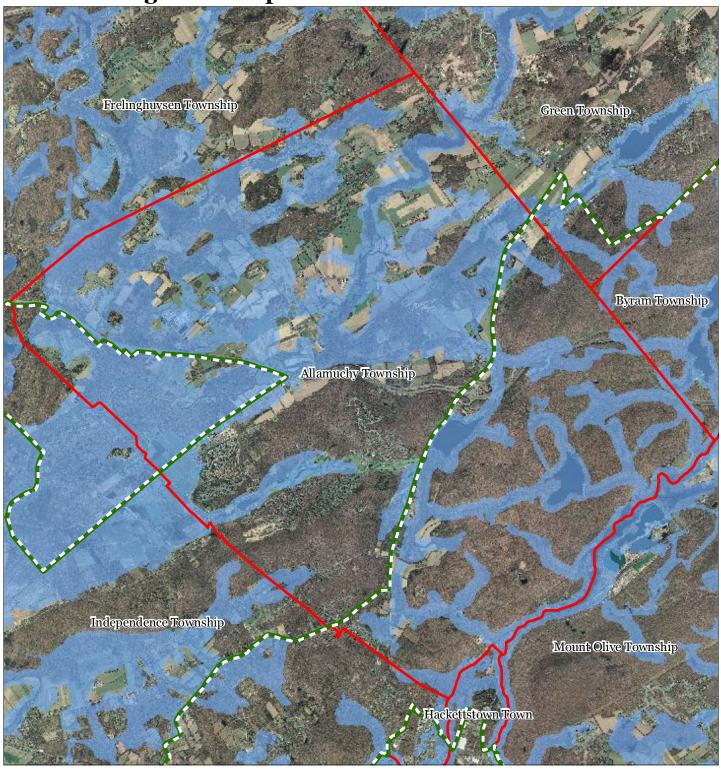


Exhibit I: Highlands Riparian Areas



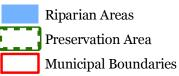
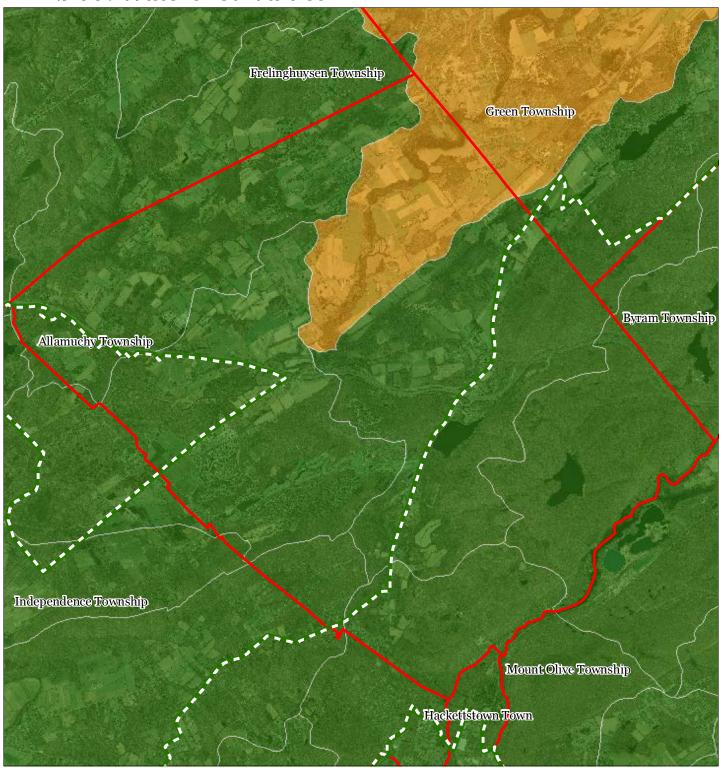






Exhibit J: Watershed Values



Watershed Values by HUC14 Subwatershed

Low

Moderate

High

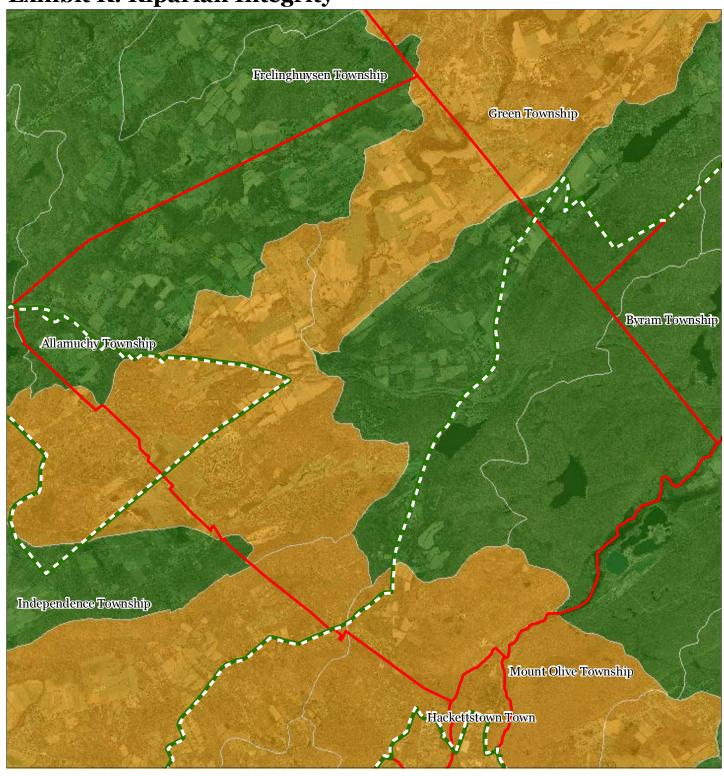
Preservation Area

Municipal Boundaries





Exhibit K: Riparian Integrity



Riparian Integrity by HUC14 Subwatershed







Exhibit L: Steep Slope Protection Areas

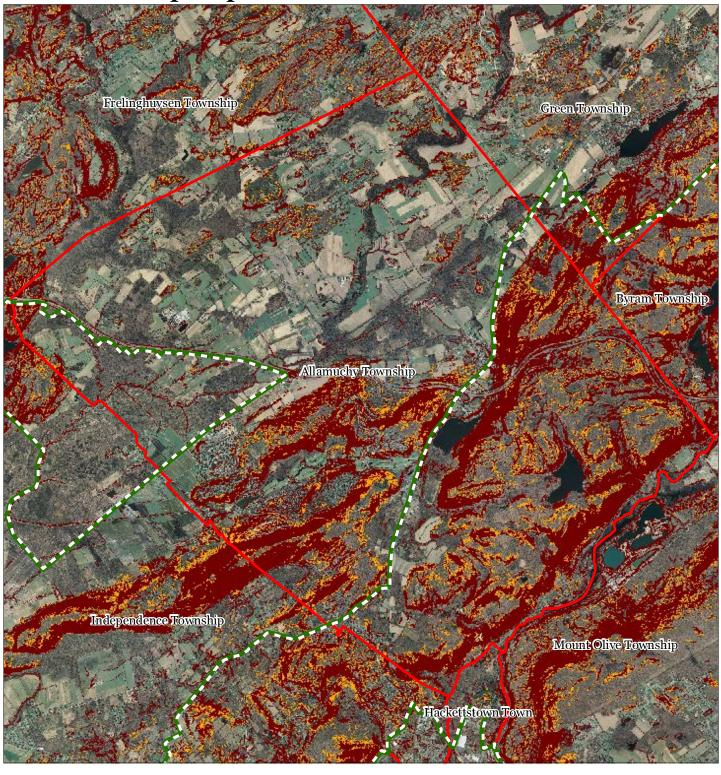


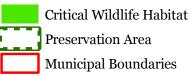






Exhibit M: Critical Wildlife Habitat







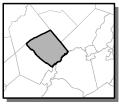
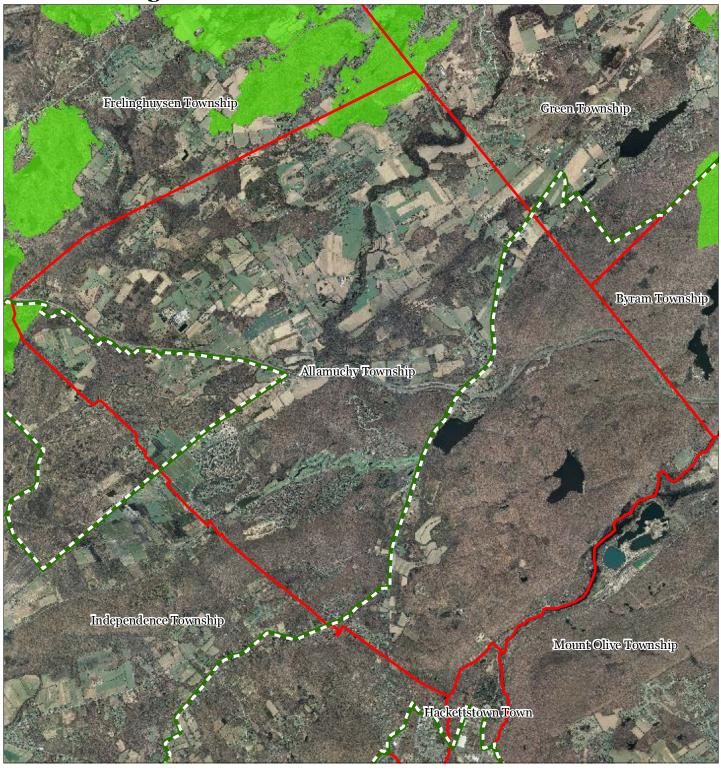




Exhibit N: Significant Natural Areas



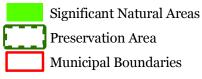
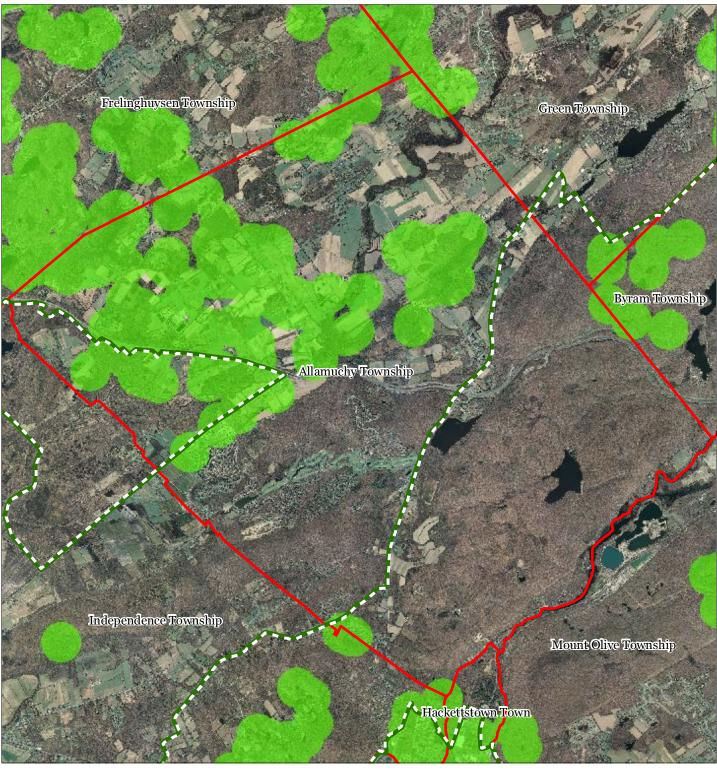






Exhibit O: Vernal Pools



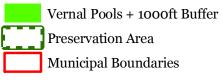
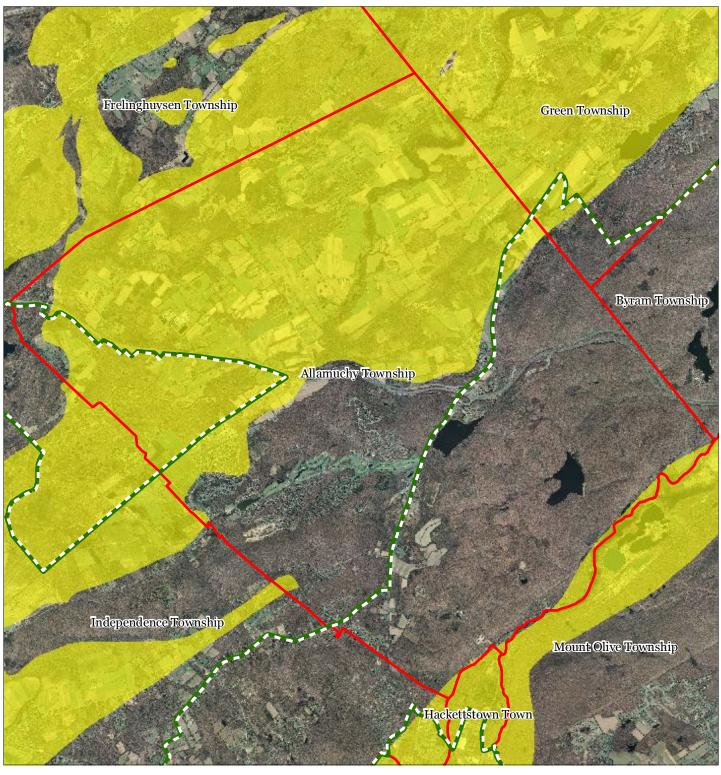






Exhibit P: Carbonate Rock Areas



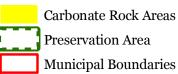






Exhibit Q: Lake Management Area

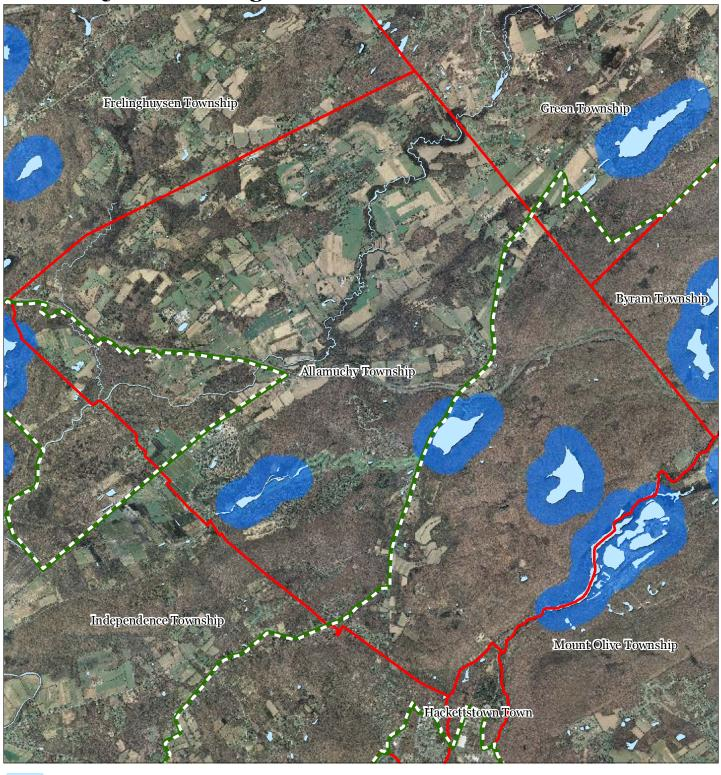








Exhibit R: Net Water Availability

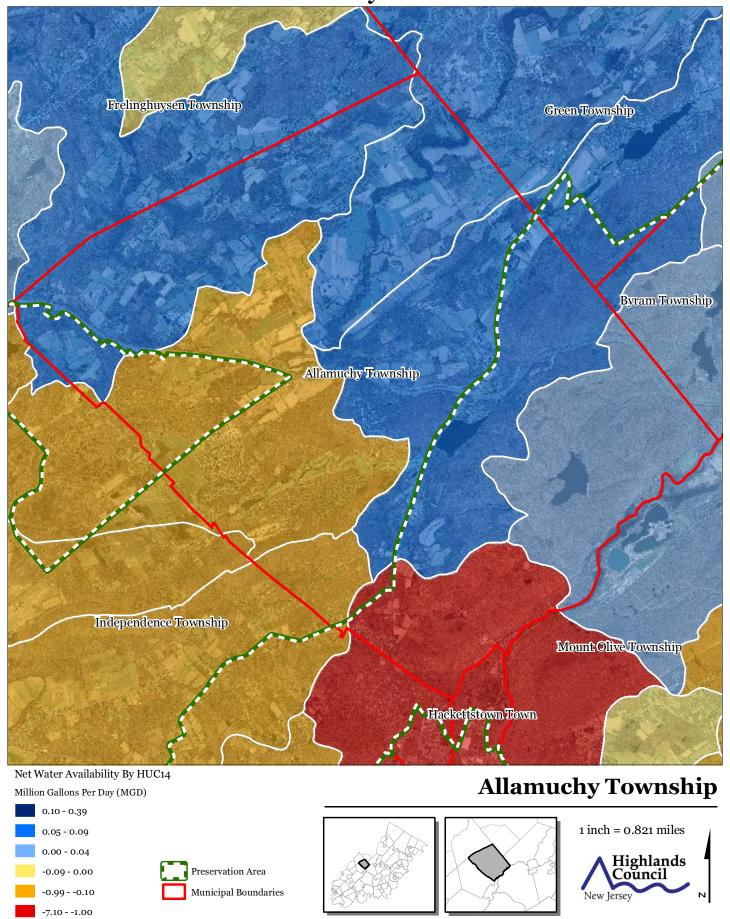
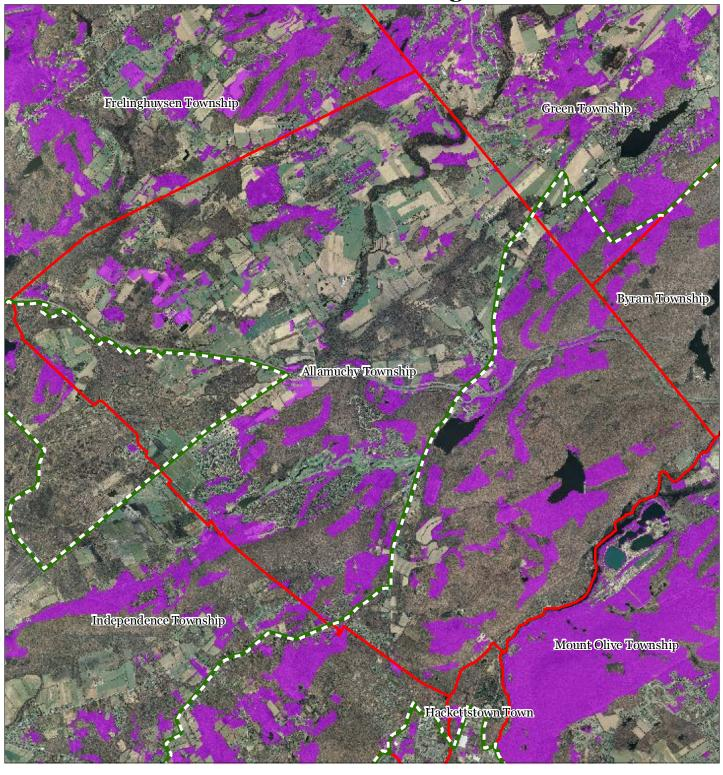


Exhibit S: Prime Ground Water Recharge Areas



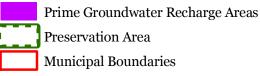
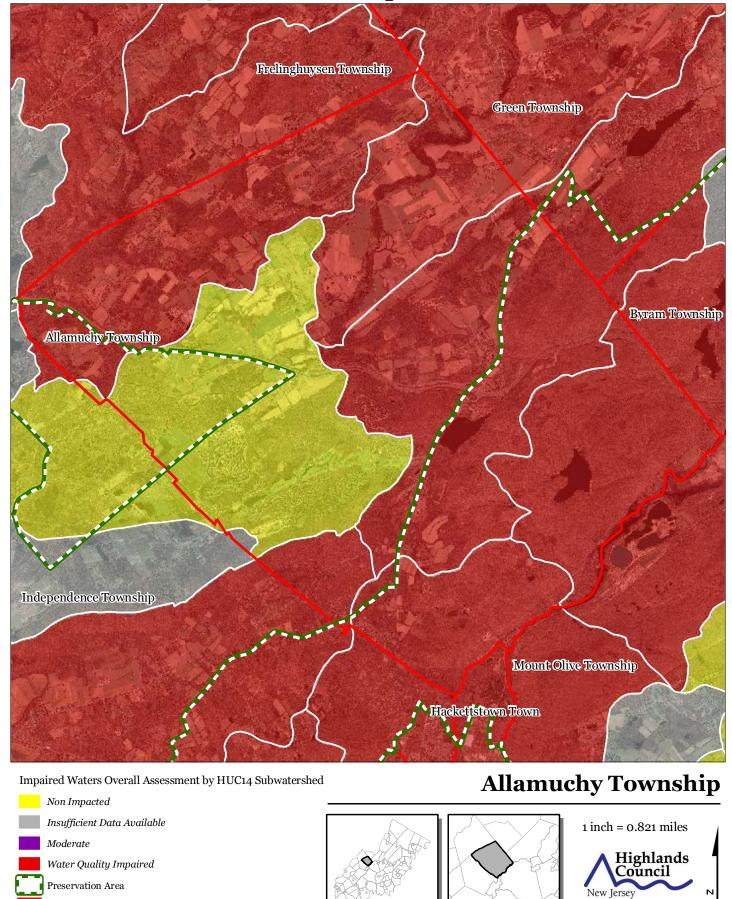




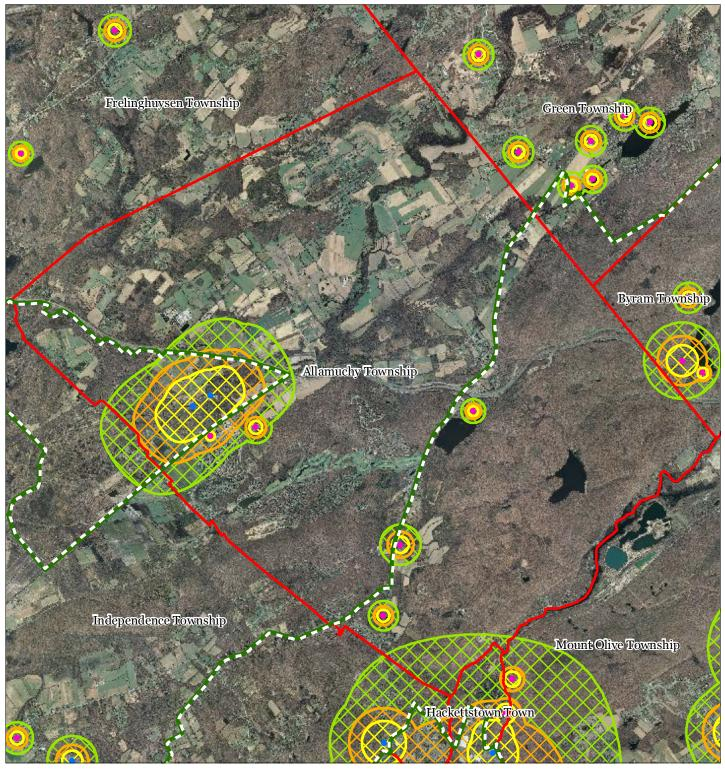


Exhibit T: HUC 14s on NJDEP Impaired Waters List



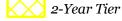
Municipal Boundaries

Exhibit U: Wellhead Protection Areas



- Public Community Wells
- Public Non-Community Wells

Wellhead Protection Areas



5-Year Tier

12-Year Tier

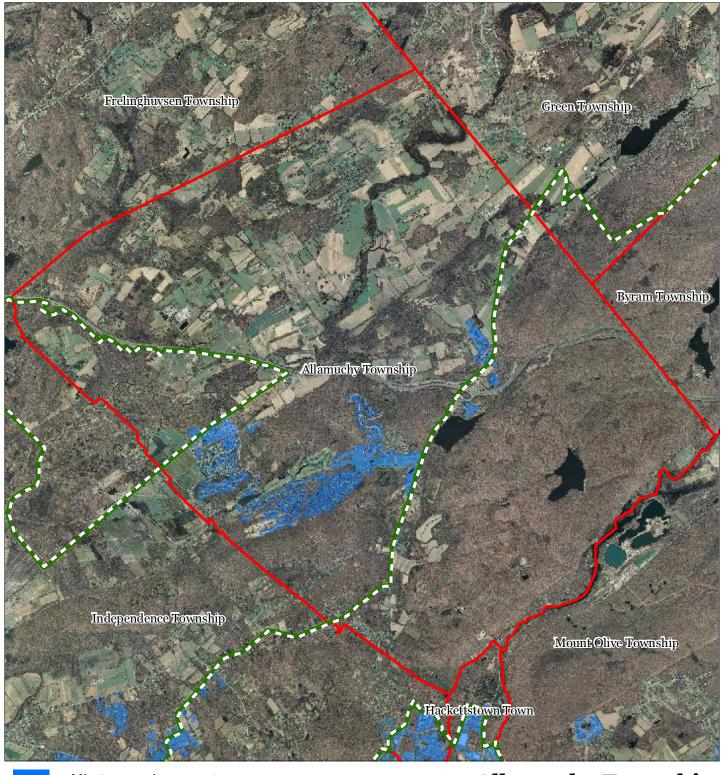


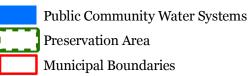






Exhibit V: Public Community Water Systems





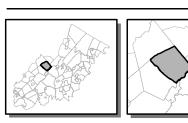
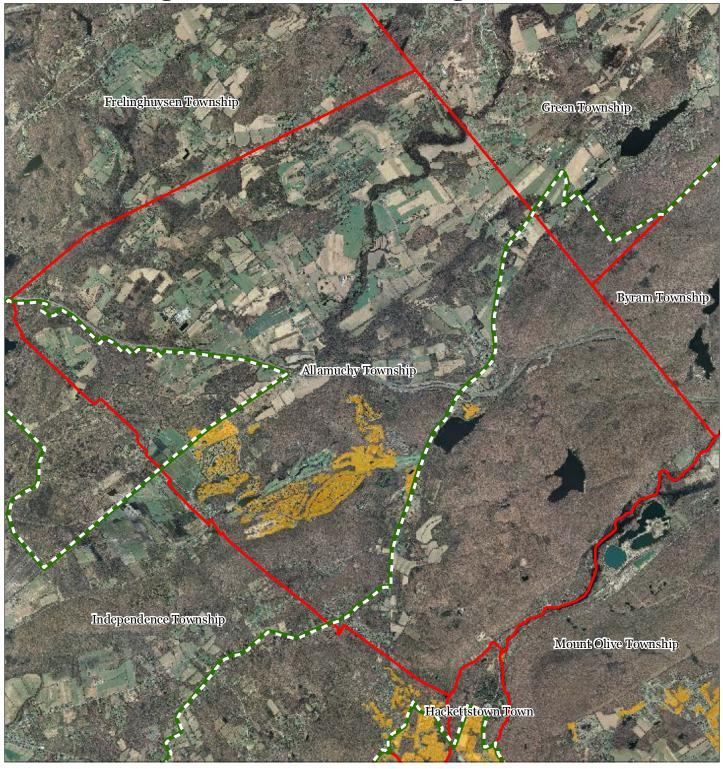




Exhibit W: Highlands Domestic Sewerage Facilities



Highlands Domestic Sewerage Facilities

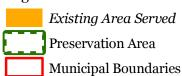
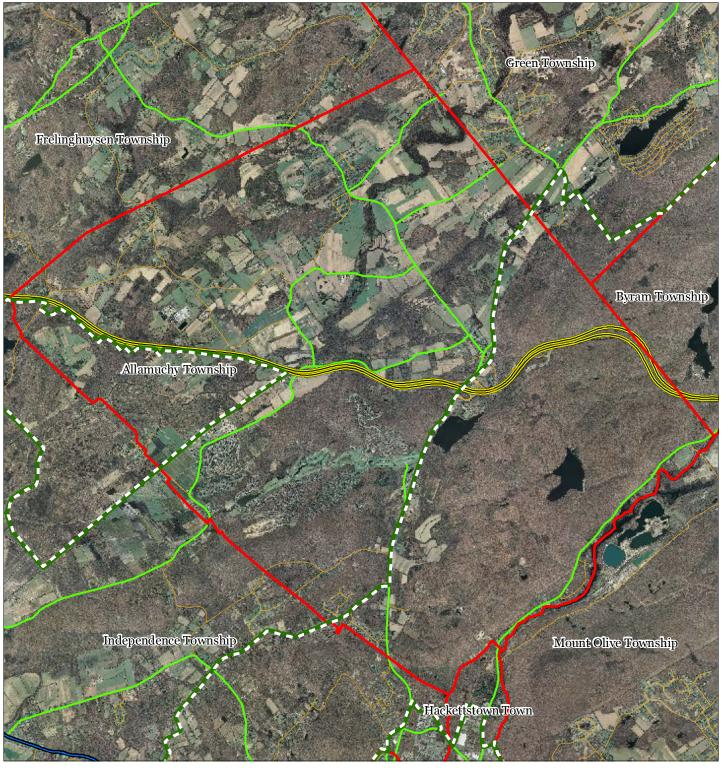






Exhibit Y: Highlands Roadway Network






—— Interstate Highways

U.S. Routes

State Routes

---- County Routes

Local Routes





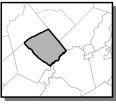




Exhibit Z: Highlands Transit Network

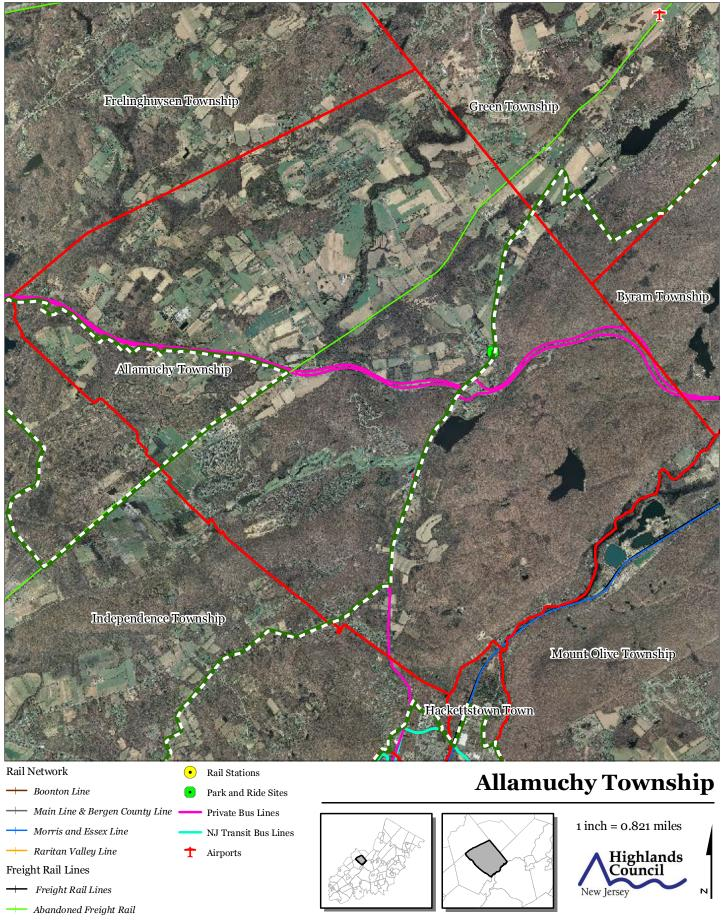


Exhibit AA: Preserved Lands

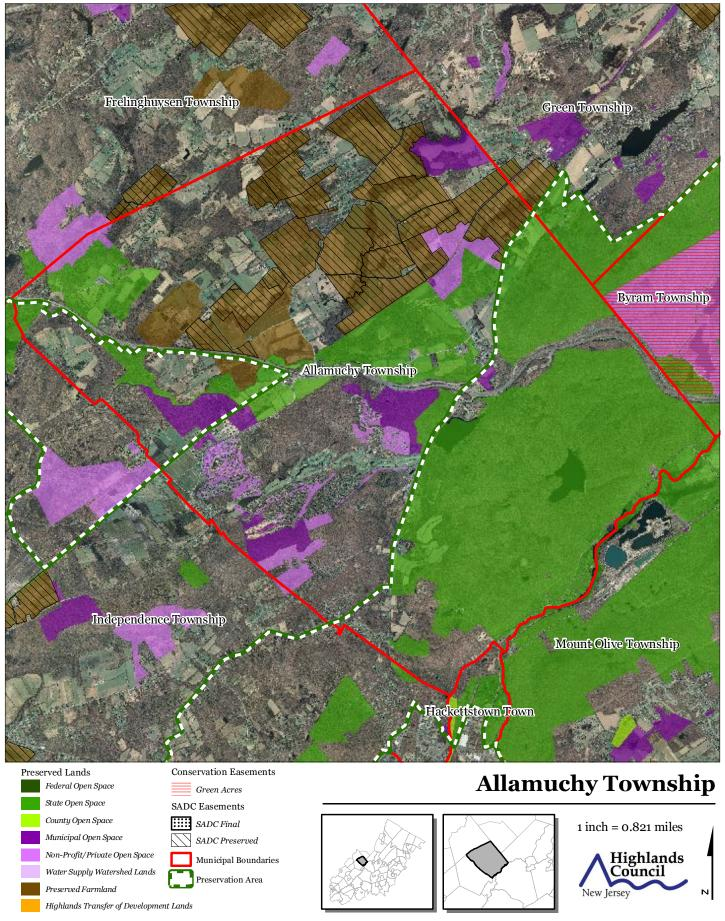


Exhibit BB: Highlands Conservation Priority Areas

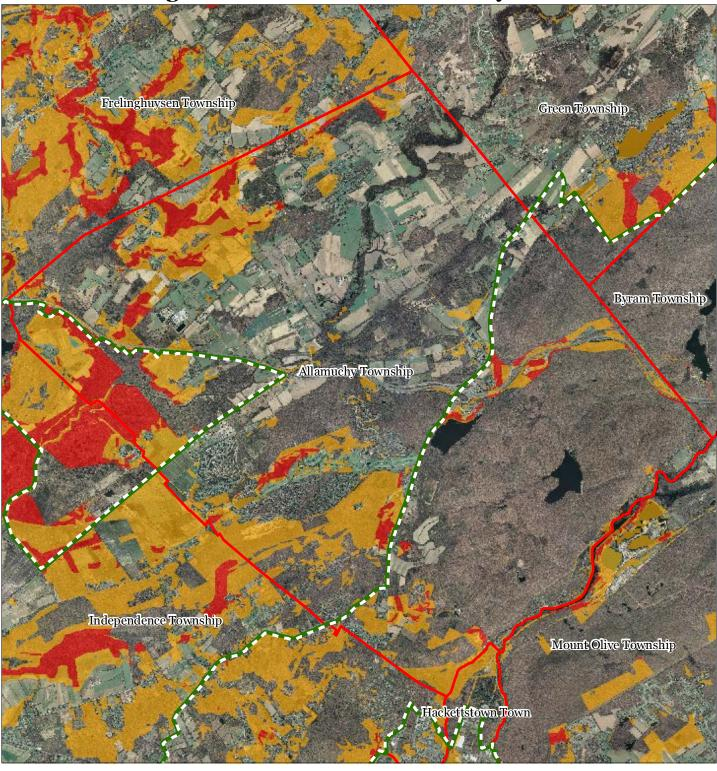








Exhibit DD: Preserved Farms, SADC Easements, All Agricultural Uses

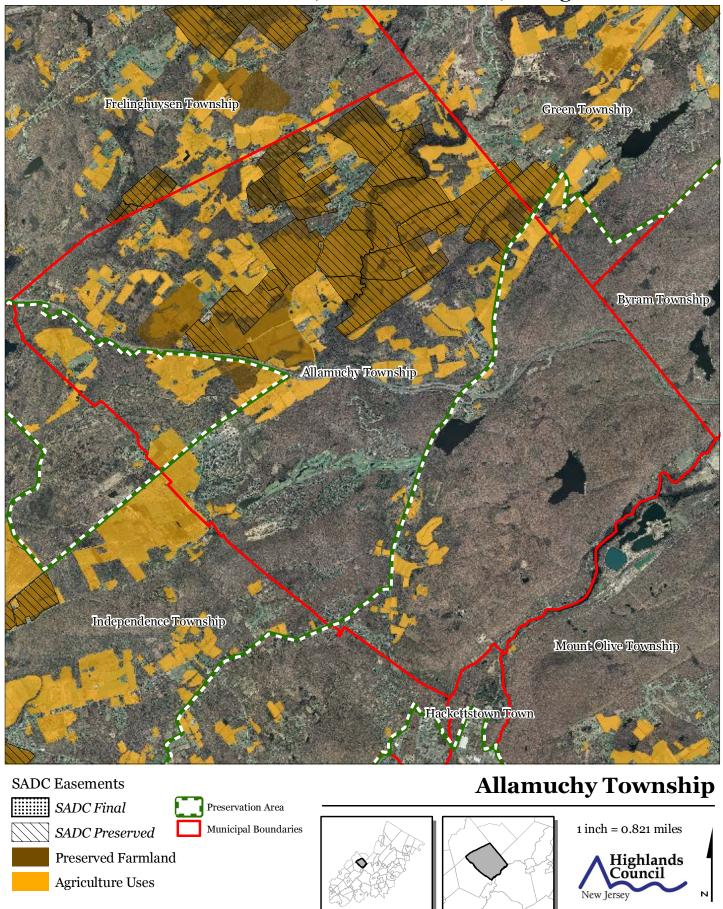
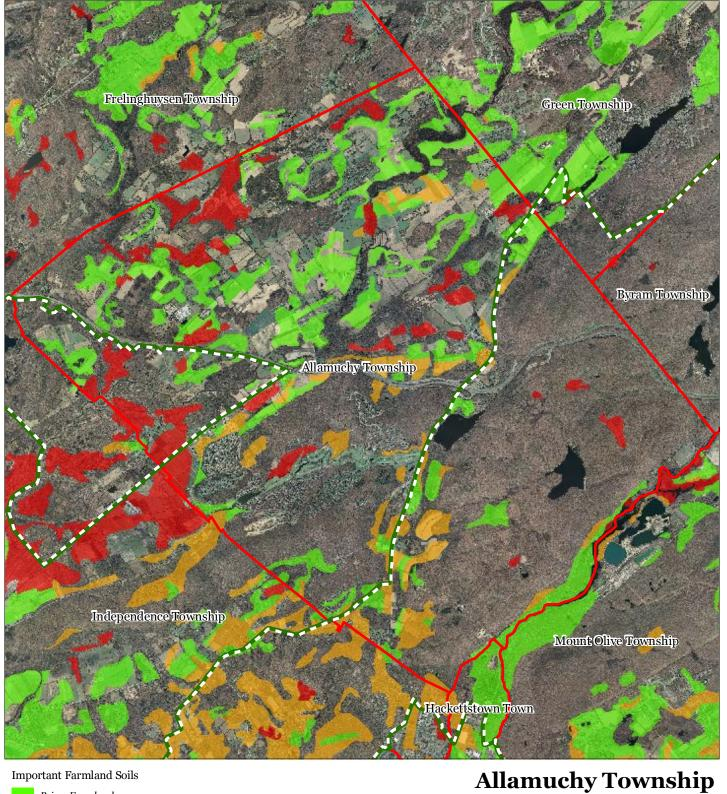


Exhibit EE: Important Farmland Soils

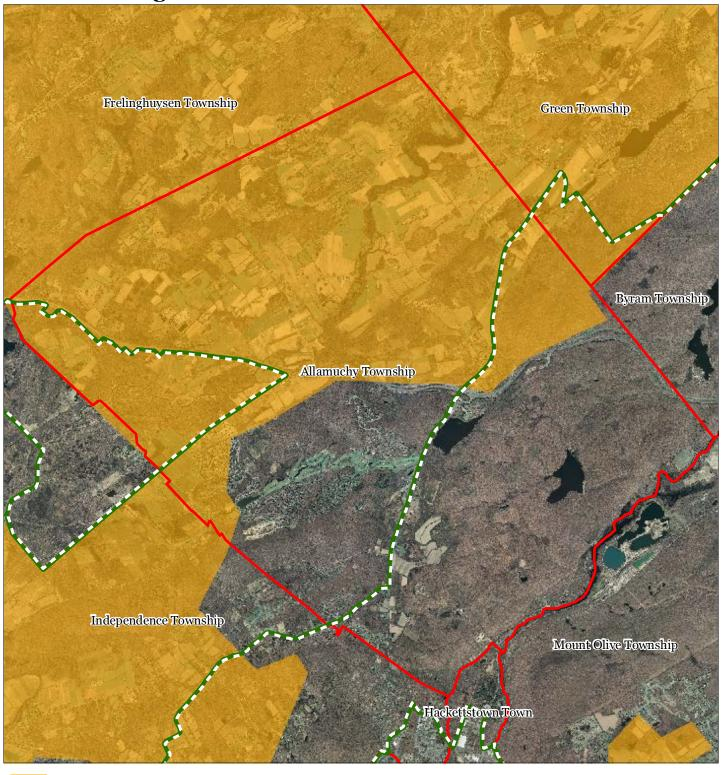


Prime Farmland $Farmland\ of\ Local\ Importance$ $Farmland\ of\ Statewide\ Importance$ Farmland of Unique Importance Preservation Area Municipal Boundaries





Exhibit FF: Agricultural Resource Area



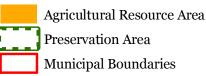
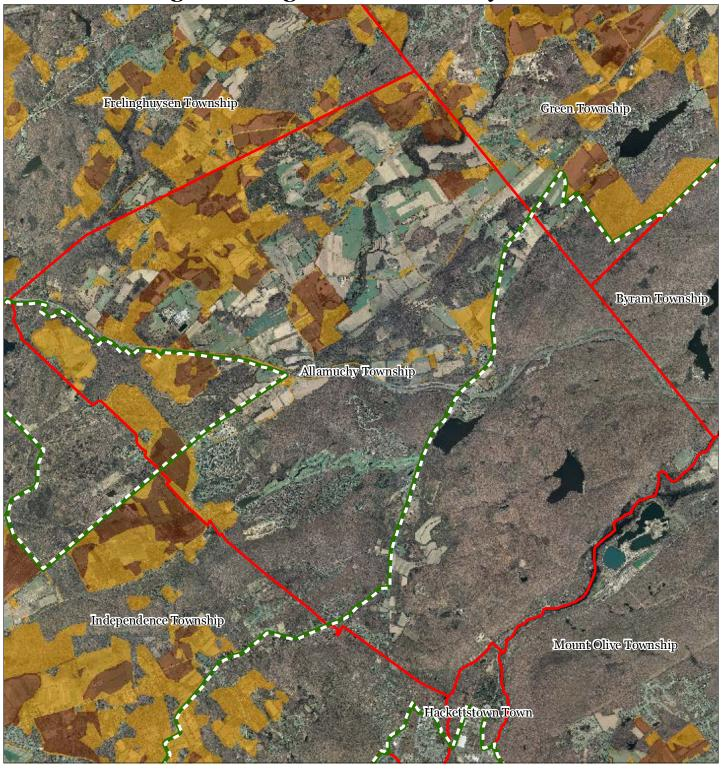






Exhibit GG: Highlands Agricultural Priority Area



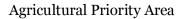








Exhibit HH: Historic, Cultural, and Archaeological Resources Inventory

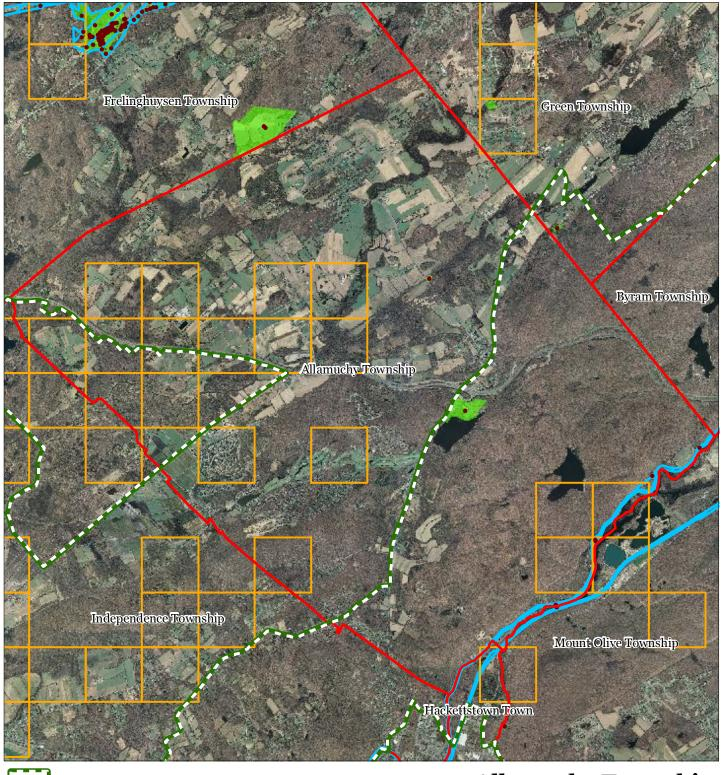
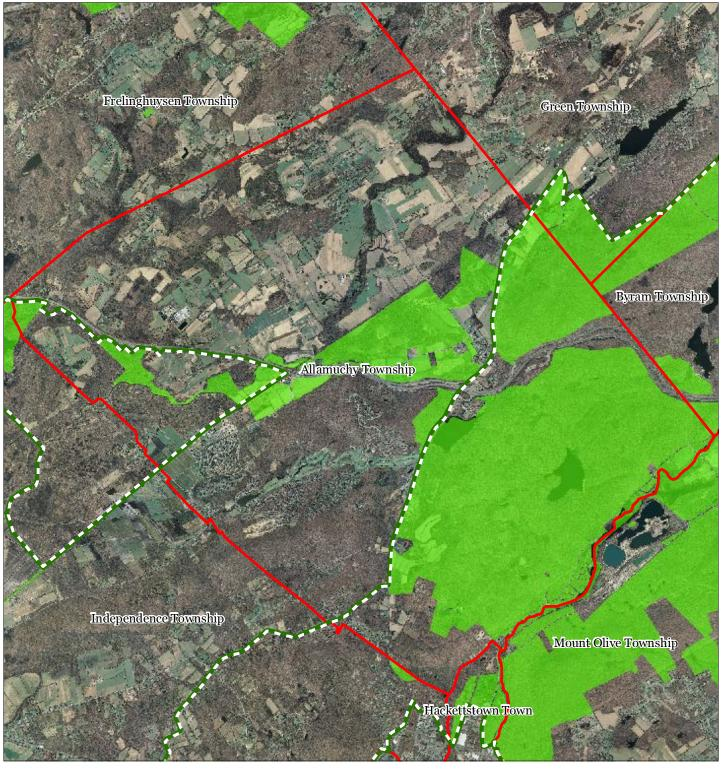


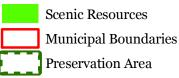






Exhibit II: Baseline Scenic Resources Inventory









State Planning Areas & Designated Centers

