Burlington County Route 130/Delaware River Corridor Riverside



Plan Endorsement Recommendation



State Planning Commission (SPC)



By Meghan Wren, AICP, CFM

NJ Office of Planning Advocacy

August 3, 2022



With HUGE thanks to the Burlington County Bridge Commission

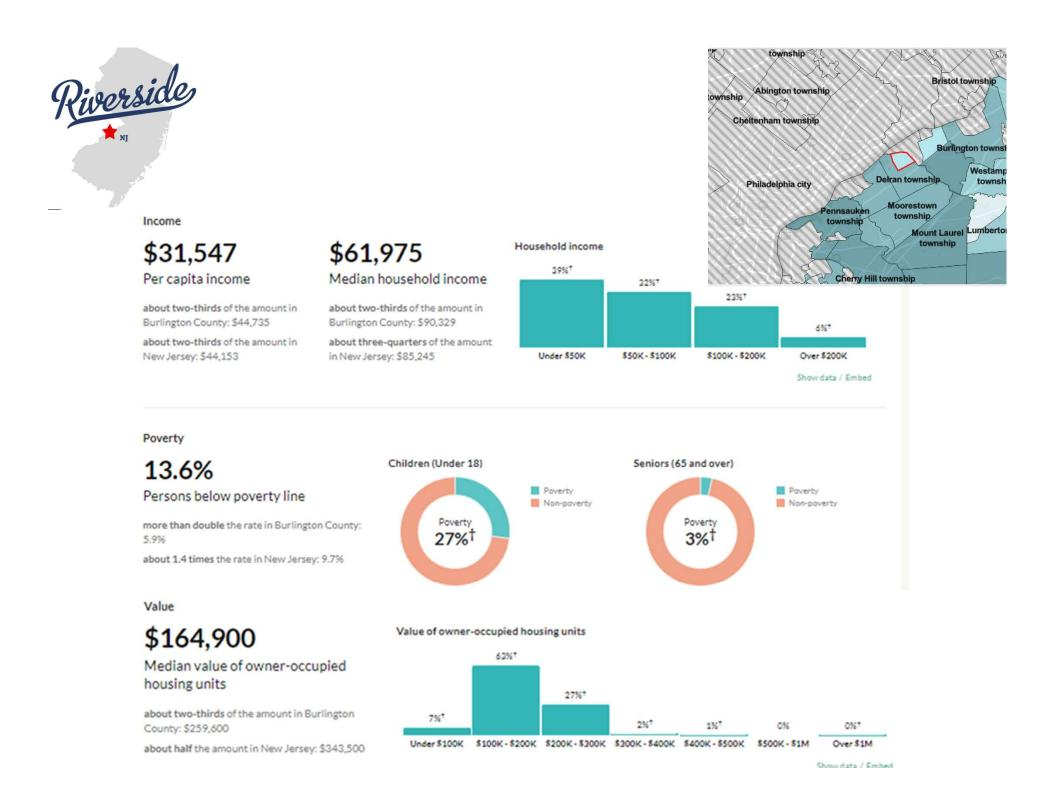
Riverside Township Fast Facts

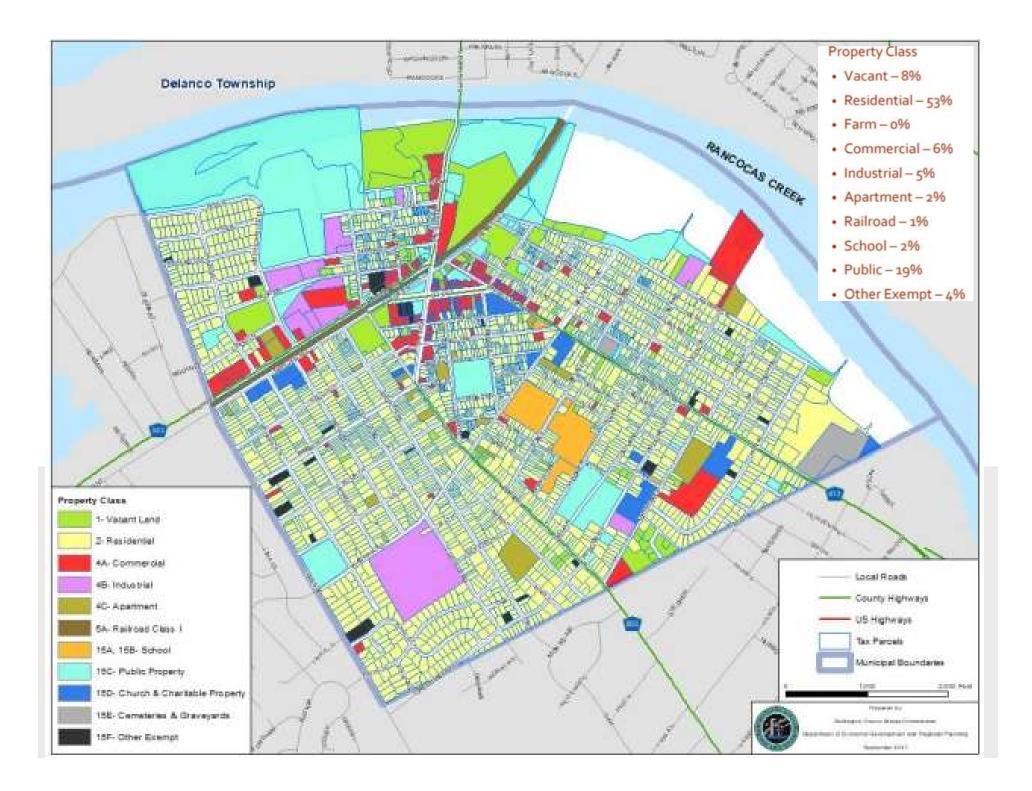


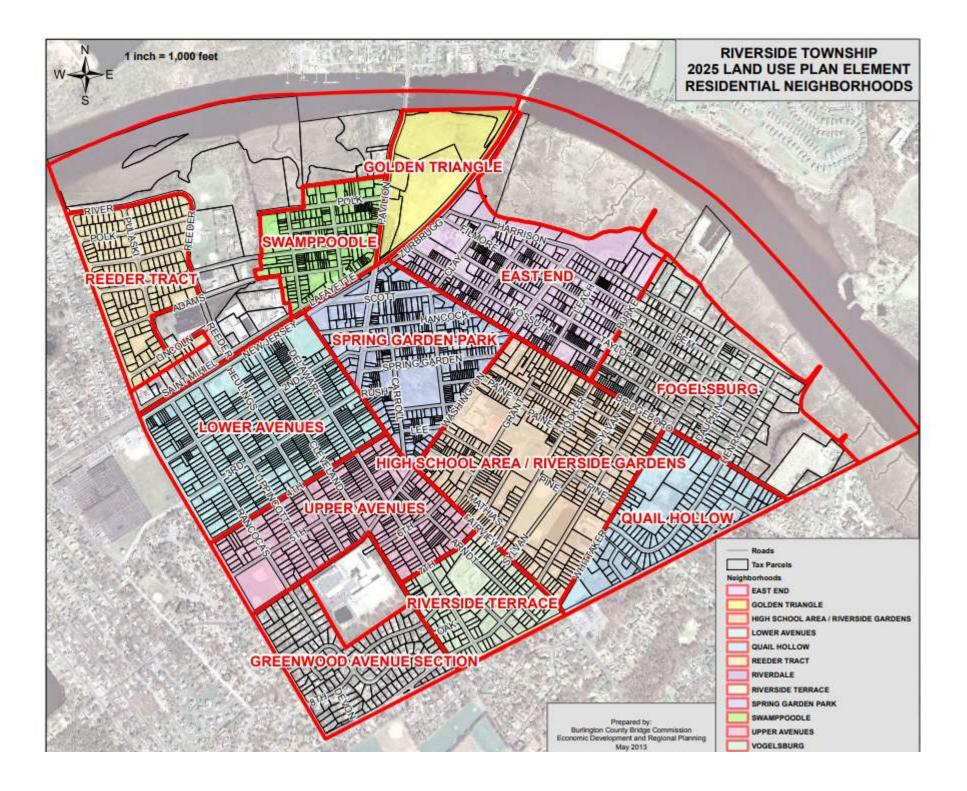
- Population peaked in 1970, after a sharp decrease, it has now plateaued
- 61% White, 7% Black, 18% Hispanic
- Median Age (39) YOUNGER than County
- Median Income LOWER than County
- Poverty Level HIGHER than County
- Unemployment HIGHER than County
- Household Size HIGHER than County
- Management, Business, Office, Sales

	2010 Census	2020 Census	Change
Population	8,079	8,003	-76
Households	2,959	2,910	-49
Household Size	2.73	2.75	+0.02
Residential Units	3,147	3,156	+9
Vacancy Rates	6.0%	7.8%	+1.8%
Population Projection f	or 2050 +495 resident	'S	
Employment Projection	ns for <u>2050 +</u> 174 jobs.		

Riverside Population Trends







Race and Hispanic Origin	
White alone, percent	▲ 76.1%
Black or African American alone, percent (a)	▲ 7.8%
American Indian and Alaska Native alone, percent (a)	▲ 0.4%
Asian alone, percent (a)	▲ 2.5%
Native Hawaiian and Other Pacific Islander alone, percent (a)	▲ 0.0%
Two or More Races, percent	▲ 3.3%
Hispanic or Latino, percent (b)	▲ 18.5%
White alone, not Hispanic or Latino, percent	▲ 69.5%
Population Characteristics	
O Veterans, 2016-2020	267
Foreign born persons, percent, 2016-2020	17.5%

Table 1 – Redevelopment Projects as of 2022

Project	Location	Use	Proposed Units
Watchcase	Golden Triangle Redevelopment Area	Residential	64
Camelot	Golden Triangle Redevelopment Area	Residential	170
Root Property	Golden Triangle Redevelopment Area	Golden Triangle Passive Recreation	
Zurbrugg	Golden Triangle Redevelopment Area	Golden Triangle Mixed Use/	
The Mill at Riverside	Taubel's Mill Redevelopment Area	Residential	190

Source: Riverside Township

Redevelopment Opportunities

- Golden Triangle
- Zurbrugg
- Taubel's Mill
- Seagull Lighting
- Riverdel Swim Club



Circulation/Transportation Options

- NJTRANSIT RiverLine
- NJ TRANSIT Bus Service
- Delaware River Heritage Trail
- Proximity to U.S. Route 130
- Pedestrian accessibility



Riverside has had Transit Village Designation since 2001 in anticipation of the 2004 Riverline



Riverside Township Vision and Goal

- Currently, dating back to 1978 Master Plan, Riverside has not had a Vision Statement
- During the 2022 Master Plan Reexamination, the Township is now creating one:

"The Township of Riverside strives to promote and improve quality of life through enhancing a sense of community and preserving the integrity of our small-town identity and heritage. Future progress with rely upon a balance of preservation and revitalization as residents, businesses and organizations make Riverside their home."

2013 Land Use Plan Element Goal: To bring about a fiscally beneficial mix of commercial, office, industrial, lodging, civic and residential land uses to enhance and sustain Riverside's unique historic, small-town community character while achieving economic strength and stability in the municipal tax base

Riverton Planning & Plan Endorsement Chronology



Event(s)	Date	Notes
Master Plan (Elements include: Land Use, Community Facilities & Conservation, Circulation, Historical & Environmental Assessment Statements)	1997 (1978)	
Transit Village Designation	1999	TODIN
Centers Designated	April 1999	With the Strategic Corridor Plan
Clean and Plentiful Water: A Management Plan for the Rancocas Creek Watershed	2003	Burlington County Department of Resource Conservation
Riverside Redevelopment Plan	2004	
Housing Plan	2005	
Taubels Mill Redevelopment Plan	2005	
Golden Triangle Redevelopment Plan	200X	
CBD Revitalization Plan	2007	DVRPC/TCDI
COAH Housing Plan	2008	
Stream Corridor Protection Ordinance	2008	Ecode360 Chapter 128 - 67.1
Downtown Strategic Plan	2010	
Comprehensive Recycling ordinance	2010	
Recreation and Open Space Inventory (ROSI)	2012 (at least)	2 parks listed
2025 Land Use Element	2013	
Housing Plan	2015	
Land Development Ordinance & Zoning Map	2016	
Burlington County Wastewater Management Plan	2017	With Build out analysis
Flood Damage Prevention Ordinance	2017 (1977, 1995)	
Submitted PE Petition	September 27, 2019	
Community Planning Study	2018	Multiple public engagement activities
Burlington Co Hazard Mitigation Plan	2019	
Stormwater Pollution Prevention Plan	2021 (2006)	Recently updated
Prepetition Meeting	March, 2020	
Appointed PE Advisory Committee	August 2021	
Submitted MSA	September 2021	
Visioning Sessions (Local + Regional)	February & June 2022	With BCBC & OPA support
Master Plan Reexamination (discussed amendments to these elements: Historic, Housing, Economic, Circulation, Municipal Services, Recreation, Land Use)	2022 (1996, 2003, 2005, 2010)	BCBC
PIC Recommendation (Scheduled)	July 20, 2022	
SPC ADOPTION (Scheduled)	August 3, 2022	

Consistency

GOAL 1: Revitalize the State's Cities and Towns

Once called "Progress," Riverside strives to live up to its original name. Over the past several years, Riverside has begun to revitalize and reinvent itself, focused on molding its Downtown and surrounding redevelopment areas into a vibrant hub of shopping, dining, living and leisure.

Riverside Township is a historic development center and one of the densest municipalities in the Corridor. Redeveloping underutilized or vacant properties into mixed-use developments that provide a variety of housing options is the goal. To spur economic development, A portion of Riverside was designated as one of only five opportunities zones within Burlington County. Opportunity Zones are meant to drive long-term capital investments into low-income rural and urban communities. Riverside is actively coordinating with multiple State agencies and the Burlington County Economic and Regional Planning Department to find and attract investments and focus development efforts in areas designated for redevelopment.

GOAL 2: Conserve the State's Natural Resources and Systems

Riverside is prominently located within two designated County Open Space project areas, where they plans to concentrate resources – the Rancocas Creek Greenway and the Delaware River Greenway to expands public access and protect significant natural resources. Riverside is committed to these goals. The County plans to update the Open Space Plan in late 2022.



Consistency Continued

GOAL 3: Promote Beneficial Economic Growth, Development and Renewal for All Residents of New Jersey

Riverside's redevelopment is focused in four main areas: the Downtown Central Business District, the Golden Triangle Watchcase Site, the Golden Triangle Zurbrugg Hospital Site, and the Taubels Mill Site. The Downtown Central Business District is a true, walkable downtown with a mix of apartments over first floor commercial establishments. The three remaining sites will see predominantly residential development with design concept and preliminary site plans underway from each of the respective developers.

Recently vacant storefronts can be found along Scott Street, Bridgeboro Street, South Pavilion Avenue and Lafayette Street. To combat the downturn in economic activity caused by COVID-19, Riverside is exploring new ways to encourage economic activity within the downtown area. For example, the Township is compiling an inventory of both occupied and vacant commercial structures. Riverside is also considering an ordinance to permit daytime and early evening outdoor dining on private property and sidewalks adjacent to local restaurants for the enjoyment of restaurant patrons. Additionally, the Township is planning to implement a full streetscape design for the downtown within the next two years, which will improve parking, enhance pedestrian safety and add amenities to improve the visitor's experience. Riverside continues to encourage economic activity and support businesses in the downtown district by sponsoring events such as Christmas In Riverside, Haunted Police Station, Trunk or Treat, Riverside Community Day and National Night Out.

Commercial / Industrial Areas

- The Golden Triangle
- Scott Street
- Bridgeboro Street
- South Pavilion Street
- Opportunity Zone
- Transit Village
- I-1 and I-2 Districts
- Neighborhood Commercial



Consistency Continued



GOAL 4: Protect the Environment, Prevent and Clean Up Pollution

Riverside's existing and proposed land uses, growth areas, and Center are prepared with the intent of protecting the environmentally sensitive regions of the Township. With the proposed growth in the Township anticipated to occur in the redevelopment and infill areas, the Township can be proactive in forming public private partnerships with redevelopers and give the Township more leverage to require new buildings and developments to be more environmentally sustainable, as well as the opportunity to assist in any environmental clean-up if any of the former commercial properties are found to have any contamination.

GOAL 5: Provide Adequate Public Facilities and Services at a Reasonable Cost

Riverside is committed to efficiency in its operations while ensuring that basic needs as well as quality of life issues are addresses and continually improved.

GOAL 6: Provide Adequate Housing at a Reasonable Cost

The Township's Housing Plan Element and Fair Share Plan was last revised in 2015. It was endorsed by the Township Committee by Resolution 2015-#116. The Plan was filed with the Superior Court but it was ultimately withdrawn. In preparation of the next round of affordable housing obligations, Riverside should review and update its Housing Plan Element in the next 1-3 years.



Project	Location	Use	Proposed Units 64	
Watchcase	Golden Triangle Redevelopment Area	Residential		
Camelot	Golden Triangle Redevelopment Area	Residential	170	
Root Property	Golden Triangle Redevelopment Area	Passive Recreation	0	
Zurbrugg	Golden Triangle Redevelopment Area	Mixed Use/ Commercial	TBD	
The Mill at Riverside	Taubel's Mill Redevelopment Area	Residential	190	

Table 1 – Redevelopment Projects as of 2022

Source: Riverside Township

*NOTE – As part of the Plan Endorsement process, OPA has researched the history of efforts made by Riverside, consulted with DCA and been provided with pertinent documents, plans and ordinances. We have met with Riverside's administration, planning and legal team to identify issues, concerns, and next steps related to the establishment and meeting of their fair share affordable housing obligation. Riverside has been working in good faith to meet the intent of the unofficial goals and intend to re-enter the settlement process in order to formalize their obligation and spending plan so as to legitimize their Trust Fund and set aside for additional affordable housing in their city center.

More Consistency


GOAL 7: Preserve and Enhance Areas with Historic, Cultural, Scenic, Open Space and Recreational Value

Riverside's Land Use Element recommends policies and design strategies that protect the character of the City's historic neighborhoods while the goals of the Master Plan maximize and enhance the use of existing parks and open space as well as expand recreational and park facilities, focusing on creating waterfront walkways.

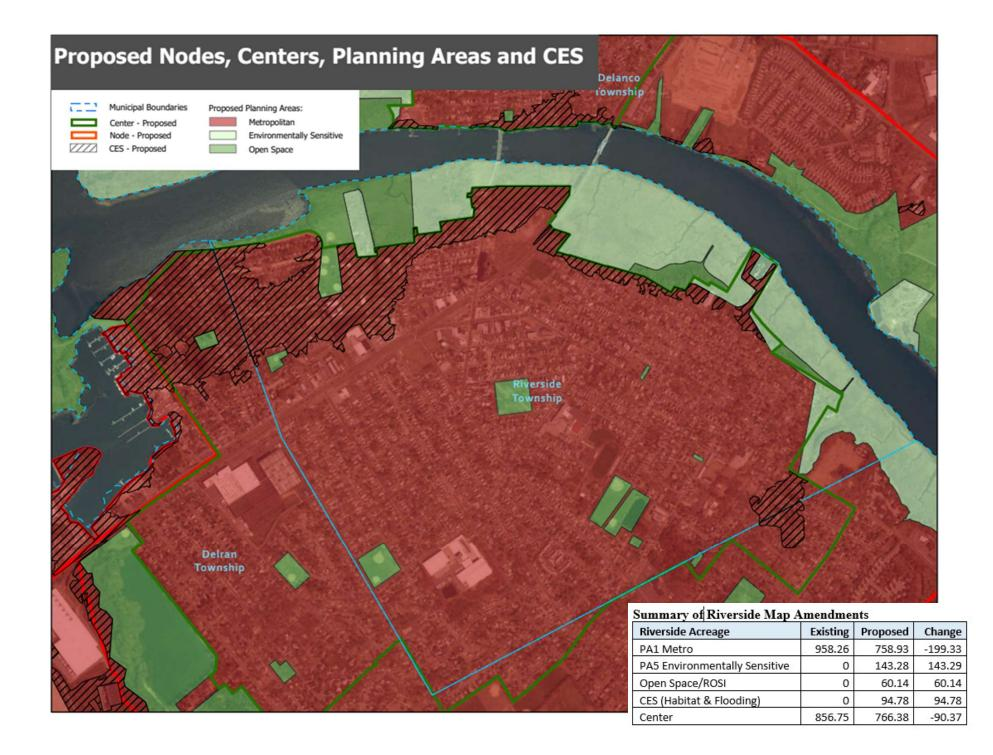
GOAL 8: ENSURE SOUND, INTEGRATED PLANNING AND IMPLEMENTATION OF STATEWIDE GOALS:

Through this Plan Endorsement process, the Township is seeking integrated planning with state agencies. The proposed center and the proposed PA-1 and PA-5 areas are consistent with the goals of the State Development and Redevelopment Plan. The proposed lands to be preserved are also consistent with the SDRP. Proposed development growth areas within Riverside are centrally located, and should have minimal impacts on surrounding communities, reducing regional conflicts, and increasing development capacity in appropriate areas of existing infrastructure. With the Township's anticipated growth in population, there will need to be a coordinated effort to meet the demand for new housing and jobs in the region. The Township's planning documents are built around meeting this demand while preserving sensitive areas and directing growth to transit areas.









Page 1 of 9

	PIA Riverside DF	RAFT 7-1	7-22				
#	Торіс	Req (*)	Activity	Local Effort	Assistance	Time Frame	Comments
A1	Admini strative		After SPC adopts resolution granting PE: OPA sends certified resolution to NJ State Register, updates GIS layer, sends fully signed documents to petition er and posts signed and certified documents on OPA website.		OPA	ASAP Upon completion of all resolutions	
A2	Administrative		One year from endorsement and biennially thereafter, report to the SPC about the status of planning efforts, ordinance adoption and other accomplishments from the PIA.	Planning Board and governing body	OPA	1st Due July 6, 2023; then July 6th, 2024, 2026, 2028, 2030, 2032	First year = Annual Report then Biennial Reports for the next B years on PIA action status
A3	Administrative	•	After adoption, Delran shall submit to OPA any new or modified land use ordinance and/or planning document.	Planning Board and governing body	Technical assistance	Include in Biennial Report.	Include in reports planning, land use or relevant items beyond the PIA actions.
B1	Public Info & Community Engagement		Begin participating in the Sustainable Jersey progr Team and recruitiung capable volunteer residents actions committed to by the municipality.		Governing body, Green Team	ongoing	Riverside currently is registered but not certified with Sustainable Jersey. Many PE actions could be undertaken by a Green Team and gain significant point: for Bronze or even Silver certification and maybe even a Gold Star.
BZ	Public Info & Community Engagement		Many of the following actions would benefit from public engagement including education about issues, resident assistance with actions, participation in decision making and support for a path to resiliency and sustainability. An early action should be a public forum(s) designed to recruit short and long-term public engagement, sharing information/goals, high lighting opportunities for participation, volunteerism and meaningful involvement in community planning and decision making.	Planning Board, Green Team, chamber (s), churches, schools, other local and regional organizations as partners/invitees.	OPA, DEP, local groups & regional NGOs/universiti es	Year 1 and periodically thereafter to update/engage residents on progress on key issues.	Forum(s) should be designed with a well developed outreach element to ensure equitable inclusion and meaningful turn out and facilitated to maximize results

Page 2 of 9

-		Reg	1				
#	Торіс	(*)	Activity	Local Effort	Assistance	Time Frame	Comments
C1	Climate Resilience Planning	•	Develop, adopt, and implement a climate change- related hazard vulnerability assessment (CCR HVA) that meets the requirements of the MLU L per P.L. 2021, c.6.	All municipal hands should be engaged.	DEP/SJ, NJ Adapt, OPA. There are many opportyunities for technical assistance, funding and support for this activity.	1-3 years	Riverside should review existing data, maps,and HMP Annex and compile an assessment and strategy to satisfy the requirements for the CCRHVA in the MLUL per NJDEP. Include climate impacts for temperature, precipitation, flooding, heat island, wild fire protection and vulnerability of public and private potable wells, pump stations and wasterwater treatment; identify utility sites, facilities, equipment, conveyance piping, overhead utility lines, etc. that may be vulnerable to climate impacts or other environmental hazards. Confirm the condition and capacity of these utility sites facilities, equipment, etc. DEP strongly advises against new utility development in areas identified as vulnerable to natural hazards in current and projected condition. Findings from the CCRHVA should guide strategies and actions to increase resilience and reduce risk moving forward.
C2	Climate Resilience Planning	•	Review and update the Flood Damage Protection Ordinance with the current NJ Riverine Model Ordinance (revised 2020) at https://www.nj.gov/dep/floodcontrol/modelord. htm in order to stay compliant with N FIP.	Planning Board and governing Body	DEP	11/30/22	Riverside's Flood Loss ordinance is from 2017 (Chapter 225 Ecode360) and needs revision. NJDEP updated the model ordinance in December 2020 to be compliant with NFIP.
C3	Climate Resilience Planning		Review the Blue Acres Program and see if it might be an option for any Non-mitigated repetitive loss properties in the community.	Governing body	DEP, OEM, FEMA		Riverside has 5 repetetive loss properties, 64 NFIP policies with 49 losses per the 2019 HMP Annex.
C4	Climate Resilience Planning		Consider participating in the CRS program and potentially address Repetitive Loss (RL) and Severe Repetitive Loss (SRL) properties	Governing body	DEP, OEM, FEMA		-
D1	Land Use		Review plans and ordinances and remove impediments to, and encourage, green design through out the community. Make necessary modifications to ensure that innovative and sustainable construction alternatives and materials (such as green roofs) are permitted. Riverside may also consider approving incentives for using innovative roofing alternatives and materials.	Planning Board, governing body & Green Team	OPA, NJDEP technical assistance	1-3 years	Sustainable Jersey points and support. (Riverside registered with Ustainable jersey in 2018 but is not certified yet. has a Green Team that has not been certified as yet but could be the catalyst for many of the actions herein.)

Page 3 of 9

	2	Req		2			
ŧ	Торіс	(*)	Activity	Local Effort	Assistance	Time Frame	Comments
DZ	Land Use	•	Review and update Master Plan and all associated elements to consider climate resiliency and socially vulnerable populations.	Planning Board, governing body & Green Team	DEP, Sustainable NJ	3-6 yrs (1-3 years after C CRH VA)	Sustainable Jersey points and support. Address MLUL requirements.
D3	Land Use	•	The municipality shall enhance its zoning regulations and building codes to encourage building outside of the flood zone and to minimize construction in flood prone areas to reconstruction of existing buildings. Flood zone area new construction or redevelopment of existing buildings should avoid high density concentration and areas of severe flooding. Placement of critical facilities and utilities in flood zones should be avoided whenever possible. Affordable ho using should be sited to avoid flood zone and hazardo us areas.		DEP (Bureau of Climate Resilience Planning)	1-3 years After CCRHVA	Flood damage prevention ordinance was passed in 2017 and needs revision (see C3). NJ DEP Updated the model ordinance in 2020 to be compliant with NFIP. Riverside needs to follow all regulations set forth by the NJDEP with regards to flood hazard area regulation, wetlands, etc
D4	Land Use		Consider adopting an Accessory Dwelling Unit (ADU) Ordinance in residential zones.	Planning Board	2		
D5	Land Use		Create an Open Space & Recreation Plan/Element (OSRP) with an emphasis on identifying a strategy for preserving the Rancocas Creek corridor for habitat preservation, flood control, water quality and public access (if feasibile). Once the OSRP is up to date, Green Acres could be approached for funding support for the plan, espcially acquisition of riparian properties/easements along the Creek.	Work with County, Rancocas Creek Watershed Association, Riverside Environmental Commission, DVRPC, DEP, NGOs and OPA for planning/ support.	DVRPC, County and Green Acres Funding as applicable.	3-6 years	Be sure to incorporate climate change considerations when developing the plan. Petitioner will work closely with Green Acres, local advisory committee, County, and property owners to negotiate the purchase of properties to be permanent open space. (ROSI) Be sure to maintain consistency with the county OSRP.
D7	Land Use	*	Add appropriate Overlay Zone(s) to Zoning Ordinance/Map.			Within 1 year of PE	The municipality's zoning ordinance shall be amended to include an overaly (or 2 overlays) that follow(s) the agreed upon CES (Critical Environmental Sites) layer. In 1% flood areas (based on FEMA's flood layers), vulnerable uses will be excluded and all relevant floodpain building restrictions must be followed. In areas designated CES due to habitat (based on DEP's Environmentally Sensitive Areas of 25 contiguous acres - ESA25), the municipality shall require a Habitat Suitability Study that finds no adverse impact on key species in order to consider a site plan for approval.

Page 4 of 9

		Reg					
ŧ	Topic	(*)	Activity	Local Effort	Assistance	Time Frame	Comments
08	Land Use		Develop a Vacant Land Inventory and identify any unoccupied structures that would lend themselves to affordable housing.	Planning Board, governing body & Green Team			
9	Land Use	•	Update the 2015 Housing Element	Governing body/Planning Board		1-3 years	
D10	Land Use	•	The Township Committee should adopt the recently developed Vision Statement and include it in the next Master Plan update.	Governing body/Planning Board		1-2 years	
E1	Sustainability		Develop green building and sustainable design guidelines for new development - consider requiring "green buildings" (LEED, Green Globes) in red evelopment areas, to the extent practicable.	Planning Board, governing body & Green Team	sı		Sustainable Jersey points and support
2	Sustainability	·	Modify zoning code and permit forms/process to streamline to encourage solar, wind and geothermal.	Planning Board, governing body & Green Team	DEP, BPU, SI	1-2 year	Sustainable Jersey points and support. Address MLU requirements.
:3	Sustainability		MLUL encourages municipalities to include a Green Built Element in their master plan to help establish policies ar sustainability goals. Components include:• Define what mean to your community • Statutory basis for a sustain- relates to other elements of the plan • Document public Summarize existing conditions and trends, including any concerns and any available baseline assessment like gre community's existing sustainability policies and program inventories, energy use assessments, or public health in vision for local sustainability and resilience, expressed in Establish sustainability and resilience goals and objective actions for achieving sustainability objectives, typically o such as land use, transportation, energy, water, waste, o performance measures and metrics for tracking progress Assign responsible parties for implementation actions • be a Climate Action Plan if so desired.	nd initiatives for achieving sustainability and resilience ability element and how it congagement activities • renvironmental justice (EJ) enhouse gas • Document ns and accomplishments ventories • Establish a ra succinct statement • es • Develop strategies and organized by topic area, etc. • Establish s toward objectives •	OPA	Report on progress in biennial review	Sustainable Jersey points.
E4	Sustainability	•	Review recycling code to ensure consistency.				Riverside has an extensive recycling code and detaile recycling content on website.

Page 5 of 9

_		Reg					
#	Topic	(*)	Activity	Local Effort	Assistance	Time Frame	Comments
F1	Conservation		Consider expanding the Shade Tree Commission beyond the governing bod y and the administrator in order to harness additional expertise and volunteer capacity. Establish or maintain NUUCG accreditation, a Tree Protection Ordinance and/or Tree Risk Assessment Plan.	Planning Board, governing body & Green Team	DEP - Bureau of Sustainability; NJDEP Parks and Forestry;NJ Forest Fire Service; Sustainable Jersey		Riverside lacks a Tree Protection Ordinance, a Community Forestry plan, and a Tree Risk Assessment Plan and is not NJUCF accredited. See Woolwich's (https://ecode360.com/14140851) or Haddonfield (https://ecode360.com/10200060). Also, NJDEP Urban and Community Forestry guidelines are here: https://www.state.nj.us/dep/parksand forests/forest/c ommunity/Information_for_Municipalities.html
F2	Conservation	•	Adopt a well head protection ordinance in addition to the Environmentally Critical Area protection with specifics to protect water quality and public health.	Governing body & Green Team	DEP	3-4 years	sample provided
F3	Conservation	•	Adopt a Water Conservation Ordinance that is mutually agreeable to the municipality and DEP.	Governing body & Green Team	DEP, OPA, SJ	3-4 years	Sample ordinance provided.
F4	Conservation	•	Review existing Histroical & Environmental Assessment Statement and other plans and develop a Conservation/Habitat Conservation section in the OSRP Plan (see Action #D5, above). Coordinate with county and surrounding municipalities to expand corridors of open space and natural features to support habitat connectivity.	Governing body & Open Space Preservation Committee, Planning Board, Green Team	DEP technical assistance and funding	3-5 years	NUDEP Connecting Habitats Across NJ (CHANJ) mapping can be of assistance to identify potential corridors https://www.njfishandwildlife.com/ensp/chanj.htm Be sure to incorporate climate change considerations and identify the CESs in relevant maps.
F5	Conservation	•	Compile an Environmental Resource Inventory ERI, including climate change observations and concerns. DEP can assist with identifying what to include.	Planning board, Governing body & Green Team	DEP, ANJEC, SJ, Geoweb, NJ Adapt	3-6 years	ER I should include climate impact considerations, findings from the CCRHVA, and CES overlays as appropriate.
F6	Conservation	•	Review and update as necessary the inventory of contaminated sites in Riverside and identify if any of these Known Contaminated Sites (KCS) within the proposed center also meet the DEP definition of a brownfield site.	governing body & Green Team	Data miner	1-3 years After CCR HVA	Review and update with climate impact considerations, findings from the CCRHVA, and CES overlays as appropriate. Riverside should follow the mapping and inventory provided by the NJDEP.
GI	Transportation & Circulation	•	Adopt a Complete & Green Streets Policy and Implementation Plan into the Circulation Element of the Master Plan.	Planning Board, governing body & Green Team	NJDOT, SJ	3-6 years	Model ordinances to be provided. Minor edits are acceptable.

Page 6 of 9

-		Req					
ŧ	Topic	(*)	Activity	Local Effort	Assistance	Time Frame	Comments
G2	Transportation & Circulation	•	Update the Circulation Element of Master Plan to address opportunities for shared parking, goods movement, and improvements to transit and circulation with continued growth in the community. In particular, reduce congestion and ensure that non-vehicular transportation is encouraged.	Planning Board	NJDOT, SITPO	3-6 years	Riverside agrees to work on the Circulation Element.
11	Energy	•	Develop a community GHG Reduction Action Plan, including GHG reduction targets. GHG reduction actions should be incorporated into land use element of master plan. 1) Conduct Local Government Energy Audit (LGEA) of municipal facilities and operations, at a minimum, and community-wide audits, if feasible, and 2) using the results of these audits, develop action plans for reducing municipal energy consumption and GHG emissions - use NJ's 2020 GHG emissions reduction target as a goal	Planning Board, governing body & Green Team	BPU Clean Energy Program provides funding for municipal energy audits: (http://www.njckan energy.com/commer cial- industrial/programs/l ocal.government energy audit/local- government energy audit	Timeline as provided PE guidelines (2 years with phasing)	The regional MPO prepared a greenhouse gas (GHG) inventory. https://www.dvrpc.org/Products/18018/ This inventory provides county and municipal-level GHG emissions information for various major community sectors/activities (e.g., residential, transportation, waste generation). Riverside can acquire its local inventory data and use it as a baseline Sustainable Jersey points and support
2	Energy	•	Energy Tracking & Management - establish energy use baselines, tracking, mgt & reporting systems	Planning Board, governing body & Green Team		1-2 years	https://www.sustainablejersey.com/actions/#open/ac on/482
3	Energy	•	Implement energy efficiency Measure for facilities	Planning Board, governing body & Green Team		2 years and phased	Sustainable Jersey points and support
4	Energy	•	Greening the municipal fleet: • Fleet Inventory and target for green fleet	Governing body & Green Team	Sustainable Jersey points	Within 3 years	Sustainable Jersey points and support
5	Energy	•	Greening the municipal fleet: • purchase electric vehicles to achieve 20% reduction in fuel use w/in 4 years.	Governing body & Green Team	BPU, DEP, SJ possible \$\$	must initiate by yr. 5 (can be multi- year)	Sustainable Jersey points and support
6	Energy		Greening the municipal fleet: * Trip optimization software * Proper vehicle maintenance * Driver training *purchase electric	Governing body & Green Team	BPU, DEP, SJ possible \$\$	recommend ed	Sustainable Jersey points and support
7	Energy	•	Renewable Energy Generation: *Onsite Solar or *Geothermal system or *buy electric from a renewable source or *community solar project or *Renewable Energy Aggregation	Governing body & Green Team	BPU, DEP, SI possible \$\$	must do 3 within 6 years	Sustainable Jersey points and support
8	Energy	•	Public EV charging infrastructure feasibility and supporting ordinances	Governing body & Green Team	BPU, DEP, SJ possible \$\$	1-2 years	Riverside still needs to adopt the required EV ordinance. Sustainable Jersey points and support.

Page 7 of 9

#	Торіс	Req (*)	Activity	Local Effort	Assistance	Time Frame	Comments
19	Energy		Make your town EV Friendly (choose 3) *update zoning ordinances to require pre-wiring for EV chargers as part of a redevelopment plan or for a specific zone(1-2 yrs); *Adopt a PEV ordinance to include regulation/design standards for EVSE, EV parking spaces and design guidelines for installation of EVSE (1-2 yrs); * Training for local officials and require local first responders to participate in PE and EVSE education (1-2 yrs); *Incentivize EV ready by reducing or waiving permit fees and providing recognition for businesses/entities that do it (2-3 yrs); *Commitment from 3 or more places for workplace or multi-family chargers (2-5 yrs).	Governing body & Green Team	BPU, DEP, SJ possible \$\$	(Endorsed	Riverside has yet to adopt the state's model ordinance for Electric Vehicles. Must meet the PE required 3 items in this action. Sustainable Jersey points and support.
110	Energy		The Township should investigate State grant opportunities for the installation of publicly accessible electric vehicle charging stations in the downtown area	Governing body & Green Team	BPU, DEP, SJ possible SS	ASAP	Municipal parking lots are located behind the Riverside Public Library as well as the Township Municipal Building on Scott Street. NJ Transit's Riverside Light Rail Station would also be a logical consideration for EV charging infrastructure. The Township will work with State and regional agencies to seek funding for the development of EV charging infrastructure (per 2022 Reexam)
J1	Infrastructure	•	Review and update as necessary Utilities Element of the Master Plan. Confirm the condition and capacity of the stormwater drainage system and water supply. Incorporate climate change implications.	Planning Board, water purveyor, county MUA, private water ompanies	DEP	3-6 years	New utility lines and associated infrastructure should be planned to avoid flood prone areas and existing utility infrastructure currently in or projected to be flood prone in the future should be addressed.
JZ	Infrastructure	•	County should be currrent with its WMP with a local annex and a new FWSA map pursuant to 7:15-4.2 (c)	County OEM, Municipal OEM	NJ OEM. NJDEP		WMP submitted in 2017. Riverside should check on the local annex.
ξ	Infrastructure	•	Evaluate and update regularly the Stormwater Management Plan and Ordinance for consistency with the current Stormwater Management Rules. Be sure to submit MS-4 Permit reports each May. (electronc WWTP Outfal pipe map ?) Be aware of local TMDLs.		DEP and other agency technical & financial support for SW projects		The county's SPPP will expire in 2024, Riverside should participate in it's next iteration and ensure submittal of MS4 reports each May. Riverside updated its stormwater ordinance 4/2021 and would apprecate support for stormwater management improvements.

		Req			1	1	
ŧ	Topic	(*)	Activity	Local Effort	Assistance	Time Frame	Comments
4	Infrastructure		Adopt an Impervious Surface Reduction Ordinance. It is recommended that Riverside incorporate expected increases in precipitation and temperature related to adverse impacts of climate change into an impervious surface reduction ordinance o Include measures to manage stormwater on- site rather than as runoff o Future redevelopment projects shall incorporate means to minimize and/or reduce new and/or existing impervious surfaces.	Governing body	NJDEP		
15	Infrastructure/ U tilities	6	Consider initiating conversations with the County and neighboring communities about a long-term plan for a regional wastewater plant, sited out of the flood hazard area and protected from climate change considerations.	governing body	DEP and BCBC technical assistance, Ibank etc	Long-term but begin discussions soon	Agencies support to the extent practicable.
К1	Economic Development		Promote Riverside's economic sustainability through coordinated planning efforts with business and property owners as well as neigh boring communities. Develop plans for center-based /walkability improvements and support economic development initiatives including façade and rehabilitation grant program, wayfinding signs, coordinated marketing efforts, etc.			Ongoing	Coordinate marketing efforts with neighboring communities. Engage NGO and business interestes in discussions, event coordination and marketing campaigns.
K2	Economic Development		Prepare an Economic Development Plan for the downtown area to study improvements to vehicular circulation, parking and pedestrian safety. The study should incorporate the existing inventory of commercial and industrial properties to identify vacant buildings and potential properties to rehabilitate in order to attract new tenants.	Governing Body/Planning Board			The Plan should recommend innovative ways to attract visitors to the downtown area, maximize existing potential funding streams and promote Riverside as a destination
11	Historic Resources		Prepare historic resource inventory. Historic structures should be protected with enhanced stormwater management plans and flood minimization plans.	Historic reservation Commission and governing body, Riverside Historical Society, Riverside	OPA, SHPO, BCBC, County, FEMA	Report on progress in biennial review	Review the NJ Historical Commission's (NJ Department of State) grant program at http://www.nj.gov/state/divisions/historical/grants. Work with SHPO to develop planning documents some guidance is provided at :
M1	Planning	•	Update the Community Facilities Element	Planning Board	Technical assistance	3 years	

EX	HIBIT E		Page 9 of 9							
#	Торіс	Req (*)	Activity	Local Effort	Assistance	Time Frame	Comments			
01	Environmental Justice		Follow the requirements of EO23 pursuant to NJDEP guidelines to review, identify, and update documents as necessary.		NJDEP		Monitor for changes in municipality that may warrant more environmental justice actions in the future.			

• Riverside has additional asks of the state not specifically listed in PIA but supportive of PIA actions therein.



STAFF RECOMMENDATION:

The Township of Riverside has planned and implemented measures to ensure that their center and environs remain sustainable and grow using smart-growth principles. Based on this work, they have demonstrated that their actions and plans, including with the items identified in the Plan Implementation Agreement, are aligned with the State Plan. OPA recommends that the State Planning Commission favorably consider the Township of Riverside's petition for Plan Endorsement.